COMMUNITY FACILITIES DISTRICT NO. 4 - MAINTENANCE

ANNUAL SPECIAL TAX 2022/23

REPORT

REPORT DATE: JUNE 2022

SPECIAL DISTRICTS DIVISION

FINANCIAL & MANAGEMENT SERVICES DEPARTMENT

14177 Frederick St. PO Box 88005 Moreno Valley, CA 92552 SDAdmin@moval.org 951.413.3470



Table of Contents

I.		TRODUCTION	
		Description of Proceedings	
	B.	The District	
		i. Boundaries of the District	
		Annexation Proceedings	
	D.	Description of Improvements and Services	3
		i. Improvements	3
		ii. Services	3
II.	C	OMPUTATION OF THE SPECIAL TAX REQUIREMENT	4
		Annual Construction Inflation Index	
	В.		
	C.	Administrative Expenses	
		Special Tax Requirement	
			•
III.	SE	PECIAL TAX CALCULATION	7
••••	Δ.	Method of Special Tax Apportionment	
	R.	Special Tax Rates	
	υ.	i. Developed and Undeveloped Property	<i>1</i>
		ii. Exemptions	<i>1</i>
		iii. Method of Apportionment	/ 2
	C	Delinquencies	
	Ο.	Deliriquerioles	0
			_
IV.	SF	PECIAL TAX ALLOCATION (Tax Roll)	9
TADI	ГС		
TABI	.E3		
Table	1: Sı	ummary of Actions	1
Table	2: Ar	nnexed Parcels	2
		nnual Construction Inflation Index	
		FD Public Facilities Cost	
		pecial Tax Requirement	
		pecial Tax Rates	
		urrent Delinquencies	
		pecial Tax Levy	
A DDI	ENID	DIX A: BOUNDARY MAPS	
APP	INL	JIX A: BOUNDARY MAPS	
Мар 1	: CF	D No. 4-M Boundary Map	A-1
Map 2	: CF	D No. 4-M Boundary Map – Future Annexation Area	A-2
		D No. 4-M Boundary Map – Annexation No. 1	
		D No. 4-M Boundary Map – Annexation No. 2019-02	
		D No. 4-M Boundary Map – Annexation No. 2019-03	
		D No. 4-M Boundary Map – Annexation No. 2021-04	
A D D I		NV D. MAINTENANCE CEDVICEC	
APP	:NL	DIX B: MAINTENANCE SERVICES	

List of Participants

Community Facilities District No. 4-Maintenance

City Contacts Special Counsel

Brian Mohan Assistant City Manager/ Chief Financial Officer/City Treasurer 14177 Frederick Street P.O. Box 88005 Moreno Valley, CA 92552-0805 951.413.3021 brianm@moval.org Warren B. Diven Best Best & Krieger LLP 655 West Broadway, 15th Floor San Diego, CA 92101 619.525.1337 warren.diven@bbklaw.com

Special Tax Consultant

Kimberly Ganimian Special Districts Division Manager 14177 Frederick Street P.O. Box 88005 Moreno Valley, CA 92552-0805 951.413.3470 kimberlyg@moval.org

Harris & Associates 22 Executive Park, Suite 200 Irvine, CA 92614 949.655.3900 www.weareharris.com

I. INTRODUCTION

A. DESCRIPTION OF PROCEEDINGS

The City Council of the City of Moreno Valley ("City Council"), pursuant to the provisions of the Mello-Roos Community Facilities Act of 1982, being Chapter 2.5, Part 1, Division 2 of Title 5 of the Government Code of the State of California ("Act"), established Community Facilities District (CFD) No. 4-Maintenance ("District"). As part of the development of the Centerpointe Business Park and adjoining properties, certain stormwater and detention basin improvements ("Upstream Improvements") were required to be installed. At the request of the property owners, the District was formed to fund the annual maintenance costs of the Upstream Improvements, as defined in the Rate and Method of Apportionment (RMA). The District allows collection of revenue to fund the costs by levying a special tax on the property tax bill of properties within the District, provided the qualified electors (i.e. landowners or registered voters, depending upon the number of registered voters) have previously provided such approval. Listed below is a summary of the actions taken in the formation of the District.

Document Number **Date** Resolution Approving a Maintenance Agreement 2005-83 September 13, 2005 for the stormwater and detention basin improvements Resolution Approving Boundary Map 2005-84 September 13, 2005 Resolution of Intention to Establish the District 2005-85 September 13, 2005 Resolution Adopting Boundaries of Territory Proposed 2005-86 September 13, 2005 to be Annexed in the Future Resolution of Intention to Annex Territory in the Future 2005-87 September 13, 2005 Resolution of Formation to Establish the District 2005-97 October 25, 2005 Resolution Declaring the Results of the Special Election 2005-98 October 25, 2005 Ordinance Authorizing the Levy of Special Tax within CFD No. 4-M 697 November 8, 2005 Resolution Authorizing Future Annexations 2005-108 November 8, 2005

Table 1: Summary of Actions

B. THE DISTRICT

The District was formed by the City of Moreno Valley ("City") to fund the maintenance of the Upstream Improvements, as further defined in Section D.

i. BOUNDARIES OF THE DISTRICT

The District is generally bounded on the north by Alessandro Boulevard, on the west by Frederick Street, on the south by Cactus Avenue, and on the east by Heacock Street, within the City of Moreno Valley. The boundary map of the District was filed in the Office of the County Recorder of the County of Riverside, as Instrument No. 2005-0785279, on Page 18 of Book 64 in the Book of Maps of Assessment and Community Facilities Districts.

The Future Annexation Area Boundary Map was also approved at the time the District was formed. It includes those properties that will benefit from the maintenance of the Upstream Improvements after their development is constructed. The Future Annexation Area Boundary Map was filed in the Office of the County Recorder of the County of Riverside, as Instrument No. 2005-0785280, on Page 19 in Book 64 in the Book of Maps of Assessment and Community Facilities Districts.

C. ANNEXATION PROCEEDINGS

Since the District's formation, there have been four annexation proceedings:

- Annexation No. 1 the City Council approved Resolution 2008-56, on May 27, 2008, confirming the results of the special election. The boundary map was recorded in the Office of the County Recorder of the County of Riverside on May 29, 2008, as Instrument No. 2008-0289751, on Page 21 of Book 73 in the Book of Maps of Assessment and Community Facilities Districts.
- Annexation 2019-02 the City Council approved Resolution 2019-41, on August 20, 2019, confirming the results of the special election. The boundary map was recorded in the Office of the County Recorder of the County of Riverside on August 29, 2019, as Instrument No. 2019-0335754, on Page 11 of Book 84 in the Book of Maps of Assessment and Community Facilities Districts.
- Annexation 2019-03 the City Council approved Resolution 2020-11, on March 17, 2020, confirming the results of the special election. The boundary map was recorded in the Office of the County Recorder of the County of Riverside on March 26, 2020, as Instrument No. 2020-0139511, on Page 1 of Book 85 in the Book of Maps of Assessment and Community Facilities Districts.
- Annexation 2021-04 the City Council approved Resolution 2021-76, on December 7, 2021, confirming the results of the special election. The boundary map was recorded in the Office of the County Recorder of the County of Riverside on December 15, 2021, as Instrument No. 2021-0738067, on Page 7 of Book 88 in the Book of Maps of Assessment and Community Facilities Districts.

The boundary maps for the District, the Future Annexation Area, and each annexation are included in Appendix A. Table 2 identifies the annexed parcels.

Assessor's Parcel Number (APN) **Annexation Number** Date 297-170-004 May 27, 2008 1 297-170-005 ⁽¹⁾ 1 May 27, 2008 297-170-027 (2) 1 May 27, 2008 297-170-075 ⁽³⁾ 1 May 27, 2008 297-170-076 ⁽³⁾ 1 May 27, 2008 297-170-093 ⁽⁴⁾ 2019-02 August 20, 2019 297-170-092 March 17, 2020 2019-03

2021-04

Table 2: Annexed Parcels

297-170-083

While APN 297-170-027 was included in the boundaries of the future annexation area and was subsequently annexed into the District as part of Annexation No. 1, it was later determined that

2

December 7, 2021

⁽¹⁾ APNs 297-170-005 and 297-170-066 merged to form 297-170-082 then became 297-170-089

⁽²⁾ APN 297-170-027 became 297-170-086

⁽³⁾ APNs 297-170-075, 297-170-076, and 297-170-067 merged to form 297-170-087

⁽⁴⁾ APNs 297-170-029 became 297-170-093

the parcel does not drain into the Upstream Improvements. The City's Land Development Division confirmed the parcel does not receive any benefit from the improvements in an email dated June 12, 2008. Hence, the special tax is not levied on that parcel.

D. DESCRIPTION OF IMPROVEMENTS AND SERVICES

The Centerpointe Business Park development adjoins the Heacock Street and Cactus Avenue Channels, which are publicly maintained facilities. Neither channel has the hydraulic capacity nor the size to accept post-construction runoff from the Centerpointe Business Park development or the adjoining upstream properties. To mitigate the post-construction stormwater impacts and provide sufficient future sizing and hydraulic drainage capacity, the Upstream Improvements (i.e. additional stormwater and detention basin improvements) were constructed to adjoin the existing Heacock Street and Cactus Avenue Channels. The District funds the direct and indirect costs associated with the maintenance of the Upstream Improvements.

i. IMPROVEMENTS

The improvements to be maintained include, but are not limited to, storm drains, approximately 1,511 linear feet of bleeder lines, approximately 234,529 square feet of two detention basins located on Lots A and B of Parcel Map 32326, additional inlet structures, outlet structures, outflow storm drain pipes, manholes, junction structures, perimeter fencing, access gates, and spillways.

ii. SERVICES

On September 13, 2005, the City Council adopted Resolution No. 2005-83, which approved a maintenance agreement with the Centerpointe Business Park Property Owners Association ("Association") and the District. On behalf of the Association, the City and District will perform the maintenance and operation of the Upstream Improvements for a term of 30-years, with subsequent renewable 30-year terms. The maintenance service tasks and schedule are included herein as Appendix B.

II. COMPUTATION OF THE SPECIAL TAX REQUIREMENT

Consistent with the special tax rate formula included in the RMA, the special tax is calculated per square foot of Land Area and levied on the property tax roll of taxable parcels within the District to fund costs attributable to the Upstream Improvements. The annual special tax requirement is sufficient to fund the annual CFD Public Facilities Cost and Administrative Expenses, as defined in the RMA. Reasonably anticipated delinquencies from the previous fiscal year were considered when calculating the special tax requirement.

A. ANNUAL CONSTRUCTION INFLATION INDEX

The qualified electors approved the use of the Annual Construction Inflation Index, based on the Engineering News-Record Building Cost Index (BCI) for the City of Los Angeles and measured at the end of the calendar year. Each fiscal year the CFD Public Facilities Cost may be indexed by the BCI. The Maximum Special Tax shall increase by the BCI. Historical values of the BCI adjustment factor are included in Table 3. The base year is fiscal year (FY) 2006/07.

Table 3: Annual	Construction	Inflation	Index
-----------------	--------------	-----------	-------

Fiscal Year	BCI Adjustment
2006/07 ¹	base year
2013/14	2.050%
2014/15	0.850%
2015/16 ²	2.454%
2016/17	2.080%
2017/18	4.128%
2018/19	3.355%
2019/20	1.213%
2020/21	0.348%
2021/22	-0.038%
2022/23	13.249%

¹ Adjustments between base year and data supplied are on file

B. CFD Public Facilities Cost

The District will provide contracted maintenance and operation services in accordance with the maintenance service schedule described in Appendix B. Additional services attributable to the maintenance and operation of the Upstream Improvements may require work provided by outside agencies including, but not limited to, the Riverside County Flood Control and Water Conservation District and Eastern Municipal Water District. For FY 2006/07, the base year, the CFD Public Facilities Cost was established at \$35,000. Per the RMA, the CFD Public Facilities Costs shall be indexed each fiscal year thereafter based on the Annual Construction Inflation Index (Table 3). Historical values of the annual CFD Public Facilities Cost are included in Table 4.

² Engineering News Record (ENR), the supplier of the Building Cost Index, had a typographical error for December 2014 resulting in an adjustment for 2015/16

Table 4: CFD Public Facilities Cost

Fiscal Year	CFD Public Facilities Cost					
2006/07 1	\$	35,000.00				
2013/14	\$	44,211.41				
2014/15	\$	44,587.21				
2015/16 ²	\$	45,681.38				
2016/17	\$	46,631.55				
2017/18	\$	48,556.50				
2018/19	\$	50,185.57				
2019/20	\$	50,794.32				
2020/21	\$	50,971.08				
2021/22	\$	50,951.72				
2022/23	\$	57,724.24				

¹ Costs between base year and data supplied are on file

C. ADMINISTRATIVE EXPENSES

Administrative expenses are those directly related to the administration of the District and are included in Table 5. These expenses include the cost of preparing the annual special tax report, calculating the special tax rates, and levying the charges on the property tax roll. Costs may also include the City's expense to respond to public inquiries and coordinate with consultants, accountants, auditors, attorneys, and other professional services, as well as administrative services and project management provided by the City staff to monitor special tax installments, delinquencies, and related laws. Additional expenses include, but are not limited to, the cost of the City's general administrative services overhead for personnel support, building and maintenance, insurance, City Council support, City Manager support, purchasing, and communications.

² Engineering News Record (ENR), the supplier of the Building Cost Index, had a typographical error for December 2014 resulting in an adjustment for 2015/16

D. SPECIAL TAX REQUIREMENT

Pursuant to the RMA, the annual special tax requirement shall be equal to the amount required to pay the CFD Public Facilities Costs, Administrative Expenses, and anticipated delinquencies. The Special Tax Requirement for FY 2022/23 is included in Table 5.

Table 5: Special Tax Requirement

Gross Requirement	
CFD Public Facilities Costs ⁽¹⁾	\$57,724.24
Administrative Expenses ⁽¹⁾ Special Tax Report and Administration Stormwater Administration GF Cost Allocation Other Professional Services County Levy Fee	4,300.00 2,500.00 515.00 0.00 200.00
Anticipated Delinquencies ⁽²⁾ Total Gross Requirement	0.00 \$65,239.24
Credits/Adjustments	
Unassigned Reserves Credit/Interest Earnings Fund Balance Contribution	-
Special Tax Requirement	\$65,239.24
(4)	

⁽¹⁾ Based on the FY 2022/23 maximum CFD Public Facilities Costs from Table 4.

⁽²⁾ Per the RMA, CFD Administrator shall take into account the reasonably anticipated delinquent special taxes based on the delinquency rate for special taxes levied in the previous fiscal year.

III. SPECIAL TAX CALCULATION

A. METHOD OF SPECIAL TAX APPORTIONMENT

The RMA, adopted by Resolution No. 2005-97, places financial responsibility for annual maintenance of the Upstream Improvements on parcels within the District. The special tax is levied proportionally based on a parcel's square foot of land area. The special tax is not apportioned on an ad valorem basis, consistent with Article XIII A of the California Constitution.

B. SPECIAL TAX RATES

i. DEVELOPED AND UNDEVELOPED PROPERTY

Established by the RMA, the maximum annual special tax rate for each parcel of developed and undeveloped property was \$0.007370 per square foot of Land Area for FY 2006/07 and can be increased each fiscal year thereafter, beginning in July 2007, by the Annual Construction Inflation Index, as referenced in Table 3. Historical special tax rates are included in Table 6.

Table 6: Special Tax Rate	S:
---------------------------	----

Fiscal Year	Sp	Maximum ecial Tax Rate	Sp	Applied Special Tax Rate			
2006/07 1	\$	0.007370	\$	0.007366			
2013/14	\$	0.009305	\$	0.005937			
2014/15	\$	0.009384	\$	0.005542			
2015/16 ²	\$	0.009614	\$	0.005570			
2016/17	\$	0.009813	\$	0.004188			
2017/18	\$	0.010218	\$	0.004121			
2018/19	\$	0.010560	\$	0.004175			
2019/20	\$	0.010688	\$	0.004819			
2020/21	\$	0.010725	\$	0.004819			
2021/22	\$	0.010725	\$	0.008689			
2022/23	\$	0.012145	\$	0.008776			

¹ Rates between base year and data supplied are on file

ii. EXEMPTIONS

Exempt Property is classified as: (i) Assessor's Parcels owned by the State of California,, Federal, or other local governments; (ii) Assessor's Parcels which are used as places of worship and are exempt from ad valorem property taxes because they are owned by a religious organization; (iii) Assessor's Parcels used exclusively by a homeowners association; (iv) Assessor's Parcels with public or utility easements making impractical

² Engineering News Record (ENR), the supplier of the Building Cost Index, had a typographical error for December 2014 resulting in an adjustment for 2015/16

their utilization for other than the purposes set forth in the easement; and (v) any other Assessor's Parcels at the reasonable discretion of the City Council.

iii. METHOD OF APPORTIONMENT

Commencing with FY 2006/07 and for each following fiscal year, the legislative body shall levy the annual special tax until the amount of special taxes levied equals the annual special tax requirement shown in Table 5. The annual special tax shall be levied each fiscal year, proportionately on each parcel of developed and undeveloped property up to 100% of the applicable maximum annual special tax rate.

C. DELINQUENCIES

There are no delinquencies in the District as of the date of this report.

Table 7: Current Delinquencies

Fiscal Year ⁽¹⁾	Amount Levied	Amount Delinquent ⁽²⁾	Number of Delinquent Parcels	Percent Delinquent
2016/17	25,546.68	-	-	0.00%
2017/18	25,362.60	-	-	0.00%
2018/19	25,696.00	-	-	0.00%
2019/20	28,066.00	-	-	0.00%
2020/21	32,426.64	-	-	0.00%
2021/22	58,466.72	-	-	0.00%

⁽¹⁾ Prior year delinquency information on file

⁽²⁾ Amount delinquent per the Riverside County (https://ca-riverside-ttc.publicaccessnow.com/) as of February 28, 2022

IV.SPECIAL TAX ALLOCATION (TAX ROLL)

The special tax is allocated to taxable developed and undeveloped properties within the District. The FY 2022/23 special tax levy per parcel is included in Table 8.

Table 8: Special Tax Levy

Assessor's Parcel Number	Property Owner	Square Footage of Land Area ¹	Maximum Special Tax	Applied Special Tax ²
297-170-004	NOVO LAND	391,604	\$ 4,756.03	\$ 3,436.66
297-170-093	LONE OAK - MORENO VALLEY	343,253	\$ 4,168.80	\$ 3,012.32
297-170-068	TGA CENTERPOINTE LLC	381,586	\$ 4,634.35	\$ 3,348.74
297-170-069	TGA CENTERPOINTE LLC	1,061,557	\$ 12,892.61	\$ 9,316.08
297-170-071 ³	UNITED STATES POSTAL SERVICE	Exempt	\$ -	\$ -
297-170-072	TGA CENTERPOINTE LLC	255,697	\$ 3,105.44	\$ 2,243.96
297-170-073 ³	CENTERPOINTE BUSINESS PARK PROP OWNERS ASSN	Exempt	\$ -	\$ -
297-170-074 ³	CENTERPOINTE BUSINESS PARK PROP OWNERS ASSN	Exempt	\$ -	\$ -
297-170-078	BARTLETT PROP	292,288	\$ 3,549.83	\$ 2,565.06
297-170-079 ³	UNITED STATES POSTAL SERVICE	Exempt	\$ -	\$ -
297-170-083	ALESSANDRO INDUSTRIAL NO 14	730,501	\$ 8,871.93	\$ 6,410.76
297-170-086 ⁴	IIT INLAND EMPIRE LOGISTICS CENTER	-	\$ -	\$ -
297-170-087	TGA CENTERPOINTE	2,242,033	\$ 27,229.49	\$ 19,675.78
297-170-088	PROLOGIS USLV TRS CASUB	394,654	\$ 4,793.06	\$ 3,463.42
297-170-089	PROLOGIS USLV NEWCA 7	804,118	\$ 9,766.00	\$ 7,056.82
297-170-092	BRODIAEA APG	536,659	\$ 6,517.72	\$ 4,709.64
TOTAL		7,433,950	\$ 90,285.26	\$ 65,239.24

¹Excludes square footage of exempt parcels.

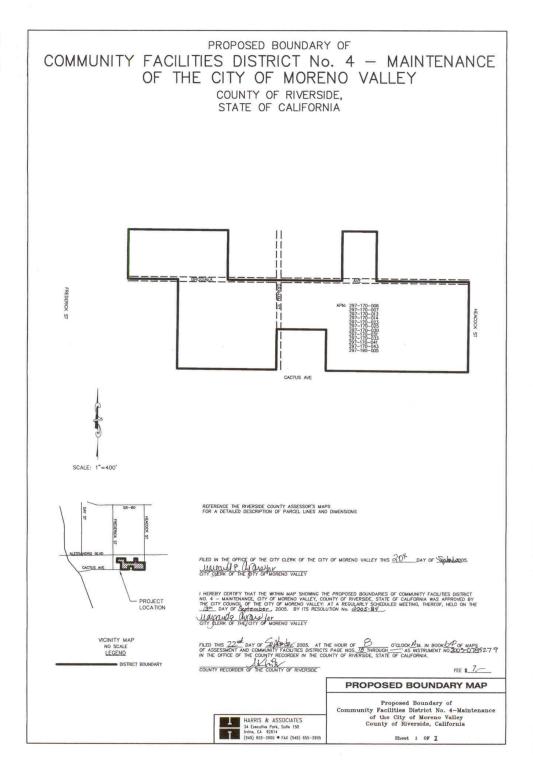
Source: Property Owner/Square Footage of Land Area—Riverside County Assessor's Office Monthly Assessment Roll Report

² The applied special rate is established based on the needs of the District. It cannot exceed the maximum special tax rate. The FY 2022/23 applied special tax rate is \$0.008776 per square foot of land area.

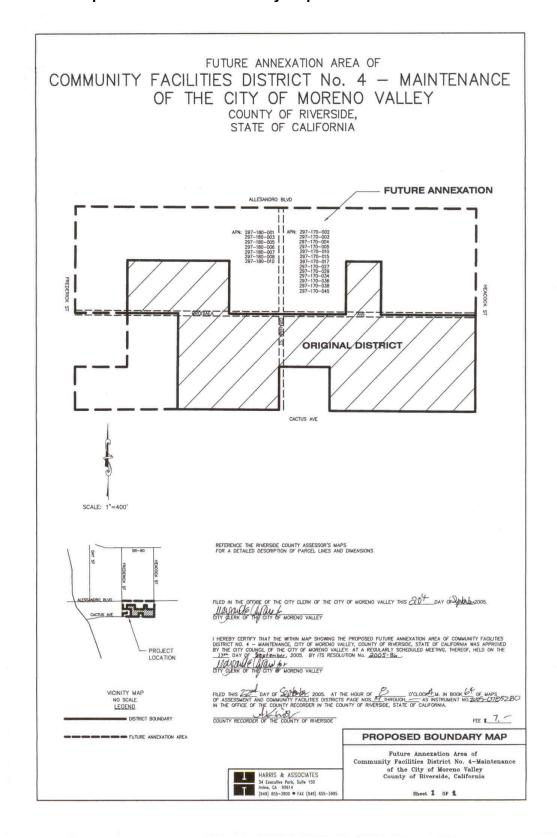
³ Government owned parcels and lettered lots are exempt from the special tax.

⁴ The site runoff for this parcel does not drain into the constructed stormwater and detention basin improvements. As a result, the special tax is not applied to this parcel.

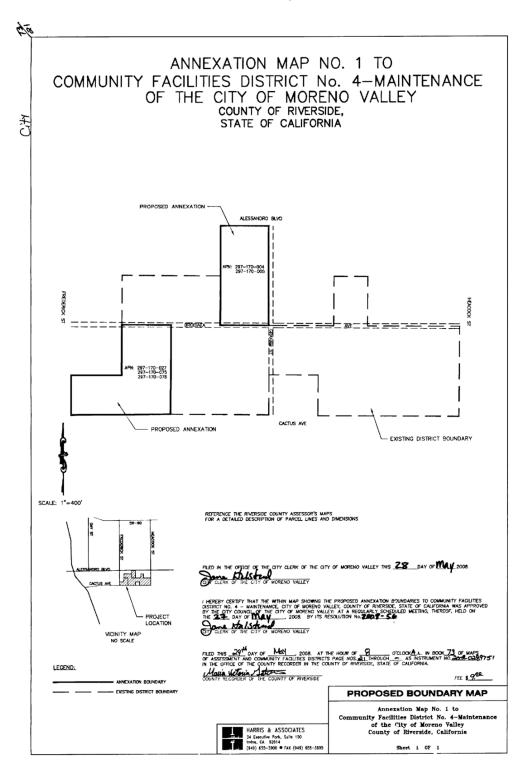
Map 1: CFD No. 4-M Boundary Map



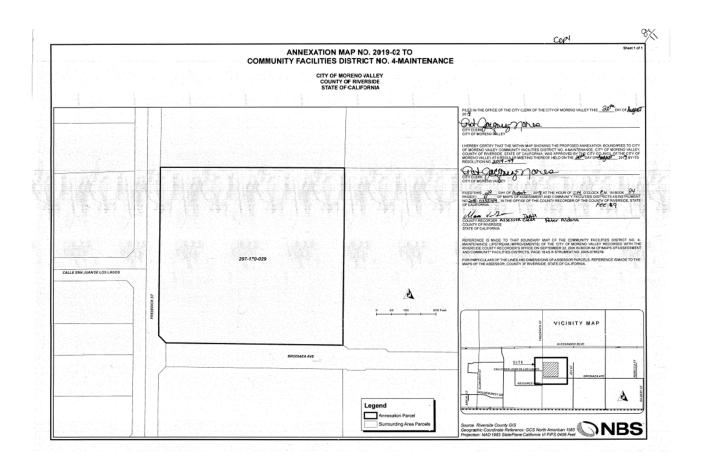
Map 2: CFD No. 4-M Boundary Map - Future Annexation Area



Map 3: CFD No. 4-M Boundary Map - Annexation No. 1



Map 4: CFD No. 4-M Boundary Map - Annexation No. 2019-02



SHEET 1 OF 1 ANNEXATION MAP NO. 2019-03 TO COMMUNITY FACILITIES DISTRICT NO. 4-MAINTENANCE CITY OF MORENO VALLEY COUNTY OF RIVERSIDE STATE OF CALIFORNIA ALESSANDRO BOULEVARD STREET MAP REFERENCE NUMBER ASSESSOR'S PARCEL NUMBER BRODIAEA **AVENUE** Pat Jacquery Marea LEGEND MAP REFERENCE NUMBER SITE Thienes Engineering, Inc. VICINITY MAP

Map 5: CFD No. 4-M Boundary Map - Annexation No. 2019-03

ANNEXATION MAP NO. 2021-04 TO COMMUNITY FACILITIES DISTRICT NO. 4-MAINTENANCE

COMMUNITY FACILITIES DISTRICT NO. 4-MAINTENANCE

COTY OF MORRING VALUE PY
COUNTY OF MORRING VALUE PY
COU

Map 6: CFD No. 4-M Boundary Map - Annexation No. 2021-04

Appendix B: Maintenance Services

In accordance with the maintenance agreement, the City shall perform the operation and maintenance services as shown in the Upstream Improvement Maintenance Tasks and Schedule below.

Upstream Improvement Maintenance Tasks and Schedule										
Task	Access Road	Detention Basin Side Slopes	Detention Basin Bottom	Detention Basin Inlets	Detention Basin Outlet or Overflow Control Structures	Catch Basin Inlets	Catch Basin Sumps	Storm Drain System	Schedule	
Inspect for sediment accumulation			•		•	•		•	Annually	
Remove sediment accumulation			•	•	•	•	•		Every 5-10 Years	
Inspect for debris (dead vegetation and trash)			•		•	•	•	•	Early spring, fall and after major storms	
Clean debris		•			•				As needed	
Inspect for erosion			•						Early spring, fall and after major storms	
Reestablish permanent vegetation		•	•						As needed	
Remove dead vegetation				•	•				Annually - early spring	
Spray herbicide	•			•	•				Annually - early spring	
Apply pre-emergent	■			•	•				Annually - fall	
Replace stone rip- rap				•	•				Every 3-5 years as needed	
Mowing			•						0-2 times annually	
Inspect structural elements during wet weather and compare to as-built plans				•	•			•	Annually	

Upstream Improvement Maintenance Tasks and Schedule										
Task	Access Road	Detention Basin Side Slopes	Detention Basin Bottom	Detention Basin Inlets	Detention Basin Outlet or Overflow Control Structures	Catch Basin Inlets	Catch Basin Sumps	Storm Drain System	Schedule	
Make adjustments or replacements as determined by annual wet weather inspections			•	•	•			•	As needed	
Keep records of all inspections and maintenance activities	•	•	•	•	•	•	•	•	Annually	
Keep records of all costs for inspections, maintenance and repairs	•	•	•	•	•	•	•	•	Annually	

The City shall not perform or otherwise be responsible to implement any monitoring or mitigation compliance or certify to monitoring or mitigation compliance affecting the Upstream Improvements pursuant to (i) any conservation covenant or easement and (ii) any permits issued by the United States Army Corps of Engineers or other similar governmental regulatory agencies.

No other services by the City may be implied or inferred without amendment or modification to the agreement.