

Phase I Environmental Site Assessment

City of Moreno Valley Sunnymead Master Drainage Plan Line F and Line F-7, Project No. 804 0008

Submitted to:

City of Moreno Valley



WSP USA, Inc. 1100 Town & Country Road, Suite 200, Orange, CA, 92868 +1 714 973 4880 January 24, 2023

Executive Summary

City of Moreno Valley, the User, retained WSP USA, Inc. (WSP) to perform a Phase I Environmental Site Assessment (ESA) of the Sunnymead Master Drainage Plan (MDP) Line F and Line F-7 property generally bounded by Graham Street to the east, Frederick Street to the west, Hemlock Avenue to the north and Eucalyptus Avenue to the south (the Subject Property) including specific properties as illustrated on Figures 1 and Figure 2, and as listed in the table below:

Map ID	APN	ADDRESS
Α	292-250-005	23195 HEMLOCK AVE
В	292-250-013	NA
С	292-250-012	NA
Е	292-250-020	23205-23209 SUNNYMEAD BLVD
F	292-022-002	12751 SUNNYMEADOWS DR
G	292-022-011	NA
0	292-072-031	NA
Р	292-061-010	NA
Q	292-032-011	NA
S	292-241-003	23278 OLIVEWOOD PLAZA DR
Т	292-241-015	NA
U	292-241-006	NA

The purpose of the Phase I ESA is to identify recognized environmental conditions (RECs) in connection with the Subject Property, to the extent feasible, pursuant to the processes prescribed in the ASTM Practice E 1527-13 entitled "Standard Practice for Environmental Site Assessments: Phase I Environmental Site Assessment Process" (ASTM Standard); EPA Rule entitled "Standards and Practices for All Appropriate Inquiries, Final Rule" (AAI Rule), 40 CFR Part 312; the WSP Proposal dated August 30, 2021 (the Proposal); the fully executed Second Amendment to Project Specific Agreement for On-Call Professional Consultant Services for Sunnymead MDP Line F and Line F-7 Project No. 804 0008 (Final Amendment) dated January 5, 2022; and WSP's professional judgment. WSP representatives performed the Phase I ESA in conformance with these criteria.

wsp

S[)

All definitions used in this summary have the same meanings as in the Report, and the use of this summary is subject to the limitations and conditions contained in the Report. The Report shall govern in the event of any inconsistency between this summary and the Report.

Property Description

As noted in the table above, the Subject Property encompasses 12 parcels, two of which are developed with buildings.

Parcel A is developed with over 20 buildings and/or structures (apartment units, laundry facilities, carports) associated with a multi-unit apartment building complex covering approximately 13 acres. The apartment building was constructed in 1985 and was undeveloped prior to its current use.

Parcel E is a multi-unit commercial building which is currently occupied by Image Dentistry, Veterans Benefit Administration, and Fast Signs which is approximately 4,000 square feet located on approximately 0.6 acres. The building was constructed in 2006 and was undeveloped prior to its current use.

The remaining parcels (B, C, F, G, O, P, Q, S, T, and U) of the Subject Property are, or are portions of, vacant undeveloped land ranging in size from approximately ½ to 2 acres. In addition, a fenced in area with a T-Mobile cell phone tower and associated equipment is located at the northeast corner of parcel U.

Recognized Environmental Conditions

The Phase I ESA has revealed no evidence of RECs in connection with the Subject Property.

Controlled Recognized Environmental Conditions

The Phase I ESA has revealed no evidence of CRECs in connection with the Subject Property.

Historic Recognized Environmental Conditions

The Phase I ESA has revealed no evidence of HRECs in connection with the Subject Property.

De minimis Conditions

The following de minimis conditions was identified in connection with the Subject Property:

• Minor staining was noted beneath what appeared to be a non-operational truck in the parking lot of Parcel E. However, the staining is considered to be de minimis as the concrete paved parking area appeared to be in good condition.

Data Gaps

The following data gap was identified as a part of this assessment:

WSP was unable to interview any previous property owners or occupants of the Subject Property; however, sufficient information was available through other sources to determine historical operations that were conducted at the Subject Property. Therefore, this data gap is not considered significant and does not affect WSP's ability to identify recognized environmental conditions at the Subject Property.



Table of Contents

1.0	INTR	ODUCTION	2
	1.1	Purpose	2
	1.2	Scope of Services	3
	1.2.1	Records Review	3
	1.2.2	Site Reconnaissance	4
	1.2.3	Interviews	4
	1.2.4	Report Preparation	4
	1.3	Special Terms and Conditions	4
	1.4	User Reliance	4
2.0	PROF	PERTY DESCRIPTION	5
	2.1	Location and Legal Description	5
	2.2	Site and Vicinity General Characteristics	5
	2.3	Current Use of the Subject Property	5
	2.4	Descriptions of Structures, Roads, and Other Improvements on the Subject Property	6
	2.5	Current Use of the Adjoining Properties	6
3.0	USEF	PROVIDED INFORMATION	8
	3.1	Environmental Cleanup Liens	8
	3.2	Activity and Use Limitations	8
	3.3	Specialized Knowledge or Experience of the User	8
	3.4	Relationship of the Purchase Price to the Fair Market Value	8
	3.5	Commonly Known or Reasonably Ascertainable Information	8
	3.6	The Degree of Obviousness or the Presence of Contamination	9
4.0	RECO	ORDS REVIEW	10
	4.1	Physical Setting Sources	10
	4.1.1	Sources Reviewed	10
	4.1.2	Geologic and Hydrogeologic Setting	10



	4.1.3	Surface Water and Hydrologic Setting	10
	4.2	Standard Environmental Record Sources, Federal and State	10
	4.2.1	Subject Property Database Listing	12
	4.2.2	Off-Site Properties Database Listings	12
	4.2.2.1	Adjoining and Surrounding Properties	12
	4.2.2.2	Orphan Sites	12
	4.2.3	Regulatory Agency File and Records Review	12
	4.3	Additional Environmental Record Sources	13
	4.4	Historical Use Information on the Subject Property	13
	4.4.1	Subject Property Historical Use Summary	13
	4.4.2	Standard Historical Records	13
	4.4.2.1	Aerial Photographs Review	13
	4.4.2.2	Sanborn [©] Fire Insurance Map Review	14
	4.4.2.3	Property Tax Files	14
	4.4.2.4	Recorded Land Title Records/Environmental Lien Search	14
	4.4.2.5	Historical Topographic Map Review	14
	4.4.2.6	Local City Directories	15
	4.4.2.7	Zoning and Land Use Records	15
	4.4.2.8	Municipal or County Records	15
	4.5	Historical Use Information on Adjoining Properties	
5.0	SITE	RECONNAISSANCE	17
	5.1	Methodology and Limiting Conditions	17
	5.2	General Site Setting	17
	5.2.1	Current Use of the Subject Property	17
	5.2.2	Past Use of the Subject Property	17
	5.2.3	General Description of Structures	17
	5.2.4	Roads	18
	5.2.5	Potable Water Supply	18
	5.2.6	Sewage Disposal System	18



	5.3	Exterior Observations	18
	5.3.1	Storage Tanks	18
	5.3.2	Odors	18
	5.3.3	Pools of Liquid	18
	5.3.4	Drums	18
	5.3.5	Hazardous Substances and Petroleum Product Containers	18
	5.3.6	Unidentified Substance Containers	19
	5.3.7	Evidence of Polychlorinated Biphenyls	19
	5.3.8	Heating/Cooling	19
	5.3.9	Stains or Corrosion	19
	5.3.10	Drains and Sumps	19
	5.3.11	Pits, Ponds, or Lagoons	19
	5.3.12	Stained Soil or Pavement	19
	5.3.13	Stressed Vegetation	19
	5.3.14	Solid Waste Disposal	19
	5.3.15	Wastewater and Stormwater	20
	5.3.16	Wells	20
	5.3.17	Septic Systems	20
	5.3.18	Other Interior and Exterior Observations	20
	5.4	Off-Site Observations	20
	5.4.1	Adjoining Properties	20
	5.4.2	Other Surrounding Properties	20
	5.5	INTERVIEWS	20
	5.6	Overview	20
6.0	DISC	USSION	21
	6.1	Findings and Opinions	21
	6.1.1	Recognized Environmental Conditions	21
	6.1.2	Controlled Recognized Environmental Conditions	21



	6.1.3	Historical Recognized Environmental Conditions	∠ ۱
	6.1.4	De Minimis Conditions	21
	6.2	Additional Investigation	21
	6.3	Limiting Conditions/Deviations	21
	6.4	Data Gaps	21
7.0	CONC	CLUSIONS	23
	7.1	Recognized Environmental Conditions	23
	7.2	Controlled Recognized Environmental Conditions	23
	7.3	Historical Recognized Environmental Conditions	23
	7.4	De Minimis Conditions	23
8.0	REFE	RENCES	24
9.0	QUAL	IFICATIONS AND SIGNATURES OF ENVIRONMENTAL PROFESSIONALS	25
TAB	LES		
Tabl		mmary of Off-Site Facilities Identified in Database Review, Sunnymead Master Drainage Plan IDP) Line F and Line F-7	27

FIGURES

Figure 1 Figure 2

Vicinity Map Subject Property Layout

APPENDICES

Legal Description of the Subject Property Federal and State Regulatory Database Search
Historical Documentation
Photographs Recorded During the Subject Property Inspection
User Questionnaire
Resumes of Environmental Professionals



ACRONYMS

ACM Asbestos-containing materials

AAI All Appropriate Inquiries

ASTM American Society for Testing and Materials

AULs Activity and Use Limitations
CORRACTS Corrective Action Report

CERCLIS Comprehensive Environmental Response, Compensation and Liability Information

System

CFR Code of Federal Regulations

CREC Controlled Recognized Environmental Condition

EDR Environmental Data Resources
EP Environmental Professional

ERNS Emergency Response Notification System

ESA Environmental Site Assessment

HREC Historical Recognized Environmental Condition

INST CONTROL Institutional Controls LBP Lead-based paint

LUST Leaking Underground Storage Tank

MEK Methyl ethyl ketone

NFRAP No Further Remedial Action Planned

NPL National Priorities list
OTS One-time shipment
PCB Polychlorinated biphenyl

PCi/L curies per liter

RCRA Resource Conservation and Recovery Act
REC Recognized Environmental Condition

SHWS State Hazardous Waste Site SWF/LF Solid Waste Facility/Landfill

TSDF Treatment Storage and Disposal Facility

USEPA United States Environmental Protection Agency

USGS US Geological Survey
UST Underground Storage Tank
VCP Voluntary Cleanup Program



1.0 INTRODUCTION

1.1 Purpose

City of Moreno Valley, the User, retained WSP USA, Inc. (WSP) to perform a Phase I Environmental Site Assessment (ESA) of the Sunnymead Master Drainage Plan (MDP) Line F and Line F-7 property generally bounded by Graham Street to the east, Frederick Street to the west, Hemlock Avenue to the north and Eucalyptus Avenue to the south (the Subject Property) including specific properties as illustrated on Figures 1 and Figure 2, and as listed in the table below:

Map ID	APN	ADDRESS
Α	292-250-005	23195 HEMLOCK AVE
В	292-250-013	NA
С	292-250-012	NA
E	292-250-020	23205-23209 SUNNYMEAD BLVD
F	292-022-002	12751 SUNNYMEADOWS DR
G	292-022-011	NA
0	292-072-031	NA
Р	292-061-010	NA
Q	292-032-011	NA
S	292-241-003	23278 OLIVEWOOD PLAZA DR
Т	292-241-015	NA
U	292-241-006	NA

The purpose of the Phase I ESA is to identify recognized environmental conditions (RECs) in connection with the Subject Property, to the extent feasible, pursuant to the processes prescribed in the ASTM Practice E 1527-13 entitled "Standard Practice for Environmental Site Assessments: Phase I Environmental Site Assessment Process" (ASTM Standard); EPA Rule entitled "Standards and Practices for All Appropriate Inquiries, Final Rule" (AAI Rule), 40 CFR Part 312; the WSP Proposal dated August 30, 2021 (the Proposal); the fully executed Second Amendment to Project Specific Agreement for On-Call Professional Consultant Services for Sunnymead MDP Line F and Line F-7 Project No. 804 0008 (Final Amendment) dated January 5, 2022; and WSP's professional judgment. WSP representatives performed the Phase I ESA in conformance with these criteria.

The AAI Rule states that the ASTM Standard may be used to comply with the requirements of the AAI Rule, so, whenever reference is made in this Report to the ASTM Standard, it shall include the AAI Rule.



The ASTM Standard defines RECs as "the presence or likely presence of any hazardous substances or petroleum products in, on, or at a property (1) due to release to the environment, (2) under conditions indicative of a release to the environment, or (3) under conditions that pose a material threat of a future release to the environment."

In addition to identifying RECs, the purpose of the Phase I ESA also includes identification of the following conditions:

- A Controlled Recognized Environmental Condition (CREC) is a recognized environmental condition resulting from a past release of hazardous substances or petroleum products that has been addressed to the satisfaction of the applicable regulatory authority, with hazardous substances or petroleum products allowed to remain in place subject to the implementation of required controls. The identification of a CREC does not imply that WSP has evaluated or confirmed the adequacy, implementation, or continued effectiveness of the required control(s).
- A Historical Recognized Environmental Condition (HREC) is a past release of any hazardous substances or petroleum products that has occurred in connection with the property and has been addressed to the satisfaction of the applicable regulatory authority or meeting unrestricted use criteria established by a regulatory authority, without subjecting the property to any required controls (for example, property use restrictions, activity and use limitations, institutional controls, or engineering controls). WSP's rationale for considering these environmental conditions as HRECs is based solely on the information stated herein. Designation as a HREC, however, does not preclude the potential for the condition to affect the Subject Property.
- De minimis conditions are not recognized environmental conditions. De minimis conditions generally do not present a threat to human health or the environment and generally would not be the subject of an enforcement action if brought to the attention of appropriate governmental agencies.

1.2 Scope of Services

The scope of services for the Phase I portion of this ESA consisted of the following tasks:

1.2.1 Records Review

- Reviewing available property information to confirm the legal description and location of the Subject Property (Appendix A).
- Reviewing environmental record sources including federal and state regulatory databases to identify facilities
 with past or current regulatory enforcement actions within applicable distances of the Subject Property as
 defined in the ASTM Standard. The regulatory database search report is included in Appendix B.
- Reviewing physical setting information sources to identify information about the geologic, hydrogeologic, hydrologic, and topographic conditions in the area of the Subject Property. The U.S. Geological Survey (USGS) 7.5-minute topographic map of the area of the Subject Property is shown on Figure 1.
- Reviewing historical record sources to identify past land use activities at the Subject Property and surrounding properties. Selected historical information obtained during performance of the Phase I ESA investigation is included in Appendix C.



1.2.2 Site Reconnaissance

Performing a visual inspection of the Subject Property and surrounding properties to identify potential sources
of chemical and petroleum contamination such as aboveground storage tanks (ASTs), underground storage
tanks (USTs), and potential sources of polychlorinated biphenyls (PCBs), chemicals, and hazardous
materials. Surficial evidence of potential RECs such as stressed vegetation, stained soils, and/or stained
paving was also evaluated. Photographs recorded during the site reconnaissance are included in Appendix D.

1.2.3 Interviews

 Interviewing available individuals with knowledge of current or historical use, storage, or disposal of potentially hazardous materials or other environmentally related activities on or adjacent to the Subject Property. Userprovided information is included in Appendix E.

1.2.4 Report Preparation

Preparing a report that documents the findings, opinions, and conclusions of the Phase I ESA conducted at
the Subject Property (the Report). The Report provides the supporting documentation and references for
those findings, opinions, and conclusions. Resumes for the environmental professionals that performed the
assessment and prepared this Phase I ESA Report are included in Appendix F.

WSP performed our services in accordance with the following principles, which are an integral part of the ASTM Standard. (A) No environmental site assessment can wholly eliminate uncertainty regarding the potential for RECs in connection with a property. Performance of this ESA is intended to reduce, but not eliminate, uncertainty regarding the potential for RECs in connection with the Subject Property, and the ASTM Standard recognizes reasonable limits of time and cost. (B) "All appropriate inquiry" does not mean an exhaustive assessment of a property. WSP performed this ESA in conformance with the ASTM Standard's principle of identifying a balance between the competing goals of limiting the costs and time demands inherent in performing an ESA and the reduction of uncertainty about unknown conditions resulting from additional information. (C) Not every property warrants the same level of assessment - the type of property subject to the assessment, the expertise and risk tolerance of the user, and the information developed in the course of the inquiry guided the appropriate level of assessment for this ESA. (D) ESAs must be evaluated based on the reasonableness of judgments made at the time and under the circumstances in which they were made. Subsequent ESAs should not be considered valid standards to judge the appropriateness of any prior assessment based on hindsight, new information, use of developing technology or analytical techniques, or other factors.

1.3 Special Terms and Conditions

No special terms and conditions are applicable to this ESA.

1.4 User Reliance

WSP has prepared this Report at the request of the User for the purpose identified by the User in Section 3.0. Use of the information contained in this Report by anyone other than the User is permissible only with the prior written authorization to do so from WSP and User and only under the conditions allowed by the ASTM Standard. WSP and Client is not responsible for independent conclusions, opinions, or recommendations made by others or otherwise based on the findings presented in this Report. The User Questionnaire is included in Appendix E.



2.0 PROPERTY DESCRIPTION

2.1 Location and Legal Description

The Subject Property is generally bounded by Graham Street to the east, Pigeon Pass Road/Frederick Street to the west, Hemlock Avenue to the north and Eucalyptus Avenue to the south in the city of Moreno Valley, California. The Subject Property is located on the United States Geological Survey (USGS) 7.5-minute, TP, Riverside East and E, Sunnymead, 2018, topographic quadrangle map, as shown on Figure 1. As noted previously and as shown on Figure 2, the Subject Property includes multiple properties including APNs: 292-250-005, 292-250-013, 292-250-012, 292-250-020, 292-022-001, 292-072-031, 292-061-010, 292-032-011, 292-241-003, 292-241-015, and 292-241-006. As provided by the County of Riverside Assessor's on-line property search, the legal descriptions for each of the APNs associated with the Subject Property are provided in Appendix A.

2.2 Site and Vicinity General Characteristics

The Subject Property consists of approximately 26 acres of both undeveloped vacant land and developed land. The Subject Property is located in a predominantly residential area, with some commercial properties in the area. The layout of the Subject Property is shown on Figure 2.

2.3 Current Use of the Subject Property

According to the County of Riverside Assessor, the Subject Property uses are identified below.

Map ID	APN	ADDRESS	PROPERTY TYPE	ACREAGE
А	292-250-005	23195 HEMLOCK AVE	APARTMENTS	12.95
В	292-250-013	NA	VACANT COMMERCIAL LAND	3.22
С	292-250-012	NA	VACANT COMMERCIAL LAND	1.37
E	292-250-020	23205-23209 SUNNYMEAD BLVD	OFFICE-GENERAL	0.62
F	292-022-002	12751 SUNNYMEADOWS DR	SINGLE FAMILY DWELLNG	0.46
G	292-022-011	NA	VACANT RESIDENTIAL LAND	2.17
0	292-072-031	NA	VACANT RESIDENTIAL LAND	0.55
Р	292-061-010	NA	VACANT RESIDENTIAL LAND	1.68
Q	292-032-011	NA	VACANT RESIDENTIAL LAND	0.76
S	292-241-003	23278 OLIVEWOOD PLAZA DR	VACANT RESIDENTIAL LAND	1.06
Т	292-241-015	NA	VACANT RESIDENTIAL LAND	0.97
U	292-241-006	NA	VACANT RESIDENTIAL LAND	0.44



2.4 Descriptions of Structures, Roads, and Other Improvements on the Subject Property

The Subject Property encompasses 12 parcels, two of which are developed with buildings.

Parcel A is developed with over 20 buildings and/or structures (apartment units, laundry facilities, carports) associated with a multi-unit apartment building complex. Access to the Subject Property is through one of the four gated driveways on the north side of the complex. The Subject Property is surrounded by a wrought iron fence along the north and concrete block walls to the east, south, and west. The driveways and interior roads leading to the carports are asphalt paved. In addition, a large portion of the perimeter and interior portion of the Subject Property are covered by landscaping and/or grass/dirt surfaces. The apartment buildings (both one-story and two-story) and the laundry buildings appear to be slab on grade buildings with stucco exterior construction. The stormwater flows overland from the northern portion towards the south. One stormwater drain was noted in one of the interior roads on the west portion of the Subject Property. Additionally, two stormwater drainage culverts enter the Subject Property just east of the westernmost set of apartment buildings, along the north boundary where the drainage pathway exits through a large pipe at the southwest corner of the Subject Property.

Parcel E is a multi-unit commercial building which is currently occupied by Image Dentistry, Veterans Benefit Administration, and Fast Signs which is approximately 4,000 square feet. Access to the Subject Property is through the concrete paved parking lot on the east side of the building. The combination one-story and two-story structure appears to be slab on grade with concrete masonry and/or stucco exterior construction. Stormwater drainage flows from the paved areas to the center of the parking lot where it slopes towards the south before leaving the Subject Property through openings in concrete block wall to Parcels F and/or G.

The remaining parcels (B, C, F, G, O, P, Q, S, T, and U) of the Subject Property are, or are portions of, vacant undeveloped land. In addition, a fenced in area with a T-Mobile cell phone tower and associated equipment is located at the northeast corner of parcel U. Parcels B, C, S, T, and U can be access from Sunnymead Blvd and/or Olive Wood Plaza Dr. At the north side of the Subject Property, parcels B, C, S, T and U are bounded by a concrete wall adjacent to the 60 Freeway. The remaining vacant parcels are accessed through a chain link gate/fence from the adjoining property west of Parcel E. Subject Property Parcels F, G, O, P, and Q are surrounded by a combination of wood, concrete block, and/or chain link fencing adjacent to the adjoining residential and/or commercial properties. Stormwater flows from both the aboveground runoff and the culvert piping from Parcel E and is directed south towards the concrete paved storm channel beginning on Parcel O. Parcel O is the only area with pavement, the remaining parcels of this group are unpaved.

2.5 Current Use of the Adjoining Properties

The adjoining property uses are described below:

- North The Subject Property at Parcel A is bounded to the north by commercial mixed use (America's Tire, A&S Smog, Pengson Professional Building, Hemlock Wester States Storage) and residential properties.
- East The Subject Property is bounded to the northeast by residential properties and a church; commercial
 mixed use at parcels B, S, and U (Castaneda's Mexican food, Olivewood Child Development Center, Kinder
 Care Learning Center, Comfort Suites Hotel, and MNT Professional Building); and residential properties for
 parcels E, F G, O, P, and Q.



- South The Subject Property is bounded to the south by the remainder of Parcel O outside the project area and by subsequent chain link fencing at Eucalyptus Ave.
- West The Subject Property is bounded to the northwest at Parcel A by commercial mixed use (Valvoline, Massage, Jazzy's Hair Salon, and Western Dental & Orthodontics); west of Parcel C by commercial use (Chuck E. Cheese); west of Parcel E by Eastern Municipal Water District's Pump House enclosure; and west of the remaining southern parcels mainly by residential properties and commercial mixed use (multi-unit office buildings, Green Physical Therapy, Inland Psychiatric Medical Group, Cajon Medical Group Internal Medicine)



3.0 USER PROVIDED INFORMATION

The ASTM Standard defines the User as the party seeking to use Practice E1527 to complete an ESA of the Subject Property. The ASTM Standard requires the User to provide certain information to the environmental professional. WSP provided a User Questionnaire to facilitate the transfer of this information to WSP. The User Questionnaire was provided to Claudia Manrique, Associate Planner of the City of Moreno Valley, who responded by e-mail about the Subject Property.

3.1 Environmental Cleanup Liens

WSP representatives asked the User if a search of recorded land title records or judicial records identified any environmental cleanup liens against the Subject Property that are filed or recorded under federal, tribal, state or local law.

The User responded "No."

3.2 Activity and Use Limitations

WSP representatives asked the User about their knowledge of activity and use limitations (AULs), such as engineering controls, land use restrictions or institutional controls that are in place on the Subject Property or that have been filed or recorded in a registry under federal, tribal, state or local law.

The User responded "No."

3.3 Specialized Knowledge or Experience of the User

WSP representatives asked the User if they had any specialized knowledge or experience related to the Subject Property that would assist the environmental professional in identifying conditions indicative of releases or threatened release.

The User responded "No."

3.4 Relationship of the Purchase Price to the Fair Market Value

Based on the scope of work associated with this Phase I ESA, this question was determined to not be applicable.

3.5 Commonly Known or Reasonably Ascertainable Information

WSP representatives asked the User if they were aware of commonly known or reasonably ascertainable information about the Subject Property that would assist the environmental professional in identifying conditions indicative of releases or threatened releases. WSP representatives asked the following questions:

a) Do you know the past uses of the Subject Property?

The User responded, "No."

b) Do you know of specific chemicals that are present or once were present at the Subject Property?

The User responded, "No."



- c) Do you know of spills or other chemical releases that have taken place at the Subject Property?

 The User responded, "No."
- d) Do you know of any environmental cleanups that have taken place at the Subject Property?

 The User responded, "No."

3.6 The Degree of Obviousness or the Presence of Contamination

WSP representatives asked the User if, based on User's knowledge and experience related to the Subject Property, there are any obvious indicators that point to the presence or likely presence of contamination at the Subject Property.

The User responded, "No."



4.0 RECORDS REVIEW

4.1 Physical Setting Sources

4.1.1 Sources Reviewed

The following sources were reviewed to obtain information on the physical setting of the Subject Property area:

- EDR, The EDR Radius Map[™] with Geocheck[®], Sunnymead, Graham/Hemlock, Moreno Valley, CA 92557 Inquiry Number; 6994778.2s dated May 25, 2022
- EDR, The EDR Aerial Photo Decade Package, Graham/Hemlock, Moreno Valley, CA 92557 Inquiry Number; 6994778.8 dated May 25, 2022.
- EDR, EDR Historical Topographic Map Report, Sunnymead, Graham/Hemlock, Moreno Valley, CA 92557 –
 Inquiry Number; 6994778.4 dated May 25, 2022
- General Topographic Setting of the Area

The Subject Property is located approximately 1,650 feet above mean sea level, as shown on the 2018 Riverside East/Sunnymead topographic quadrangle map. The area of the Subject Property slopes gradually to the south.

4.1.2 Geologic and Hydrogeologic Setting

According to the EDR Report, surficial soils at the Subject Property are comprised of Ramona soils with sandy loam texture. In addition, the United States Department of Agriculture (USDA, 2022) also identifies additional sandy loam soils including Exeter, Greenfield, Handford (coarse sandy loam), Monserate, and Placentia. These are moderately well and well drained soils that exhibit moderate infiltration rates.

Groundwater flow direction is typically influenced by surface topography, hydrology, hydrogeology, and characteristics of the soil and wells. Eleven groundwater monitoring water wells were plotted approximately 1/8 to ½ mile south/southwest of the Subject Property with depth to groundwater reported approximately 75 ft bgs in 2009; however, the direction of groundwater flow data for the Subject Property was not available. Shallow groundwater flow likely follows the topographic gradient towards the south of the Subject Property. No water wells were plotted on the Subject Property in the EDR database.

4.1.3 Surface Water and Hydrologic Setting

According to the 2015 topo map for Sunnymead, the Poorman Reservoir is located approximately 1 mile north/northeast and the Governor Edmund G Brown E Br California Aqueduct Is located approximately ½ mile southwest of the Subject Property. Additionally, there are several unnamed water bodies within 1 ½ miles of the Subject Property.

4.2 Standard Environmental Record Sources, Federal and State

WSP retained Environmental Data Resources, Inc. (EDR) of Shelton Connecticut to perform an environmental regulatory database search of the general area of the Subject Property. The search results are presented in *The EDR Radius Map Report with Geocheck*® (EDR, 2022a) which is presented in Appendix B. In accordance with the search requirements of the ASTM Standard E-1527-13, WSP representatives reviewed the federal and state regulatory agency records listed below to identify the use, generation, storage, treatment, or disposal of hazardous substances or petroleum products, or release incidents of such materials that might impact the Subject Property. Subject property database listings are presented below. A summary of significant listings in the



environmental regulatory database report on properties with the potential to impact the Subject Property is presented below and in Table 1. The following is a listing of ASTM Standard databases reviewed during the Phase I ESA.

Federal ASTM Standard Databases

Database	Approximate Minimum Search Distance	
Federal NPL (National Priorities List)	1.0 mile	
Federal delisted NPL site list	1.0 mile	
Federal Comprehensive Environmental Response, Compensation and Liability Information System (CERCLIS) site list	0.5 mile	
Federal CERCLIS-No Further Remedial Action Planned (NFRAP) site list	0.5 mile	
Federal Resource Conservation and Recovery Act (RCRA) CORRACTS (Corrective Action Report) facilities list	1.0 mile	
Federal RCRA non-CORRACTS Treatment Storage and Disposal (TSD) facilities list	1.0 mile	
Federal RCRA Generators list	0.25 mile	
Federal Institutional Control/Engineering Control Registries	0.5 mile	
Federal Emergency Response Notification System (ERNS) list	Subject Property	

State and Tribal ASTM Standard Databases

Database	Approximate Minimum Search Distance	
State and tribal hazardous waste sites identified for investigation or remediation: NPL – equivalent sites	1.0 mile	
State and tribal hazardous waste sites identified for investigation or remediation: CERCLIS – equivalent sites	1.0 mile	
State and tribal landfill and/or solid waste disposal site list	0.5 mile	
State and tribal leaking storage tank lists	0.5 mile	
State and tribal registered storage tank lists	0.25 mile	



Database	Approximate Minimum Search Distance	
State and tribal voluntary cleanup sites	0.5 mile	
State and tribal Brownfield sites	0.5 mile	

4.2.1 Subject Property Database Listing

The Subject Property was listed in the following databases searched by EDR (see Table 1):

- RCRA NonGen/NLR The Subject Property (23209 Sunny Mead Blvd / Parcel E) is listed in the database as not generating federal hazardous waste as of 2020. No violations were found.
- The remaining APNs associated with the Subject Property were not identified in the database listings.

4.2.2 Off-Site Properties Database Listings

Listings for off-site facilities are described in Table 1 and summarized below if they represent an environmental concern for the Subject Property.

4.2.2.1 Adjoining and Surrounding Properties

None of the off-site listings represent an environmental issue for the Subject Property.

There were no adjoining property listings of concern based on the information provided in the EDR report and a review of other information for the adjoining properties. See Table 1 for additional information on adjoining properties.

4.2.2.2 Orphan Sites

In addition to the sites and facilities typically listed in an EDR report, EDR provides a list of sites and facilities that could not be mapped due to poor or inadequate site address information. These are referred to as "orphan sites." The EDR report identified five orphan sites. The orphan sites are listed on various databases including Cleanup Program Site (CPS-SLIC), Clandestine Drug Labs (CDL), Superfund Enterprise Management System Archive (SEMS-ARCHIVE), and Recovered Government Archive Leaking Underground Storage Tank (RGA LUST). One orphan site listed as a CDL site at 23120 Sunnymead Blvd, Travel Inn #222 identifies its location approximately 0.05 miles west of the Subject Property at Parcel C. However, no further information was located in the GeoTracker or the Envirostor online databases. Based on location of the remaining orphan sites, it is unlikely that they pose an environmental risk to the Subject Property.

4.2.3 Regulatory Agency File and Records Review

Based on the status of the Subject Property and/or adjoining property listings in the EDR Database Report, available files from the State Water Resources Control Board and/or the Department of Toxic Substances Control were reviewed using the online databases, GeoTracker and Envirostor, respectively. In addition, requests for information were also submitted to the Riverside County Department of Environmental Health under the Freedom of Information Act (FOIA).



Records were not available for the Subject Property. However, records were reviewed for some of the adjoining properties including GeoTracker and Envirostor online databases as well as electronic records provided by the County of Riverside Environmental Health Department. A summary of the available information is discussed in Section 4.5 and Table 1 and/or referenced in applicable sections of this Report. Select records from these sources are included in Appendix B.

4.3 Additional Environmental Record Sources

Additional environmental record sources were not available for the Subject Property.

4.4 Historical Use Information on the Subject Property

The following is a summary of historical use information for the Subject Property based on information obtained from the Subject Property reconnaissance, a review of aerial photographs, historical topographic maps, and available records for the Subject Property.

4.4.1 Subject Property Historical Use Summary

As noted previously, the Subject Property includes 12 parcels only two of which, Parcel A and Parcel E, have buildings and/or structures present. The remaining parcels are vacant and undeveloped. According to the Riverside County Tax Assessor, Parcel A was listed as an apartment building with 5-10 units as noted in an assessment from 1983. Building records identify connection to sewer in 1984 and final building permit dated in 1985. Further development was noted in aerial photographs beginning in 1985 to the current day multi-unit residential/apartment complex. Additionally, according to City of Moreno Valley Community Development Department – Building Division, Parcel E was connected to the sewer in 2005 and first developed as general office space in 2006.

4.4.2 Standard Historical Records

4.4.2.1 Aerial Photographs Review

Historical aerial photographs were obtained from EDR (EDR 2020b) for the years 1938, 1959, 1967, 1978, 1985, 1989, 1994, 2002, 2006, 2009, 2012, and 2016. Copies of the EDR historical aerial photographs are included in Appendix C. The following bullets summarize the area's development over time, as pictured in each photograph:

- 1938: The Subject Property and surrounding areas appear to be mostly undeveloped, with the exception of the land west of the northern portion of the Subject Property that appears to be developed for agricultural use with some evidence of buildings. Roads are present in the vicinity of the Subject Property: one road is present trending west/east through the center of the Subject Property and other roads are present west, north, and east (on the northern portion) of the Subject Property.
- 1959 The Subject Property is similar to the 1938 aerial photograph, with the exception of the development
 of several new buildings on the land west of the northern portion of the Subject Property replacing a majority
 of the previous agricultural land. One new building is present southeast of the intersection of two roads
 located west of the Subject Property.
- 1967: The Subject Property is similar to the 1959 aerial photograph with the exception of further
 development of roads including a west-east trending road located at the northern end of the Subject
 Property. In addition, what appears to be a highway/freeway is present trending west-east through the



northern portion of the Subject Property. Further developments of new buildings/structures are present in the land west of the northern portion of the Subject Property and an additional structure is present and located southeast of the intersection of two roads located west of the Subject Property.

- 1978: The Subject Property appears generally similar to the 1967 aerial photograph.
- 1985: The Subject Property appears to have been developed with new buildings/structures along the northern portion, north of the highway/freeway, as well as a few new buildings/structures present just south of the highway/freeway. The adjoining properties on the southern portion of the Subject Property appear to have been developed with residential buildings.
- 1989: The Subject Property appears to be further developed to the northwest with two new building/structures and several buildings/structures just north for the freeway. In addition, further development of numerous buildings/structures are present north of the Subject Property. Further development of additional buildings/structures is present and located southeast of the intersection of two roads located west of the Subject Property and south of the freeway.
- 1994; The Subject Property appears generally similar to the 1989 aerial photograph. However, it appears
 that additional development is present at the adjoining southwest portion of the Subject Property.
- 2002: The Subject Property appears generally similar to the 1994 aerial photograph.
- 2006: The Subject Property appears generally similar to the 2002 aerial photograph. However, it appears
 that additional buildings/structures are present on the northwest and north/northeast adjoining properties.
- 2009, 2012, and 2016: The Subject Property appears generally similar to the 2006 aerial photograph.

4.4.2.2 Sanborn[©] Fire Insurance Map Review

WSP representatives requested a Certified Sanborn[©] Map Report from EDR (EDR 2020c). The complete holdings of the Sanborn Library, LLC. collection were searched for records of the Subject Property. No fire insurance maps covering the Subject Property were found. A copy of the "no coverage" report is included in Appendix C.

4.4.2.3 Property Tax Files

WSP representatives reviewed available online property tax records for the Subject Property. According to information available through the County of Riverside Assessor's online mapping tool, the Subject Property location extends across twelve, or a portion thereof, parcels of land with individual property owners as identified in Appendix A.

A copy of the online property tax documentation, including the legal description, is included in Appendix A.

4.4.2.4 Recorded Land Title Records/Environmental Lien Search

A review of land title records or an environmental lien search was not included within the scope of work for this assessment.

4.4.2.5 Historical Topographic Map Review

Historical USGS topographic quadrangle maps were obtained from EDR (EDR 2020d) for the years 1901, 1942, 1943, 1947, 1953, 1967, 1973, 1980, 2012, 2015, and 2018. Copies of the EDR historical topographic maps are



included in Appendix C. The following developments were apparent from reviewing the historical topographic maps:

- 1901: The Subject Property and surrounding area appear to be undeveloped. Note the area to the east of the Subject Property is unmapped.
- 1942: The Subject Property and surrounding area appear generally similar to the 1901 topographic map with the addition of a stream/waterbody identified trending north-south. In addition, the 60 Freeway bisects the northern portion of the Subject Property and roads are present along the west, north, and east sides of the Subject Property that are north of the 60 Freeway. It appears that several buildings/structures and agricultural areas are present northeast of the Subject Property.
- 1943: The Subject Property is unmapped.
- 1947: The Subject Property and surrounding area appear generally similar to the 1942 topographic map. However, the eastern side of the topographic map is unmapped.
- 1953: The Subject Property and surrounding area appear generally similar to the 1942 topographic map.
- 1967: The Subject Property and surrounding area appear generally similar to the 1942 topographic map. A
 road is present west of the Subject Property. In addition, it appears the east/northeast adjoining property is
 further developed with roads and structures.
- 1973: The Subject Property is unmapped. However, the east/north adjoining property appears generally similar to the 1967 topographic map.
- 1980: The Subject Property and surrounding area appear generally similar to the 1967 topographic map.
- 2012, 2015, and 2018: The Subject Property and surrounding area appear generally similar to the 1980 topographic map and have a network of numerous roads present. Buildings/structures are not depicted/present on the topographic map. Therefore, the level of detail on the map does not allow for interpretation.

4.4.2.6 Local City Directories

WSP representatives obtained local city directories from EDR (EDR 2020e) for the years 1990, 1992, 1995, 2000, 2005, 2010, 2014, and 2017. A copy of the EDR City Directory report is included in Appendix C. No cross streets were identified, and Hemlock was the only street searched.

The only portion of the Subject Property identified in the City Directories was associated with 23195 Hemlock Ave (Parcel A). The listings include first and last names which appears to be associated with a residential property and they appear in the directories for 1992, 1995, 2000, 2005, 2010, 2014, and 2017.

4.4.2.7 Zoning and Land Use Records

The City of Moreno Valley Community Development website shows the Subject Property zoned as a combination of Corridor Mixed Use (CC), Suburban Residential (R5), and Medium-High Residential (R15)

4.4.2.8 Municipal or County Records

WSP submitted a formal request to the Riverside County Department of Environmental Health and used the online portal for the City of Moreno Valley Development Services for the following:



- files or records regarding Riverside County Department of Environmental Health inspections, complaints, hazardous materials, underground storage tanks, chemical inventories, spills/cleanups, previous site investigations, and other environmental issues. WSP received a list of available documents, reviewed it for relevant information and incorporated this information into the report where applicable.
- files or records from the City of Moreno Valley Development Services included records from building and safety, code compliance, planning, and fire prevention. WSP received a list of available documents, reviewed it for relevant information and incorporated this information into the report where applicable.

4.5 Historical Use Information on Adjoining Properties

The following is a summary of historical use information for adjoining properties based on information obtained from the review of historical documents.

- North: The majority of the adjoining properties to the north of the Subject Property have been developed since at least 1985, with some parcels developed with what appears to be mainly residential with one commercial property to the northwest. Further developments increase over the years with the exception some north adjoining properties that are not developed until at least 2006.
- South: A road bisecting the Subject Property and the adjoining properties, assumed to be the present day Sunnymead Blvd, is present since at least 1938. The 60 Freeway was developed since at least 1942. The area to the south of the Subject Property was developed since at least 1985 with what appears to residential to the south along the west adjacent channel. The adjoining properties to the south were developed with what appeared to be residential use and vacant land to the southwest since at least 1985. The southwest adjoining property was developed with what appears to be commercial use since at least 1994.
- East: The adjoining properties to the northeast of the Subject Property have been developed since at least 1959 with what appears to be residential use. The east/southeast adjoining properties are undeveloped and/or possibly used for agriculture until the majority of the adjoining properties are developed with what appears to be residential use since at least 1985. The east adjoining properties located between Sunnymead Blvd and the 60 Freeway appear to have further development of commercial structures beginning in the mid-80s.
- West: The majority of the adjoining properties to the west have been developed with what appeared to be
 residential since at least 1985. Further development of southwest and northwest adjoining properties with
 what appears to be commercial use since at least 1994 and 2002, respectively.



5.0 SITE RECONNAISSANCE

WSP performed a visual assessment of the Subject Property to identify potential sources of chemical and petroleum contamination. The WSP representatives assessed surficial evidence of potential impacts such as waste or refuse dumping, stressed vegetation, stained soils, and/or stained paving. Photographs recorded during the site assessment are included in Appendix D.

5.1 Methodology and Limiting Conditions

Becky Sundilson of WSP performed the Subject Property reconnaissance on November 9, 2022 beginning at 08:30. The weather was sunny and clear and the temperature was approximately 70° Fahrenheit. WSP not accompanied during the Subject Property reconnaissance. WSP conducted a tour of accessible exterior areas of the Subject Property, followed by a driving tour of surrounding properties.

5.2 General Site Setting

The Subject Property is located in a primarily residential and commercial area, extending over 12 parcels of land. Parcel A of the Subject Property has a wrought iron fence, with four access gates on the north side of the property on Hemlock Ave. Parcels B, C, S, T, and U of the Subject Property are vacant undeveloped properties that can be accessed off of Sunnymead Blvd or Olivewood Plaza Drive. Parcel E of the Subject Property can be accessed from the entrance from Sunnymead Blvd. In addition, Parcels F, G, O, P, and Q can be accessed through a chain link fence/gate from the west adjoining property to Parcel E.

5.2.1 Current Use of the Subject Property

Parcel A of the Subject Property is identified as Segovia Apartments, a multiunit residential apartment complex. Parcel E is a multi-unit commercial building which is currently occupied by Image Dentistry, Veterans Benefit Administration, and Fast Signs. Parcels B, C, E, F, O, P, Q, S, T, and U of the Subject Property consist of vacant, unpaved, undeveloped land, with the exception of a concrete paved storm channel on Parcel O.

5.2.2 Past Use of the Subject Property

As noted previously, the Subject Property includes 12 parcels, only two of which, Parcel A and Parcel E, have buildings and/or structures present. The remaining parcels are vacant and undeveloped. According to the Riverside County Tax Assessor, Parcel A was listed as an apartment building with 5-10 units with an assessment in 1983. Further development was noted in aerial photographs beginning in 1985 to the current day multi-unit residential/apartment complex. Additionally, according to City of Moreno Valley Community Development Department, Parcel E was first developed as general office space in 2006.

5.2.3 General Description of Structures

Parcel A of the Subject Property is developed with over 20 buildings and/or structures (one-story and two-story apartment units, laundry facilities, and carports) which appear to be slab on grade buildings with stucco exterior construction. Parcel E is a multi-unit commercial building with both one-story and two-story units, encompassing approximately 4,000-square feet. The building on Parcel E appears to be slab on grade with concrete masonry and/or stucco exterior construction. The remaining parcels (B, C, E, F, G, O, P, Q, S, T, and U) of the Subject Property are, or are portions of, vacant undeveloped land. In addition, a fenced in area with a T-Mobile cell phone tower and associated equipment is located at the northeast corner of parcel U.



5.2.4 Roads

The Subject Property extends across 12 parcels starting with the northernmost Parcel A located between Hemlock Ave and the 60 freeway. Parcel A also has asphalt paved interior access roads leading from each of the four driveways throughout the apartment complex to the individual carports. The 60 freeway bounds Parcels B, C, S, T, and U to the north; Sunnymead Blvd bounds Parcels B and C to the south and Parcel E to the north; Olive Wood Plaza bounds Parcels S, T, and U to the south; and Eucalyptus bounds Parcel O to the south.

5.2.5 Potable Water Supply

The Subject Property receives potable water from the Eastern Municipal Water District. The developed portions of the Subject Property, Parcel A and Parcel E, have likely been connected to the potable water supply since original construction.

5.2.6 Sewage Disposal System

The Subject Property is connected to the sewer system managed by the Eastern Municipal Water District. The developed portions of the Subject Property, Parcel A and Parcel E, have likely been connected to the sewer system since 1983 and 2005, respectively according to Building Department Records. Septic systems were not observed during the site visit. As noted previously, the site visit was conducted from the exterior of the buildings. Therefore, the presence of interior wastewater was not observed.

5.3 Exterior Observations

WSP identified current or past activities likely to involve the use, treatment, storage, disposal, or generation of hazardous substances or petroleum products to the extent they were observed during the Subject Property visit or identified from the interviews or the records review. The substances and approximate quantities, types of containers (if any), and storage conditions are discussed in the following subsections.

5.3.1 Storage Tanks

WSP did not observe the presence of above ground storage tanks or underground storage tanks during the Subject Property visit.

5.3.2 Odors

WSP did not note odors of concern during the Subject Property visit.

5.3.3 Pools of Liquid

WSP did not observe pools of liquid during the Subject Property visit, except for ponded water likely due to the storm event that occurred during the previous 24-hours. In addition, what appeared to be storm water runoff was also observed in the culverts observed at Parcels A, F, G, O, P, and Q.

5.3.4 Drums

WSP did not observe the presence of drums during the Subject Property visit.

5.3.5 Hazardous Substances and Petroleum Product Containers

WSP did not observe the presence of hazardous substances and/or petroleum product containers. Several used 5-gallon buckets were present on the north part of Parcel G; however, these appeared to contain various trash and debris associated with a homeless encampment.



5.3.6 Unidentified Substance Containers

WSP did not observe substance containers during the Subject Property visit.

5.3.7 Evidence of Polychlorinated Biphenyls

Polychlorinated biphenyls compounds (PCBs) are typically associated with fluid-cooled (wet) electrical transformers, large capacitors, wet switch gear, and hydraulic oils manufactured between the early 1940s and the late 1970s. The use of PCBs in items sold in the United States was largely banned in 1978.

One pad-mounted transformer was observed on Parcel E. The transformer was likely installed around the time of building construction in 2006. Therefore, the transformer is not likely to contain PCBs. WSP did not observe evidence of PCB-containing equipment at the Subject Property during the site visit.

5.3.8 Heating/Cooling

As noted previously, this scope included conducting the site visit of the Subject Property from the exterior; therefore, the interior of the building structures was not observed. However, external air conditioning units were observed at Parcel A.

5.3.9 Stains or Corrosion

As noted previously, this scope included conducting the site visit of the Subject Property from the exterior; therefore, the interior of the building structures was not observed.

5.3.10 Drains and Sumps

As noted previously, this scope included conducting the site visit of the Subject Property from the exterior; therefore, the interiors of the building structures were not observed.

5.3.11 Pits, Ponds, or Lagoons

Minor pools of liquid were observed on various exterior portions of the Subject Property. The pools were created by storm water from the storm event the day prior to the site visit. No pits, ponds, or lagoons were observed on the Subject Property during the site visit.

5.3.12 Stained Soil or Pavement

No significantly stained soil or pavement was observed on the Subject Property during the site visit. Minor staining was noted beneath what appeared to be a non-operational truck in the parking lot of Parcel E. The staining is considered to be de minimis. The concrete paved parking area appeared to be in good condition.

5.3.13 Stressed Vegetation

WSP did not identify stressed vegetation during the Subject Property visit.

5.3.14 Solid Waste Disposal

WSP did not observe any areas that appeared to have unnatural fill or grading suggesting on-site solid waste disposal. On Parcel A and Parcel E, solid waste is accumulated in dumpsters and collected by Waste Management weekly.



5.3.15 Wastewater and Stormwater

As noted previously, this scope included conducting the site visit of the Subject Property from the exterior; therefore, the interiors of the building structures were not observed. However, evidence of sewer connection at both Parcel A and Parcel E were observed from the exterior.

At Parcel A, the stormwater flows overland from the northern portion towards the south. One stormwater drain was noted in one of the interior roads on the west portion of the Subject Property. Additionally, two stormwater drainage culverts enter the Subject Property just east of the westernmost set of apartment buildings along the north boundary, where the drainage pathway exits through a large pipe at southwest corner of the Subject Property.

At Parcel E, stormwater drainage flows from the paved areas to the center of the parking lot where it slopes towards the south before leaving the Subject Property through openings in a concrete block wall to Parcels F and/or G. Stormwater flows from both the aboveground runoff and the culvert piping from Parcel E and is directed south, through Parcels F, G, Q, and P, towards the concrete paved storm channel beginning on Parcel O.

5.3.16 Wells

WSP did not identify wells on the Subject Property.

5.3.17 Septic Systems

WSP observed connections to the City of Moreno Valley's sewer system on both Parcel A and Parcel E. WSP did not observe the presence of septic systems at the Subject Property.

5.3.18 Other Interior and Exterior Observations

There were no additional interior and exterior observations.

5.4 Off-Site Observations

The following two sections discuss off-site observations to the extent that the current uses of the adjoining properties were observable during the Subject Property reconnaissance and were likely to indicate a REC in connection with the adjoining properties or the Subject Property.

5.4.1 Adjoining Properties

During the Subject Property visit, no conditions were observed on adjoining properties that were likely to indicate a REC for the Subject Property.

5.4.2 Other Surrounding Properties

No conditions were observed on other surrounding properties that were likely to indicate a REC for the Subject Property.

5.5 INTERVIEWS

5.6 Overview

WSP was unable to conduct interviews with past owners, present owners, and/or occupants.



6.0 DISCUSSION

This section identifies the known or suspect RECs, historical RECs, and de minimis conditions identified during the Phase I ESA, if applicable.

6.1 Findings and Opinions

6.1.1 Recognized Environmental Conditions

The Phase I ESA has revealed no evidence of RECs in connection with the Subject Property.

6.1.2 Controlled Recognized Environmental Conditions

A CREC is a recognized environmental condition resulting from a past release of hazardous substances or petroleum products that has been addressed to the satisfaction of the applicable regulatory authority, with hazardous substances or petroleum products allowed to remain in place subject to the implementation of required controls. The identification of a CREC does not imply that WSP has evaluated or confirmed the adequacy, implementation, or continued effectiveness of the required control(s). The Phase I ESA has revealed no evidence of CRECs in connection with the Subject Property.

6.1.3 Historical Recognized Environmental Conditions

A HREC is an environmental condition which, in the past, would have been considered a REC, but which may or may not be considered an REC currently. WSP's rationale for considering such environmental conditions as HRECs is based solely on the information stated herein. Designation as an HREC however, does not preclude the potential for the condition to affect the Subject Property. The Phase I ESA has revealed no evidence of HRECs in connection with the Subject Property.

6.1.4 De Minimis Conditions

De minimis conditions are not recognized environmental conditions. De minimis conditions generally do not present a threat to human health or the environment and generally would not be the subject of an enforcement action if brought to the attention of appropriate governmental agencies. The Phase I ESA has revealed no evidence of de minimis conditions in connection with the Subject Property, with the exception of the oil stain beneath the truck at Parcel E.

6.2 Additional Investigation

No additional investigation is recommended at this time to complete this Phase I ESA.

6.3 Limiting Conditions/Deviations

There were no limiting conditions or deviations to this Phase I ESA.

6.4 Data Gaps

A Data Failure occurs when all of the standard historical sources that are reasonably ascertainable and likely to be useful have been reviewed and yet the objectives have not been met. Some Data Failures may comprise Data Gaps. A Data Gap is defined as the lack of, or inability to obtain, information required by the ASTM Standard despite good faith efforts by the environmental professional to gather such information. A significant data gap occurs when a data gap impacts the ability of the environmental professional to identify RECs. WSP identified the following data gaps during the Phase I ESA:



• WSP was unable to interview any previous property owners or occupants of the Subject Property; however, sufficient information was available through other sources to determine historical operations that were conducted at the Subject Property. Therefore, this data gap is not considered significant and does not affect WSP's ability to identify recognized environmental conditions at the Subject Property.



7.0 CONCLUSIONS

WSP performed a Phase I ESA of the Subject Property located at Sunnymead Master Drainage Plan (MDP) Line F and Line F-7 property Parcels A, B, C, E, F, G, O, P, Q, S, T, and U in conformance with the scope and limitations of the ASTM Standard. Any exceptions to, or deletions from, the ASTM Standard are described in the appropriate sections of this Report.

7.1 Recognized Environmental Conditions

WSP did not identify any recognized environmental conditions in connection with the Subject Property.

7.2 Controlled Recognized Environmental Conditions

WSP did not identify any controlled recognized environmental conditions in connection with the Subject Property.

7.3 Historical Recognized Environmental Conditions

WSP did not identify any historical recognized environmental conditions in association with the Subject Property.

7.4 De Minimis Conditions

The following de minimis conditions was identified in connection with the Subject Property:

Minor staining was noted beneath what appeared to be a non-operational truck in the parking lot of Parcel
E. However, the staining is considered to be de minimis as the concrete paved parking area appeared to
be in good condition.



8.0 REFERENCES

The Report's author annotated the reference sources relied upon in preparing the Phase I ESA in the relevant sections of this Report.

- EDR, 2022a. The EDR Radius MapTM with Geocheck[®], Sunnymead, Graham/Hemlock, Moreno Valley, CA 92557 Inquiry Number; 6994778.2s dated May 25, 2022
- EDR, 2022b. EDR Historical Aerial Photo Decade Package, Sunnymead, Graham/Hemlock, Moreno Valley, CA 92557 Inquiry Number; 6994778.8 dated May 25, 2022.
- EDR, 2022c. Certified Sanborn ® Map Report, Sunnymead, Graham/Hemlock, Moreno Valley, CA 92557 Inquiry Number; 6994778.3 dated May 25, 2022.
- EDR, 2022d. EDR Historical Topographic Map Report, Sunnymead, Graham/Hemlock, Moreno Valley, CA 92557 Inquiry Number; 6994778.4 dated May 25, 2022.
- EDR, 2022e. The EDR-City Directory Image Report, Sunnymead, Graham/Hemlock, Moreno Valley, CA 92557 Inquiry Number; 6994778.5 dated May 31, 2022.
- United States Department of Agriculture, Natural Resources Conservation Service. 2022. Custom Soil Resource Report for Western Riverside Area, California.



9.0 QUALIFICATIONS AND SIGNATURES OF ENVIRONMENTAL PROFESSIONALS

Ms. Becky Sundilson., Lead Consultant and Environmental Scientist with more than 20 years of professional experience, performed the site visit and report preparation. Mr. Jeff Bennett, a Senior Consultant and Senior Geologist with more than 30 years of professional experience, served as the Quality Assurance/Quality control (QA/QC) reviewer of the Report. Resumes for members of the project team are included in Appendix F.

"We declare that, to the best of our professional knowledge and belief, we meet the definition of Environmental Professional as defined in Section 312.10 of 40 CFR Part 312.

We have the specific qualifications based on education, training, and experience to assess a property of the nature, history, and setting of the Subject Property. We have developed and performed the all appropriate inquiries in conformance with the standards and practices set forth in 40 CFR Part 312."

WSP USA Inc.

Becky Sundilsor

Site Auditor

Lead Consultant, Environmental Scientist

endela

Jeff Bennett

Senior Reviewer

Senior Consultant, Senior Geologist

JEFFREY D. BENNETT NO. 6027
EXPIRES: 9/30/24

SA/SR

WSP logo is a trademark of WSP USA, Inc.

TABLES

January 24, 2023 12804B 2530.03.01

Table 1: Summary of Off-Site Facilities Identified in Database Review, Sunnymead Master Drainage Plan (MDP) Line F and Line F-7

FACILITY NAME AND ADDRESS	DATABASE ¹	DISTANCE (MILES) / DIRECTION FROM SITE	LOCATION RELATIVE TO INFERRED GROUNDWATER FLOW DIRECTION	COMMENTS ²
GREASE MONKEY/VALVOLINE INSTANT OIL 23165 HEMLOCK AVE	UST, AST CERS HAZ WASTE, CERS TANKS, CERS, RCRA NonGen/NLR	Adjoining (Parcel A)/ West	Up- gradient/Cross- gradient	This facility was listed as having a UST (1007679489) and AST (A100425793) and identified as hazardous waste generator associated with EPA ID CAL000370665. In addition, this facility was listed as not generating federal hazardous waste as of 2012. Violations from 2002 to 2021 reported by the Riverside County Department of Health were related to handling, management, labeling and recycling of used oil and fuel filters, inadequate aisle space, hazardous materials business plan requirements, record retention, signage, and training. Subsequent records obtained from Riverside County Department of Health identified that the facility was listed as a hazardous waste generator as early as 1997. No records found in GeoTracker or Envirostor. Based on the available agency documentation, the site is not considered a REC to the Subject Property.

¹ Database identifications refer to the EDR database report (Appendix C).

² Comments include information from EDR database report, as well as supplemental agency record review information, if available.



January 24, 2023 12804B 2530.03.01

FACILITY NAME AND ADDRESS	DATABASE ¹	DISTANCE (MILES) / DIRECTION FROM SITE	LOCATION RELATIVE TO INFERRED GROUNDWATER FLOW DIRECTION	COMMENTS ²
WESTERN DENTAL SERVICES INC.	RCRA	<u>Adjoining</u>	Up-	This facility was listed as not generating
	NonGen/NLR	(Parcel A)/	gradient/Cross-	federal hazardous waste as of 2018. No
23185 HEMLOCK AVE		West	gradient	violations found.
				No records found in GeoTracker or Envirostor.
				Based on the available agency
				documentation, the site is <u>not</u>
				considered a REC to the Subject
MODELIO VALLEY COMMUNITY	5054			Property.
MORENO VALLEY COMMUNITY	RCRA NonGen/NLR	Adjoining	Up-	This facility was listed as not generating federal hazardous waste as of 2020. No
MEDICAL GRP	NonGen/NLR	(<u>Drainage</u> Easement on	gradient/Cross- gradient	violations found.
23180 HEMLOCK AVE, STE 201		Hemlock/	gradient	violations round.
20100112.1120017.112, 012 201		West		No records found in GeoTracker or
				Envirostor.
				Based on the available agency
				documentation, the site is not
				considered a REC to the Subject Property.
ARCO AM/PM / SAHAARA OIL INC /	UST, LUST, EDT	0.04 mi / West-	Up-	This facility was identified as a historical
ARCO STORE 81684 / ARCO	Hist Auto, RCRA	Northwest	gradient/Cross-	gas station as beginning in 1997. The
FACILITY NO. 655	NonGen/NLR,		gradient	EDR database identified a total of four,
	RCRA-SQG,			double-walled, 10,000-gallon, gasoline
23145 HEMLOCK AVE	CERS HAZ			USTs located at the facility (Tank ID



January 24, 2023 12804B 2530.03.01

FACILITY NAME AND ADDRESS	DATABASE ¹	DISTANCE (MILES) / DIRECTION FROM SITE	LOCATION RELATIVE TO INFERRED GROUNDWATER FLOW DIRECTION	COMMENTS ²
	WASTE, CERS TANKS, FINDS			RWM001MVU, RWM002MVU, RWM003MVU, and RWM004MVU). A LUST cased (Global ID T0606539627) was opened in 2002 associated for the facility due to a discovered leak of gasoline in the soil during subsurface monitoring. The case was identified as an open site assessment in 2003 and was granted closure with a no further action letter in 2004 by the Riverside County Local Oversight Program. Remediation was listed. This facility was identified as a RCRA SQG in 2004 for D001 (ignitable) and D018 (benzene); however, it was not generating federal hazardous waste as of 2020. Violations were reported from approximately 2016-2019, associated with completing permit for UST, labeling of hazardous waste containers, spill prevention measures, hazardous
				material business plan requirements, adequate secondary containment, monitoring and reporting, waste



FACILITY NAME AND ADDRESS	DATABASE ¹	DISTANCE (MILES) / DIRECTION FROM SITE	LOCATION RELATIVE TO INFERRED GROUNDWATER FLOW DIRECTION	COMMENTS ²
				characterization, failure to inspect hazardous waste areas, failure to comply with appropriate leak detection and overfill equipment, record retention, properly trained staff, failure to remove water from secondary containment, failure to monitor the interstitial space of double-walled tanks, and failure to record any unauthorized release from the primary containment.
				In GeoTracker, the subsurface monitoring was identified as being associated with the Site Acquisition Environmental Assessment done by SECOR International Incorporated in 2002. Low concentrations of MTBE and TMB were detected in shallow soil at approximately 5 ft bgs. Groundwater estimated to be at 73 ft bgs. Additional site investigation was conducted in 2003 in which borings down to approximately 95-100 ft bgs were ND except minor detections of oxygenates between 50-70 ft bgs. Subsequent closure granted with no further action related to UST cleanup in 2004.



FACILITY NAME AND ADDRESS	DATABASE ¹	DISTANCE (MILES) / DIRECTION FROM SITE	LOCATION RELATIVE TO INFERRED GROUNDWATER FLOW DIRECTION	COMMENTS ²
				In the GeoTracker database, information related to an Underground Storage Tank Unauthorized Release Report in 2007 was identified for the facility. A minor spill occurred at pump#3 in which absorbent was used to contain and clean up the spill. Although the facility has operated as a gas station since 1997, based on the regulatory status (no further action), depth to groundwater, and only soil impact, the site is not considered a REC to the Subject Property.
CERTIFIED TIRE – 1648 / SCHERE TIRE NO 14 / TIRE CHOICE / CERTIFIED TIRE & SERVICE CENTERS 23135 HEMLOCK AVE	RCRA NonGen/NLR, RCRA-SQG, CERS HAZ WASTE, HAZNET, CERS, HWTS	0.04 mi / West- Northwest	Up- gradient/Cross- gradient	This facility is listed as California hazardous waste generator from 2000- 2013 and RCRA SQG from 2000 to at least 2004. However, this facility was listed as not generating federal hazardous waste in 2018 and 2019. No violations found. A compliance inspection in 2020 identified hazardous waste generated on



FACILITY NAME AND ADDRESS	DATABASE ¹	DISTANCE (MILES) / DIRECTION FROM SITE	LOCATION RELATIVE TO INFERRED GROUNDWATER FLOW DIRECTION	COMMENTS ²
SHELL STATION & FOODMART / BROTHERS GAS / SHELL SERVICE STATION / SHELL #23050 / TAKEDA ATSUKO (SHELL OIL FD MART & CAR WASH) / MADALA INVESTMENTS LLC, DBA SRI SHELL 23050 SUNNYMEAD BLVD	SWEEPS UST, CAFID UST, HIST CORTESE, UST, LUST, CERS HAZ WASTE, CERS TANKS, RCRA NonGen/NLR, CORTESE, CERS, HWTS	0.11/ West- Northwest	Up-gradient/ Cross-gradient	spent lead acid batteries, absorbent towels and used oil filters. No records found in GeoTracker or Envirostor. Based on the available agency documentation, the site is not considered a REC to the Subject Property. This facility was listed as a historical gas station beginning in 1998. In addition, identified as having three USTs with 12,000 gal capacity each of unleaded gasoline. This facility was listed as not generating federal hazardous waste as of 2019. No violations found. The facility was identified as LUST (Case #083303323T) due to a leak of gasoline discovered in 1998. The case was subsequently referred to local agency.



FACILITY NAME AND ADDRESS	DATABASE ¹	DISTANCE (MILES) / DIRECTION FROM SITE	LOCATION RELATIVE TO INFERRED GROUNDWATER FLOW DIRECTION	COMMENTS ²
				According to GeoTracker, in 2002 contaminated soil was identified during piping upgrades. Assessment activities were conducted between 2001 and 2006 and groundwater monitoring was conducted between 2002 to 2009 (depth to water 75-83 ft bgs). Remediation with SVE began in 2004. The case was subsequently closed in 2010. Although the facility has operated as a gas station since 1998, based on the regulatory status (closed), depth to groundwater, and distance from the Subject Property, the site is not considered a REC to the Subject Property.
DUNN-EDWARDS PAINTS / DUNN-EDWARDS PAINTS #143 23050 HEMLOCK AVE	RCRA NonGen/NLR, CERS HAZ WASTE, HAZNET, CERS, HWTS	0.11 mi / West- Northwest	Up- gradient/Cross- gradient	This facility was identified as a California hazardous waste generator as early as 2014 and RCRA waste generation was noted in 2014. However, this facility was listed as not generating federal hazardous waste as of 2018. Hazardous wastes include oil base paints associated with paint recycle program



FACILITY NAME AND ADDRESS	DATABASE ¹	DISTANCE (MILES) / DIRECTION FROM SITE	LOCATION RELATIVE TO INFERRED GROUNDWATER FLOW DIRECTION	COMMENTS ²
				Violation 2016 hazardous materials business plan reporting, training, SDS availability – 2021 manifest documentation management No records found in GeoTracker or Envirostor. Based on the available agency documentation and distance from the Subject Property, the site is not considered a REC to the Subject Property.
RAINFRESH CLEANERS / RAINBOW CLEANERS, STEVE SONG, DBA / RAIN FRESH CLEANERS / RAINFRESH CLEANERS, ERIC SONG 12220 PIGEON PASS RD #C	DRYCLEANERS, CERS HAZ WASTE, CERS, HWTS, RCRA NonGen/NLR	0.17 mi / Northwest	Up-gradient	Several violations were documented by the Riverside County Department of Environmental Health during inspections from 2016-2019 related to: hazardous material business plan, failure to obtain waste generator ID number, manifest documentation, and training. Beginning in 2000, this facility was identified as dry cleaning including the use of PERC, petroleum solvent



FACILITY NAME AND ADDRESS	DATABASE ¹	DISTANCE (MILES) / DIRECTION FROM SITE	LOCATION RELATIVE TO INFERRED GROUNDWATER FLOW DIRECTION	COMMENTS ²
				This facility was listed as not generating federal hazardous waste as of 2019. No violations found. No records found in GeoTracker or
				Envirostor.
				Based on the available agency documentation and distance from the Subject Property, the site is not considered a REC to the Subject Property.
COREY K HOUMAND DDS 12220 PIGEON PASS RD STE G	RCRA NonGen/NLR	0.15 mi / Northwest	Up-gradient	This facility was listed as not generating federal hazardous waste as of 2018. No violations found.
				No records found in GeoTracker or Envirostor.
				Based on the available agency documentation and distance from the Subject Property, the site is not considered a REC to the Subject Property.
MORENO VALLEY ANIMAL HOSPITAL	RCRA NonGen/NLR	0.11 / North- Northwest	Upgradient/ Cross-gradient	This facility is listed as not generating federal hazardous waste as of 2018. No violations found



FACILITY NAME AND ADDRESS	DATABASE ¹	DISTANCE (MILES) / DIRECTION FROM SITE	LOCATION RELATIVE TO INFERRED GROUNDWATER FLOW DIRECTION	COMMENTS ²
23051 SUNNYMEAD BLVD				No records found in GeoTracker or Envirostor. Based on the available agency documentation and distance from the Subject Property, the site is not considered a REC to the Subject Property.
VISTA PAINT CORPORATION #16 23030 SUNNYMEAD BLVD	CERS HAZ WASTE, HAZNET, CERS, HWTS, RCRA NonGen/NLR	0.13 / West- Northwest	Up-gradient/ Cross-gradient	This facility was listed as a California hazardous waste generator as early as 2015 and RCRA waste generation was noted in 2011. However, this facility was listed as not generating federal hazardous waste as of 2018. The Riverside Department of Environmental Health identified a violation in 2021 which included: failure to dispose hazardous waste within regulatory required time frame. No records found in GeoTracker or Envirostor. Based on the available agency



FACILITY NAME AND ADDRESS	DATABASE ¹	DISTANCE (MILES) / DIRECTION FROM SITE	LOCATION RELATIVE TO INFERRED GROUNDWATER FLOW DIRECTION	COMMENTS ²
				Subject Property, the site is not considered a REC to the Subject Property.
7-ELEVEN STORE 23520 / SOUTHLAND CORP #23520 / 7-ELEVEN INC #23520 / SEVEN ELEVEN #23520(2111) 23021 SUNNYMEAD BLVD	RCRA NonGen/NLR, LUST, UST, CERS HAZ WASTE, SWEEPS UST, CERS TANKS, CA FID UST, CORTESE, HIST CORTESE, CERS, HWTS	0.16 / West- Northwest	Up- gradient/Cross- gradient	LUST (Case #083303057T), soil only, gasoline, discovered 1997 during tank removal (Four USTs, 3 gas, 1 diesel, capacity 12,000 each). Case closed 1998 by Riverside County Department of Environmental Health. New USTs were replaced in an alternate location on site. Several violations were documented by the Riverside County Department of Environmental Health during inspections from 2017- 2020 including: failure to continuously monitor interstitial space of double-walled tank, hazardous materials business plan requirements, water in secondary containment, failure of line leak detector, notify CUPA of reportable unauthorized release, failure to operate UST system to prevent unauthorized releases including leaks, spills, and/or overfills, failure to record any unauthorize release from the primary containment, failure of leak detection



FACILITY NAME AND ADDRESS	DATABASE ¹	DISTANCE (MILES) / DIRECTION FROM SITE	LOCATION RELATIVE TO INFERRED GROUNDWATER FLOW DIRECTION	COMMENTS ²
				equipment, failure to meet tightness testing requirements, secondary containment testing, and UST monitoring plan.
				GeoTracker Sampling in 2003 during piping upgrade noted low levels of MTBE detected in soil. No further investigation due to depth to water, soil type, and reported contaminant concentrations.
				This facility was listed as not generating federal hazardous waste as of 2021.
				Although the facility has operated as a gas station since 1997, based on the regulatory status (closed), depth to groundwater, only soil/soil vapor impact, and distance from the Subject Property, the site is not considered a REC to the Subject Property.
JAMS KENNETH 12134 ZINNIA STREET	RCRA NonGen/NLR	0.19 / East- northeast	Up-gradient	This facility was listed as not generating federal hazardous waste as of 2021. No violations found.



FACILITY NAME AND ADDRESS	DATABASE ¹	DISTANCE (MILES) / DIRECTION FROM SITE	LOCATION RELATIVE TO INFERRED GROUNDWATER FLOW DIRECTION	COMMENTS ²
				Based on the available agency documentation and distance from the Subject Property, the site is not considered a REC to the Subject Property.
HOME DEPOT 0616 12255 PIGEON PASS RD	RCRA-SQG, CERS HAZ WASTE, HAZNET, CERS, HWTS	0.20 mi / West- Northwest	Up-gradient	This facility was listed as a RCRA SQG as early as 1991 through 2021. Hazardous wastes stored on-site have included various retail hazardous waste, universal waste, spent fluorescent lights, sweeping, fertilizer waste, diesel, lead acid batteries, and helium. A few violations were documented by the Riverside County Department of Environmental Health during inspections in 2021 related to hazardous material business plan requirements, NFPA signage, and hazardous waste labeling. No records found in GeoTracker or Envirostor. Based on the available agency documentation and distance from the Subject Property, the site is not



FACILITY NAME AND ADDRESS	DATABASE ¹	DISTANCE (MILES) / DIRECTION FROM SITE	LOCATION RELATIVE TO INFERRED GROUNDWATER FLOW DIRECTION	COMMENTS ²
				considered a REC to the Subject Property.
ARTURO MONTES 12093 BAYLESS ST	RCRA NonGen/NLR	0.22 / Northeast	Up-gradient	This facility was listed as not generating federal hazardous waste as of 2021. No violations found. Based on the available agency documentation and distance from the Subject Property, the site is not
				considered a REC to the Subject Property.
LARRY HOLMES 12110 BAYLESS	RCRA NonGen/NLR	0.23 / East- Northeast	Up-gradient	This facility was listed as not generating federal hazardous waste as of 2020. No violations found.
				Based on the available agency documentation and distance from the Subject Property, the site is not considered a REC to the Subject Property.
BEST CLEANERS/ MORENO VALLEY 11875 PIGEON PASS ROAD	ENVIROSTOR, VCP	0.37 mi/ North- Northwest	Up-gradient	Voluntary Cleanup Program in 2015 for tetrachloroethene in soil and soil vapor. Various investigation related activities were conducted from 2015-2019. Resulting in a removal action work plan due in 2022.



FACILITY NAME AND ADDRESS	DATABASE ¹	DISTANCE (MILES) / DIRECTION FROM SITE	LOCATION RELATIVE TO INFERRED GROUNDWATER FLOW DIRECTION	COMMENTS ²
				As identified in Envirostor, in 2018, dry cleaning operations stopped, and property owners removed a nonoperational dry-cleaning machine and associated waste solvents from the unit. Further investigation is underway to determine the lateral and vertical extent of the release and design a sub-slab depressurization system to mitigate indoor air intrusion risk. Although the facility appears to be implementing site activities associated with sub-slab and indoor air intrusion, due to the distance from the Subject Property, the site is not considered a REC to the Subject Property.
CIRCLE K STORES INC., SITE #2709471 / CIRCLE K STORE #2709471 / CIRCLE K STORES, INC#2709471 12625 FREDERICK ST STE Q	CERS HAZ WASTE, CERS TANKS, CERS, UST, RCRA NonGen/NLR	0.18 / West- Southwest	Cross-gradient	This facility was identified by the Riverside County Department of Environmental Health as being a gasoline station and of having one or more USTs. This facility was listed as not generating federal hazardous waste as of 2018. No violations were reported.



FACILITY NAME AND ADDRESS	DATABASE ¹	DISTANCE (MILES) / DIRECTION FROM SITE	LOCATION RELATIVE TO INFERRED GROUNDWATER FLOW DIRECTION	COMMENTS ²
MODIL (EXYONMODIL OIL CORD.)	OWEEDO HOT	0.40 ////	O	Based on the available agency documentation and distance from the Subject Property, the site is not considered a REC to the Subject Property.
MOBIL / EXXONMOBIL OIL CORP / MOBIL SERVICE STATION #18-GOY / MOBIL STATION 18-GOY 12625 FREDERICK ST	SWEEPS UST, CA FID UST, EMI, RCRA-SQG, UST, LUST, CORTESE, CERS	0.18 / West- Southwest	Cross-gradient	This facility was identified as a LUST (ID# T0606599292) in 2001 for a leak of gasoline to soil that was listed in GeoTracker as being identified during piping upgrades. Site assessment activities reported low concentrations of gasoline, xylene, ethylbenzene, and MTBE with maximum concentrations reported at 15 ft bgs. Groundwater is present at 85 ft bgs. Therefore, the case was closed with a no further action letter by the Riverside County Local Oversight Program in 2002.
				In addition, this facility was listed as not generating federal hazardous waste as of 2006. Based on the regulatory status (closed/no further action), depth to



FACILITY NAME AND ADDRESS	DATABASE ¹	DISTANCE (MILES) / DIRECTION FROM SITE	LOCATION RELATIVE TO INFERRED GROUNDWATER FLOW DIRECTION	COMMENTS ²
				groundwater, only soil impact, and distance from the Subject Property, the site is <u>not</u> considered a REC to the Subject Property.
TOWNGATE CLEANERS, YOUNG JIN HONG, DBA / DRYCLEAN USA / TOWNGATE CLEANERS, BON JOO SHIN DBA / TOWNGATE CLEANERS / TOWNGATE CLEANERS INC 12625 FREDERICK ST #1-6	DRYCLEANERS, EMI, ENVIROSTOR, VCP, HAZNET, HWTS	0.19 / West- Southwest	Cross-gradient	This facility was identified as a dry cleaners as indicated by the application for the South Coast Air Quality Management District beginning in 1996. Permit information identified the facility as including dry-to-dry non-vent and dry cleaning with perchloroethylene. Hazardous waste generation was noted as early as 2002. The facility was listed as being in a Voluntary Cleanup Program in 2014 (Global ID 540057) with potential contaminants of concern, PCE and TCE, in soil and soil vapor. However, the case was identified as "completed" 2014. Although the facility has operated as a dry cleaner since 1996, based on the regulatory status (completed), depth to groundwater, only soil/soil vapor impact, and distance from the Subject Property, the site is not considered a REC to the Subject Property.



FACILITY NAME AND ADDRESS	DATABASE ¹	DISTANCE (MILES) / DIRECTION FROM SITE	LOCATION RELATIVE TO INFERRED GROUNDWATER FLOW DIRECTION	COMMENTS ²
SHERWIN-WILLIAMS #8216	RCRA NonGen/NLR	0.24 / West- Southwest	Cross-gradient	This facility was listed as a hazardous waste generator and was listed as not
12625 FREDERICK ST				generating federal hazardous waste as of 2018. No violations found
				This facility is <u>not</u> considered a REC to the Subject Property.
ULTA BEAUTY 697	RCRA NonGen/NLR	0.24 / West- Southwest	Cross-gradient	This facility was listed as a hazardous waste generator and was listed as not
12625 FREDERICK ST				generating federal hazardous waste as of 2018. No violations found
				This site is <u>not</u> considered a REC to the Subject Property.
Del Taco 240	CERS	0.26 / West- Southwest	Cross-gradient	(Listed in database under Map ID J81) Violations were noted by the Riverside
12625 FREDERICK ST		Journwest		County Department of Environmental
				Health in 2021 related to hazardous material business plan requirements.
				Based on the available agency
				documentation and distance from the Subject Property, the site is not
				considered a REC to the Subject
				Property.



FACILITY NAME AND ADDRESS	DATABASE ¹	DISTANCE (MILES) / DIRECTION FROM SITE	LOCATION RELATIVE TO INFERRED GROUNDWATER FLOW DIRECTION	COMMENTS ²
TJ MAXX 1301 12625 FREDERICK ST	RCRA NonGen/NLR, CERS HAZ WASTE, HAZNET, CERS, HWTS	0.26 / West- Southwest	Cross-gradient	This facility was listed as a hazardous waste generator and was listed as not generating federal hazardous waste as of 2018. No violations found. Based on the available agency documentation and distance from the Subject Property, the site is not considered a REC to the Subject Property.
DOLLAR TREE #04073 12625 FREDERICK ST STE D2	RCRA NonGen/NLR	0.26 / West- Southwest	Cross-gradient	Violations were noted by the Riverside County Department of Environmental Health in 2020 related to hazardous materials business plan requirements, NFPA signage, and training. The hazardous waste generated on site was identified as various retail waste, electronic waste and contaminated absorbent waste. This facility was listed as not generating federal hazardous waste as of 2018. Based on the available agency documentation and distance from the Subject Property, the site is not considered a REC to the Subject Property.



FACILITY NAME AND ADDRESS	DATABASE ¹	DISTANCE (MILES) / DIRECTION FROM SITE	LOCATION RELATIVE TO INFERRED GROUNDWATER FLOW DIRECTION	COMMENTS ²
BURLINGTON STORE #761 12625 FREDERICK ST STE A	RCRA NonGen/NLR	0.26 / West- Southwest	Cross-gradient	This facility was listed as a hazardous waste generator and was listed as not generating federal hazardous waste as of 2018. No violations found. Based on the available agency documentation and distance from the Subject Property, the site is not considered a REC to the Subject Property.
ROSS DRESS FOR LESS #0177 12625 FREDERICK ST STE C5	LUST, CPS-SLIC, CERS HAZ WASTE, CHMIRS, Notify 65, CERS, NonGen/NLR	0.19 / West- Southwest	Cross-gradient	Violations were noted by the Riverside County Department of Environmental Health in 2015 related to failure to properly handle, store, or treat hazardous waste provide false info on permit application/documents, record/manifest retention, failure to obtain hazardous waste generator permit, and failure to properly dispose hazardous waste. Additionally, the facility was identified as a retail department store with having various retail hazardous waste. This facility was listed as not generating federal hazardous waste as of 2018.



FACILITY NAME AND ADDRESS	DATABASE ¹	DISTANCE (MILES) / DIRECTION FROM SITE	LOCATION RELATIVE TO INFERRED GROUNDWATER FLOW DIRECTION	COMMENTS ²
				Based on the available agency documentation and distance from the Subject Property, the site is not considered a REC to the Subject Property.
MORENO VALLEY CLEANERS 23779 SUNNYMEAD BLVD	CPS-SLIC, CERS	0.36 / East- Southeast	Cross-gradient	This facility was listed as a SLIC case for potential tetrachloroethene present in soil. However, a no further action letter was provided by the RWQCB in 1997. Based on the regulatory status (no further action), depth to groundwater, only soil impact, and distance from the Subject Property, the site is not considered a REC to the Subject Property.
DISCOUNT TIRE CENTERS #077 / ANDONIAN ENTERPRISES INC DBA DISCOUNT TIRE CENTERS 23316 SUNNYMEAD BLVD	CERS HAZ WASTE, HAZNET, CERS, HWTS, RCRA NonGen/NLR	0.05 / South- Southeast & East	Down- gradient/Cross- gradient	This facility was listed as a California hazardous waste generator beginning as early as 1997. RCRA waste generation was noted in 1997, 2003, and 2005. However, this facility was listed as not generating federal hazardous waste as of 2018. Several compliance inspections noted by Riverside Department of Environmental Health identified



FACILITY NAME AND ADDRESS	DATABASE ¹	DISTANCE (MILES) / DIRECTION FROM SITE	LOCATION RELATIVE TO INFERRED GROUNDWATER FLOW DIRECTION	COMMENTS ²
				violations from 2015 to 2019 which included: hazardous material inventory/reporting, labeling of oil tanks, management of capture waste in secondary containment, management of empty drums, SDS availability, training, proper management/storage of hazardous materials, emergency response signage, Hazardous material storage/generation
				has included oil/used oil, transmission fluid, antifreeze/waste antifreeze, used oil filters, absorbent, and spent lead-acid batteries.
				No records found in GeoTracker or Envirostor. Based on the available agency
				documentation and distance from the Subject Property, the site is not considered a REC to the Subject Property.
O'REILLY AUTO PARTS STORE 4773 / O'REILLY AUTO PARTS STORE #4773	RCRA NonGen/NLR, CERS HAZ	0.06 / South- Southeast & East	Down- gradient/Cross- gradient	This facility is listed as a California hazardous waste generator as early as 2017 and RCRA hazardous waste



FACILITY NAME AND ADDRESS	DATABASE ¹	DISTANCE (MILES) / DIRECTION FROM SITE	LOCATION RELATIVE TO INFERRED GROUNDWATER FLOW DIRECTION	COMMENTS ²
23334 SUNYMEAD BLVD	WASTE, HAZNET, CERS, HWTS			generator in 2017. However, this facility was listed as not generating federal hazardous waste as of 2018.
				Several violations were documented by the Riverside County Department of Environmental Health during inspections from 2016-2020 related to: fire extinguishers, testing and maintaining alarm systems, fire protection, spill control, and decontamination equipment.
				In 2020, the Riverside County Department of Environmental Health identified the on-site hazardous waste as spent lead acid batteries, various retail hazardous waste, contaminated absorbent material, used oil filters, waste antifreeze and waste oil.
				No records found in GeoTracker or Envirostor. Based on the available agency documentation and distance from the Subject Property, the site is not



FACILITY NAME AND ADDRESS	DATABASE ¹	DISTANCE (MILES) / DIRECTION FROM SITE	LOCATION RELATIVE TO INFERRED GROUNDWATER FLOW DIRECTION	COMMENTS ²
				considered a REC to the Subject Property.
SUNNYMEAD VILLAGE DENTAL GROUP 12900 FREDERICK ST	RCRA NonGen/NLR	0.08 / South- Southwest	Down-gradient	This facility was listed as not generating federal hazardous waste as of 2018. No violations found. No records found in GeoTracker or Envirostor. Based on the available agency documentation and distance from the Subject Property, the site is not considered a REC to the Subject Property.
IEH AUTOPARTS, LLC DBA SUTO PLUS #724 / PEP BOYS MANNY, MOE & JACK #724 / PEP BOYS #724 23470 SUNNYMEAD BLVD	RCRA-SQG, CERS HAZ WASTE, CERS, RCRA-LQG	0.08 / Southeast-East & South	Down-gradient/ Cross-gradient	This facility was listed as a RCRA LQG in 2020 and RCRA SQG in 2020-2021. Compliance inspections by the Riverside County Department of Environmental Health did not report any violations. The facility was identified as an auto retail parts shop and contains an auto service center. Hazardous waste streams include, but not limited to the following: used oil, spent antifreeze, used filters, brake fluids, and universal waste.



FACILITY NAME AND ADDRESS	DATABASE ¹	DISTANCE (MILES) / DIRECTION FROM SITE	LOCATION RELATIVE TO INFERRED GROUNDWATER FLOW DIRECTION	COMMENTS ²
				Based on the available agency documentation and distance from the Subject Property, the site is not considered a REC to the Subject Property.
ANTONIO A TAN MD PROFESSIONAL CORPORATIONS 12980 FREDERICK ST STE D	RCRA NonGen/NLR	0.10 / South- Southwest	Down-gradient	This facility was listed as not generating federal hazardous waste as of 2020. No violations found. No records found in GeoTracker or Envirostor. Based on the available agency documentation and distance from the Subject Property, the site is not considered a REC to the Subject Property.
AUTOZONE 5565	RCRA NonGen/NLR,	0.16 / Southeast-East	Down-gradient/ Cross-gradient	This facility was identified as a hazardous waste generator from 2007-
23510 SUNNYMEAD BLVD	CERS HAZ WASTE, HAZNET, CERS, HWTS			2021 and was listed as not generating federal hazardous waste as of 2018. A few violations were documented by the Riverside County Department of Environmental Health during inspections in 2017 related to hazardous material

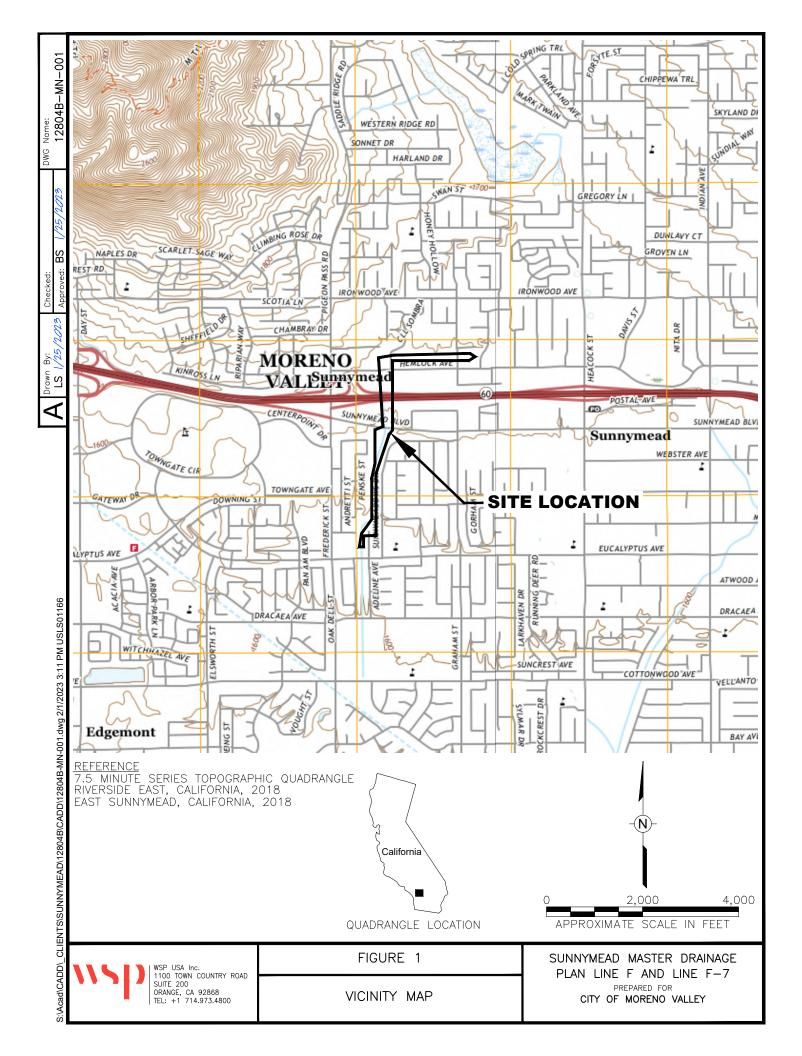


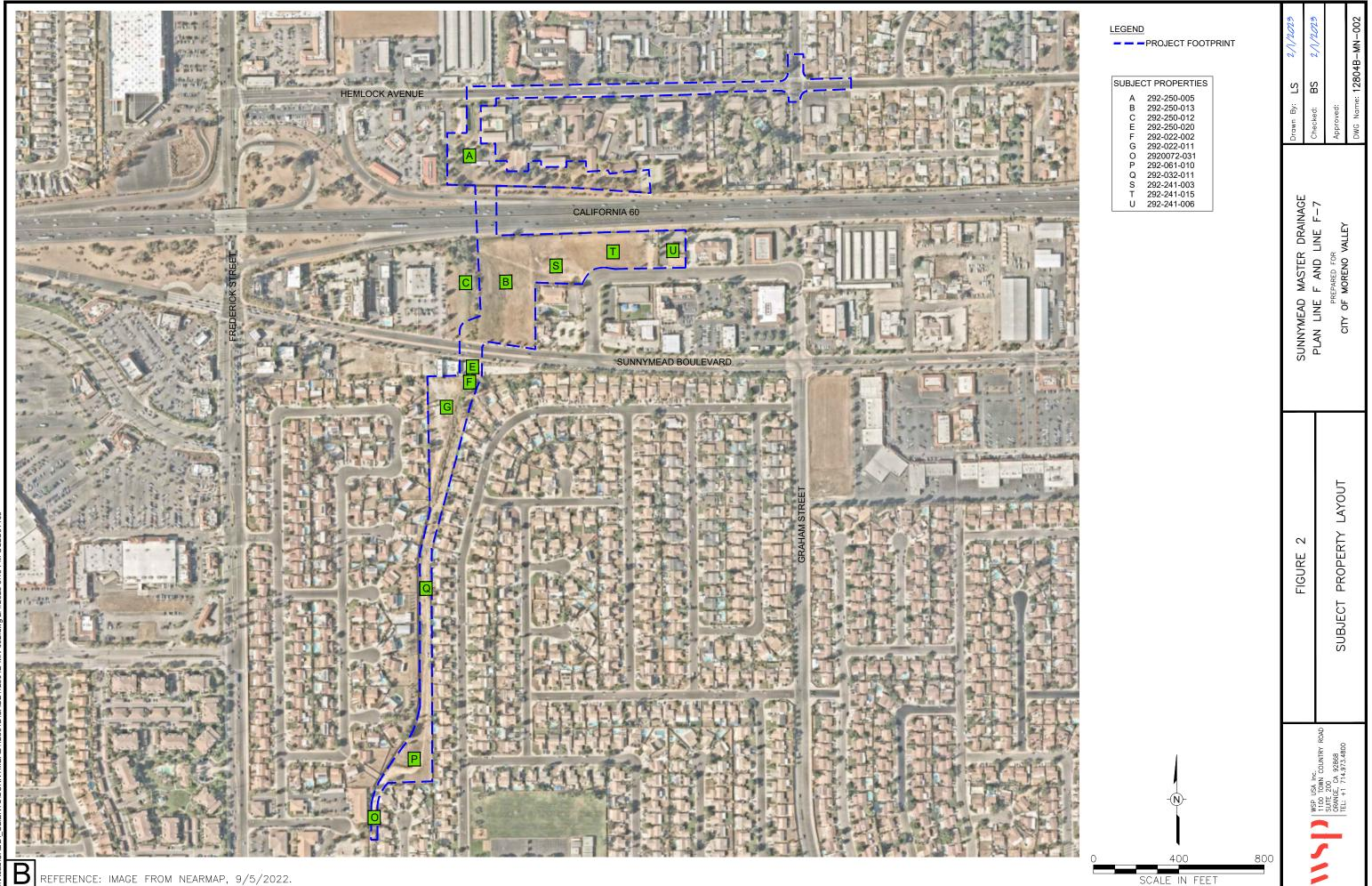
FACILITY NAME AND ADDRESS	DATABASE ¹	DISTANCE (MILES) / DIRECTION FROM SITE	LOCATION RELATIVE TO INFERRED GROUNDWATER FLOW DIRECTION	COMMENTS ²
				business plan requirements and record keeping. During the inspections the facility was identified as a retail auto shop with on-site hazardous waste storage including various retail hazardous waste, orphan waste, waste oil and filters, used lead acid batteries, waste absorbent and waste antifreeze, motor oil, and soda ash. Based on the available agency
				documentation and distance from the Subject Property, the site is not considered a REC to the Subject Property.
EUNICESA THOMAS 12581 SOFTWIND DR	RCRA NonGen/NLR	0.19 / East- Southeast	Down-gradient/ Cross-gradient	This facility was listed as not generating federal hazardous waste as of 2021. No violations found. Based on the available agency documentation and distance from the Subject Property, the site is not
DIAZ'S AUTO MECHANIC INC 23550 SUNNYMEAD BLVD STE 106	RCRA NonGen/NLR	0.20 / Southeast-East	Down-gradient/ Cross-gradient	considered a REC to the Subject Property. This facility was listed as not generating federal hazardous waste as of 2020. No violations found.



FACILITY NAME AND ADDRESS	DATABASE ¹	DISTANCE (MILES) / DIRECTION FROM SITE	LOCATION RELATIVE TO INFERRED GROUNDWATER FLOW DIRECTION	COMMENTS ²
				Based on the available agency documentation and distance from the Subject Property, the site is not considered a REC to the Subject Property.

FIGURES





Legal Description of the Subject Property



Assessor - County Clerk - Recorder Riverside County, CA

HOME

PROPERTY SEARCH

E-FORMS

CONTACT US

ACR HOME

BACK	VIEW TAX INFO	VIEW SIMILAR SALES	VALUE HISTORY	PROPERTY REPORT
------	---------------	--------------------	---------------	-----------------

General Information

23195 HEMLOCK AVE
MORENO VALLEY, CA 92553
292250005
292250005
Apartment 5 - 10 Units
021-478 MORENO VALLEY
12.29

Legal Description

12.29 ACRES M/L IN POR SEC 1 T3S R4W FOR TOTAL DESCRIPTION SEE ASSESSORS MAPS TownshipN 3 Acres 012.29 M/L Section 01 Portion 1/2 Range 04 RangeDirection W

iii Valuation data as of: Monday, July 04, 2022

Valuation data updated weekly.

Transfer History

Date	Document #	Sale Price
12/29/1998	1998-0564302	\$1,392,500
12/29/1998	1998-0564303	\$0
1/30/1996	1996-0034189	\$0
3/17/1995	1995-0081388	\$2,500,000
3/17/1995	1995-0681388	\$0
9/21/1994	1994-0364222	\$0
5/6/1993	1993-0170126	\$0
12/31/1992	1992-0898228	\$0
12/31/1992	1992-0498228	\$0
12/31/1992	1992-0698228	\$0
12/31/1992	1992-0798228	\$0
10/1/1992	1992-0371433	\$0
10/1/1992	1992-0671433	\$0
3/21/1987	1987-0243514	\$6,200,000
7/22/1987	1987-0210802	\$0
3/3/1987	1987-0059081	\$0
4/22/1986	1986-0091928	\$0
10/1/1985	1985-0016674-RM	\$0
9/8/1983	1983-0184216	\$547,272

Buildings

Building 1

Floor Areas	Structural Elements		Units/Costs	
DESCRIPTION	TYPE	GROSS	FINISHED	CONSTRUCTION

Total Area

Address 23195 HEMLOCK AVE

Grade Apartment 5 - 10 Units

Year Built 1776

Features does not exist for this account.

Land

Primary Use	Land Type	Acres	Eff. Frontage	Eff. Depth
Commercial	LandLine 01 / 292250005 / Commercial	12.29	0.00	0.00

Land Use Detail does not exist for this account.

Copyright 2022 by Aumentum Technologies

Privacy Statement CR3



Assessor - County Clerk - Recorder Riverside County, CA

HOME

PROPERTY SEARCH

E-FORMS

CONTACT US

ACR HOME

BACK	VIEW TAX INFO	VIEW SIMILAR SALES	VALUE HISTORY	PROPERTY REPORT
------	---------------	--------------------	---------------	-----------------

General Information

Property Address	- No Situs -
Assessment No. (PIN)	292250013
APN (GeoCode)	292250013
Property Type	Vacant Commercial Land
TAG	021-332 MORENO VALLEY
Acreage	3.22
Doing Business As	
Business Use	

Legal Description

3.22 ACRES IN POR SEC 1 T3S R4W FOR TOTAL DESCRIPTION SEE ASSESSORS MAPS TownshipN 3 Acres 003.22 Section 01 Portion 1/2 Range 04 RangeDirection W

Valuation data as of: Monday, July 04, 2022

Valuation data updated weekly.

Transfer History

Date	Document #	Sale Price
6/14/1996	1996-0220248	\$0
10/1/1985	1985-0016674-RM	\$0
11/4/1980	1980-0205878	\$330,000

Buildings

Buildings does not exist for this account.

Features does not exist for this account.

Land

Primary Use	Land Type	Acres	Eff. Frontage	Eff. Depth
Commercial	LandLine 01 / 292250013 / Commercial	3.22	0.00	495.00

Land Use Detail does not exist for this account.

45 Table 1 Table 1 Table 1	
- 65 F. W.	
	42
000	
00	a mad
**	
Teller I	



Assessor - County Clerk - Recorder Riverside County, CA

HOME PROPERT

PROPERTY SEARCH

E-FORMS

CONTACT US

ACR HOME

BACK VIEW TAX INFO VIEW SIMILAR SALES VALUE HISTORY PROPERTY REPORT

General Information

Property Address	- No Situs -
Assessment No. (PIN)	292250012
APN (GeoCode)	292250012
Property Type	Vacant Commercial Land
TAG	021-332 MORENO VALLEY
Acreage	1.37
Doing Business As	
Business Use	

Legal Description

1.37 ACRES M/L IN POR SEC 1 T3S R4W FOR TOTAL DESCRIPTION SEE ASSESSORS MAPS THAT PORTION OF THE NORTHWEST QUARTER OF FRACTIONAL SECTION 1,TOWNSHIP 3 SOUTH, RANGE 4 WEST, SANBERNARDINO MERIDIAN DESCRIBED AS FOLLOWS: BEGINING AT THE SOUTHEASTERLY CORNER OF PARCEL 4 OF PARCEL MAP 18174, AS SHOWN BY MAP ON FILE IN BOOK 128, PAGE 71-72 OF PARCEL MAPS, RECORDS OF RIVERSIDE COUNTY, THENCE NORTH 00 DEGREES 20 MINUTES 34 SECONDS WEST ALONG THE EASTERLY LINE OF PARCEL 4 TO THE NORTHEASTERLY CORNER OF PARCEL 4, THENCE ALONG A NONTANGENT CURVE WITH A RADIAL BEARING OF NORTH 04 DEGREES 52 MINUTES 18 SECONDS WEST HAVING A RADIUS OF 4950 FEET, FOR AN ARC DISTANCE OF 133.05 FEET, THENCE SOUTH PARALLEL WITH THE EASTERLY LINE OF PARCEL 4, SOUTH 00 DEGREES 20 MINUTES 34 SECONDS EAST 473.91 FEET, THENCE ALONG A NONTANGENT CURVE WITH A RADIAL BEARING OF NORTH 07 DEGREES 51 MINUTES 51 SECONDS EAST HAVING A RADIUS OF 9950 FEET, FOR AN ARC DISTANCE OF 134.01 FEET TO THE POINT OF BEGINING, SAID POINT BEING THE SOUTHEASTERLY CORNER OF PARCEL 4 OF PARCEL MAP 18174, AS SHOWN BY MAP ON FILE IN BOOK 128, PAGES 71-72 OF PARCEL MAPS, RECORDS OF RIVERSIDE COUNTY. TownshipN 3 Acres 001.37 M/L Section 01 Portion 1/2 Range 04 Range Direction W



Valuation data updated weekly.

Transfer History

Date	Document #	Sale Price
12/31/2018	2020-LEOP045	\$0
10/18/2004	2004-0824425	\$0
10/18/2004	2004-0824426	\$400,000
11/21/1996	1996-0445090	\$0
4/21/1987	1987-0108970-NO	\$0
10/1/1985	1985-0016674-RM	\$0
12/21/1979	1979-0271578	\$0

Buildings

Buildings does not exist for this account.

Features does not exist for this account.



Primary Use	Land Type	Acres	Eff. Frontage	Eff. Depth
Commercial	LandLine 01 / 292250012 / Commercial	1.37	0.00	0.00

Copyright 2022 by Aumentum Technologies

Privacy Statement CR2



Assessor - County Clerk - Recorder Riverside County, CA

HOME

PROPERTY SEARCH

E-FORMS

CONTACT US

ACR HOME

BACK	VIEW TAX INFO	VIEW SIMILAR SALES	VALUE HISTORY	PROPERTY REPORT
------	---------------	--------------------	---------------	-----------------

General Information

Property Address	23205 SUNNYMEAD BLVD MORENO VALLEY, CA 92553
Assessment No. (PIN)	292250020
APN (GeoCode)	292250020
Property Type	Office - General
TAG	021-031 MORENO VALLEY
Acreage	0.62
Doing Business As	
Business Use	



.62 ACRES M/L IN POR LOT 4 RS 038/053 Lot 4 Acres 000.62 M/L LotType Lot RecMapType Record Of Survey MapPlatB 038 MapPlatP 053 PortionLot Portion

iii Valuation data as of: Monday, July 04, 2022

Valuation data updated weekly.

Transfer History

Date	Document #	Sale Price
4/13/2017	2017-0149651	\$0
3/30/2015	2015-0125877	\$750,000
8/16/2012	2012-0390001	\$725,000
3/9/2012	2012-0109488	\$0
3/7/2008	2008-0112930	\$2,325,000
8/17/2001	2001-0396453	\$175,500
11/5/1990	1990-0406082	\$0
12/31/1986	1986-0337154	\$45,000
10/1/1985	1985-0016674-RM	\$0
10/1/1985	1985-0221511	\$0
10/1/1985	1985-0016674-RM	\$0

Buildings

Building 1

Floor Areas	Structural Elements Units/Costs				
DESCRIPTION		TYPE	GROSS	FINISHED	CONSTRUCTION
Offices, Medica Public Buildings		Ground	0.00	0.00	Concrete / Masonry Bearing Walls (C)

Total Area

0.00

		- 1	
10 m m m	-		· .
	10/3		
		1	-

Address 23205 SUNNYMEAD BLVD

Grade Office - General

Year Built 2005

Features

Code	Code Description	Year	Size	Quality	Cond. Details	Percent
MISC STRUCT RCN	Miscellaneous Structure (RCN) [R]	1776	Replacement Cost New - 1.00	N/A	Average	100.00 %

Land

Primary Use	Land Type	Acres	Eff. Frontage	Eff. Depth
Commercial	LandLine 01 / 292250020 / Commercial	0.62	0.00	0.00

Land Use Detail does not exist for this account.

Copyright 2022 by Aumentum Technologies

Privacy Statement CR2

Riverside County, CA - Community: Property Search Property ID Number (PIN/APN): 000227309



Property ID Number (PIN/APN): 000227309



General Information

Property ID Number (PIN/APN)

Owner

000227309

More Information

Property Address 23209 SUNNYMEAD BLVD
Property Type PP BUSINESS AND EQUIPMENT
TAG 021-031 MORENO VALLEY

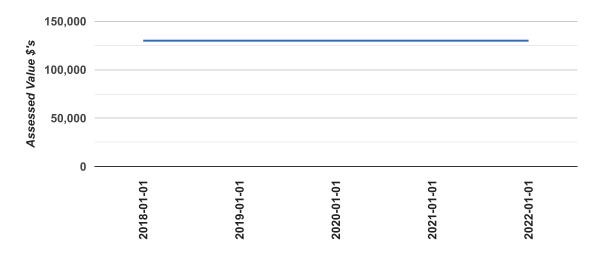
Acreage 0.000

View Aerial Images 🗹

View Assessor Map 🗹

Value History

Year	Event Type	Roll Caste	Event Date	Assessment Value	Net Taxable Value
2018	Annual	Annual	2018-01-01	\$130,000	\$143,000
2019	Annual	Annual	2019-01-01	\$130,000	\$143,000
2020	Annual	Annual	2020-01-01	\$130,000	\$143,000
2021	Annual	Annual	2021-01-01	\$130,000	\$143,000
2022	Annual	Annual	2022-01-01	\$130,000	\$143,000



Assessed Value

0.00% Decrease since 2018



HOME

PROPERTY SEARCH

E-FORMS

CONTACT US

ACR HOME

BACK VIEW TAX INFO VIEW SIMILAR SALES VALUE HISTORY PROPERTY F	REPORT
--	--------

General Information

Property Address	12751 SUNNYMEADOWS DR MORENO VALLEY, CA 92553
Assessment No. (PIN)	292022002
APN (GeoCode)	292022002
Property Type	Single Family Dwelling
TAG	021-236 MORENO VALLEY
Acreage	0.46
Doing Business As	
Business Use	
Logal Description	



LOT 65 MB 113/075 TR 11848-1 Lot 65 SubdivisionName TR 11848-1 LotType Lot RecMapType Map Book MapPlatB 113 MapPlatP 075

iii Valuation data as of: Monday, July 04, 2022

Valuation data updated weekly.

Transfer History

Date	Document #	Sale Price
7/24/2013	2013-0356292	\$0
7/23/2013	2013-0353927	\$275,000
1/1/2003	NAME00003992848	\$0
10/29/1992	1992-0411519	\$136,000
11/29/1988	1988-0348783	\$0
10/1/1985	1985-0016674-RM	\$0
11/14/1983	1983-0236076	\$0

Buildings

Building 1

Floor Areas	Structural Elements			Units/Costs		
DESCRIPTION	TYI	PE	GROSS	FINISHED	CONSTRUCTION	
Main Dwelling	Gr	ound	1890.00	1890.00	Wood or Light Steel (D)	
Fractional Area (1/3)	Gr	ound	52.00	52.00	Wood or Light Steel (D)	
Attached Garag	ge Gr	ound	414.00	414.00	Wood or Light Steel (D)	

Total Area

2356.00

Address 12751 SUNNYMEADOWS DR

Grade Single Family Dwelling

Year Built 1982

Features

Code	Code Description	Year	Size	Quality	Cond. Details	Percent
YARD IMPROVEMENT	Yard Improvement (RCN)	1982	Replacement Cost New - 1800.00	N/A	Average	100.00 %
POOL	Pool (RCN)	1982	Replacement Cost New - 11250.00	Average	Average	100.00 %
POOL EXTRA	Pool Extra (RCN)	1982	Replacement Cost New - 2500.00	Average	Average	100.00 %

Land

Primary Use	Land Type	Acres	Eff. Frontage	Eff. Depth
Residential	LandLine 01 / 292022002 / Residential	0.53	88.00	266.00

Land Use Detail does not exist for this account.

Copyright 2022 by Aumentum Technologies

Privacy Statement CR2



HOME

PROPERTY SEARCH

E-FORMS

CONTACT US

ACR HOME

BACK	VIEW TAX INFO	VIEW SIMILAR SALES	VALUE HISTORY	PROPERTY REPORT
------	---------------	--------------------	---------------	-----------------

General Information

Property Address	- No Situs -
Assessment No. (PIN)	292022011
APN (GeoCode)	292022011
Property Type	Vacant Residential Land - Other
TAG	021-236 MORENO VALLEY
Acreage	2.17
Doing Business As	
Business Use	

Legal Description

2.17 ACRES NET IN LOT L MB 125/098 TR 11848-3 Lot L SubdivisionName TR 11848-3 Acres 002.17 NET LotType Lot RecMapType Map Book MapPlatB 125 MapPlatP 098

iii Valuation data as of: Monday, July 04, 2022

Valuation data updated weekly.

Transfer History

Date	Document #	Sale Price
8/6/2020	2020-0355544	\$55,000
10/10/2019	2019-0409112	\$10,000
11/17/1995	1995-0385407	\$0
5/2/1990	1990-0161213	\$0
10/1/1985	1985-0016674-RM	\$0
7/1/1983	1983-9901704-D	\$0

Buildings

Buildings does not exist for this account.

Features does not exist for this account.

Land

Primary Use	Land Type	Acres	Eff. Frontage	Eff. Depth
Residential	LandLine 01 / 292022011 / Residential	2.17	0.00	0.00





HOME

PROPERTY SEARCH

E-FORMS

CONTACT US

ACR HOME

BACK	VIEW TAX INFO	VIEW SIMILAR SALES	VALUE HISTORY	PROPERTY REPORT
------	---------------	--------------------	---------------	-----------------

General Information

	N 011
Property Address	- No Situs -
Assessment No. (PIN)	292072031
APN (GeoCode)	292072031
Property Type	Vacant Residential Land - Other
TAG	021-236 MORENO VALLEY
Acreage	0.55
Doing Business As	
Business Use	

Legal Description

.55 ACRES IN LOT C MB 144/054 TR 14821-1 Lot C SubdivisionName TR 14821-1 Acres 000.55 LotType Lot RecMapType Map Book MapPlatB 144 MapPlatP 054



iii Valuation data as of: Monday, July 04, 2022

Valuation data updated weekly.

Transfer History

Date	Document #	Sale Price
10/1/1985	1985-0016674-RM	\$0
9/20/1984	1984-0204827-D	\$0

Buildings

Buildings does not exist for this account.

Features does not exist for this account.

Land

Primary Use	Land Type	Acres	Eff. Frontage	Eff. Depth
Unknown	LandLine 01 / 292072031 / Unknown	0.00	0.00	0.00



HOME

PROPERTY SEARCH

E-FORMS

CONTACT US

ACR HOME

BACK	VIEW TAX INFO	VIEW SIMILAR SALES	VALUE HISTORY	PROPERTY REPORT
------	---------------	--------------------	---------------	-----------------

General Information

Property Address	- No Situs -
Assessment No. (PIN)	292061010
APN (GeoCode)	292061010
Property Type	Vacant Residential Land - Other
TAG	021-236 MORENO VALLEY
Acreage	1.68
Doing Business As	
Business Use	

Legal Description

1.68 ACRES M/L IN POR LOT Z MB 124/062 TR 12361 Lot Z SubdivisionName TR 12361 Acres 001.68 M/L LotType Lot RecMapType Map Book MapPlatB 124 MapPlatP 062 PortionLot Portion



Valuation data updated weekly.

Transfer History

Date	Document #	Sale Price
11/30/2004	2004-0948610	\$21,500
9/29/1999	1999-0432228	\$0
7/6/1999	1999-0300320	\$3,000
10/1/1985	1985-0016674-RM	\$0
4/26/1982	1982-0070029	\$0
4/8/1982	1982-0060445-S	\$0

Buildings

Buildings does not exist for this account.

Features does not exist for this account.

Land

Primary Use	Land Type	Acres	Eff. Frontage	Eff. Depth
Residential	LandLine 01 / 292061010 / Residential	1.68	0.00	0.00





HOME

PROPERTY SEARCH

E-FORMS

CONTACT US

ACR HOME

BACK	VIEW TAX INFO	VIEW SIMILAR SALES	VALUE HISTORY	PROPERTY REPORT
------	---------------	--------------------	---------------	-----------------

General Information

Property Address	- No Situs -
Assessment No. (PIN)	292032011
APN (GeoCode)	292032011
Property Type	Vacant Residential Land - Other
TAG	021-236 MORENO VALLEY
Acreage	0.76
Doing Business As	
Business Use	

Legal Description

.76 ACRES M/L IN POR LOT Z MB 124/062 TR 12361 THAT PORTION OF LOT Z OF TRACT 12361, IN THE COUNTY OF RIVERSIDE, STATE OF CALIFORNIA, AS SHOWN BY MAP ON FILE IN BOOK 124, PAGES 62 THROUGH 67 INCLUSIVE OF MAPS, RIVERSIDE COUNTY RECORDS, LYING NORTHERLY OF THE EASTERLY PROLONGATION OF THE SOUTH LINE OF LOT 19 OF SAID TRACT. Lot Z SubdivisionName TR 12361 Acres 000.76 M/L LotType Lot RecMapType Map Book MapPlatB 124 MapPlatP 062 PortionLot Portion

Valuation data as of: Monday, July 04, 2022

Valuation data updated weekly.

Transfer History

Date	Document #	Sale Price
7/26/2007	2007-0483611	\$0
5/14/2003	2003-0346662	\$6,000
10/1/1985	1985-0016674-RM	\$0
4/26/1982	1982-0070029	\$0
4/8/1982	1982-0060445-S	\$0

Buildings

Buildings does not exist for this account.

Features does not exist for this account.

Land

Primary Use	Land Type	Acres	Eff. Frontage	Eff. Depth
Residential	LandLine 01 / 292032011 / Residential	0.76	48.00	698.00



HOME

PROPERTY SEARCH

E-FORMS

CONTACT US

ACR HOME

BACK	VIEW TAX INFO	VIEW SIMILAR SALES	VALUE HISTORY	PROPERTY REPORT
------	---------------	--------------------	---------------	-----------------

General Information

Property Address	23278 OLIVEWOOD PLAZA DR MORENO VALLEY, CA 92553
Assessment No. (PIN)	292241003
APN (GeoCode)	292241003
Property Type	Vacant Commercial Land
TAG	021-332 MORENO VALLEY
Acreage	1.06
Doing Business As	
Business Use	

Legal Description

1.06 ACRES NET IN PAR 3 PM 084/099 PM 11850 SubdivisionName PM 11850 Acres 001.06 NET LotType Parcel Parcel 3 RecMapType Parcel Map MapPlatB 084 MapPlatP 099

iii Valuation data as of: Monday, July 04, 2022

Valuation data updated weekly.

Transfer History

Date	Document #	Sale Price
6/21/2018	2018-0251331	\$0
5/31/2013	2013-0259724	\$265,000
7/20/2007	2007-0474497	\$700,000
9/30/2005	2005-0814933	\$475,000
11/28/1994	1994-0445618	\$0
10/24/1994	1994-0407251	\$0
1/22/1990	1990-0024951	\$0
10/1/1985	1985-0016674-RM	\$0
8/20/1984	1984-0181083	\$0

Buildings

Buildings does not exist for this account.

Features does not exist for this account.

Land

Primary Use	Land Type	Acres	Eff. Frontage	Eff. Depth
Commercial	LandLine 01 / 292241003 / Commercial	1.06	0.00	0.00





HOME

PROPERTY SEARCH

E-FORMS

CONTACT US

ACR HOME

BACK	VIEW TAX INFO	VIEW SIMILAR SALES	VALUE HISTORY	PROPERTY REPORT
------	---------------	--------------------	---------------	-----------------

General Information

Property Address	- No Situs -
Assessment No. (PIN)	292241015
APN (GeoCode)	292241015
Property Type	Vacant Commercial Land
TAG	021-332 MORENO VALLEY
Acreage	0.97
Doing Business As	
Business Use	

Legal Description

.97 ACRES M/L IN POR PARS 4 & 5 PM 084/099 PM 11850 SubdivisionName PM 11850 Acres 000.97 M/L LotType Parcel Parcel 4 RecMapType Parcel Map MapPlatB 084 MapPlatP 099 PortionLot Portion LotType Parcel Parcel 5 PortionLot Portion



Valuation data updated weekly.

Transfer History

Date	Document #	Sale Price
12/10/2008	2008-0648199	\$0
7/28/2008	2008-0411562-C	\$0
10/29/2007	2007-9014595-UC	\$0
10/29/2007	2007-0661430	\$0
7/31/2007	2007-6495751	\$0

Buildings

Buildings does not exist for this account.

Features does not exist for this account.

Land

Primary Use	Land Type	Acres	Eff. Frontage	Eff. Depth
Commercial	LandLine 01 / 292241015 / Commercial	0.97	0.00	0.00

A Section 1	entrenes seems	I
	Marie Control	ı
		ı
		ı
		ı
		ı
		и



HOME

PROPERTY SEARCH

E-FORMS

CONTACT US

ACR HOME

BACK	VIEW TAX INFO	VIEW SIMILAR SALES	VALUE HISTORY	PROPERTY REPORT
------	---------------	--------------------	---------------	-----------------

General Information

- No Situs -
292241006
292241006
Vacant Commercial Land
021-332 MORENO VALLEY
0.44

Legal Description

.44 ACRES M/L IN PAR 6 PM 084/099 PM 11850 SubdivisionName PM 11850 Acres 000.44 M/L LotType Parcel Parcel 6 RecMapType Parcel Map MapPlatB 084 MapPlatP 099

Waluation data as of: Monday, July 04, 2022

Valuation data updated weekly.



Date	Document #	Sale Price
10/17/2019	2019-0418197	\$0
3/23/2015	2015-0114416	\$0
6/4/2008	2008-0301811	\$0
2/11/2008	2008-0067980	\$0
5/20/2002	2002-0266076	\$0
10/1/1985	1985-0016674-RM	\$0
4/1/1981	1981-0000111-C	\$0

Buildings

Buildings does not exist for this account.

Features does not exist for this account.

Land

Primary Use	Land Type	Acres	Eff. Frontage	Eff. Depth
Commercial	LandLine 01 / 292241006 / Commercial	0.44	0.00	0.00



Federal and State Regulatory Database Search

CASE CLOSURE SUMMARY LEAKING UNDERGROUND FUEL STORAGE TANK PROGRAM

SITE NAME: Arco Hemlock

SITE NO: 200218731

Date: 3/12/04

I. Agency Information

AGENCY NAME: County of Riverside, Department of Environmental Health

.. County of niverside, Department of Environmental no

Hazardous Materials Management Division

ADDRESS: 4065 County Circle Dr. P.O. Box 7600 Riverside CA 92513-7600 (909) 358-5055

STAFF PERSON: Sharon Boltinghouse -- Hazardous Materials Management Specialist

II. Case Information

SITE NAME:

Arco Hemlock

SITE ADDRESS:

23145 Hemlock Ave., Moreno Valley

RB LUSTIS CASE NO:

LOP/LOCAL CASE NO: 200218731

URR FILING DATE: 7/10/02

/02 SWEEPS NO:

RESPONSIBLE PARTIES	ADDRESS	PHONE NUMBER
ABB Development ARCO/BP	6141 Riverside Ave, #3, Riverside CA 6 Centerpointe Dr., La Palma, CA	

TANK #	SIZE	CONTENTS	REMOVED/CLOSED IN-PLACE?	DATE
1 2 3		Gasoline	USTs currently in operation	

III. Release and Site Characterization Information

CAUSE & TYPE OF RELEASE: Dispenser/piping

SITE CHARACTERIZATION COMPLETE? Yes [X] No [] DATE APPROVED BY OVERSIGHT AGENCY: 3/11/04

MONITORING WELLS INSTALLED? Yes [] No [X] NUMBER:

PROPER SCREEN INTERVAL? Yes [] No [] N/A [X]

DEPTH TO GW: 95 ft bgs in borehole

FLOW DIRECTION: unknown

MOST SENSITIVE CURRENT GW USE: beneficial

ARE DRINKING WATER WELLS AFFECTED? Yes[] No [X]

AQUIFER NAME:

SURFACE WATER AFFECTED? Yes [] No [X]

NEAREST/AFFECTED SW NAME:

OFF-SITE BENEFICIAL USE IMPACTS (ADDRESS/LOCATIONS):

REPORTS ON FILE? Yes [X] No []

LOCATION OF REPORTS: County of Riverside, Department of Environmental Health

Hazardous Materials Management Division

4065 County Circle Drive P.O. Box 7600 Riverside CA 92513-7600

(909) 358-5055

CASE CLOSURE SUMMARY LEAKING UNDERGROUND FUEL STORAGE TANK PROGRAM

SITE NAME:

Arco Hemlock

SITE NO: 200218731

III. Release and Site Characterization Information (cont.)

TREATMENT & DISPOSAL OF AFFECTED MATERIAL			
MATERIAL	AMOUNT	ACTION (Treatment or disposal & destination)	DATE
TANK PIPING RINSEATE SOIL GROUNDWATER OTHER	None None None None		

CONTAMINANT		SOIL			GROUNDWATER		
CONTAMINANT	BEFORE	DEPTH	AFTER	DEPTH	BEFORE	AFTER	
TPH (GAS) TPH (DIESEL) TRPH (418.1) BENZENE TOLUENE XYLENE E-BENZENE MTBE TBA ETBE TAME	ND<1000 ppb ND<2 ppb ND<2 ppb ND<2 ppb ND<2 ppb 1400 ppb 3900 ppb 1.3 ppb 0.72 ppb	All Samples All Samples All Samples All Samples All Samples B13-45' B13-35' B-14-55' B-14-50'	No active remediation has taken place. All concentrations remain in-situ		N/A	N/A	

COMMENTS (soil types, depth of remediation, etc.): See Section VII for details.

IV. Closure

DOES COMPLETED CORRECTIVE ACTION PROTECT EXISTING BENEFICIAL USES AS PER THE REGIONAL BOARD BASIN PLAN? Yes [X] No [] DOES COMPLETED CORRECTIVE ACTION PROTECT POTENTIAL BENEFICIAL USES PER THE REGIONAL BOARD BASIN PLAN? Yes [X] No [] DOES THE CORRECTIVE ACTION PROTECT PUBLIC HEALTH FOR CURRENT LAND USE? Yes [X] No [] SITE MANAGEMENT REQUIREMENTS: None				
SHOULD CORRECTIVE ACTION BE REVIEWED IF LAND USE CHANGES? Yes [] No [X]				
MONITORING WELLS DECOMMISSIONED? Yes [] No [] None Installed [X] NUMBER DECOMMISSIONED: NUMBER RETAINED:				
LIST ENFORCEMENT ACTIONS TAKEN: LIST ENFORCEMENT ACTIONS RESCINDED:				

CASE CLOSURE SUMMARY LEAKING UNDERGROUND FUEL STORAGE TANK PROGRAM

SITE NAME:

Arco Hemlock

SITE NO: 200218731

V. Local Agency Representative Data

NAME: SIGNATURE: Paul Tavares

TITLE: Deputy Director

DATE: 617164

VI. RWQCB Notification

DATE SUBMITTED TO RWQCB:

DATE SIGNED BY RWQCB:

SIGNATURE:

TITLE:

RWQCB STAFF ASSIGNED TO CASE:

RWQCB RESPONSE:

VII. Additional Comments, Data, Etc.

5-2,3-02 Arco contracted SECOR to conduct a subsurface investigation for property acquisition purposes. Investigation consisted of drilling 10 soil borings (B1 through B10) to a maximum depth of 40 ft bgs in the UST and dispenser areas using Geoprobe equipment. All samples from all 10 borings were ND for TPHg, BTXE, MTBE, & TMB, except the 5-ft sample in boring B-6 which had 190 ppb MTBE and 2.5 ppb TMB (TPH, BTXE were ND).

5-23-02 Three additional borings (B11 through B13) were drilled by SECOR to a maximum depth of 60 ft bgs using Geoprobe equipment. MTBE and TMB were detected in two of the borings (B12 and B13) to depths of 50 and 55 ft bgs. Maximum concentrations were 1.4 ppm MTBE (B13-45') and 3.9 ppm (B13-35').

6-7-02 The property owner, A.C. Nejedly, hired CHJ to conduct a subsurface investigation to verify SECOR's findings. One soil boring was drilled to 44 ft bgs in a location adjacent to SECOR's boring B13. Laboratory results were ND for TPHg, BTXE, and MTBE, except the 35-ft sample (B-1A@35) which had 9 ppb MTBE (EPA Method 8015 & 8021). This sample was further analyzed for oxygenates using EPA Method 8260 - TBA, DIPE, ETBE, and TAME were not detected and MTBE was detected at 11 ppb.

7-9-02 The investigation reports were submitted to the HMMD and the site was incorporated into the Local Oversight Program.

<u>12-5-03</u> Delta Environmental Consultants, Inc. drilled an additional soil boring (SB14) for Arco. SB14 was drilled to 100 ft bgs between previous borings B12 and B13. Groundwater was encountered at 95 ft bgs. Soil samples were analyzed at 5-ft depth intervals and all samples were ND TPHg, BTXE, & oxygenates except samples from 50, 55, and 65 ft bgs. Maximum contaminants detected were: 8.7 ppb MTBE (B-14-55'), 1.3 ppb ETBE (B-14-55'), and 0.72 ppb TAME (B-14-50').

Subsurface materials consist of predominantly fine to medium grained sand with lesser clay and coarse sand. Groundwater was encountered at 95 ft bgs in the boring.

No remediation has taken place.

Mar 23 2'JD4 14:58

PAGE

05/05

P. 04

CO OF RIVERSIDE-HAZMAY Fax: 909-358-5017

CASE CLOSURE SUMMARY LEAKING UNDERGROUND FUEL STORAGE TANK PROGRAM

SITE NAME:

Arco Hemlock

SITE NO: 200218731

Local Agency Representative Data

NAME.

Paul Teveres

TITLE: Deputy Director

SIGNATURE:

DATE:

VI. RWQCB Notification

DATE SUBMITTED TO HWOOD SIGNATURE: KAMMONICU RWOCK STAFF ASSIGNED TO CASE: DATE SIGNED BY_RWQCB

RWQCB RESPONSE:

VII. Additional Comments, Data, Etc.

Arco contracted SECOR to conduct a subsurface investigation for property acquisition purposes. 5-2,3-02 Investigation consisted of drilling 10 soli borings (B1 through B10) to a maximum depth of 40 ft bgs in the UST and dispenser areas using Geoprobe equipment. All samples from all 10 borings were ND for TPHg, BTXE, MTBE, & TMB, except the 5-ft sample in boring B-6 which had 190 ppb MTBE and 2.5 ppb TMB (TPH, BTXE were ND).

Three additional borings (B11 through B13) were drilled by SECOR to a maximum depth of 60 ft bge 5-23-02 using Geoprobe equipment. MT8E and TMB were detected in two of the borings (B12 and B13) to depths of \$0 and 55 ft bga. Maximum concentrations were 1.4 ppm MTBE (B13-45') and 3.9 ppm (B13-35').

The property owner, A.C. Nejedly, hired CHJ to conduct a subsurface Investigation to verify SECOR's 6-7-02 findings. One soil boring was drilled to 44 ft bgs in a location adjacent to SECOR's boring B13. Laboratory leaults were ND for TPHg, BTXE, and MTBE, except the 35-ft sample (B-1A@35) which had 9 ppb MTBE (EPA Method 8015 & 8021). This sample was further analyzed for oxygenates using EPA Method 8260 - TBA, DIPE, ETBE, and TAME were not detected and MTBE was detected at 11 ppb.

The investigation reports were submitted to the HMMD and the site was incorporated into the Local 7-9-02 Oversight Program.

Delta Environmental Consultants, Inc. drilled an additional soil boring (SB14) for Arco. SB14 was drilled to 100 ft bgs between previous borings B12 and B13. Groundwater was encountered at 95 ft bgs. Soil samples were analyzed at 5-ft depth intervals and all samples were ND TPHg, BTXE, & oxygenates except samples from 50, 55, and 65 ft bgs. Maximum contaminants detected were: 8.7 ppb MTBE (B-14-65'), 1.3 ppb ETBE (B-14-55'), and 0.72 ppb TAME (B-14-50').

Subsurface materials consist of predominantly fine to medium grained earld with lesser clay and coarse sand. Groundwater was encountered at 95 ft bgs in the boring. No remediation has taken place.



COUNTY OF RIVERSIDE • COMMUNITY HEALTH AGENCY EPARTMENT OF ENVIRONMENTAL HEALT

June 4, 2004

Site # 200218731

A C Nejedly

Kateri Luka

Onjay Rabbani

ABB Development Corp.

Atlantic Richfield Company

Norwest Group of Companies/Inland Oil

6141 Riverside Ave. #3

6 Centerpointe Drive

111 N. Lincoln Ave.

Riverside, CA 92506

La Palma, CA 90623-1066

Corona, CA 92882

RE:

Underground Storage Tank Cleanup at Arco Hemlock located at 23145 Hemlock Ave. in

Moreno Valley.

Dear Responsible Parties:

This letter confirms the completion of site investigation and remedial action for the underground storage tank(s) located at the above described location. Thank you for your cooperation throughout this investigation. Your willingness and promptness in responding to our inquiries concerning the underground storage tank(s) are greatly appreciated.

Based on the information in the above-referenced file, and with the provision that the information provided to this agency was accurate and representative of site conditions, this agency finds that the site investigation and corrective action carried out at your underground storage tank(s) site is in compliance with the requirements of subdivisions (a) and (b) of Section 25299.37 of the Health and Safety Code and with corrective action regulations adopted pursuant to Section 25299.77 of the Health and Safety Code and that no further action related to the petroleum release(s) at the site is required.

This notice is issued pursuant to subdivision (h) of Section 25299.37 of the Health and Safety Code. If you have any questions regarding this matter, please contact Sharon Boltinghouse at (909) 358-5055.

Sincerely.

Director, Environmental Health

SB:rr


Enclosure: Case Closure Summary

cc:

Valerie Jahn-Bull, SARWQCB Allan Patton, UST Cleanup Fund

Dennis Rourke, Delta Environmental Consultants

caseclos.ltr 12/21/01



BP West Coast Products LLC 4 Centerpointe, LPR4-469 La Palma, California 90623-1066

Mailing Address: Box 6038 Artesia, CA 90702-6038

Voice (760) 212-4338 Fax (714) 670-5420 Email Bratzo.basagoitia@bp.com Closed LOP site.
No action regid.

August 30, 2007

via Mail

Martha Bahia County of Riverside 4065 County Circle Drive Riverside, CA 92513

Re: ARCO Facility No. 6555 23145 Hemilock, Moreno Valley, CA

Dear Sir:

With this, I am transmitting an Underground Storage Tank Unauthorized Release Report in connection with a incident at the facility noted above. Please feel free to call me at (760) 212-4338 with any questions.

Best regards,

Bratzo Basagoitia

Environmental Compliance Specialist

Brate Barregortia

US Convenience Retail

c:

File 06555

Santa Ana Region (8)

DISCLAIMER: This message (including attachments, if any) contains confidential proprietary information, some or all of which may be legally privileged or otherwise protected from unauthorized use, disclosure, distribution or copying. It is for the intended recipient only. If you are not the intended recipient, you may not use, disclose, distribute, copy, print or retain this message or any part of it. If you have received this message in error, please notify us immediately by calling (714) 670-5423 collect.

UNI	DERGROUND STORAGE TANK UNAUTHOR			N SITE REP	ORT
□YE	SENCY HAS STATE OFFICE OF EMERGENCY SERVICES REPORT BEEN FILED? S ☑NO ☐YES ☑NO T DATE ☐ CASE #	FOR LOCAL AGENCY I HEREBY CERTIFY THAT DISTRIBUTION SHOWN (USE ONLY I HAVE DISTRIBUTED THIS INFORD IN THE INSTRUCTION SHEET ON T	MATION ACCORDIN THE BACK PAGE OF	IG TO THE THIS FORM
0	9 1 8 0 7	SIGNED			DATE
- M	M D D Y Y NAME OF INDIVIDUAL FILING REPORT PHONE		SIGNATURE		
β	Bratzo Basagoitia (760) 2	212-4338	Brafabaragorta	₹ <u></u>	
百百	REPRESENTING OWNER/OPERATOR REGIONAL BOARD	COMPANY OR AGENCY NAME BP West Coast Product	allC		
REPORTED	LOCAL AGENCY OTHER ADDRESS	BP West Coast Floduct	5 LLO		90622
2	Four Centerpointe Drive, LPR4-470	La Palma city		CA STATE	ZIP
ш	STREET NAME	CONTACT PERSON		PHONE	
RESPONSIBLE PARTY	Atlantic Richfield Company unknown	Bratzo Basagoitia		(760) 212	2-4338
SPOI PAR	Four Centerpointe Drive, LPR4-470	La Palma		CA STATE	90622 ZIP
<u> </u>	STREET FACILITY NAME (IF APPLICABLE)	CITY OPERATOR		PHONE	
z	Arco Facility No. 06555	BP West Coast Product	s LLC	(714) 670)-5321
SITE LOCATION	ADDRESS	Moreno Valle	v F	Riverside	92557
E100	23145 Hemilock STREET	CITY	<u> </u>	OUNTY	ZIP
SITI	CROSS STREET				
(2)	LOCAL AGENCY AGENCY NAME	CONTACT PERSON		PHONE	
IMPLEMENTING AGENCIES	Riverside County Environmental Health	Martha Bahia		(909) 35	8-5017
GENCE	REGIONAL BOARD			PHONE (0.40) 50	7 0747
	Santa Ana Region (8)			(213) 56 QUANTITY LOST (G	7-6/4/ ALLONS)
S C				.007	UNKNOWN
SUBSTANCES	Gasoline (2)				
SUB					UNKNOWN
F.			surface monitoring Ler Visual	NUISANCE CONDI	TIONS
RY/ABATEMENT	0 9 1 6 0 7 TANK TEST TANK TEST TANK TEST TANK TEST		TOP DISCHARGE (CHECK ALL THA	T APPLY)	
Y/AB/	0 9 1 6 0 7 —	REMOVE CONTE	ENTS CLOSE TANK & REMOVE	REPAI	
VER,	M M D D Y Y UNKNOWN HAS DISCHARGE BEEN STOPPED?	REPAIR TANK	CLOSE TANK & FILL IN F	PLACE CHAN	GE PROCEDURE
DISCOVE	YES NO IF YES, DATE 0 9 1 6	0 7 REPLACE TANK	OTHER		
-	SOURCE OF DISCHARGE	CAUSE(S)	JPTURE/FAILURE SPILL		
SOURCE/	☐ TANK LEAK ☐ UNKNOWN ☐ PIPING LEAK ☐ OTHER pump #3			R Drive off	
S					
ASE	CHECK ONLY ONE CHECK ONLY ONE CHECK ONLY IF WATER WELLS HAVE ACTUALLY BEEN AFFECTED) CHECK ONLY ONE CHECK ONLY IF WATER WELLS HAVE ACTUALLY BEEN AFFECTED)				
	CHECK ONLY ONE				
	_	ASSESSMENT WORKPLAN SUBMIT		ARACTERIZATION	
CURRENT	LEAK BEING CONFIRMED PRELIMINARY SITE	ASSESSMENT UNDERWAY		MONITORING IN P	ROGRESS
Ľ	REMEDIATION PLAN	EANUP COMPLETED OR UNNECESS.		NCED BIO DEGRAD	ATION (IT)
ر	CHECK APPROPRIATE ACTION(S) EXCAVATE & DISPOSE (ED	PUMP & TREAT GROU		ACE SUPPLY (RS)	
REMEDIAL.	CAP SITE (CD) EXCAVATE & TREAT (ET)		` ' -	SOIL (VS)	
	I I I VACHUM EXTRACT (VE) IN OTHER ADSORDER	, —			
-	Minor spill occurred at pump #3 due to drive off. 16 ounces of absorbent was used to contain and clean up spill. Used				
absorbent was placed in marked drum on site.					
COMMENTS					
Š					

RECEIVED

CT 1 6001

County of Riverside « Environmental Health Dept. ENVIRONMENTAL RESOURCES MANAGEMENT DIVISION

RECEIVED
CCT 01 2001

County of Riverside • Environmental Health Dept. ENVIRONMENTAL RESOURCES MANAGEMENT DIVISION



Sunnymead

Graham/Hemlock Moreno Valley, CA 92557

Inquiry Number: 6994778.8

May 25, 2022

The EDR Aerial Photo Decade Package



EDR Aerial Photo Decade Package

05/25/22

Site Name: Client Name:

Sunnymead WSP USA Inc.

Graham/Hemlock 2025 Gateway Place
Moreno Valley, CA 92557 San Jose, CA 95110
EDR Inquiry # 6994778.8 Contact: Becky Sundilson



Environmental Data Resources, Inc. (EDR) Aerial Photo Decade Package is a screening tool designed to assist environmental professionals in evaluating potential liability on a target property resulting from past activities. EDR's professional researchers provide digitally reproduced historical aerial photographs, and when available, provide one photo per decade.

Search Results:

<u>Year</u>	<u>Scale</u>	<u>Details</u>	Source
2016	1"=625'	Flight Year: 2016	USDA/NAIP
2012	1"=625'	Flight Year: 2012	USDA/NAIP
2009	1"=625'	Flight Year: 2009	USDA/NAIP
2006	1"=625'	Flight Year: 2006	USDA/NAIP
2002	1"=625'	Acquisition Date: January 01, 2002	USGS/DOQQ
1994	1"=625'	Acquisition Date: January 01, 1994	USGS/DOQQ
1989	1"=625'	Flight Date: August 15, 1989	USDA
1985	1"=625'	Flight Date: July 28, 1985	USDA
1978	1"=625'	Flight Date: September 20, 1978	USDA
1967	1"=625'	Flight Date: May 15, 1967	USDA
1959	1"=625'	Flight Date: October 15, 1959	USDA
1938	1"=625'	Flight Date: June 14, 1938	USDA

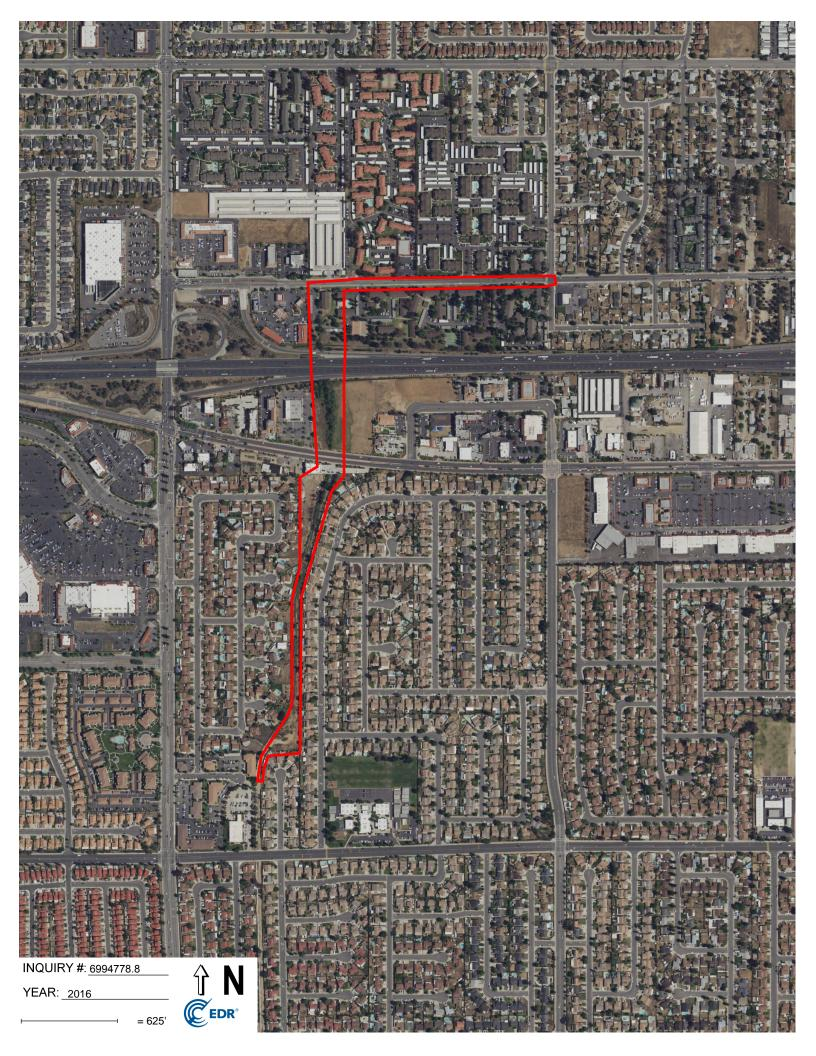
When delivered electronically by EDR, the aerial photo images included with this report are for ONE TIME USE ONLY. Further reproduction of these aerial photo images is prohibited without permission from EDR. For more information contact your EDR Account Executive.

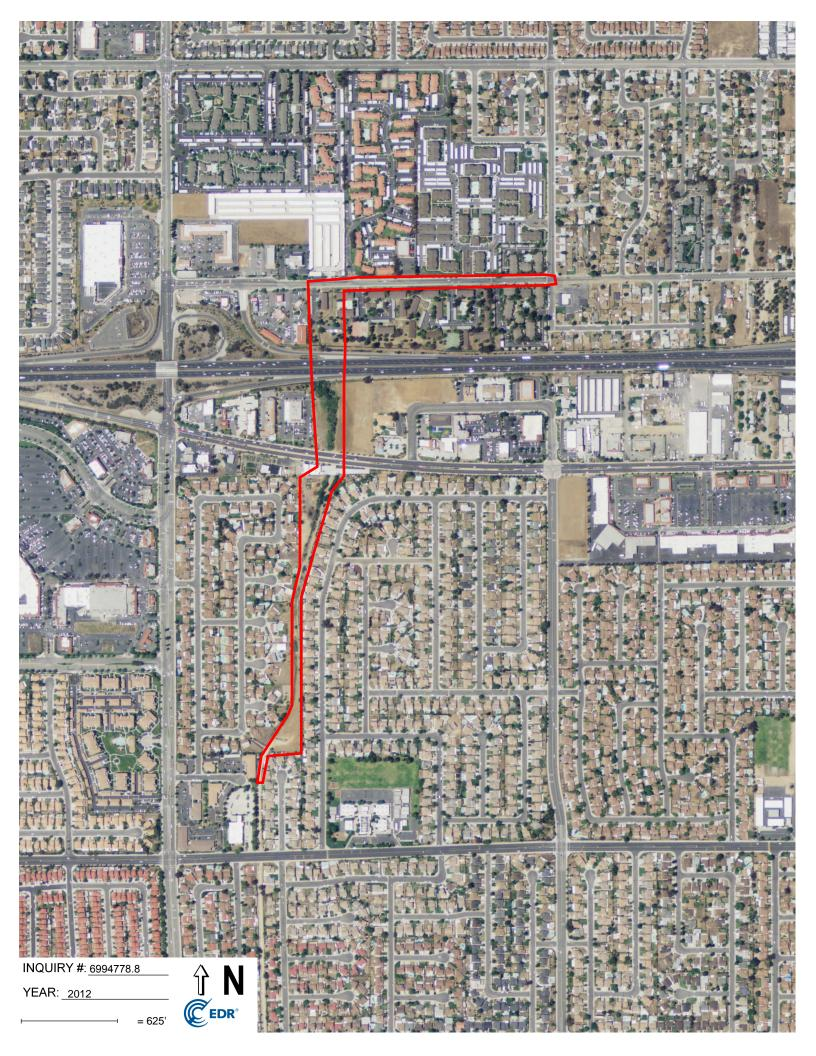
Disclaimer - Copyright and Trademark Notice

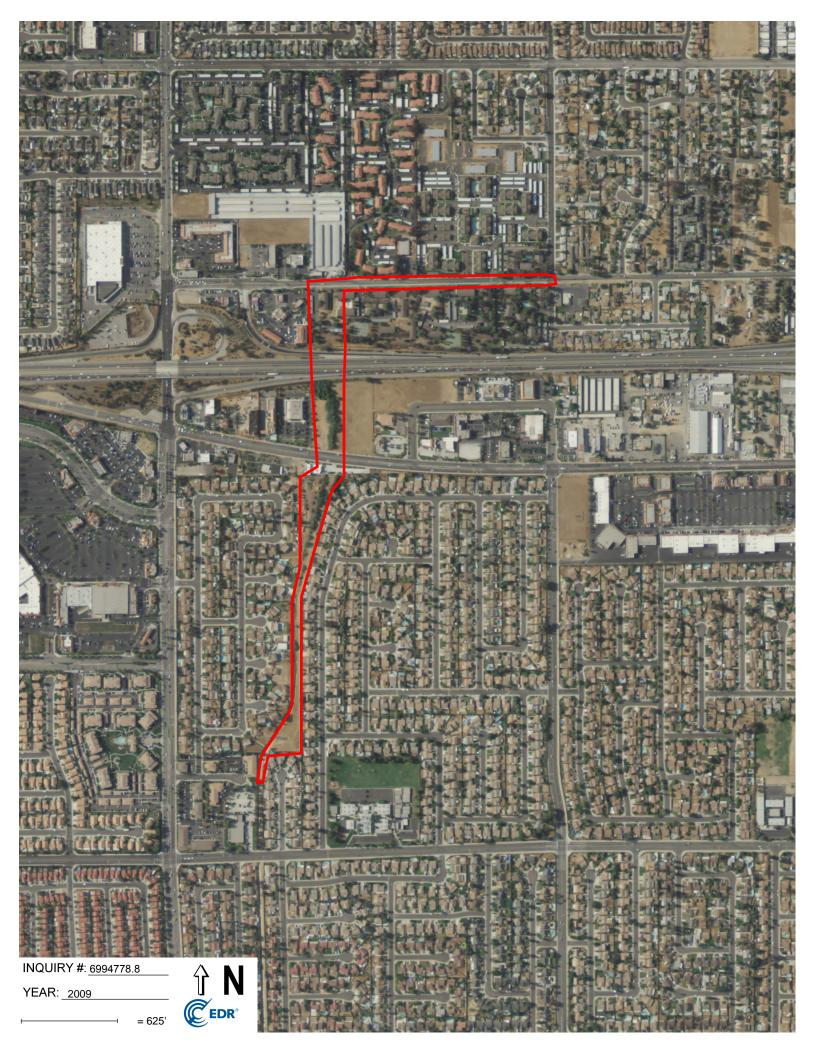
This Report contains certain information obtained from a variety of public and other sources reasonably available to Environmental Data Resources, Inc. It cannot be concluded from this Report that coverage information for the target and surrounding properties does not exist from other sources. NO WARRANTY EXPRESSED OR IMPLIED, IS MADE WHATSOEVER IN CONNECTION WITH THIS REPORT. ENVIRONMENTAL DATA RESOURCES, INC. SPECIFICALLY DISCLAIMS THE MAKING OF ANY SUCH WARRANTIES, INCLUDING WITHOUT LIMITATION, MERCHANTABILITY OR FITNESS FOR A PARTICULAR USE OR PURPOSE. ALL RISK IS ASSUMED BY THE USER. IN NO EVENT SHALL ENVIRONMENTAL DATA RESOURCES, INC. BE LIABLE TO ANYONE, WHETHER ARISING OUT OF ERRORS OR OMISSIONS, NEGLIGENCE, ACCIDENT OR ANY OTHER CAUSE, FOR ANY LOSS OF DAMAGE, INCLUDING, WITHOUT LIMITATION, SPECIAL, INCIDENTAL, CONSEQUENTIAL, OR EXEMPLARY DAMAGES. ANY LIABILITY ON THE PART OF ENVIRONMENTAL DATA RESOURCES, INC. IS STRICTLY LIMITED TO A REFUND OF THE AMOUNT PAID FOR THIS REPORT. Purchaser accepts this Report "AS IS". Any analyses, estimates, ratings, environmental risk levels or risk codes provided in this Report are provided for illustrative purposes only, and are not intended to provide, nor should they be interpreted as providing any facts regarding, or prediction or forecast of, any environmental risk for any property. Only a Phase I Environmental Site Assessment performed by an environmental professional can provide information regarding the environmental risk for any property. Additionally, the information provided in this Report is not to be construed as legal advice.

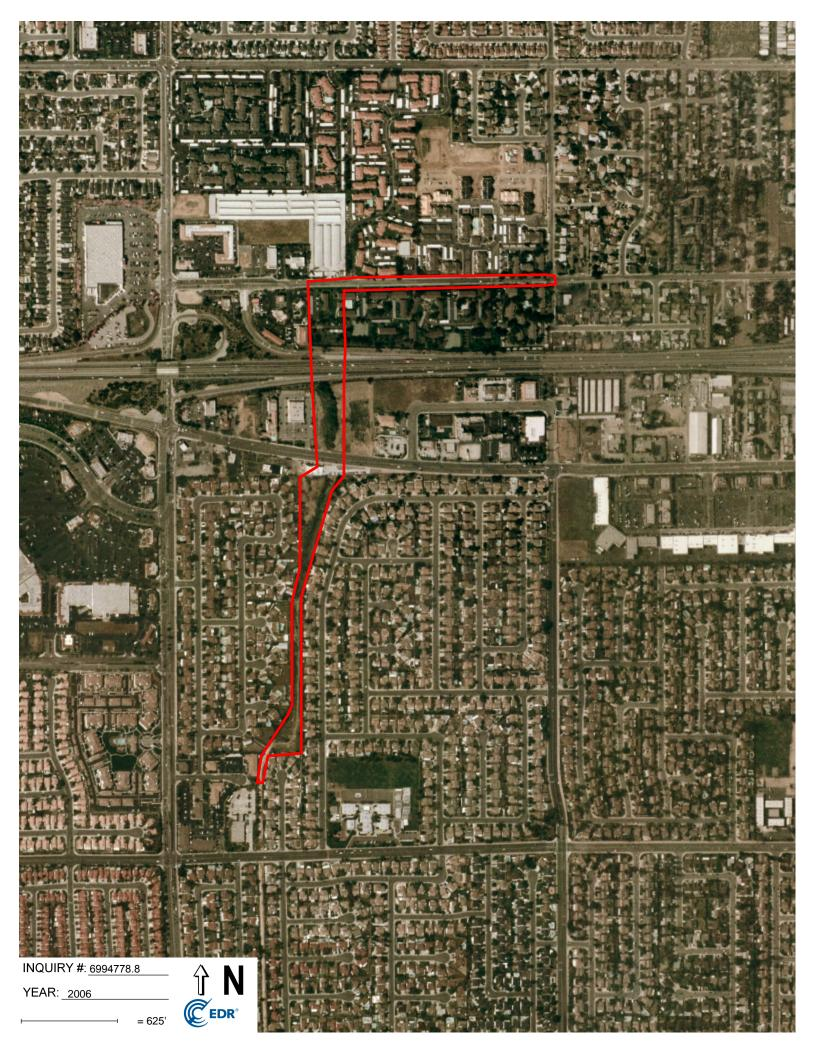
Copyright 2022 by Environmental Data Resources, Inc. All rights reserved. Reproduction in any media or format, in whole or in part, of any report or map of Environmental Data Resources, Inc., or its affiliates, is prohibited without prior written permission.

EDR and its logos (including Sanborn and Sanborn Map) are trademarks of Environmental Data Resources, Inc. or its affiliates. All other trademarks used herein are the property of their respective owners.

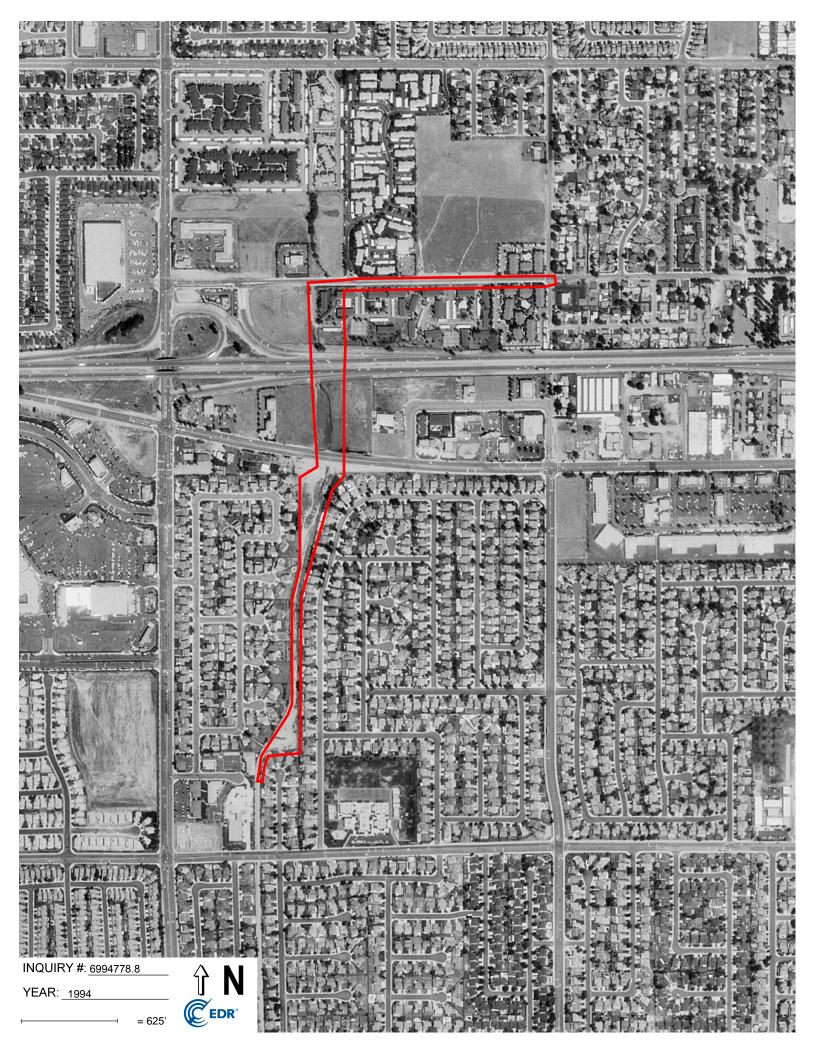


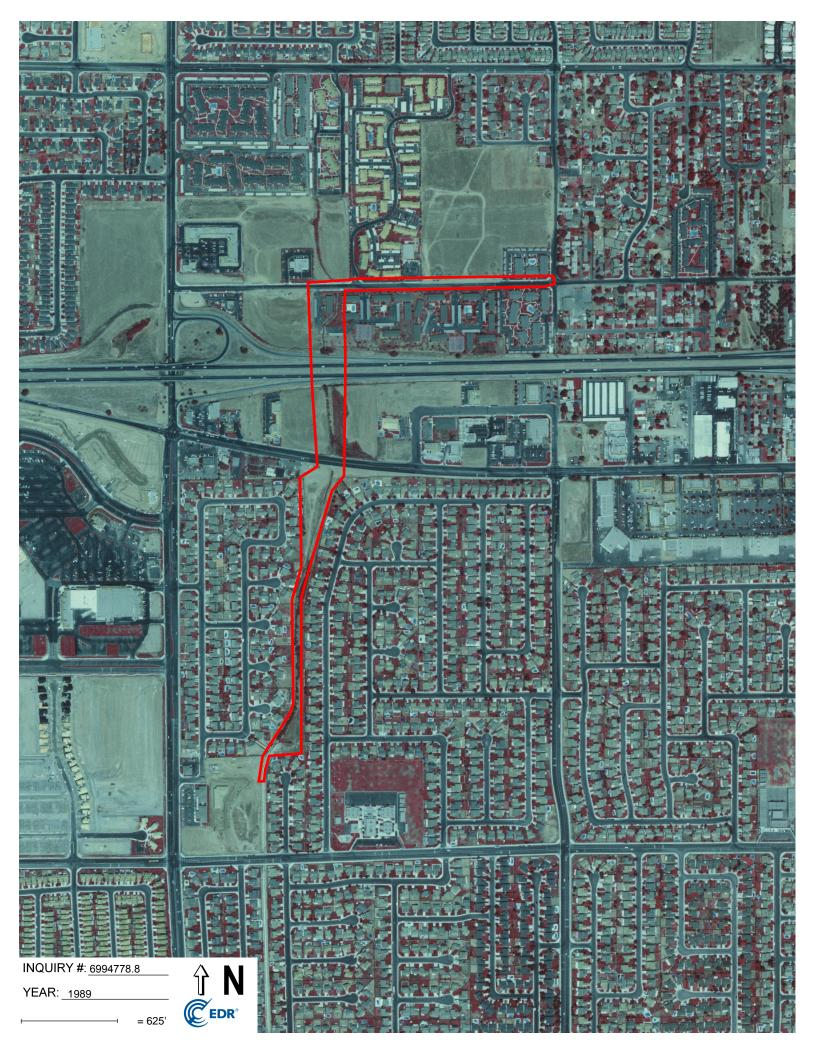


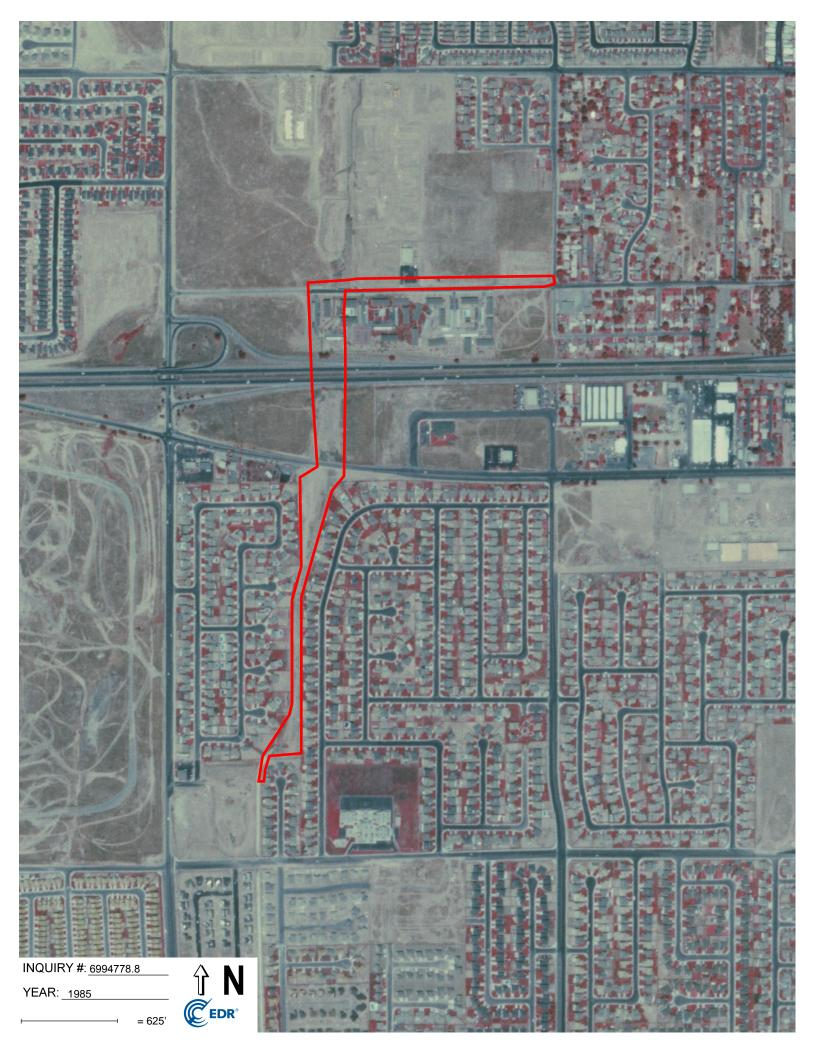





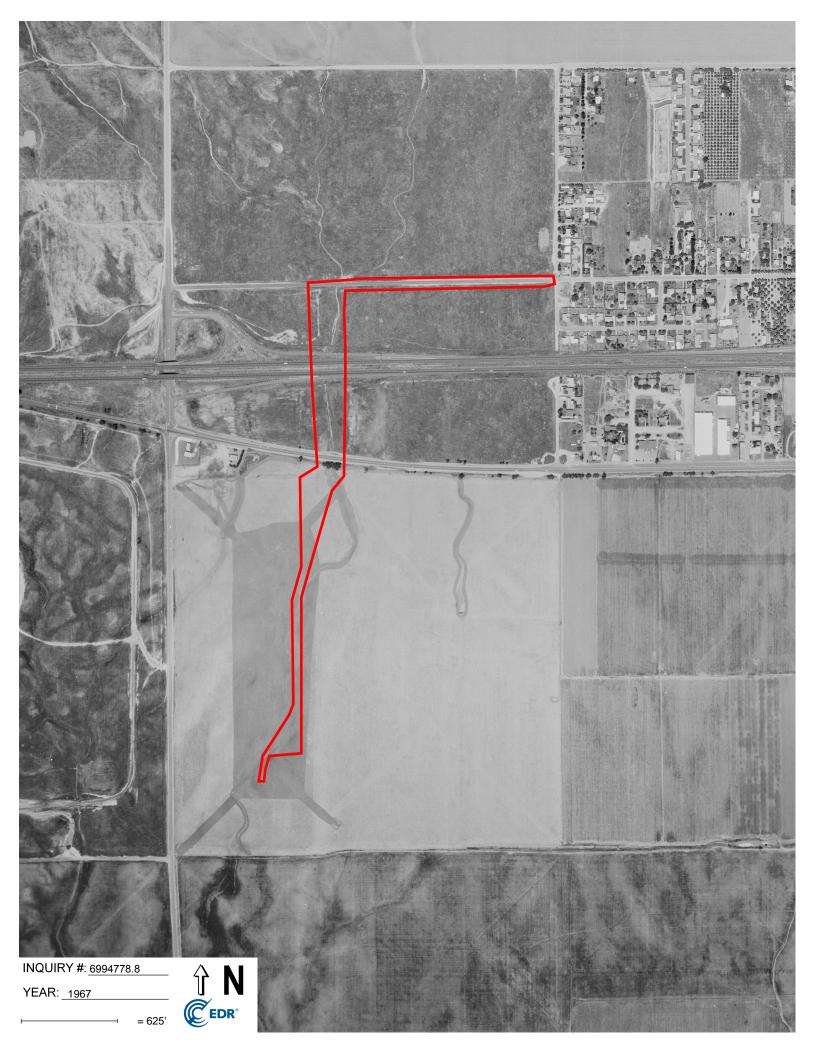
















Sunnymead Graham/Hemlock Moreno Valley, CA 92557

Inquiry Number: 6994778.4

May 25, 2022

EDR Historical Topo Map Report

with QuadMatch™



EDR Historical Topo Map Report

05/25/22

Site Name: Client Name:

Sunnymead WSP USA Inc.

Graham/Hemlock 2025 Gateway Place
Moreno Valley, CA 92557 San Jose, CA 95110
EDR Inquiry # 6994778.4 Contact: Becky Sundilson



EDR Topographic Map Library has been searched by EDR and maps covering the target property location as provided by WSP USA Inc. were identified for the years listed below. EDR's Historical Topo Map Report is designed to assist professionals in evaluating potential liability on a target property resulting from past activities. EDRs Historical Topo Map Report includes a search of a collection of public and private color historical topographic maps, dating back to the late 1800s.

Search Results:		Coordinates:	
P.O.#	2530.03.01	Latitude:	33.9425 33° 56' 33" North
Project:	Sunnymead	Longitude:	-117.258217 -117° 15' 30" West
-	•	UTM Zone:	Zone 11 North
		UTM X Meters:	476138.13
		UTM Y Meters:	3755810.54
		Elevation:	1661.74' above sea level
Maps Provided:			

2018	1943
2015	1942
2012	1901
1980	
1973	
1967	
1953	
1947	

Disclaimer - Copyright and Trademark Notice

This Report contains certain information obtained from a variety of public and other sources reasonably available to Environmental Data Resources, Inc. It cannot be concluded from this Report that coverage information for the target and surrounding properties does not exist from other sources. NO WARRANTY EXPRESSED OR IMPLIED, IS MADE WHATSOEVER IN CONNECTION WITH THIS REPORT. ENVIRONMENTAL DATA RESOURCES, INC. SPECIFICALLY DISCLAIMS THE MAKING OF ANY SUCH WARRANTIES, INCLUDING WITHOUT LIMITATION, MERCHANTABILITY OR FITNESS FOR A PARTICULAR USE OR PURPOSE. ALL RISK IS ASSUMED BY THE USER. IN NO EVENT SHALL ENVIRONMENTAL DATA RESOURCES, INC. BE LIABLE TO ANYONE, WHETHER ARISING OUT OF ERRORS OR OMISSIONS, NEGLIGENCE, ACCIDENT OR ANY OTHER CAUSE, FOR ANY LOSS OF DAMAGE, INCLUDING, WITHOUT LIMITATION, SPECIAL, INCIDENTAL, CONSEQUENTIAL, OR EXEMPLARY DAMAGES. ANY LIABILITY ON THE PART OF ENVIRONMENTAL DATA RESOURCES, INC. IS STRICTLY LIMITED TO A REFUND OF THE AMOUNT PAID FOR THIS REPORT. Purchaser accepts this Report "AS IS". Any analyses, estimates, ratings, environmental risk levels or risk codes provided in this Report are provided for illustrative purposes only, and are not intended to provide, nor should they be interpreted as providing any facts regarding, or prediction or forecast of, any environmental risk for any property. Only a Phase I Environmental Site Assessment performed by an environmental professional can provide information regarding the environmental risk for any property. Additionally, the information provided in this Report is not to be construed as legal advice.

Copyright 2022 by Environmental Data Resources, Inc. All rights reserved. Reproduction in any media or format, in whole or in part, of any report or map of Environmental Data Resources, Inc., or its affiliates, is prohibited without prior written permission.

EDR and its logos (including Sanborn and Sanborn Map) are trademarks of Environmental Data Resources, Inc. or its affiliates. All other trademarks used herein are the property of their respective owners.

Topo Sheet Key

This EDR Topo Map Report is based upon the following USGS topographic map sheets.

2018 Source Sheets



Riverside East 2018 7.5-minute, 24000



Sunnymead 2018 7.5-minute, 24000

2015 Source Sheets



Riverside East 2015 7.5-minute, 24000



Sunnymead 2015 7.5-minute, 24000

2012 Source Sheets



Riverside East 2012 7.5-minute, 24000



Sunnymead 2012 7.5-minute, 24000

1980 Source Sheets



Sunnymead 1980 7.5-minute, 24000 Aerial Photo Revised 1978



Riverside East 1980 7.5-minute, 24000 Aerial Photo Revised 1978

Topo Sheet Key

This EDR Topo Map Report is based upon the following USGS topographic map sheets.

1973 Source Sheets



Sunnymead 1973 7.5-minute, 24000 Aerial Photo Revised 1973

1967 Source Sheets



Riverside East 1967 7.5-minute, 24000 Aerial Photo Revised 1966



Sunnymead 1967 7.5-minute, 24000 Aerial Photo Revised 1966

1953 Source Sheets



Riverside East 1953 7.5-minute, 24000 Aerial Photo Revised 1951



Sunnymead 1953 7.5-minute, 24000 Aerial Photo Revised 1951

1947 Source Sheets



RIVERSIDE 1947 15-minute, 50000

Topo Sheet Key

This EDR Topo Map Report is based upon the following USGS topographic map sheets.

1943 Source Sheets



PERRIS 1943 15-minute, 62500

1942 Source Sheets



Perris 1942 15-minute, 62500 Aerial Photo Revised 1939



Riverside 1942 15-minute, 62500 Aerial Photo Revised 1939

1901 Source Sheets



Riverside 1901 15-minute, 62500

SW

S

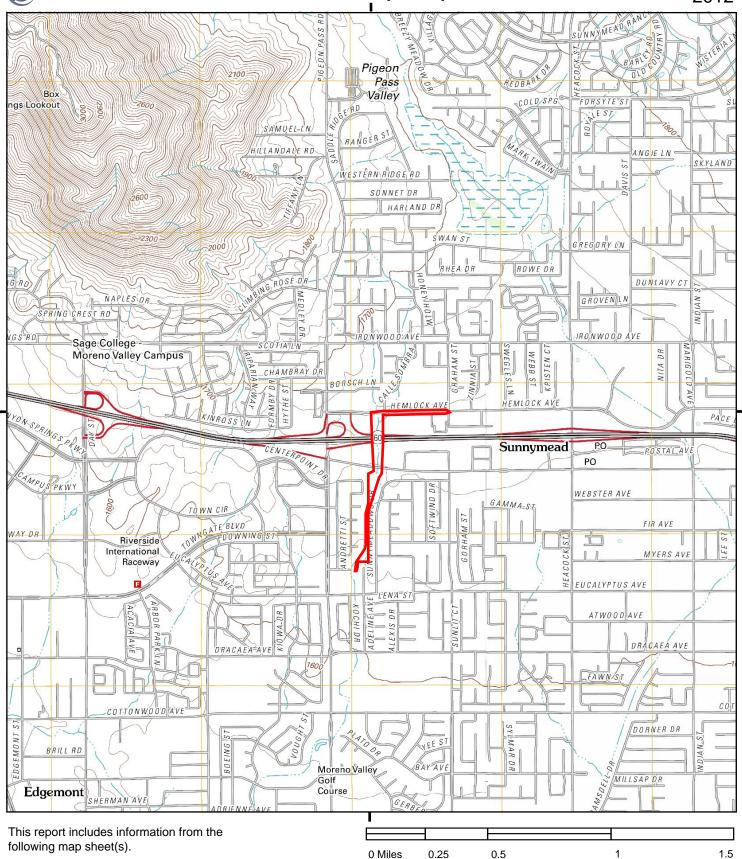
SE



SW

S

SE



NW Ν TP, Riverside East, 2012, 7.5-minute E, Sunnymead, 2012, 7.5-minute W SW S SE

SITE NAME: Sunnymead Graham/Hemlock ADDRESS:

Moreno Valley, CA 92557

WSP USA Inc. CLIENT:

SE

SW

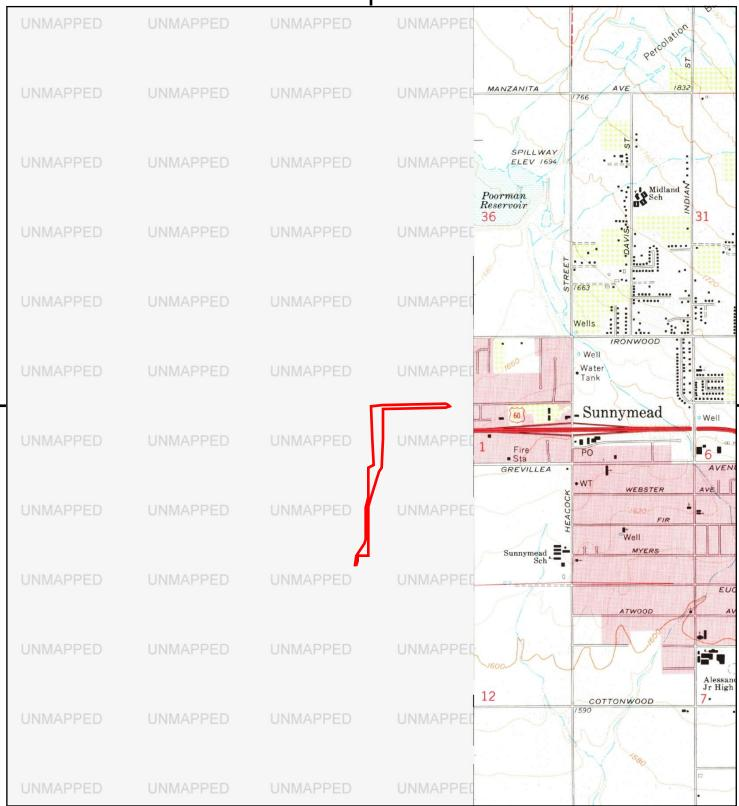
NW N NE
TP, Riverside East, 1980, 7.5-minute
E, Sunnymead, 1980, 7.5-minute

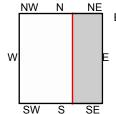
E

0 Miles 0.25 0.5 1 1.5

SITE NAME: Sunnymead ADDRESS: Graham/Hemlock

Moreno Valley, CA 92557





E, Sunnymead, 1973, 7.5-minute

SITE NAME: Sunnymead

0.25

0 Miles

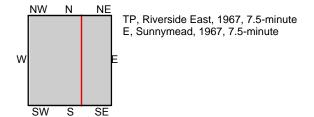
ADDRESS: Graham/Hemlock

0.5

Moreno Valley, CA 92557

CLIENT: WSP USA Inc.

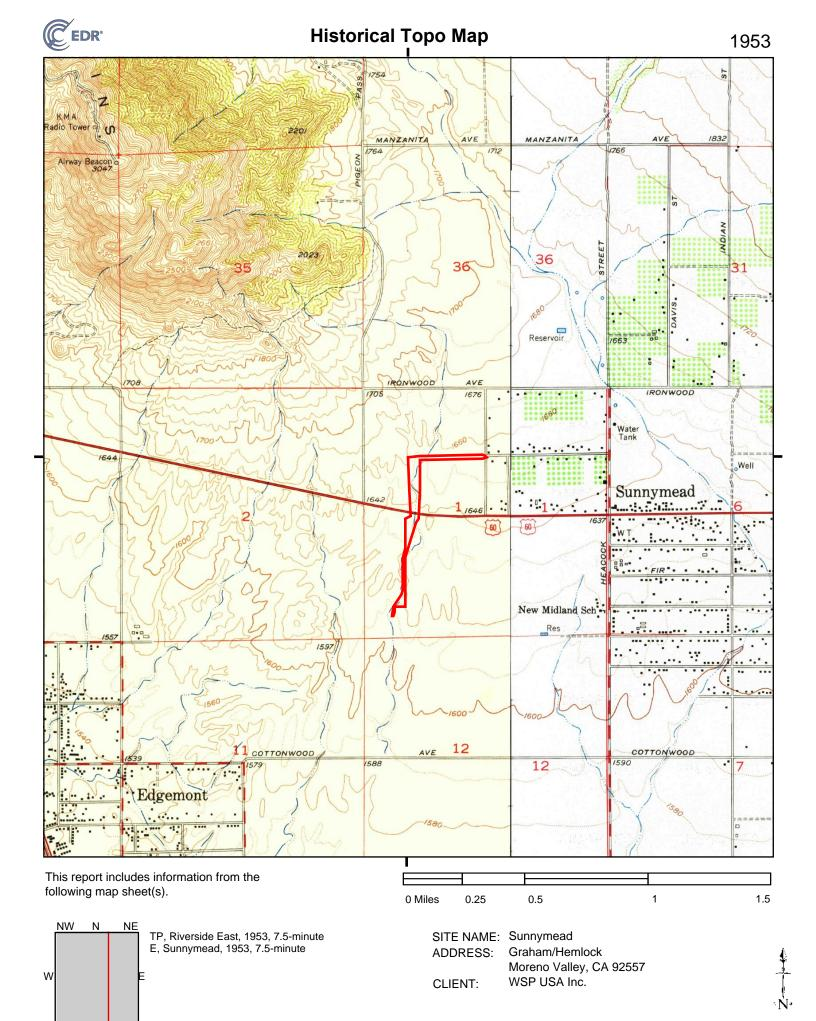
1.5



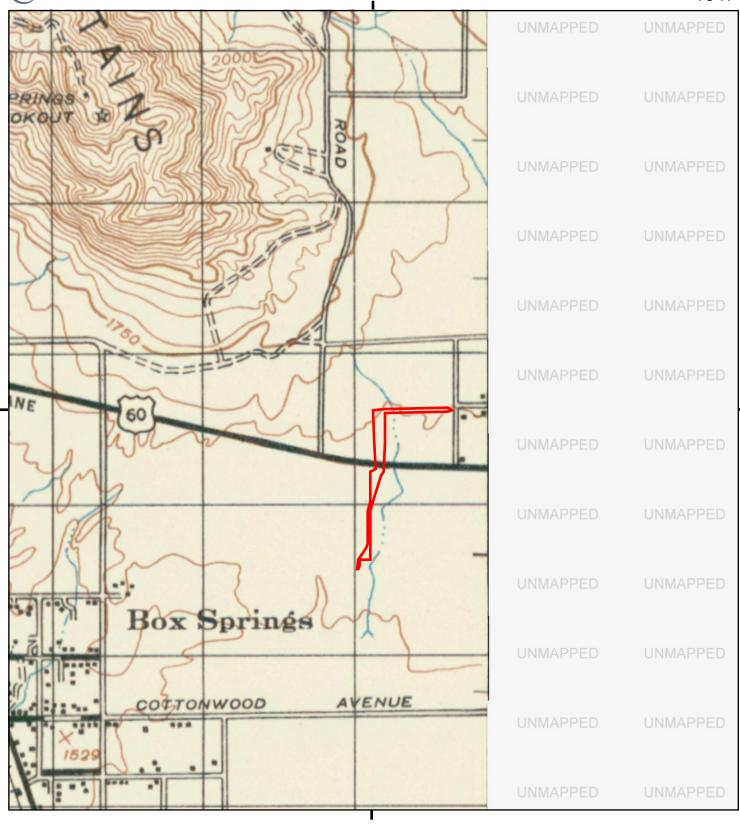
0 Miles 0.25 0.5 1 1.5

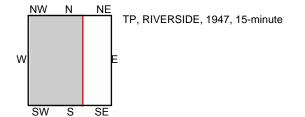
SITE NAME: Sunnymead ADDRESS: Graham/Hemlock

Moreno Valley, CA 92557



SW



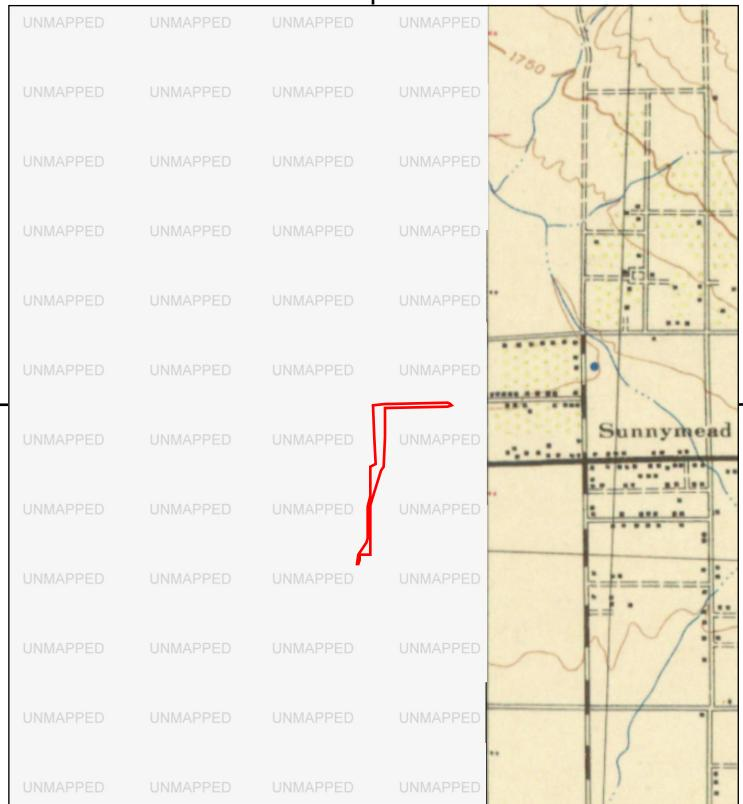


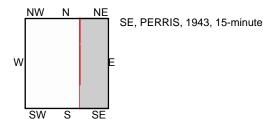
0 Miles 0.25 0.5 1 1.5

SITE NAME: Sunnymead ADDRESS: Graham/Hemlock

Moreno Valley, CA 92557



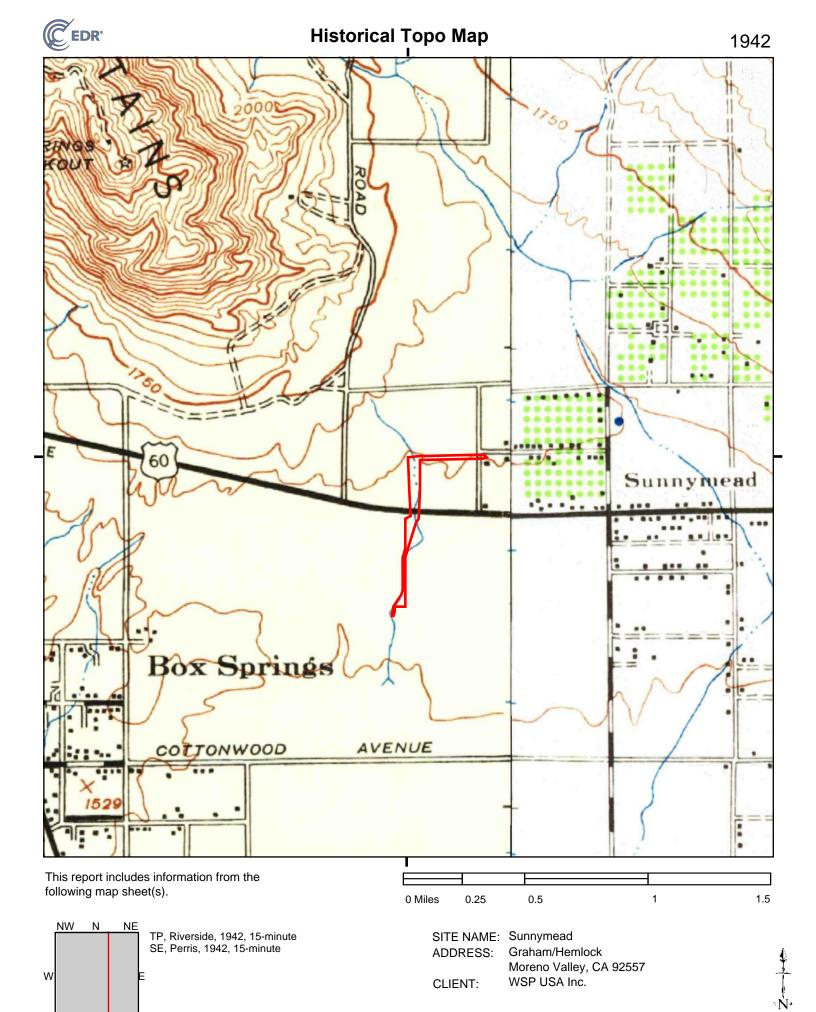




0 Miles 0.25 0.5 1 1.5

SITE NAME: Sunnymead ADDRESS: Graham/Hemlock

Moreno Valley, CA 92557



NW N NE TP, Riverside, 1901, 15-minute

This report includes information from the

following map sheet(s).

0 Miles 0.25 0.5 1 1.5

SITE NAME: Sunnymead ADDRESS: Graham/Hemlock

Moreno Valley, CA 92557



Sunnymead Graham/Hemlock Moreno Valley, CA 92557

Inquiry Number: 6994778.3

May 25, 2022

Certified Sanborn® Map Report



Certified Sanborn® Map Report

05/25/22

Site Name: Client Name:

Sunnymead WSP USA Inc.
Graham/Hemlock 2025 Gateway Place
Moreno Valley, CA 92557 San Jose, CA 95110

EDR Inquiry # 6994778.3 Contact: Becky Sundilson



The Sanborn Library has been searched by EDR and maps covering the target property location as provided by WSP USA Inc. were identified for the years listed below. The Sanborn Library is the largest, most complete collection of fire insurance maps. The collection includes maps from Sanborn, Bromley, Perris & Browne, Hopkins, Barlow, and others. Only Environmental Data Resources Inc. (EDR) is authorized to grant rights for commercial reproduction of maps by the Sanborn Library LLC, the copyright holder for the collection. Results can be authenticated by visiting www.edrnet.com/sanborn.

The Sanborn Library is continually enhanced with newly identified map archives. This report accesses all maps in the collection as of the day this report was generated.

Certified Sanborn Results:

Certification # 8DCB-4E01-AC55

PO # 2530.03.01 **Project** Sunnymead

UNMAPPED PROPERTY

This report certifies that the complete holdings of the Sanborn Library, LLC collection have been searched based on client supplied target property information, and fire insurance maps covering the target property were not found.



Sanborn® Library search results

Certification #: 8DCB-4E01-AC55

The Sanborn Library includes more than 1.2 million fire insurance maps from Sanborn, Bromley, Perris & Browne, Hopkins, Barlow and others which track historical property usage in approximately 12,000 American cities and towns. Collections searched:

✓ Library of Congress

✓ University Publications of America

▼ EDR Private Collection

The Sanborn Library LLC Since 1866™

Limited Permission To Make Copies

WSP USA Inc. (the client) is permitted to make up to FIVE photocopies of this Sanborn Map transmittal and each fire insurance map accompanying this report solely for the limited use of its customer. No one other than the client is authorized to make copies. Upon request made directly to an EDR Account Executive, the client may be permitted to make a limited number of additional photocopies. This permission is conditioned upon compliance by the client, its customer and their agents with EDR's copyright policy; a copy of which is available upon request.

Disclaimer - Copyright and Trademark Notice

This Report contains certain information obtained from a variety of public and other sources reasonably available to Environmental Data Resources, Inc. It cannot be concluded from this Report that coverage information for the target and surrounding properties does not exist from other sources. NO WARRANTY EXPRESSED OR IMPLIED, IS MADE WHATSOEVER IN CONNECTION WITH THIS REPORT. ENVIRONMENTAL DATA RESOURCES, INC. SPECIFICALLY DISCLAIMS THE MAKING OF ANY SUCH WARRANTIES, INCLUDING WITHOUT LIMITATION, MERCHANTABILITY OR FITNESS FOR A PARTICULAR USE OR PURPOSE. ALL RISK IS ASSUMED BY THE USER. IN NO EVENT SHALL ENVIRONMENTAL DATA RESOURCES, INC. BE LIABLE TO ANYONE, WHETHER ARISING OUT OF ERRORS OR OMISSIONS, NEGLIGENCE, ACCIDENT OR ANY OTHER CAUSE, FOR ANY LOSS OF DAMAGE, INCLUDING, WITHOUT LIMITATION, SPECIAL, INCIDENTAL, CONSEQUENTIAL, OR EXEMPLARY DAMAGES. ANY LIABILITY ON THE PART OF ENVIRONMENTAL DATA RESOURCES, INC. IS STRICTLY LIMITED TO A REFUND OF THE AMOUNT PAID FOR THIS REPORT. Purchaser accepts this Report "AS IS". Any analyses, estimates, ratings, environmental risk levels or risk codes provided in this Report are provided for illustrative purposes only, and are not intended to provide, nor should they be interpreted as providing any facts regarding, or prediction or forecast of, any environmental risk for any property. Only a Phase I Environmental Site Assessment performed by an environmental professional can provide information regarding the environmental risk for any property. Additionally, the information provided in this Report is not to be construed as legal advice.

Copyright 2022 by Environmental Data Resources, Inc. All rights reserved. Reproduction in any media or format, in whole or in part, of any report or map of Environmental Data Resources, Inc., or its affiliates, is prohibited without prior written permission.

EDR and its logos (including Sanborn and Sanborn Map) are trademarks of Environmental Data Resources, Inc. or its affiliates. All other trademarks used herein are the property of their respective owners.

Sunnymead

Graham & Hemlock Moreno Valley, CA 92557

Inquiry Number: 6994778.5

May 31, 2022

The EDR-City Directory Image Report




TABLE OF CONTENTS

SECTION

Executive Summary

Findings

City Directory Images

Thank you for your business.

Please contact EDR at 1-800-352-0050 with any questions or comments.

Disclaimer - Copyright and Trademark Notice

This Report contains certain information obtained from a variety of public and other sources reasonably available to Environmental Data Resources, Inc. It cannot be concluded from this Report that coverage information for the target and surrounding properties does not exist from other sources. NO WARRANTY EXPRESSED OR IMPLIED, IS MADE WHATSOEVER IN CONNECTION WITH THIS REPORT. ENVIRONMENTAL DATA RESOURCES, INC. SPECIFICALLY DISCLAIMS THE MAKING OF ANY SUCH WARRANTIES, INCLUDING WITHOUT LIMITATION, MERCHANTABILITY OR FITNESS FOR A PARTICULAR USE OR PURPOSE. ALL RISK IS ASSUMED BY THE USER. IN NO EVENT SHALL ENVIRONMENTAL DATA RESOURCES, INC. BE LIABLE TO ANYONE, WHETHER ARISING OUT OF ERRORS OR OMISSIONS, NEGLIGENCE, ACCIDENT OR ANY OTHER CAUSE, FOR ANY LOSS OR DAMAGE, INCLUDING, WITHOUT LIMITATION, SPECIAL, INCIDENTAL, CONSEQUENTIAL, OR EXEMPLARY DAMAGES. ANY LIABILITY ON THE PART OF ENVIRONMENTAL DATA RESOURCES, INC. IS STRICTLY LIMITED TO A REFUND OF THE AMOUNT PAID FOR THIS REPORT. Purchaser accepts this Report "AS IS". Any analyses, estimates, ratings, environmental risk levels or risk codes provided in this Report are provided for illustrative purposes only, and are not intended to provide, nor should they be interpreted as providing any facts regarding, or prediction orforecast of, any environmental risk for any property. Only a Phase I Environmental Site Assessment performed by an environmental professional can provide information regarding the environmental risk for any property. Additionally, the information provided in this Report is not to be construed as legal advice.

Copyright 2020 by Environmental Data Resources, Inc. All rights reserved. Reproduction in any media or format, in whole or in part, of any report or map of Environmental Data Resources, Inc. or its affiliates is prohibited without prior written permission.

EDR and its logos (including Sanborn and Sanborn Map) are trademarks of Environmental Data Resources, Inc. or its affiliates. All other trademarks used herein are the property of their respective owners.

EXECUTIVE SUMMARY

DESCRIPTION

Environmental Data Resources, Inc.'s (EDR) City Directory Report is a screening tool designed to assist environmental professionals in evaluating potential liability on a target property resulting from past activities. EDR's City Directory Report includes a search of available city directory data at 5 year intervals.

RECORD SOURCES

EDR's Digital Archive combines historical directory listings from sources such as Cole Information and Dun & Brad street. These standard sources of property information complement and enhance each other to provide a more comprehensive report.

EDR is licensed to reproduce certain City Directory works by the copyright holders of those works. The purchaser of this EDR City Directory Report may include it in report(s) delivered to a customer. Reproduction of City Directories without permission of the publisher or licensed vendor may be a violation of copyright.



RESEARCH SUMMARY

The following research sources were consulted in the preparation of this report. A check mark indicates where information was identified in the source and provided in this report.

<u>Year</u>	Target Street	Cross Street	<u>Source</u>
2017			EDR Digital Archive
2014			EDR Digital Archive
2010			EDR Digital Archive
2005			EDR Digital Archive
2000			EDR Digital Archive
1995			EDR Digital Archive
1992			EDR Digital Archive
1990			Haines Criss-Cross Directory
1985			Haines Criss-Cross Directory
1980			Haines Criss-Cross Directory
1976			Haines Criss-Cross Directory
1971			Haines Criss-Cross Directory

FINDINGS

TARGET PROPERTY STREET

Graham & Hemlock Moreno Valley, CA 92557

1995

1992

1990

1990

1985

1980

pg A27

pg A29

pg A32

pg A33

<u>Year</u>	<u>CD Image</u>	<u>Source</u>	
GRAHAM	<u>ST</u>		
2017	pg A2	EDR Digital Archive	
2014	pg A7	EDR Digital Archive	
2010	pg A12	EDR Digital Archive	
2005	pg A17	EDR Digital Archive	
2000	pg A22	EDR Digital Archive	
1995	pg A25	EDR Digital Archive	
1992	pg A28	EDR Digital Archive	
1990	pg A30	Haines Criss-Cross Directory	
1990	pg A31	Haines Criss-Cross Directory	
1985	pg A34	Haines Criss-Cross Directory	
1980	pg A35	Haines Criss-Cross Directory	
1980	pg A36	Haines Criss-Cross Directory	
1976	pg A37	Haines Criss-Cross Directory	
1971	-	Haines Criss-Cross Directory	Street not listed in Source
HEMLOCK	<u>CAVE</u>		
2017	pg A5	EDR Digital Archive	
2014	pg A10	EDR Digital Archive	
2010	pg A15	EDR Digital Archive	
2005	pg A20	EDR Digital Archive	
2000	pg A24	EDR Digital Archive	

EDR Digital Archive

EDR Digital Archive

Haines Criss-Cross Directory

Haines Criss-Cross Directory

Haines Criss-Cross Directory

Haines Criss-Cross Directory

6994778-5 Page 2

Target and Adjoining not listed in Source

Target and Adjoining not listed in Source

FINDINGS

<u>Year</u>	<u>CD Image</u>	<u>Source</u>	
1976	-	Haines Criss-Cross Directory	Target and Adjoining not listed in Source
1971	-	Haines Criss-Cross Directory	Street not listed in Source

6994778-5 Page 3

FINDINGS

CROSS STREETS

No Cross Streets Identified

6994778-5 Page 4



Target Street Cross Street Source

- EDR Digital Archive

GRAHAM ST 2017

	510 till till 51 2517
11784	GONZALES, MARTIN L
11792	MILLER, CAMERON
11800	GARCIA, HILBERTO G
11808	LUQUE, FABIOLA
11816	ALVAREZ, ALVIN N
11824	BENNETT, CASE E
11832	HERRERA, MARTIN
11840	MAGALLAN, HERIBERTO
11848	SANCHEZ, JOSE
11849	MCKEE, ROBERT P
11854	YBARRA, EDWARD D
11855	GOMEZ, JAMIE V
11860	MORALES, OSCAR
11861	REYES, VICTOR J
11867	PAREDES, JESSICA
11885	SIFUENTES, DIMAS
11886	FELIX, FRANCISCO
11897	STRATTON, CLAYTON
11898	BASTA, ABEL S
11905	WILLIAMS, CICELLI C
11906	HERNANDEZ, HERNAN
11913	GRAHAM, SITESH
11921	GOMEZ, MARY A
11929	MARTINEZ, GABINO A
11938	OWENS, NILES J
11945	PINZON, EDUARDO
11946	GREEN, JONATHAN E
11954	HERNANDEZ, HECTOR
11970	FINCH, RUSSELL C
11978	SANTANA, SERGIO L
11986	NYANTEKYI, EMELIA A
11994	POSADAS, KERI L
12050	ANDERSON, RAZELL
12060	BAKER, DANNY W
12074	SOLORZANO, FRANCISCO
12088	HOMMEL, JIMMY L
12100	RODRIGUEZ, JUAN
12105	QUIROZ, HERIBERTO E
12110	BONNER, RAYMOND
12118	FRAUSTO, JOSE E
12126	JOHNSON, MICHAEL
12134	SAMS, MARIE
12142	ELSHABASY, ADLY S
12152	GIL, ALFONSO M
12172	CORONA, CYNTHIA
12182	ANDERSON, SHERRY L
12215	ALEXANDER, FLINT
	ALVAREZ, ANGEL R
	BARNETT, KALEELAH
	BLUE, CHRISTOPHER

<u>Target Street</u> <u>Cross Street</u> <u>Source</u>

✓ - EDR Digital Archive

GRAHAM ST 2017 (Cont'd)

12215 BOBO, CRYSTAL I

CASTREJON, LINDA

CONNERS, DAVID M

FRANCO, ENGEE

GONZALEZ, AMBER

GREEN, ROLAND

LIABBIG BRESTON

HARRIS, PRESTON H

HOUSTON, JON M

HUNTER, YOLANDA S

JOHNSON, DENNIS

JORDAN, ERIC

MACIEL, FRANCINE

MARTIN, WANDA

MCLAUGHLIN, MICHELLE A

OLIVER, CHARLES

PICKERSGILL, CRISTAL A

ROBERTSON, LADONNA

RODRIGUEZ, YESENIA L

RUSHING, JERRY S

SHAKOTNO, STEPHEN J

SWANSON, CHRYSTAL

VERGES, DAMARIE

WEBSTER, TESIA

WHITE, LANCE

WILSON, MATHEW

12218 HARRIS, CHRIS J

12230 ARAMBURO, CARLOS C

12315 BARLOW, MARY

BILLINGTON, JMOY

BROWN, DANIEL

CALIXTO, RAUL

CINCLAIR, BRENDA

COLE, TONNIE

COOK, CECELIA

CURETON, CYNTHIA

DADE, ANIYAH

DAVIS, JOSHUA

DAVIS, RAYMELL

DENT, CHERYL A

DENT, CLAUDE

DEVINE, BIANCA

DUVALL, ROZ H

ELISEO, VINCENCO

ESCALERA, DANIEL

FIELDS, APRIL S

FLOYD, ERIN

GONZALEZ, AMBER

GONZALEZ, S

HADDOCK, LAMETRIA

HILL, NATASHA

<u>Target Street</u> <u>Cross Street</u> <u>Source</u>

✓ - EDR Digital Archive

GRAHAM ST 2017 (Cont'd)

12315 HOLDER, NIQUITA

KEEBLE, DAWN E

LANDA, ROSA M

LECOUNT, TREY

MACKEY, CLARENCE

MARTINEZ, RICKY

MAYHAND, SONYA

MIKKELSON, ALISHA

MILLER, EBONY

MILLSAP, MARTINA

MITCHELL, SAMANTHA

MORENO, JEANETTE

MORENO, TAWNY E

OLIVAS, PAUL R

PEREZ, AMANDA M

PEREZ, NELSON

POE, DEANDRE

POLK, VICTORIA

RAMOS, MARTHA

ROBLEDO, LASHAWN

ROBLEDO, LASHAWNA L

ROSRIO, HUMBERTO

ROSS, ANDI J

SCOTT, ALENA M

SCOTT, WAYNE

SEBULSKY, DWANE

SEDZRO, EDEM B

SHEPPARD, JAMES H

SMITH, EDDIELEE O

SMITH, MARIA A

THOMAS, JAMES E

THOMPSON, STACEY L

TYSON, MARY

ULRICH, EVALEE

VARGAS, GUILLERMO

WEATHERMAN, YESHASWINI

WILEY, STEPHANIE

WILLIAMS, JACQUELINE

WILLIAMS, ROBERT

WYNN, GAIL

YOUNG, KEITH

ZAMOREZ, PETER

ZARAGOZA, JOSE

12325 ASHWOOD APARTMENTS

Target Street Cross Street Source

→ EDR Digital Archive

HEMLOCK AVE 2017

23050	AC NEJEDLY	
22425	DUNN EDWARDS PAINTS	
	BURGER KING CERTIFIED TIRE & SERVICE CENTERS	
23133	MORENO VALLEY PARAMOUNT LOCKSMITH IN	
23160	AMERICAS TIRE	
	HENLEY PACIFIC LA LLC	
_0.00	VALVOLINE INSTANT OIL CHANGE	
23180	A & S SMOG	
	REAL LIVING PREMIER REALTY	
23185	TW FASSION	
	WESTERN DENTAL	
23190	TOTAL STORAGE SOLUTIONS	
	WESTERN STATES SELF STORAGE	
23195	BELCHER, MARTHA A	
	BOWLIN, SHERI	
	GALLOWAY, TAMMIE	
	JACKSON, CHRISTOPHER JACKSON, OLEVIA	
	KAISER, STANFIELD	
	KIM, LIZA M	
	MELLADO, ARTEMIO	
	RIDER, CLENESHA	
	ROJAS, GUZMAN	
	SPEARS, TERI M	
23227	BRIM, MARQUEL	
	FOUNTAIN, YOLANDA L	
	MUSTAFA, TAMUR	
	PAWLING, DAVID	
	SERNA, NATIALY	
	TARIQ, LANETTE TORRES, JESUS	
	TOWNGATE RACQUET CLUB APT	
	TRICE, RAMEL	
	WELLS, MICHAEL	
23229	BEAL, EMILY	
	BEAL, ROMANATE	
	CARDENAS, AMANDA	
	CARLISLE, ERNEST	
	GOODE, SHANNON	
	HARDING, LINDA J	
	HERNANDEZ, TONY	
	MARIN, HUGO O	
	NELSON, BERNICE C	
	TORRES, JESSICA	
23270	VANG, JULIE FAMILY SERVICE ASSOCIATION	
2321U	FAMILY SERVICES ASSOCIATION	
23273	AMARAL, M	
_5270	CROCI, R	

Target Street Cross Street Source

- EDR Digital Archive

HEMLOCK AVE 2017 (Cont'd)

23273 FORD, DEONTRAY I

HANSBERGER, BRENDA HARPER, AGUSTINE HARPER, DANIEL

JONES, LUCY KELLEY, MAE

VASQUEZ, JEREMI

23285 BARGAS, MELISSA

DARGAS, MELISSA

JONES, ANGELA LYNCH, CHRISTOPHER MALDONA, PASCULE MORALES, MARTIN ROBINSON, JASON

23299 DIAZ, DOUGLAS

EDICK, ROBERT J GAVIN, ROBERT

RANDOLPH, VANESSA N VASQUEZ-LOPEZ, CLETA

VAUGHN, HATTIE

23305 ADAMS, SAKINA

GREEN, ALICE JENKINS, JAMES TABOR, SARAH A WEST, LOURENA Target Street Cross Street Source

→ EDR Digital Archive

GRAHAM ST 2014

	2017
11784	NEGRETE, NAPOLEON C
11792	ANDERSON, THOMAS R
11800	GARCIA, HILBERTO
11808	OCCUPANT UNKNOWN,
11816	DIAZ, ARNOLD
11824	OCCUPANT UNKNOWN,
11832	HERRERA, MARTIN
11840	MAGALLAN, HERIBERTO
11841	CAMPBELL, CRAIG O
11848	ARZATE, MIKE
11849	MCKEE, ROBERT P
11854	YBARRA, EDWARD D
11855	SINGH, TAJINDER
11860	YBARRA, EDWARD D
11861	REYES, VICTOR J
11867	PAREDES, JESSICA
11874	JIMENEZ, EDGAR
11875	MAHARAJ, ROBERT
11885	SIFUENTES, DIMAS
11886	SALINAS, GEORGE G
11897	GUSTAVSEN, NICOLE
11898	BASTA, ABEL S
11905	WILLIAMSCRISP, CICELLI C
11906	GONZALEZ, SIMON
11913	CHAVEZ, LEONARDO
11914	KEMP, LEROY
11921	VELEZ, FERNANDO
11922	STANISLAUS, CLARISSA L
11929	LEONGUERRERO, DOLEEN C
11930	SILVER, PATRICIA
11938	ALFIER, LOUIS A
11939	OCCUPANT UNKNOWN,
11945	LUDWIG, SYLVIA
11946	GREEN, JONATHAN E
11954	PARTIDA, JESUS J
11962	GRAY, DIANA L
11970	FINCH, RUSSELL C
11978	STUCK, DALILAH
11986	NYANTEKYI, EMELIA A
11994	MORAN, KEN
12030	HERNANDEZ, HECTOR
12050	OCCUPANT UNKNOWN,
12060	HOMMEL, JIMMY
12088	HOMMEL, JIMMY L
12100	RODRIGUEZ, JUAN
12105	QUIROZ, HERIBERTO E
12110	PORTLOCK, GERALD
12118	FRAUSTO, JOSE E
12126	GASTON, JENNIFER M
40404	EDVIN CARLIOUS

12134 ERVIN, CARLIOUS

<u>Target Street</u> <u>Cross Street</u> <u>Source</u>

✓ - EDR Digital Archive

GRAHAM ST 2014 (Cont'd)

12152 GIL, ALFONSO M 12172 CORONA, CYNTHIA 12182 ANDERSON, SHERRY L 12198 SWEGLES, CHARLES L 12215 ALVAREZ, ANGEL R BARTOSCH, EVELYNN L BAXTER, JUNE BOBO, CRYSTAL I BROWN, NIKISHA BURTS, SHAKERA CANSECO, AMANDA COX, HEATHER A GARIBAY, MELISSA HARDY, CLIFTON E HAYES, KHRISTINA HEATHER, A HOUSTON, JON M HUNTER, YOLANDA S JORDAN, ERIC MCLAUGHLIN, MICHELLE A MEFFERD, LUCAS MORRISSEY, AMY L OLIVER, CHARLES PALETTA, JOHN W PERKINS, DESTINY QUIJADA, SANTIAGO RUBIO, DIANE E SANTANA, PADRO SOLEJ, JOHN SUMLIN, EARLINE VERGES, DAMARIE WHEELER, REBECCA WILSON, MATHEW WRIGHT, CHERRISH 12218 HARRIS, CHRIS J 12226 OCCUPANT UNKNOWN, 12230 DELGADO, BARBARA A 12315 AMEZCUA, EMMANUEL L BOOKER, D BOWLIN, RONNIE CALIXTO, RAUL CALLOWAY, GERALDINE CHANDLER, ROBIN CHAVEZ, ELIZABETH CHEATHAM, MONICA COLE, TONNIE COOK, CECELIA

> DENT, CLAUDE ELISEO, VINCENCO ESTRELLA, ERIC A

<u>Target Street</u> <u>Cross Street</u> <u>Source</u>

✓ - EDR Digital Archive

GRAHAM ST 2014 (Cont'd)

12315 FLOYD, ERIN

FOLSOM, MITCHELLE

GRAUMAN, MARIA

GUITON, RACHELLE

HARRIS, JLINDA

HERRON, ROBERT R

HILL, TYRONE

HOSKINS, CHAVELA

JOHNSON, DEE

JONES, JOHN A

JONES, YVETTE V

KEEBLE, DAWN E

KIM, LINA

LEWIS, MICHAEL

LOVE, VINCENT E

MARBURY, LORIN J

MITCHELL, SAMANTHA

MOLOI, MOEKETSI N

MORENO, JEANETTE

NELSON, TAJAYUNAE

OLIVAS, PAUL R

ORTIZ, LETI

PARKER, KEVIN C

PAYNE, DANZEL L

PEREZ, GRISELDA

POLK, VICTORIA

ROSRIO, HUMBERTO

SANDERS, NICOLE

SANDERS, TANTENIA

SHAWVER, MICHAEL

SINCLAIR, BRENDA

SMITH, LOVELY

STOWELL, REGINA M

TATE, SHUNTA

TAYLOR, MARY L

THOMAS, GROVER

THORTON, JULIE

TYSON, MARY

ULRICH, EVALEE

VARGAS, GUILLERMO

VASQUEZ, KATRINA

WHITE, BOBBY

WHITEHURST, JASMINE

WHORTON, ANTEAUS

WILLIAMS, ROBERT

WYNN, GAIL

Target Street Cross Street Source

→ EDR Digital Archive

HEMLOCK AVE 2014

23050	DUNN EDWARDS CORP
	DUNN EDWARDS PAINTS
23125	
23135	
	GOODYEAR AUTO SERVICE CENTER
	GOODYEAR SERVICE
	GOODYEAR TIRE & SERVICE
	SCHER TIRE
23160	AMERICAS TIRE
23165	HENLEY PACIFIC LA LLC
	VALVOLINE INSTANT OIL CHANGE
23180	REAL LIVING PREMIER REALTY
23185	TW FASSION
	WESTERN DENTAL
23190	WESTERN STATES
23195	BELCHER, MARTHA
	BUCKLESS, DARRYL
	KIM, LIZA M
	NORIEGA, CRISTINA
	ROJAS, M
	SINGLETON, ANGEL
23227	DELRIO, SALVADOR
	SMITH, RYAN
	THOMPSON, A
	TOWNGATE RACQUET CLUB APT
	WATSON, DUKE A
23229	ABDULLAH, NAIMAH
	BEAL, ROMANATE
	BOVELL, TEDROY
	CARLISLE, ERNEST
	CHARLES, TYNESHIA
	FORD, TIOSHA
	GARCIA, JEFFREY A
	GOODE, SHANNON
	HARDING, LINDA J
	JONES, TALLIOFERRO
	SINCLAIR, S
	WHITE, VAIL
23240	BURNEY, STEPHAON
23270	FAMILY SERVICES ASSOCIATION
23273	BROWN, FRANKIE
	DORSEY, MICHELLE
	GIPSON, MICHAEL D
	JONES, KATRINA
	SHAKOOR, HANA
	SMITH, HAROLD J
	STINSON, CHANNA K
	VASQUEZ, JEREMI
	ZASQUEZ, JEREMI
23285	BROWN, KARA

Target Street Cross Street Source

→ EDR Digital Archive

HEMLOCK AVE 2014 (Cont'd)

23285 DADIA, RACANAE

GARCIA, JOHN M MOFFITT, ALEXIS

ODDIRI, CLARE D

PAYNE, SHUNTEKA R

23299 EDWARDS, MICHELLE

GOODINE, KAHLELAH M

JONES, JAMESSIA N RANDOLPH, VANESSA N

VASQUEZ-LOPEZ, CLETA

23305 BOTILLER, SABRINA

GROMBACHER, JOSHUA M

6994778.5 Page: A11

Target Street Cro

Cross Street

<u>Source</u> EDR Digital Archive

GRAHAM ST 2010

11784	NEGRETE, NAPOLEON C
11792	ANDERSON, GLADIS P
11800	
11808	•
	•
11816	MITCHELL, WILLIAM C BENNETT, CASE E
11824	
11832	LEYVA, MARIA G
11840	MAGALLAN, HERIBERTO
11841	HAWKSLEY, JOHN S
11848	•
11849	•
11854	ROBISON, LIBBY
11855	GOMEZ, JAMIE V
11860	YBARRA, EDWARD D
11861	LOZANO, MARIBEL
11867	GUERRERO, LEONARDO Z
11874	JIMENEZ, EDGAR
11875	MAHARAJ, ROBERT
11885	SIFUENTES, DIMAS
11886	<i>,</i>
11897	•
11898	•
11905	CRISP, LORENZO D
11906	GONZALEZ, SIMON M
11913	BROWN, TAAJ
11914	STRAFFIN, GREG
11922	·
11929	•
11930	•
11939	OCCUPANT UNKNOWN,
11945	CLARK, M
11946	GREEN, JOAN B
11954	HERNANDEZ, HECTOR
11970	FINCH, RUSSELL C
11978	LANG, TAMARA A
11986	NYANTEKYI, PHILIP K
11994	MORAN, KERI L
12030	MIRRICHO, G
12050	LEON, NIDIA
12060	/
12074	,
12088	HOMMEL, JIMMY L
12100	RODRIGUEZ, JUAN
12105	QUIROZ, HERIBERTO E
12110	HENDRIX, ALONDA M
12134	SAMS, SUZANNE M
12142	FROST, THOMAS K
12152	GIL, ALFONSO M
12172	MINASYAN, HASMIK
12102	ANDEDCON CHEDDY I

12182 ANDERSON, SHERRY L

<u>Target Street</u> <u>Cross Street</u> <u>Source</u>

✓ - EDR Digital Archive

GRAHAM ST 2010 (Cont'd)

12198 SWEGLES, CHARLES L

12215 ALVAREZ, ANGEL R

BOBO, CRYSTAL I

BROWN, KHADIJA M

BUSTOS, MICHELE

CARSON, MICHAEL

CORNELIOUS, MICHELLE D

FRAZIER, SHERRON

FULLER, RUTHIE

GONZALEZ, CHRISTINA

GREEN, REGINA

HOLLAND, K

JOHNSON, KATHERINE P

KESSLER, S

LANCASTER, DOLORES

MILLER, KEITH

MOORE, STACY

MORALES, DINA

MOSQUEDA, MONICA

NAVARRO, STEVEN

PERKINS, SHANTA

ROYAL, ROBERT

SMITH, NATHANIEL

SUMLIN, EARLINE

TATE, RHONDA

12218 NUENKAW, HARRIS

12226 OCCUPANT UNKNOWN,

12230 ARAMBURO, CARLOS C

12315 ANDERSON, CHARLES

BROWN, TAMARA

CANFIELD, ROBERT S

CHANNELL, CYNTHIA

CHEATHAM, MONIQUE

CLOSURE, LAURA T

DAVIS, DAVID

DODSON, JONI

DOMINGUEZ, JESUS

EALY, REKITA

ELISEO, VINCENCO

FIGUEROA, MARIA

FIGUEROA, ROCIO

FOLSOM, MITCHELLE

GONZELES, CANDICE

GRIGGS, CLARISTA

HAMILTON, DEAN

HENRY, NATASHA

HOWLETT, FELICIA M

JOHNSON, TELISHA D

JUDGE, PAMELA M

KEASLING, KATHIE J

<u>Target Street</u> <u>Cross Street</u> <u>Source</u>

✓ - EDR Digital Archive

GRAHAM ST 2010 (Cont'd)

12315 KEEBLE, DAWN

KETCHUM, DONALD

LAKEY, DENISE

LOVELACE, RENEE

MADDOX, BRENT

MALPASS, GEORGE E

MANALAKOS, BONITA

MCWILLIAMS, SHARON

MEYERS, RICHARD A

MIDDLEBY, CARLENE

MILLER, DENEL

MONARREZ, NATHALIE

MONTGOMERY, CHRISTINA

MORRIS, DARCELL

NEAL, LATONYA

OLIVAS, VICKIE

PECK, MAKIA S

PENTON, MARIO

PEREZ, YUKI

PERRY, ROBERT

RAMEY, JUANITA

ROOKS, JESSE

SIMPSON, STEVE

SISSON, EVALEE

SOTELO, GUSTAVO

STOWELL, REGINA M

SWEATT, L

TAVIS, VANESSA

VASQUEZ, KATRINA

VILLALOBOS, JEN

VINSON, OMAR

WALLACE, C

WEATHERMAN, ERICK

WILLS, CHARLES A

12318 ANDERLIE, SHERRY

12325 ASHWOOD APARTMENT HOMES

Target Street Cross Street Source

- EDR Digital Archive

HEMLOCK AVE 2010

230)50	BANNER MATTRESS
		BURGER KING
231	135	B SCHER CERTIFIED AUTO CTR
231	145	AMPM
231	159	DURLEY, KIMBERLY P
		AMERICAS TIRE CO
		E Z LUBE
231	185	BEAUCHAMP
		LUNG BUSTERS SWIM & SPORT
		SHAO HEALTH THERAPY
		WESTERN DENTAL CTR
231	190	
231	195	
		SMITH, L
		STILLWELL, JANETTE
232	227	ARINWINE, VIDA M
		DELRIO, SALVADOR
		MCCLAIN, TINA L
		MCGOWAN, SHEILA M
		RODRIGUEZ, V
		SAUNDERS, MILAN
		SEXTON, CHRISTI
		TEPPER, JANA
		TOWNGATE RACQUET CLUB APT
232	229	ABDULLAH, NAIMAH
		BOVELL, TEDROY
		DEWEY, KORSUM
		FORD, TIOSHA
		GOODLIN, CAROL J
		KERCE, DEVON
		MCCOY, LAKESHA
		SINCLAIR, S
		SINGLETON, QUINCY
		TATUM, NICHOLE R
232	270	FAMILY SERVICES ASSN
232	273	BLOW, JAMES
		GIPSON, MICHAEL D
		HATZIDAKIS, NANCY G
		JHONSON, C
		JOHNSON, CRYSTAL
		JONES, KATRINA
		OLWER, ELIZABETH M
		ROSENAU, RAYDRIAN
		SINGLETON, GENA
		SMITH, HAROLD A
232	285	CAPPS, MARC D
		COUTEE, TYRHONDA
		FLETCHER, DWAYNE
		HATTEN, BERNADETTE S
		HENDERSON, LISHA T

Target Street Cross Street Source EDR Digital Archive

HEMLOCK AVE 2010 (Cont'd)

23285 HUDDLESTON, DAMON V

RANKINS, MARCUS

23299 DICKERSON, MORRIS

GUERECA, BERNARDO

LINCH, MAURICE

RANDOLPH, VANESSA N RODRIGUEZ, REYNA SEARS, EBONI J

WOODS, V

23304 MINOR, DEBORAH 23305

DUNHAM, KELLY B

MARTINEZ, B

Target Street Cross Street Source

→ EDR Digital Archive

	OKAHAM OT	2003	
11784	GONZALES, MARTIN		
11792	ANDERSON, GLADIS P		
11800	FREEMAN FAMILY CHILD CARE		
	FREEMAN, LARRY		
11808	TINAJERO, ABELARDO		
11816	MITCHELL, WILLIAM C		
11824	BENNETT, CASE E		
11832	PROTHO, SEAN C		
11840	MAGALLAN, HERIBERTO		
11841	HAWKSLEY, JOHN S		
	J H ELECTRICAL		
	JH ELECTRICAL		
11848	RUSSELL, JOAQUIN		
11849	OCCUPANT UNKNOWN,		
11854	TORO, ROSA E		
11855	CHAU, MINH		
11860	OCCUPANT UNKNOWN,		
11861	LOZANO, MARIBEL		
11867	GUERRERO, LEONARDO G		
11875	MAHARAJ, ROBERT A		
11886	BOYER, PAMELA L		
11897	LUU, MICHAEL		
11898	BASTA, ABEL		
11906	GONZALEZ, SIMON		
11913	CARDENAS, JOSE		
11914	OROZCO, SILVANO		
11921	VILLALTA, CESAR		
11922	STANISLAUS, CLARISSA		
11930 11939	HUNT, JOHN W OCCUPANT UNKNOWN,		
11939	MALDONADO, TAMARA		
11943	RAMIREZ, YSABEL J		
11962	OCCUPANT UNKNOWN,		
11970	FINCH, RUSSELL C		
11978	OCCUPANT UNKNOWN,		
11986	NYANTEKYI, PHILIP K		
11994	PEREZ, MARGARITA		
12050	OCCUPANT UNKNOWN,		
12060	OGLE, CHRISTINE L		
12088	HOMMEL, JIMMY L		
12100	RODRIGUEZ, JUAN		
12105	VALENCIA, RITA		
12142	FROST, THOMAS K		
12152	GIL, ALFONSO M		
12182	ANDERSON, SHERRY L		
12198	OCCUPANT UNKNOWN,		
12215	BEAVEN, LAURA		
-	BERNARD, BRANDON		
	BOYCE, ALANA		
	BROWN, RAHIM		

<u>Target Street</u> <u>Cross Street</u> <u>Source</u>

✓ - EDR Digital Archive

GRAHAM ST 2005 (Cont'd)

12215 CALHOUN, LENORA M

CANO, JANDE A

CARSON, MICHAEL

CONNERS, SHEILA N

COX, TENISHA Y

CROOK, ANTHONY J

DOSS, JOELEAN

EDWARDS, ANETTE

GOMEZ, VANESSA

HARRIS, CHITRAA

HIGGS, KEENAN

HOLLAND, K

HOLLINS, JOSEPH

KING, LYMAN

LOCKETT, SHARAIL

LORENZ, TRISTAN M

MCCONICO, RODERICK

MILLER, KEITH

MIRANDA, DOMINGO

MITCHELL, T

RITCHIE, CHRISTOPHER

ROBINSON, CHRIS S

SEGERS, UNDINA M

SUMLIN, EARLINE

TURNER, THELL O

TYLER, YATASHA

12218 NUENKAW-HARRIS, CHITRAA

12226 OCCUPANT UNKNOWN,

12315 BADILLO, ALMA

BELTRAN, H

BENSON, D

BLACK, VICKIE

BURRELL, DAJIA

CARTER, CORNELL

ESQUIVEL, AARON

FIERRO, TAMMY L FIGUEROA, MARIA

GIBBS, BILLY J

HADDAD, TONYA T

HARDY, ANTHONY

HARRIS, SONYA G

HAYES, GLORIA J

HENDERSON, FRAN A

HICKMAN, JOHNNY

HILL, TANJALEKA

HOUSTON, MICHELLE A

HUGHES, ARMITA

IBARRA, EDDIE

LANCASTER, CLARENCE

LIDDELL, JAMES B

<u>Target Street</u> <u>Cross Street</u> <u>Source</u>

✓ - EDR Digital Archive

GRAHAM ST 2005 (Cont'd)

12315 LOERA, MAYRA M

LOPEZ JANITORIAL

LOVE, VINCENT

MALPASS, GEORGE E

MARTINEZ, RICKY

MASON, PHYLLIS

MCCOULLUM, ALICE

MCQUEEN, NIKKI

MERGET, LUCY A

MEYER, FRANCINE

MEYERS, FRANCINE

MILLER, CHRISTOPHERT

MORFIN, FRANCISCO I

NEELY, PAMELA

NELOMWIP, IRENE

OLIVAS, VICKIE

ORTIZ, BARBARA

PEREZ, JAMES J

PREDIUM, I

PRILL, SARA L

QUINN, MICHAEL O

STUART, MICHAEL R

THOMAS, K

WALKER, SHELLY

WHITAKER, MICHAEL E

WILLS, CHARLES

WITHERSPOON, FRANK

ZIA, AHMAD R

12318 ANDERLIE, SHERRY

12325 ASHWOOD APTS

Target Street Cross Street Source

→ EDR Digital Archive

HEMLOCK AVE 2005

_		
	23050	
	23135	
	23159	· ·
2	23165	AMERICAS TIRE CO GREASE MONKEY
2	2125	BEAUCHAMP, ORTHODONTICS
	-0100	MCDONALD, R
2	23190	
	23195	
		BROWN, L
		CIAU, MANUEL
		DONALDSON, MACEO
		FUENTES, SANDRA T
		JOHNSON, KATHERINE
		MCCOY, DAMON
		REYES, CARLOS I
		SMITH, QUENICKIA
		SOUTHALL, CHALAYWA
,	2227	WARD, JOANN
2	23227	ARCHULETA, MICHELLE COLLINS, VIRGINIA
		MCCLAIN, TINA
		SAMANO, JENA C
		TOWNGATE RACQUET CLUB APT
		WALLS, J
2	23229	BELLINO, NICHOLA
		BRYANT, PAULA
		GRICE, CANDICE
		HANLEY, RASCHELL
		HODSON, DONALD D
		LEON, DAVID C
		MARIACHI RIO VERDE
		MCALLISTER, JEFFERY PHILLIPS, TANYA
		ROSAS, JUAN M
		RUIZ, VANESSA
		SINCLAIR, S
		TATUM, NICHOLE
		WATSON, REGINA H
2	23255	FOMAN, L
2	23270	FAMILY SERVICE ASSOCIATION
2	23273	AHMAD, IKHLAQ
		BLOW, MARTINE
		GRADY, M
		HEIDLER, JULIE
		HICKS, PATRICE R
		JOHNSON, RUDOLPH M
		LAROSE, OPHELIA A
		MITCHELL, WILLIE C OLIVER, ELIZABETH
		OLIVER, ELIZADETTI

Target Street Cross Street Source

- EDR Digital Archive

HEMLOCK AVE 2005 (Cont'd)

23273 PEREZ, ERNIE

POWERS, SHERLY R

RANGEL, J ROSENAU, R TRULL, ERIC

23285 FORREST, WILLIE M

HARRISON, RAYNESHA
HARTWELL, JOSHUA
HATTEN, BERNADETTE
HENDERSON, LISHA
HUDDLESTON, BRIDGET
MCMILLAN, ANNIE J
RANKINS, MARCUS
RUELAS, MONIQUE
TYLER, JOHCEMEN

23299 ALEXANDER, JAMAL

NIXON, SYLVESTER RANDOLPH, VANESSA N

SEARS, EBONI J

23305 DUNHAM, KELLY B

GROMBACHER, JOSHUA

JACKSON, S MINOR, DEBORAH

SERRANO, M

Target Street Cross Street Source

→ EDR Digital Archive

11784	OCCUPANT UNKNOWN,
11808	OCCUPANT UNKNOWN,
11816	SIPERA, DENNIS A
11824	OCCUPANT UNKNOWN,
11832	OCCUPANT UNKNOWN,
11840	OCCUPANT UNKNOWN,
11841	CABIGTING, LISA
11848	OCCUPANT UNKNOWN,
11849	OCCUPANT UNKNOWN,
11854	OCCUPANT UNKNOWN,
11855	OCCUPANT UNKNOWN,
11860	YBARRA, J M
11861	LOZANO, MARIBEL
11867	CRUZ, MARIA E
11875	MAHARAJ, RAM A
11885	VALIULIS, JOAN
11886	BOYER, PAMELA L
11897	OCCUPANT UNKNOWN,
11898	OCCUPANT UNKNOWN,
11905	OCCUPANT UNKNOWN,
11906	ANDERSON, J M
11986	NYANTEKYI, PHILIP
11994	OCCUPANT UNKNOWN,
12001	OCCUPANT UNKNOWN,
12030	OCCUPANT UNKNOWN,
12042	SCRUGGS, WILBERT L HACKER, ANDY G
12050	MCKIBBEN, C L
12060	STEWART, DENNIS
12074 12088	HOMMEL, JIMMY
12100	TOGISALA, DONALD
12100	BUNTING, WILLIAM R
12103	CHOATE, CRYSTAL R
12142	GIL, ALFONSO
12172	PUGA, SOCORRO
12172	ANDERSON, DELLA M
12198	BERRY, E
12130	BERNARD, BRANDON
12210	BOERNSEN, DIANE K
	CUTSINGER, ROY A
	FRENCH, GREGORY B
	HOLLINS, JOSEPH
	HOLLOWAY, DAVID A
	MCCULLEY, ELLEN
	MCGEE, M A
	MITCHELL, ARMANDA
	RHONE, TYRONE
	SALAS, LIDIA L
	SULTAN, SUSAN E
12218	OCCUPANT UNKNOWN,

<u>Target Street</u> <u>Cross Street</u> <u>Source</u>

✓ - EDR Digital Archive

GRAHAM ST 2000 (Cont'd)

12226 OCCUPANT UNKNOWN,

12230 PROUTY, RODNEY

12305 TINSLEY, DONNELL

12315 ANDERSON, BRYAN

ANTHONIA, T

BALLARD, TANISHA

CONEY, SHARMIN

CORDERO, FRANK

EDWARDS, HERMAN

FACEN, MT

GIBSON, CRYSTAL

HALL, SHANDA

JIMENEZ, JOY

JOHNSON, LAMAR

LAWTY, GREGORY

LETT, CHRIS

LUMI, JEMMY C

LUND, DERICK A

MALPASS, GEORGE

MEYER, F

NEAL, YOLANDA

OLIPHANT, MABLE

OLIVER, JOHN

ORTIZ, BARBARA

PINIOL, MARK

PITOY, DANNY

RICHARDS, LINDA

RODGERS, AMY

ROUSE, S

SUMMERS, ROSE M

SUN, DAVID

TAYLOR, ELLA

THOMPSON, STACEY L

12325 ASHWOOD APARTMENT HOMES

Target Street Cross Street Source

→ EDR Digital Archive

HEMLOCK AVE 2000

23185	BEAUCHAMP DR WESTERN DENTAL CENTERS WESTERN DENTAL CENTERS
23195	ENGLE, JOSEPH
20190	FUHRIMAN, KEVIN R
	HOLDEN, PATRICE L
	KNIGHT, EDWARD J
	MCDANIELS, GOLDIE
23227	BRENISER, MYONG S
	MENDOZA, MARTIN G
	NUNEZ, K
	VERGARA, SERGIO
23229	ALVAREZ, TONY J
	BLACKMAN, KEVIN
	GALLAGHER, C
	MOONEYHAM, MARK A
23270	LAPETITE ACADEMY
23273	,
	BUTLER, LEEVALE
	GILES, J M
	GRADY, TREVOR J
	MITCHELL, WILLIE
00005	RODRIGUEZ, E M
23285	DELEON, F
23293	HUDDLESTON, BRIDGET OCCUPANT UNKNOWN,
23293	HALL, M
23299	MUHAMMAD, ALIM
	WELCH, LATARA
23305	HERNDON, SHANESE R
20000	PARKER, FRANK
	· · · · · · · · · · · · · · · · · · ·

Target Street Cross Street Source

→ EDR Digital Archive

11784	JONES, DANIEL	
11800	FREEMAN, CINDY	
11808	PATTERSON, BOB C	
11816	SIPERA, DENNIS A	
11824	RUTT, JEFFERY G	
11840	BOUJI, MARK	
11845	FOSTER, PEGGY	
11848	ARHIN, R A	
11849	LOZANO, RICHARD O	
11854	HATHAWAY, GARY M	
11855	OCCUPANT UNKNOWNN	
11861	AGUAYO, RAFAEL	
11867	HENDERSON, K O	
11875	MAHARAJ, RAM A	
11885	VALIULIS, JOAN	
11886	BOYER, PAMELA L	
11897	JACOBO, JOSE C	
11898	OCCUPANT UNKNOWNN	
11906	ANDERSON, J M	
11913	ARTMAN, GREGORY S	
11914	OCCUPANT UNKNOWNN	
11921	FRANKLIN, LAMAR	
11922	HENRY, DIXIE R	
11930	OCCUPANT UNKNOWNN	
11938	ALFIER, LOUIS A	
11945	VILLALOBOS, JORGE A	
11970	FINCH, RUSSELL C	
11978	LANG, DOUGLAS	
11986	NYANTEKYI, PHILIP	
11994	LOMMEL, JAIME	
12030	OCCUPANT UNKNOWNN	
12042	LAURENT, YVONNE	
12050	HACKER, ANDY G	
12060	MCKIBBEN, KENNETH	
12074	OCCUPANT UNKNOWNN	
12088	HOMMEL, JIMMY	
12100	STROUD, RUFUS	
12105	ADAMS, DAVID G	
12198	BERRY, E	
12215	BRYANT, DAWN	
	BURNS, A	
	FRYE, WILLIAM	
	HAWKINSON, KIM	
	LYNCH, C O	
	MANLEY, JAMES	
	PEDROSO, ANDREA	
	QUARTON, PAUL	
	SOLORZANO, CYNDEE	
	SVETTE, SYDNEY	
	VINCENT, JOHN	

<u>Target Street</u> <u>Cross Street</u> <u>Source</u>

✓ - EDR Digital Archive

GRAHAM ST 1995 (Cont'd)

12226 OCCUPANT UNKNOWNN

12230 PROUTY, RODNEY

12315 ACFALLE, M

BAXTER, Y

BOYER, KELAN

BROWN, TITA

CALLAHAN, P

CLOONEY, WILLIAM B

CORONEL, MANUEL

COVARRUBIAS, CINDY

DUSABLON, JULIE

ESPINOZA, GINA

GABA, MICHAEL

GODDARD, JOHN

HALEY, ANGELA G

HENDERSON, DENISE

HOLLBROOK, HOLLY

JANECHEK, ALAN

JANKORD, DEBBIE

LINDSAY, JULIE

NELSON, LISA

ODRA, KEN

PARKER, NANCY

PARKS, LORETTA

PEEPLES, CONRAD

QUINN, SHANNON

ROOKER, JEN

ROSE, M

SERVICK, MARVIN

SPEED, MYRTLE

STINSON, SHAWNTA

SVETTE, SYDNEY

SZOT, ROBERT

THOMAS, AUDREY

WICKMAN, JOSEPH

12325 JONES, BARBARA

Target Street Cross Street Source

- EDR Digital Archive

HEMLOCK AVE 1995

23180	FARMERS INSURANCE GROUP
	GARY VIAN
23194	PARKER, DEAN
23195	ALEXANDER, ALTON
	GEORGE, DEREK
	MCDANIELS, GOLDIE
	OVERTON, ANTHONY
	TARVER, O
23227	JACOBS, MICHELE
	MCDANIEL, BENNIE
	MORALES, MARIA E
	RUBALCAVA, ANA
	SINGH, JIT
	SUTTER, MARK
23229	FREEMAN, A
23270	LA PETITE ACADEMY
23273	ARIZAGA, ISMILE
	HAMILTON, JOHN
	LARDNER, BRAIN
	ROSERO, MARIA
	VALLEY TENNIS CLUB APARTMENTS
	VAZQUEZ, JOSUE
	WYLIE, R P
23285	JONES, J
	REEVESJONES, MELODY
23299	ALLEN, STANLEY
	BROWNING, KEN
	CALDERON, Y
23305	BUSTILLOS, JESUS M
	CASTANEDA, FIL
	JARAMILLO, GREGORY

Target Street Cross Street Source

→ EDR Digital Archive

GRAHAM ST 1992

11832	LAJOM, DERRICK
11861	BUDGET BROKER RLTY
11875	•
11906	= = / =
	NORZAGARAY, C
11962	SOLANO, BLANCA
11986	NYANTEKYI, PHILIP
12042	•
12050	,
12100	•
12105	•
12172	BROADWAY, BRUCE
12198	BERRY, E
12215	'
	DAVIS, CRYSTAL
	HALL, D
	HAMILTON, MARCUS
	LYNCH, C O
	RICE, DANNY
	RUSGAITIS, GLORIA
	TATE, C
	VINCENT, JOHN
12315	BAXTER, Y
	BENJAMIN, GARY
	COVARRUBIAS, CINDY
	DUSABLON, JULIE
	ESPINOZA, GINA
	HOU, J
	NELSON, FRED
	ODRA, KEN
	RAMIREZ, V
	ROSE, CAROL
	SELF, FRED
	STRUVE, M
	SWEARGEN, V A
	THOMAS, AUDREY
	VITRANO, THOMAS
40005	WHITE, J
12325	ASHWOOD APT HOMES

<u>Target Street</u> <u>Cross Street</u> <u>Source</u>

✓ - EDR Digital Archive

HEMLOCK AVE 1992

23180 FARMERS INS CLAIMS **VIAN GARY** VIAN, GARY 23195 JAMERSON, T WEBSTER, JOHN JR 23227 BAUTISTA, DAVID DEGUZMAN, P MORGAN, LYNN E SINGH, JIT WILSON, HARRY 23229 FREEMAN, A 23270 LA PETITE ACADEMY 23273 VALLEY TENNIS APTS 23285 DEJARNETTE, YVONNE RABY, KENNY 23299 BROWNING, KEN PILACHAI, K RODRIGUEZ, RAMIRO 23305 CAMELLON, DANILO CASTANEDA, F JARAMILLO, GREGORY

Haines Criss-Cross Directory

14101	RENO VALLEY		
11784	SUGG Douglas	242-4102	6
11792	XXXX	00	
11800	XXXX	00	
11824	XXXX	00	
11832	XXXX	00	
11860	COE Felice	242-1101	
	COE Wm	242-1101	
11861	XXXX	00	
11867	XXXX	00	
11875	PARKER David	924-4481	5
11886	XXXX	00	
11897	XXXX	00	
11905	ETZOLD Larraine M	924-4164	9
11906	XXXX	00	
11913	TOMAR Rajpal S	247-6935 -	+0
11921		242-5724	6
11922	XXXX	00	
11929	XXXX	00	
11930	XXXX	00	
11938	XXXX	00	
11939	FLYNN Tom	924-5574	5
11945	XXXX	00	
11970	CARDINALE Michael	247-4019	9
11978	XXXX	00	
11988	HYANTEKYI PHILIP	242-1871	7
11994	XXXX	00	
12030	XXXX	00	
12050		242-7459	6

	GRAH 12060 12074 12088 12100 12105 12130 12140 12152	XXXX PEREZ Mario HOMMEL Jim HOMMEL Kathy	92387 CONT 00 242-8253 6 242-0921
	12060 12074 12088 12100 12105 12130 12140	XXXX PEREZ Mario HOMMEL Jim HOMMEL Kathy	00 242-8253 6 242-0921
	12074 12088 12100 12105 12130 12140	PEREZ Mario HOMMEL Jim HOMMEL Kathy	242-8253 6 242-0921
	12100 12105 12130 12140	HOMMEL Jim HOMMEL Kathy	242-0921
	12105 12130 12140		010 000
	12105 12130 12140	CTDOUB D. L.	242-0921
	12130 12140	STROUD Rulus	242-9648 6
	12140	BANTA Mitchel	242-2862 6
		*MORENO VLY PK ANNEX	924-2441 5
		MYERS Roy	242-4274 6
	12172	XXXX	00
1	12182	XXXX	00
	12198	BERRY Elizabeth	242-4215 6
	12215.	APARTMENTS BEST Margaret	924-7037 9
ı		BYRNE BILL	247-7718 +0
ı		BYRNE Tom	247-7718 +0
ı		CARROLL Thos	242-3837 9
		DACOSTA Andrew	242-0820 9
ı		DACOSTA Carolyn DAVIS Beverlee	242-0820 924-6961 + 0
1		DRUMMER Don	242-2542 +0
		ESCHRSEGA Ricardo	242-0966 +0
1		HADDAD Debbie	247-1774 9
۱		HAGEN Roger	924-5963 9
		IMHOFF T L	242-4315 9
۱		JIMENEZ Alfonso	242-1831 9
۱		LAMB Douglas MORRIN Kathleen M	924-3823 +0 242-1282 +0
ŀ		PEREZ Ricky	924-3728 +0
		ROMERO Orlando	924-5907 +0
١		STRAYHAND Martin	247-8738 +0
		VANCE Robt D	247-3098 9
ا	12215	XXXX	00
	12226	PACKER Terri	924-8932 7
	12230	SWEGLES John C	242-1444 6
	12315	APARTMENTS	
		BERKELEY Elaine	247-1068 9
		BERKELEY Steve	247-1068
		CARRERAS Kristen	924-3450 9
		CARRERAS Marlo CARTER Doris	924-3450 242-3847 +0
		CASTILLO Mark	247-1641 +0
		*ELSONGERBER F	242-5421+0
ı		FONOSCH Kevin L	247-5591 +0
ı		GALSTER Sheryll	247-7520 +0
ı		LEE D A	242-0345 9
ı		LINDEMUTH Henry A	242-0195 9 247-9231 +0
ı		MCGEE Stella MOORE Danl T	924-8535 +0
ı		MOORE Douglas	924-0842 +0
		MOORE Kim	924-8535 +0
		MOORE Linda	247-6819 +0
		NOBLE L	242-4970 +0
ı		OHAGAN Vernon	247-7200 9
		PIERSON Gwendolyn	924-9602 +0 242-7820 9
ı		POLAK Michael	247-5887 +0
		PUCKETT Stan	247-1494 9
		REINDERS Tony	247-5364 +0
		REYES Geo	242-1805 +0
۱		RITHMILLER Kevin	247-6056 +0
ا		ROTHENBERGER S	247-8560 +0
ا		ROUNTREE Wm SCOTT Albert E	247-6292 +0 242-5704 +0
		SHEPHERD Gary	247-8524 +0
		STATON Gary	924-5365 +0
		STREET Jos	924-8464 +0
		TAYLOR Mary	247-0180 9
	400.0	WINTERS Alphonse	247-0634 +0
	12315	+ASHWOOD ADT HOMES	247-1805 9
	12325	*ASHWOOD APT HOMES	247-1805 9
		ZIP CODE 923	388
		ZII CODE 320	
	12410	BAGLEY Edwin	242-0059 6
	12416		242-8101
	12410	WHITE Opal H	242-8101 6
۱	12424	TIPTON Elden L	00 8
۱	12426	XXXX	00
	12460		247-4564 9
١	14080	*FARMERS INS AGENT *PALM DAVID	653-0631+0 653-0631+0
ı	-	6 BUS 98 RES	36 NEW


Target Street

Cross Street

<u>Source</u>

Haines Criss-Cross Directory

HEMLOCK AVE 1990



Haines Criss-Cross Directory

HEMLOCK AVE 1990

	OCK AV XXXX CRAWFORD Gary	92388 CONT 00 247-0429 9
23194	XXXX	00
_		/4/-14/7 41
	LAILarry	247-1621 9
		242-6315 +0
		242-3322 +0
23227		924-6476 7
	•	924-8736 7
23229		247-1922 9
LOLLO		247-1316 9
		924-2232 +0
23270		924-8843 7
20210	The state of the s	242-7433 +0
		242-9004 +0
		924-5074 9
22205		
23205		247-7188 +0
		247-1816 7
		242-0958 +0
23299		924-0324 +0
		247-0059 +0
23305	*PAC PAINTING CO	924-8989+0
	23229 23270 23273 23285 23299	LAI Larry SPEARS S VIGORITO Frank 23227 EASTEP Jeffrey STOTZ Egon 23229 DIECKOW Craig METOYER Louis REYNOLDS Larry R 23270 *LA PETITE ACADEMY 23273 CORREA Angel GARRETT Jeffrey QUARTON Paul *VALLEY TENNIS APTS 23285 GARCIA Oscar MARTIN Michael SAWYER Anna

3 5 5		HAM 92388 NYMEAD		1 1 1
5 5 4 5 4 2 5 5 5 5 2	11875 11897 11905 11913 11921 11929 11939 11978 11986 12030	JOHNSTON RICHARD KEARNEY LARRAINE M HOTMAR JEFF KNOEPFEL LARRY KURYLOWICZ PETE JR FLYNN TOM HOLZBAUGH ALLEN NYANTEKYI PHILIP HALBROOK LAWRENCE	656-2554 +5 656-5724 +5 924-4985 +5 924-5574 +5 924-2992 +5 656-1871 +5 924-4510 +5	1
5	12050 12060	HACKER ANDY G	653-7459	G
2 3	12074 12088 12100 12105 12130 12142 12152 12172 12182 12198	PEREZ MARIO HOMMEL JIM STROUD RUFUS BANTA MITCHEL MORENC VLY PRKSAREC XXXX MYERS ROY XXXX TETERS FRED	653-8253 4 653-0921 1 653-9648 0 653-2862 2	R 2 2 2 2 2 2 2 2 2 2 2 2 2 2 2 2 2 2 2
	12226 12230 12400 12410 12416 12424 12426	SWEGLES JOHN C	00 653-1443 00 653-0059 053-8101 00 00	2 2 2 2 2 2 2 2

Target Street

Cross Street

<u>Source</u>

Haines Criss-Cross Directory

GRAHAM ST 1980

	HAM 92388 NYMEAD		
12030	EACHES MICHAEL	653-5433	
12042		653-1581	
12050		653-7459	
12074		653-5262	4
12088	THE RELEASE PROPERTY.	653-5410	
12100	STROUD RUFUS	653-9648	4
12130#	SUNNYMD WOMANS CLU	653-9854	
12142	HAMILTON EUGENE D	653-5272	
12152	MYERS ROY	653-4247	
12172 *	JONES FENCE	653-4857	+
	JONES JOHN W 3D	653-4857	
12182	RUDIN JOHN	653-2217	+
12198	BERRY ELIZABETH	653-4215	
12218	VANDENEYKEL JAS	653-7325	

Haines Criss-Cross Directory

	GRAHA	M	92388 CONT
	12226	XXXX	00
)	12230	SWEGLES JOHN C	653-1443
	12400	DALE WILLIAM R	653-5911 9
3	12410	BAGLEY GEO	653-0059+0
)	12416	WHITE BURL E	653-8101 6
	12424	TIPTON E L	653-1536 9
	12426	XXXX	00
3	14080*	ALBA PAUL P INS	653-4448 7
3	*	ALESSANDRO REALTY	653-3141 5
	26936	XXXX	00
	26937	WOLF HARRY	658-4541
	*	4 BUS 21 RES	5 NEW

<u>Target Street</u> <u>Cross Street</u> <u>Source</u>

✓ - Haines Criss-Cross Directory

5	THE STREET STREET, STREET, ST.	VIQUELL BIRDS
3	GRAHAM 92388 SUNNYME	AD
}	12030 HALLANAN MICHAEL I 12042 FLATEN RICHARD E 12050 HACKER ANDY G 12074 PEREZ MARIO MAJ 12088 WINTERS VIRGIL P 12100 FITHIAN STEVE 12152 MYERS ROY 12172 JONES JOHN W 3D 12182 BRIDWELL FERRELL 12198 XXXX 12218 VANDENEYKEL JAS 12226 XXXX 12230 SWEGLES JOHN C 12400 RALPHS RICHARD R 12410 BAGLEY EDWIN 12416 WHITE BURL E	LT653-4919+6
	12424 WARD ROBT 12426 GOLDMAN SUE C	653-4333+6 653-6590
	14080*ALESSANDRO REALTY 26936 XXXX 26937 WOLF HARRY	
	* 1 BUS 20 RES	5 NEW

Sunnymead

Graham/Hemlock Moreno Valley, CA 92557

Inquiry Number: 6994778.2s

May 25, 2022

The EDR Radius Map™ Report with GeoCheck®



6 Armstrong Road, 4th floor Shelton, CT 06484 Toll Free: 800.352.0050 www.edrnet.com

TABLE OF CONTENTS

SECTION	PAGE
Executive Summary.	ES1
Overview Map.	2
Detail Map.	3
Map Findings Summary	4
Map Findings.	 9
Orphan Summary.	619
Government Records Searched/Data Currency Tracking	GR-1
GEOCHECK ADDENDUM	
Physical Setting Source Addendum	A-1
Physical Setting Source Summary	A-2
Physical Setting SSURGO Soil Map.	A-6
Physical Setting Source Map.	A-18
Physical Setting Source Map Findings.	A-20
Physical Setting Source Records Searched	PSGR-1

Thank you for your business.Please contact EDR at 1-800-352-0050 with any questions or comments.

Disclaimer - Copyright and Trademark Notice

This Report contains certain information obtained from a variety of public and other sources reasonably available to Environmental Data Resources, Inc. It cannot be concluded from this Report that coverage information for the target and surrounding properties does not exist from other sources. NO WARRANTY EXPRESSED OR IMPLIED, IS MADE WHATSOEVER IN CONNECTION WITH THIS REPORT. ENVIRONMENTAL DATA RESOURCES, INC. SPECIFICALLY DISCLAIMS THE MAKING OF ANY SUCH WARRANTIES, INCLUDING WITHOUT LIMITATION, MERCHANTABILITY OR FITNESS FOR A PARTICULAR USE OR PURPOSE. ALL RISK IS ASSUMED BY THE USER. IN NO EVENT SHALL ENVIRONMENTAL DATA RESOURCES, INC. BE LIABLE TO ANYONE, WHETHER ARISING OUT OF ERRORS OR OMISSIONS, NEGLIGENCE, ACCIDENT OR ANY OTHER CAUSE, FOR ANY LOSS OF DAMAGE, INCLUDING, WITHOUT LIMITATION, SPECIAL, INCIDENTAL, CONSEQUENTIAL, OR EXEMPLARY DAMAGES. ANY LIABILITY ON THE PART OF ENVIRONMENTAL DATA RESOURCES, INC. IS STRICTLY LIMITED TO A REFUND OF THE AMOUNT PAID FOR THIS REPORT. Purchaser accepts this Report "AS IS". Any analyses, estimates, ratings, environmental risk levels or risk codes provided in this Report are provided for illustrative purposes only, and are not intended to provide, nor should they be interpreted as providing any facts regarding, or prediction or forecast of, any environmental risk for any property. Only a Phase I Environmental Site Assessment performed by an environmental professional can provide information regarding the environmental risk for any property. Additionally, the information provided in this Report is not to be construed as legal advice.

Copyright 2020 by Environmental Data Resources, Inc. All rights reserved. Reproduction in any media or format, in whole or in part, of any report or map of Environmental Data Resources, Inc., or its affiliates, is prohibited without prior written permission.

EDR and its logos (including Sanborn and Sanborn Map) are trademarks of Environmental Data Resources, Inc. or its affiliates. All other trademarks used herein are the property of their respective owners.

A search of available environmental records was conducted by Environmental Data Resources, Inc (EDR). The report was designed to assist parties seeking to meet the search requirements of EPA's Standards and Practices for All Appropriate Inquiries (40 CFR Part 312), the ASTM Standard Practice for Environmental Site Assessments (E1527-21), the ASTM Standard Practice for Environmental Site Assessments for Forestland or Rural Property (E 2247-16), the ASTM Standard Practice for Limited Environmental Due Diligence: Transaction Screen Process (E 1528-14) or custom requirements developed for the evaluation of environmental risk associated with a parcel of real estate.

TARGET PROPERTY INFORMATION

ADDRESS

GRAHAM/HEMLOCK MORENO VALLEY, CA 92557

COORDINATES

Latitude (North): 33.9425000 - 33⁵⁶ 33.00" Longitude (West): 117.2582170 - 117¹⁵ 15' 29.58"

Universal Tranverse Mercator: Zone 11 UTM X (Meters): 476137.6 UTM Y (Meters): 3755616.2

Elevation: 1663 ft. above sea level

USGS TOPOGRAPHIC MAP ASSOCIATED WITH TARGET PROPERTY

Target Property Map: 12014858 RIVERSIDE EAST, CA

Version Date: 2018

East Map: 12015927 SUNNYMEAD, CA

Version Date: 2018

AERIAL PHOTOGRAPHY IN THIS REPORT

Portions of Photo from: 20140603, 20140527

Source: USDA

MAPPED SITES SUMMARY

Target Property Address: GRAHAM/HEMLOCK MORENO VALLEY, CA 92557

Click on Map ID to see full detail.

MAP ID	SITE NAME	ADDRESS		RELATIVE ELEVATION	DIST (ft. & mi.) DIRECTION
A1	GREASE MONKEY	23165 HEMLOCK AVE	UST	Lower	46, 0.009, SSW
A2	VALVOLINE INSTANT OI	23165 HEMLOCK AVE	AST	Lower	46, 0.009, SSW
A3	VALVOLINE INSTANT OI	23165 HEMLOCK AVE	CERS HAZ WASTE, CERS TANKS, CERS	Lower	46, 0.009, SSW
A4	VALVOLINE INSTANT OI	23165 HEMLOCK AVE	RCRA NonGen / NLR	Lower	46, 0.009, SSW
A5	WESTERN DENTAL SERVI	23185 HEMLOCK AVE	RCRA NonGen / NLR	Lower	69, 0.013, South
6	FAST SIGNS OF MORENO	23209 SUNNYMEAD BLVD	RCRA NonGen / NLR	Lower	137, 0.026, SSE
A7	MORENO VALLEY COMMUN	23180 HEMLOCK AVE ST	RCRA NonGen / NLR	Higher	159, 0.030, NW
A8	ARCO AM/PM (PIGEON P	23145 HEMLOCK AVE	UST	Lower	190, 0.036, SW
A9	SAHAARA OIL INC.	23145 HEMLOCK AVE	UST	Lower	190, 0.036, SW
A10	ARCO	23145 HEMLOCK AVENUE	LUST	Lower	190, 0.036, SW
A11	ARCO STORE 81684	23145 HEMLOCK AVE	EDR Hist Auto	Lower	190, 0.036, SW
A12	SAHAARA OIL INC	23145 HEMLOCK AVE	RCRA NonGen / NLR	Lower	190, 0.036, SW
A13	SAHARA OIL INC	23145 HEMLOCK AVE.	RCRA NonGen / NLR	Lower	190, 0.036, SW
A14	ARCO FACILITY NO 655	23145 HEMLOCK	RCRA-SQG, LUST, CERS HAZ WASTE, CERS TANKS, FIN	IDS,Lower	190, 0.036, SW
B15	CERTIFIED TIRE-1648	23135 HEMLOCK AVE	RCRA NonGen / NLR	Lower	239, 0.045, SSW
B16	SCHER TIRE NO 14	23135 HEMLOCK ST	RCRA-SQG	Lower	239, 0.045, SSW
B17	TIRE CHOICE	23135 HEMLOCK AVE	CERS HAZ WASTE, HAZNET, CERS, HWTS	Lower	239, 0.045, SSW
B18	CERTIFIED TIRE & SER	23135 HEMLOCK AVE	RCRA NonGen / NLR	Lower	239, 0.045, SSW
C19	MORENO VALLEY ANIMAL	23051 SUNNYMEAD AVE	RCRA NonGen / NLR	Lower	555, 0.105, SSW
20	ANTONIO A TAN MD PRO	12980 FREDERICK ST S	RCRA NonGen / NLR	Lower	559, 0.106, South
21	SUNNYMEAD VILLAGE DE	12900 FREDERICK ST	RCRA NonGen / NLR	Lower	569, 0.108, SSW
C22	SHELL STATION & FOOD	23050 SUNNYMEAD BLVD	SWEEPS UST, CA FID UST, HIST CORTESE	Lower	609, 0.115, SSW
C23	BROTHERS GAS	23050 SUNNYMEAD BLVD	UST	Lower	609, 0.115, SSW
C24	SHELL SERVICE STATIO	23050 SUNNYMEAD / FR	LUST, CERS HAZ WASTE, CERS TANKS, RCRA NonGen	Lower	609, 0.115, SSW
C25	BROTHERS GAS	23050 SUNNYMEAD BLVD	RCRA NonGen / NLR	Lower	609, 0.115, SSW
C26	SHELL #23050	23050 SUNNYMEAD BLVD	LUST	Lower	609, 0.115, SSW
C27	TAKEDA ATSUKO	23050 SUNNYMEAD BLVD	EDR Hist Auto	Lower	609, 0.115, SSW
C28	MADALA INVESTMENTS L	23050 SUNNYMEAD BLVD	RCRA NonGen / NLR	Lower	609, 0.115, SSW
D29	DISCOUNT TIRE CENTER	23316 SUNNYMEAD BLVD	CERS HAZ WASTE, HAZNET, CERS, HWTS	Lower	647, 0.123, SE
D30	ANDONIAN ENTERPRISES	23316 SUNNYMEAD BLVD	RCRA NonGen / NLR	Lower	647, 0.123, SE
31	E-Z SERVE #0089	12400 PERRIS BLVD	LUST, SWEEPS UST, CA FID UST, HIST CORTESE	Lower	671, 0.127, ESE
C32	VISTA PAINT CORPORAT	23030 SUNNYMEAD BLVD	CERS HAZ WASTE, HAZNET, CERS, HWTS	Lower	699, 0.132, SW
C33	VISTA PAINT CORPORAT	23030 SUNNYMEAD BLVD	RCRA NonGen / NLR	Lower	699, 0.132, SW
E34	DUNN-EDWARDS PAINTS	23050 HEMLOCK AVE	RCRA NonGen / NLR	Higher	702, 0.133, West
E35	DUNN-EDWARDS PAINTS	23050 HEMLOCK AVE	CERS HAZ WASTE, HAZNET, CERS, HWTS	Higher	702, 0.133, West
C36	7-ELEVEN STORE 23520	23021 SUNNYMEAD	RCRA NonGen / NLR	Lower	798, 0.151, SW
C37	SOUTHLAND CORP. #235	23021 SUNNYMEAD BLVD	LUST	Lower	798, 0.151, SW
C38	7-ELEVEN INC #23520	23021 SUNNYMEAD BLVD	UST	Lower	798, 0.151, SW
C39	SOUTHLAND CORP. #235	23021 SUNNYMEAD BLVD	LUST, CERS HAZ WASTE, SWEEPS UST, CERS TANKS,	CALower	798, 0.151, SW

MAPPED SITES SUMMARY

Target Property Address: GRAHAM/HEMLOCK MORENO VALLEY, CA 92557

Click on Map ID to see full detail.

Click O	ir Map ID to see full detail.				
MAP ID	SITE NAME	ADDRESS	DATABASE ACRONYMS	RELATIVE ELEVATION	DIST (ft. & mi.) DIRECTION
C40	SEVEN ELEVEN #23520(23021 SUNNYMEAD BLVD	UST	Lower	798, 0.151, SW
D41	O'REILLY AUTO PARTS	23334 SUNNYMEAD BLVD	RCRA NonGen / NLR	Lower	905, 0.171, SE
D42	O'REILLY AUTO PARTS	23334 SUNNYMEAD BLVD	CERS HAZ WASTE, HAZNET, CERS, HWTS	Lower	905, 0.171, SE
E43	RAINFRESH CLEANERS	12220 PIGEON PASS RD	DRYCLEANERS	Higher	939, 0.178, WNW
E44	RAINBOW CLEANERS, ST	12220 PIGEON PASS RD	DRYCLEANERS	Higher	939, 0.178, WNW
E45	RAIN FRESH CLEANERS	12220 PIGEON PASS RD	CERS HAZ WASTE, DRYCLEANERS, CERS, HWTS	Higher	939, 0.178, WNW
E46	COREY K HOUMAND DDS	12220 PIGEON PASS RD	RCRA NonGen / NLR	Higher	939, 0.178, WNW
E47	RAIN FRESH CLEANERS	12220 PIGEON PASS RD	RCRA NonGen / NLR	Higher	939, 0.178, WNW
E48	RAINFRESH CLEANERS,	12220 PIGEON PASS RD	DRYCLEANERS	Higher	939, 0.178, WNW
F49	JAMES KENNETH	12134 ZINNIA STREET	RCRA NonGen / NLR	Higher	979, 0.185, ENE
G50	EUNICESA THOMAS	12581 SOFTWIND DR	RCRA NonGen / NLR	Lower	993, 0.188, SSE
G51	EUNICESA THOMAS	12581 SOFT WIND DRIV	RCRA NonGen / NLR	Lower	993, 0.188, SSE
H52	IEH AUTO PARTS, LLC	23470 SUNNY MEAD BLV	RCRA-SQG	Lower	1029, 0.195, SE
H53	PEP BOYS MANNY, MOE	23470 SUNNYMEAD BLVD	CERS HAZ WASTE, CERS	Lower	1029, 0.195, SE
H54	PEP BOYS #724	23470 SUNNY MEAD BLV	RCRA-LQG	Lower	1029, 0.195, SE
55	HOME DEPOT 0616	12255 PIGEON PASS RD	RCRA-SQG, CERS HAZ WASTE, HAZNET, CERS, HWT	S Higher	1067, 0.202, WNW
I 56	DIAZ'S AUTO MECHANIC	23550 SUNNYMEAD BLVD	RCRA NonGen / NLR	Lower	1099, 0.208, ESE
157	AUTOZONE 5565	23510 SUNNYMEAD BLVD	RCRA NonGen / NLR	Lower	1186, 0.225, SE
I58	AUTOZONE 5565	23510 SUNNYMEAD BLVD	CERS HAZ WASTE, HAZNET, CERS, HWTS	Lower	1186, 0.225, SE
F59	ARTURO MONTES	12093 BAYLESS ST	RCRA NonGen / NLR	Higher	1197, 0.227, ENE
F60	LARRY HOLMES	12110 BAYLESS	RCRA NonGen / NLR	Higher	1234, 0.234, ENE
J61	ROSS DRESS FOR LESS	12625 FREDERICK ST S	LUST, CPS-SLIC, CERS HAZ WASTE, CHMIRS, Notify 6	5, Lower	1245, 0.236, SW
J62	CIRCLE K STORES INC.	12625 FREDERICK ST S	CERS HAZ WASTE, CERS TANKS, CERS	Lower	1245, 0.236, SW
J63	TJ MAXX 1301	12625 FREDERICK ST	RCRA NonGen / NLR	Lower	1245, 0.236, SW
J64	DOLLAR TREE #04073	12625 FREDERICK ST S	RCRA NonGen / NLR	Lower	1245, 0.236, SW
J65	BURLINGTON STORE #7	12625 FREDERICK ST S	RCRA NonGen / NLR	Lower	1245, 0.236, SW
J66	MOBIL	12625 FREDERICK ST	SWEEPS UST, CA FID UST, EMI	Lower	1245, 0.236, SW
J67	CIRCLE K STORES INC.	12625 FREDERICK ST S	UST	Lower	1245, 0.236, SW
J68	TOWNGATE CLEANERS, Y	12625 FREDERICK ST #	DRYCLEANERS, EMI	Lower	1245, 0.236, SW
J69	CIRCLE K STORE #2709	12625 FREDERICK ST S	RCRA NonGen / NLR	Lower	1245, 0.236, SW
J70	DRY CLEAN U.S.A.	12625 FREDERICK ST #	DRYCLEANERS, EMI	Lower	1245, 0.236, SW
J71	SHERWIN-WILLIAMS #82	12625 FREDRICK ST ST	RCRA NonGen / NLR	Lower	1245, 0.236, SW
J72	CIRCLE K STORES, INC	12625 FREDERICK ST S	UST	Lower	1245, 0.236, SW
J73	DOLLAR TREE #04073	12625 FREDERICK ST S	CERS HAZ WASTE, HAZNET, CERS, HWTS	Lower	1245, 0.236, SW
J74	TOWNGATE CLEANERS, B	12625 FREDERICK ST #	DRYCLEANERS	Lower	1245, 0.236, SW
J75	ULTA BEAUTY 697	12625 FREDERICK ST	RCRA NonGen / NLR	Lower	1245, 0.236, SW
J76	TOWNGATE CLEANERS	12625 FREDERICK ST S	ENVIROSTOR, VCP, HAZNET, HWTS	Lower	1245, 0.236, SW
J77	EXXONMOBIL OIL CORP.	12625 FREDRICK STREE	RCRA-SQG	Lower	1245, 0.236, SW
J78	MOBIL SERVICE STATIO	12625 FREDERICK ST	UST	Lower	1245, 0.236, SW

MAPPED SITES SUMMARY

Target Property Address: GRAHAM/HEMLOCK MORENO VALLEY, CA 92557

Click on Map ID to see full detail.

MAP ID	SITE NAME	ADDRESS	DATABASE ACRONYMS	RELATIVE ELEVATION	DIST (ft. & mi.) DIRECTION
J79	TOWNGATE CLEANERS IN	12625 FREDERICK ST S	DRYCLEANERS	Lower	1245, 0.236, SW
J80	ROSS DRESS FOR LESS	12625 FREDERICK ST S	RCRA NonGen / NLR	Lower	1245, 0.236, SW
J81	MOBIL STATION 18-GOY	12625 FREDERICK ST	LUST, Cortese, CERS	Lower	1245, 0.236, SW
82	MORENO VALLEY CLEANE	23779 SUNNYMEAD BLVD	CPS-SLIC, CERS	Lower	1819, 0.345, ESE
83	BEST CLEANERS/MORENO	11875 PIGEON PASS RO	ENVIROSTOR, VCP	Higher	2352, 0.445, NNW
K84	CIRCLE K #0312	12255 HEACOCK ST	LUST, CERS HAZ WASTE, CERS TANKS, Cortese, HAZN	IET,Lower	2568, 0.486, East
K85	SHELL SERVICE STATIO	12301 HEACOCK	RCRA-SQG, LUST, FINDS, ECHO, Cortese, HAZNET,	Lower	2629, 0.498, East
L86	CHEVRON #9-7568	12431 HEACOCK ST	LUST, Cortese, HIST CORTESE, Notify 65, CERS, HWTS	Lower	2658, 0.503, East
L87	ARCO STATION #1807	12428 HEACOCK	LUST, CERS HAZ WASTE, CERS TANKS, Cortese, HAZN	IET,Lower	2780, 0.527, East
88	TOWNGATE ELEMENTARY	ELSWORTH STREET/DRAC	ENVIROSTOR, SCH	Lower	3598, 0.681, SW
89	SUNNYMEAD MIDDLE SCH	23996 EUCALYPTUS AVE	ENVIROSTOR, SCH, CHMIRS, HAZNET, CERS, HWTS	Lower	4502, 0.853, SE
90	RIVERSIDE INTERNATIO	22255 EUCALYPTUS	LUST, Cortese, HIST CORTESE, Notify 65, CERS	Lower	4550, 0.862, SW
91	PACIFIC WEST MAINTEN	24318 HEMLOCK AVE	ENVIROSTOR, VCP, HAZNET, HWTS	Lower	4835, 0.916, East
92	ELEMENTARY SCHOOL NO	HEACOCK STREET/ATWOO	ENVIROSTOR, SCH	Lower	5138, 0.973, SE

TARGET PROPERTY SEARCH RESULTS

The target property was not listed in any of the databases searched by EDR.

LUCIS...... Land Use Control Information System US ENG CONTROLS..... Engineering Controls Sites List US INST CONTROLS..... Institutional Controls Sites List

DATABASES WITH NO MAPPED SITES

No mapped sites were found in EDR's search of available ("reasonably ascertainable ") government records either on the target property or within the search radius around the target property for the following databases:

STANDARD ENVIRONMENTAL RECORDS

Lists of Federal NPL (Supe	rfund) sites
NPL	National Priority List
Proposed NPL	Proposed National Priority List Sites
NPL LIENS	- Federal Superrund Liens
Lists of Federal Delisted N	PL sites
Delisted NPL	National Priority List Deletions
Lists of Federal sites subje	ect to CERCLA removals and CERCLA orders
FEDERAL FACILITY	Federal Facility Site Information listing
SEMS	_ Superfund Enterprise Management System
Lists of Federal CERCLA s	
SEMS-ARCHIVE	Superfund Enterprise Management System Archive
Lists of Federal RCRA facil	lities undergoing Corrective Action
CORRACTS	Corrective Action Report
	- Concourt Moudin Report
Lists of Federal RCRA TSD	facilities
RCRA-TSDF	RCRA - Treatment, Storage and Disposal
Lists of Federal RCRA gen	erators
RCRA-VSQG	RCRA - Very Small Quantity Generators (Formerly Conditionally Exempt Small Quantity Generators)
Federal institutional contro	ols / engineering controls registries

Federal ERNS list

ERNS..... Emergency Response Notification System

Lists of state- and tribal (Superfund) equivalent sites

RESPONSE...... State Response Sites

Lists of state and tribal landfills and solid waste disposal facilities

SWF/LF..... Solid Waste Information System

Lists of state and tribal leaking storage tanks

INDIAN LUST..... Leaking Underground Storage Tanks on Indian Land

Lists of state and tribal registered storage tanks

FEMA UST..... Underground Storage Tank Listing

INDIAN UST...... Underground Storage Tanks on Indian Land

Lists of state and tribal voluntary cleanup sites

INDIAN VCP..... Voluntary Cleanup Priority Listing

Lists of state and tribal brownfield sites

BROWNFIELDS..... Considered Brownfieds Sites Listing

ADDITIONAL ENVIRONMENTAL RECORDS

Local Brownfield lists

US BROWNFIELDS..... A Listing of Brownfields Sites

Local Lists of Landfill / Solid Waste Disposal Sites

WMUDS/SWAT..... Waste Management Unit Database

SWRCY..... Recycler Database

HAULERS...... Registered Waste Tire Haulers Listing

INDIAN ODI...... Report on the Status of Open Dumps on Indian Lands DEBRIS REGION 9..... Torres Martinez Reservation Illegal Dump Site Locations

Local Lists of Hazardous waste / Contaminated Sites

US HIST CDL..... Delisted National Clandestine Laboratory Register

HIST Cal-Sites Database

SCH......School Property Evaluation Program

CDL...... Clandestine Drug Labs Toxic Pits...... Toxic Pits Cleanup Act Sites

US CDL..... National Clandestine Laboratory Register

Local Lists of Registered Storage Tanks

HIST UST..... Hazardous Substance Storage Container Database

Local Land Records

LIENS...... Environmental Liens Listing
LIENS 2...... CERCLA Lien Information
DEED...... Deed Restriction Listing

Records of Emergency Release Reports

HMIRS...... Hazardous Materials Information Reporting System CHMIRS..... California Hazardous Material Incident Report System

LDS....... Land Disposal Sites Listing
MCS...... Military Cleanup Sites Listing
SPILLS 90...... SPILLS 90 data from FirstSearch

Other Ascertainable Records

FUDS....... Formerly Used Defense Sites DOD...... Department of Defense Sites

SCRD DRYCLEANERS...... State Coalition for Remediation of Drycleaners Listing

US FIN ASSUR_____ Financial Assurance Information

EPA WATCH LIST..... EPA WATCH LIST

TSCA..... Toxic Substances Control Act

TRIS...... Toxic Chemical Release Inventory System

RAATS......RCRA Administrative Action Tracking System

ICIS...... Integrated Compliance Information System

FTTS......FIFŘA/ TSCA Tracking System - FIFŘA (Federal Insecticide, Fungicide, & Rodenticide

Act)/TSCA (Toxic Substances Control Act)

COAL ASH EPA..... Coal Combustion Residues Surface Impoundments List

PCB TRANSFORMER...... PCB Transformer Registration Database

RADINFO...... Radiation Information Database

HIST FTTS..... FIFRA/TSCA Tracking System Administrative Case Listing

DOT OPS..... Incident and Accident Data

CONSENT...... Superfund (CERCLA) Consent Decrees

INDIAN RESERV.....Indian Reservations

FUSRAP..... Formerly Utilized Sites Remedial Action Program

UMTRA..... Uranium Mill Tailings Sites

LEAD SMELTERS..... Lead Smelter Sites

US AIRS..... Aerometric Information Retrieval System Facility Subsystem

US MINES...... Mines Master Index File ABANDONED MINES..... Abandoned Mines

UXO...... Unexploded Ordnance Sites

FUELS PROGRAM..... EPA Fuels Program Registered Listing

Financial Assurance Information Listing

HAZNET..... Facility and Manifest Data

ICE.....ICE

HWP..... EnviroStor Permitted Facilities Listing

HWT...... Registered Hazardous Waste Transporter Database

MINES..... Mines Site Location Listing

MWMP..... Medical Waste Management Program Listing

NPDES...... NPDES Permits Listing

PEST LIC..... Pesticide Regulation Licenses Listing

PROC...... Certified Processors Database

UIC......UIC Listing

WIP...... Well Investigation Program Case List MILITARY PRIV SITES...... MILITARY PRIV SITES (GEOTRACKER)

PROJECT.....PROJECT (GEOTRACKER)

WDR______ Waste Discharge Requirements Listing CIWQS______ California Integrated Water Quality System

CERS..... CERS

MINES MRDS...... Mineral Resources Data System
HWTS...... Hazardous Waste Tracking System

EDR HIGH RISK HISTORICAL RECORDS

EDR Exclusive Records

EDR MGP..... EDR Proprietary Manufactured Gas Plants EDR Hist Cleaners EDR Exclusive Historical Cleaners

EDR RECOVERED GOVERNMENT ARCHIVES

Exclusive Recovered Govt. Archives

RGA LF...... Recovered Government Archive Solid Waste Facilities List

RGA LUST...... Recovered Government Archive Leaking Underground Storage Tank

SURROUNDING SITES: SEARCH RESULTS

Surrounding sites were identified in the following databases.

Elevations have been determined from the USGS Digital Elevation Model and should be evaluated on a relative (not an absolute) basis. Relative elevation information between sites of close proximity should be field verified. Sites with an elevation equal to or higher than the target property have been differentiated below from sites with an elevation lower than the target property. Page numbers and map identification numbers refer to the EDR Radius Map report where detailed data on individual sites can be reviewed.

Sites listed in **bold italics** are in multiple databases.

Unmappable (orphan) sites are not considered in the foregoing analysis.

STANDARD ENVIRONMENTAL RECORDS

Lists of Federal RCRA generators

RCRA-LQG: RCRAInfo is EPA's comprehensive information system, providing access to data supporting the Resource Conservation and Recovery Act (RCRA) of 1976 and the Hazardous and Solid Waste Amendments (HSWA) of 1984. The database includes selective information on sites which generate, transport, store, treat and/or dispose of hazardous waste as defined by the Resource Conservation and Recovery Act (RCRA). Large quantity generators (LQGs) generate over 1,000 kilograms (kg) of hazardous waste, or over 1 kg of acutely hazardous waste per month.

A review of the RCRA-LQG list, as provided by EDR, and dated 02/28/2022 has revealed that there is 1 RCRA-LQG site within approximately 0.25 miles of the target property.

Lower Elevation	Address	Direction / Distance	Map ID	Page
PEP BOYS #724	23470 SUNNY MEAD BLV	SE 1/8 - 1/4 (0.195 mi.)	H54	274
EPA ID.: CAD982416059				

RCRA-SQG: RCRAInfo is EPA's comprehensive information system, providing access to data supporting the Resource Conservation and Recovery Act (RCRA) of 1976 and the Hazardous and Solid Waste Amendments (HSWA) of 1984. The database includes selective information on sites which generate, transport, store, treat and/or dispose of hazardous waste as defined by the Resource Conservation and Recovery Act (RCRA). Small quantity generators (SQGs) generate between 100 kg and 1,000 kg of hazardous waste per month.

A review of the RCRA-SQG list, as provided by EDR, and dated 02/28/2022 has revealed that there are 5 RCRA-SQG sites within approximately 0.25 miles of the target property.

Equal/Higher Elevation	Address	Direction / Distance	Map ID	Page
HOME DEPOT 0616 EPA ID:: CAR000168328	12255 PIGEON PASS RD	WNW 1/8 - 1/4 (0.202 mi.) 55	278
Lower Elevation	Address	Direction / Distance	Map ID	Page
ARCO FACILITY NO 655 EPA ID:: CAR000119388	23145 HEMLOCK	SW 0 - 1/8 (0.036 mi.)	A14	33
SCHER TIRE NO 14 EPA ID:: CAR000077511	23135 HEMLOCK ST	SSW 0 - 1/8 (0.045 mi.)	B16	61
IEH AUTO PARTS, LLC EXXONMOBIL OIL CORP. EPA ID:: CAL000080837	23470 SUNNY MEAD BLV 12625 FREDRICK STREE	SE 1/8 - 1/4 (0.195 mi.) SW 1/8 - 1/4 (0.236 mi.)	H52 J77	268 488

Lists of state- and tribal hazardous waste facilities

ENVIROSTOR: The Department of Toxic Substances Control's (DTSC's) Site Mitigation and Brownfields Reuse Program's (SMBRP's) EnviroStor database identifies sites that have known contamination or sites for which there may be reasons to investigate further. The database includes the following site types: Federal Superfund sites (National Priorities List (NPL)); State Response, including Military Facilities and State Superfund; Voluntary Cleanup; and School sites. EnviroStor provides similar information to the information that was available in CalSites, and provides additional site information, including, but not limited to, identification of formerly-contaminated properties that have been released for reuse, properties where environmental deed restrictions have been recorded to prevent inappropriate land uses, and risk characterization information that is used to assess potential impacts to public health and the environment at contaminated sites.

A review of the ENVIROSTOR list, as provided by EDR, and dated 01/24/2022 has revealed that there are 6 ENVIROSTOR sites within approximately 1 mile of the target property.

Equal/Higher Elevation	Address	Direction / Distance	Map ID	Page
BEST CLEANERS/MORENO Facility Id: 60002207 Status: Active	11875 PIGEON PASS RO	NNW 1/4 - 1/2 (0.445 mi.)	83	503
Lower Elevation	Address	Direction / Distance	Map ID	Page
TOWNGATE CLEANERS Facility Id: 60001956 Status: Refer: 1248 Local Agency	12625 FREDERICK ST S	SW 1/8 - 1/4 (0.236 mi.)	J76	478
TOWNGATE ELEMENTARY Facility Id: 33650012 Status: No Action Required	ELSWORTH STREET/DRAC	SW 1/2 - 1 (0.681 mi.)	88	598
SUNNYMEAD MIDDLE SCH Facility Id: 60000827 Status: No Further Action	23996 EUCALYPTUS AVE	SE 1/2 - 1 (0.853 mi.)	89	600
PACIFIC WEST MAINTEN Facility Id: 60002747 Status: Inactive - Action Required	24318 HEMLOCK AVE	E 1/2 - 1 (0.916 mi.)	91	611
ELEMENTARY SCHOOL NO Facility Id: 36880002 Status: No Action Required	HEACOCK STREET/ATWOO	SE 1/2 - 1 (0.973 mi.)	92	616

Lists of state and tribal leaking storage tanks

LUST: Leaking Underground Storage Tank (LUST) Sites included in GeoTracker. GeoTracker is the Water Boards data management system for sites that impact, or have the potential to impact, water quality in California, with emphasis on groundwater.

A review of the LUST list, as provided by EDR, has revealed that there are 11 LUST sites within approximately 0.5 miles of the target property.

Lower Elevation	Address	Direction / Distance	Map ID	Page
ARCO	23145 HEMLOCK AVENUE	SW 0 - 1/8 (0.036 mi.)	A10	27
Database: LUST REG 8, Date of Govern				

Facility Status: Case Closed Global ID: T0606539627 **ARCO FACILITY NO 655 23145 HEMLOCK** SW 0 - 1/8 (0.036 mi.) 33 A14 Database: LUST, Date of Government Version: 05/23/2022 Database: RIVERSIDE CO. LUST, Date of Government Version: 03/31/2022 Status: Completed - Case Closed Facility Id: 200218731 Global Id: T0606539627 Facility Status: 9 SHELL SERVICE STATIO 23050 SUNNYMEAD / FR SSW 0 - 1/8 (0.115 mi.) C24 123 Database: LUST, Date of Government Version: 05/23/2022 Database: RIVERSIDE CO. LUST, Date of Government Version: 03/31/2022 Status: Completed - Case Closed Facility Id: 9814760 Global Id: T0606500557 Facility Status: 9 SHELL #23050 23050 SUNNYMEAD BLVD SSW 0 - 1/8 (0.115 mi.) C26 165 Database: LUST REG 8, Date of Government Version: 02/14/2005 Facility Status: Leak being confirmed Global ID: T0606500557 E-Z SERVE #0089 12400 PERRIS BLVD ESE 1/8 - 1/4 (0.127 mi.) 31 192 Database: LUST REG 8, Date of Government Version: 02/14/2005 Facility Status: Case Closed Global ID: T0606500009 SOUTHLAND CORP. #235 23021 SUNNYMEAD BLVD SW 1/8 - 1/4 (0.151 mi.) C37 214 Database: LUST, Date of Government Version: 05/23/2022 Database: RIVERSIDE CO. LUST, Date of Government Version: 03/31/2022 Status: Completed - Case Closed Facility Id: 970857 Global Id: T0606500504 Facility Status: 9 SOUTHLAND CORP. #235 23021 SUNNYMEAD BLVD SW 1/8 - 1/4 (0.151 mi.) C39 216 Database: LUST REG 8, Date of Government Version: 02/14/2005 Facility Status: Leak being confirmed Global ID: T0606500504 **ROSS DRESS FOR LESS** 12625 FREDERICK ST S SW 1/8 - 1/4 (0.236 mi.) .161 395 Database: LUST, Date of Government Version: 05/23/2022 Database: RIVERSIDE CO. LUST, Date of Government Version: 03/31/2022 Status: Completed - Case Closed Facility Id: 200117290 Global Id: T0606599292 Facility Status: 9 **MOBIL STATION 18-GOY** 12625 FREDERICK ST SW 1/8 - 1/4 (0.236 mi.) J81 495 Database: LUST REG 8, Date of Government Version: 02/14/2005 Facility Status: Case Closed Global ID: T0606599292 **CIRCLE K #0312** 12255 HEACOCK ST E 1/4 - 1/2 (0.486 mi.) K84 511 Database: LUST REG 8, Date of Government Version: 02/14/2005 Database: LUST, Date of Government Version: 05/23/2022 Database: RIVERSIDE CO. LUST, Date of Government Version: 03/31/2022 Status: Completed - Case Closed

Facility Status: Case Closed

Facility Id: 95243 Global Id: T0606500488 Facility Status: 9 Global ID: T0606500488

SHELL SERVICE STATIO 12301 HEACOCK E 1/4 - 1/2 (0.498 mi.) K85 538

Database: LUST, Date of Government Version: 05/23/2022

Database: RIVERSIDE CO. LUST, Date of Government Version: 03/31/2022

Status: Completed - Case Closed

Facility Id: 200319647 Global Id: T0606526127 Facility Status: 7

CPS-SLIC: Cleanup Program Sites (CPS; also known as Site Cleanups [SC] and formerly known as Spills, Leaks, Investigations, and Cleanups [SLIC] sites) included in GeoTracker. GeoTracker is the Water Boards data management system for sites that impact, or have the potential to impact, water quality in California, with emphasis on groundwater.

A review of the CPS-SLIC list, as provided by EDR, has revealed that there are 2 CPS-SLIC sites within approximately 0.5 miles of the target property.

Lower Elevation	Address	Direction / Distance	Map ID	Page
ROSS DRESS FOR LESS	12625 FREDERICK ST S	SW 1/8 - 1/4 (0.236 mi.)	J61	395
Database: CPS-SLIC, Date of Gove	ernment Version: 05/23/2022	,		
Facility Status: Open - Site Assessn	nent			
Global Id: T10000005207				
MORENO VALLEY CLEANE	23779 SUNNYMEAD BLVD	ESE 1/4 - 1/2 (0.345 mi.)	82	502
Databases: SLIC REG & Data of Go	vernment Version: 04/03/2009	, ,		

Database: SLIC REG 8, Date of Government Version: 04/03/2008 Database: CPS-SLIC, Date of Government Version: 05/23/2022

Facility Status: Completed - Case Closed

Facility Status: Closed Global Id: SLT8R0773960

Lists of state and tribal registered storage tanks

UST: The Underground Storage Tank database contains registered USTs. USTs are regulated under Subtitle I of the Resource Conservation and Recovery Act (RCRA). The data come from the State Water Resources Control Board's Hazardous Substance Storage Container Database.

A review of the UST list, as provided by EDR, has revealed that there are 9 UST sites within approximately 0.25 miles of the target property.

Lower Elevation	Address	Direction / Distance	Map ID	Page
GREASE MONKEY Database: UST, Date of Government Facility Id: 377	23165 HEMLOCK AVE nent Version: 12/06/2021	SSW 0 - 1/8 (0.009 mi.)	A1	9
ARCO AM/PM (PIGEON P Database: UST, Date of Governm Facility Id: 88	23145 HEMLOCK AVE nent Version: 12/06/2021	SW 0 - 1/8 (0.036 mi.)	A8	26
·	23145 HEMLOCK AVE Date of Government Version: 03/31/2	SW 0 - 1/8 (0.036 mi.)	A9	26

Database: UST, Date of Government Version: 12/06/2021

Facility Id: FA0051577				
BROTHERS GAS Database: RIVERSIDE CO. UST, Date of Database: UST, Date of Government Vers Facility Id: FA0049007		SSW 0 - 1/8 (0.115 mi.)	C23	122
7-ELEVEN INC #23520 Database: RIVERSIDE CO. UST, Date of Database: UST, Date of Government Vers Facility Id: FA0014646		SW 1/8 - 1/4 (0.151 mi.)	C38	216
SEVEN ELEVEN #23520(Database: UST, Date of Government Vers Facility Id: 677	23021 SUNNYMEAD BLVD ion: 12/06/2021	SW 1/8 - 1/4 (0.151 mi.)	C40	233
CIRCLE K STORES INC. Database: UST, Date of Government Vers Facility Id: FA0036725	12625 FREDERICK ST S ion: 12/06/2021	SW 1/8 - 1/4 (0.236 mi.)	J67	442
CIRCLE K STORES, INC Database: RIVERSIDE CO. UST, Date of	12625 FREDERICK ST S Government Version: 03/31/2022	SW 1/8 - 1/4 (0.236 mi.)	J72	450
MOBIL SERVICE STATIO Database: UST, Date of Government Vers Facility Id: 500	12625 FREDERICK ST ion: 12/06/2021	SW 1/8 - 1/4 (0.236 mi.)	J78	491

AST: A listing of aboveground storage tank petroleum storage tank locations.

A review of the AST list, as provided by EDR, has revealed that there is 1 AST site within approximately 0.25 miles of the target property.

Lower Elevation	Address	Direction / Distance	Map ID	Page
VALVOLINE INSTANT OI	23165 HEMLOCK AVE	SSW 0 - 1/8 (0.009 mi.)	A2	9
Database: AST, Date of Government	Version: 07/06/2016			

Lists of state and tribal voluntary cleanup sites

VCP: Contains low threat level properties with either confirmed or unconfirmed releases and the project proponents have request that DTSC oversee investigation and/or cleanup activities and have agreed to provide coverage for DTSC's costs.

A review of the VCP list, as provided by EDR, and dated 01/24/2022 has revealed that there are 2 VCP sites within approximately 0.5 miles of the target property.

Equal/Higher Elevation	Address	Direction / Distance	Map ID	Page
BEST CLEANERS/MORENO Status: Active Facility Id: 60002207	11875 PIGEON PASS RO	NNW 1/4 - 1/2 (0.445 mi.)	83	503
Lower Elevation	Address	Direction / Distance	Map ID	Page
TOWNGATE CLEANERS	12625 FREDERICK ST S	SW 1/8 - 1/4 (0.236 mi.)	J76	478

Status: Refer: 1248 Local Agency

Facility Id: 60001956

ADDITIONAL ENVIRONMENTAL RECORDS

Local Lists of Hazardous waste / Contaminated Sites

CERS HAZ WASTE: List of sites in the California Environmental Protection Agency (CalEPA) Regulated Site Portal which fall under the Hazardous Chemical Management, Hazardous Waste Onsite Treatment, Household Hazardous Waste Collection, Hazardous Waste Generator, and RCRA LQ HW Generator programs.

A review of the CERS HAZ WASTE list, as provided by EDR, and dated 01/18/2022 has revealed that there are 16 CERS HAZ WASTE sites within approximately 0.25 miles of the target property.

Equal/Higher Elevation	Address	Direction / Distance	Map ID	Page
DUNN-EDWARDS PAINTS	23050 HEMLOCK AVE	W 1/8 - 1/4 (0.133 mi.)	E35	205
RAIN FRESH CLEANERS	12220 PIGEON PASS RD	WNW 1/8 - 1/4 (0.178 mi.)	E45	245
HOME DEPOT 0616	12255 PIGEON PASS RD	WNW 1/8 - 1/4 (0.202 mi.)	55	278
Lower Elevation	Address	Direction / Distance	Map ID	Page
VALVOLINE INSTANT OI	23165 HEMLOCK AVE	SSW 0 - 1/8 (0.009 mi.)	A3	10
ARCO FACILITY NO 655	23145 HEMLOCK	SW 0 - 1/8 (0.036 mi.)	A14	33
TIRE CHOICE	23135 HEMLOCK AVE	SSW 0 - 1/8 (0.045 mi.)	B17	64
SHELL SERVICE STATIO	23050 SUNNYMEAD / FR	SSW 0 - 1/8 (0.115 mi.)	C24	123
DISCOUNT TIRE CENTER	23316 SUNNYMEAD BLVD	SE 0 - 1/8 (0.123 mi.)	D29	170
VISTA PAINT CORPORAT	23030 SUNNYMEAD BLVD	SW 1/8 - 1/4 (0.132 mi.)	C32	194
SOUTHLAND CORP. #235	23021 SUNNYMEAD BLVD	SW 1/8 - 1/4 (0.151 mi.)	C39	216
O'REILLY AUTO PARTS	23334 SUNNYMEAD BLVD	SE 1/8 - 1/4 (0.171 mi.)	D42	236
PEP BOYS MANNY, MOE	23470 SUNNYMEAD BLVD	SE 1/8 - 1/4 (0.195 mi.)	H53	271
AUTOZONE 5565	23510 SUNNYMEAD BLVD	SE 1/8 - 1/4 (0.225 mi.)	<i>1</i> 58	343
ROSS DRESS FOR LESS	12625 FREDERICK ST S	SW 1/8 - 1/4 (0.236 mi.)	J61	395
CIRCLE K STORES INC.	12625 FREDERICK ST S	SW 1/8 - 1/4 (0.236 mi.)	J62	407
DOLLAR TREE #04073	12625 FREDERICK ST S	SW 1/8 - 1/4 (0.236 mi.)	J73	450

Local Lists of Registered Storage Tanks

SWEEPS UST: Statewide Environmental Evaluation and Planning System. This underground storage tank listing was updated and maintained by a company contacted by the SWRCB in the early 1990's. The listing is no longer updated or maintained. The local agency is the contact for more information on a site on the SWEEPS list.

A review of the SWEEPS UST list, as provided by EDR, and dated 06/01/1994 has revealed that there are 4 SWEEPS UST sites within approximately 0.25 miles of the target property.

Lower Elevation	Address	Direction / Distance	Map ID	Page
SHELL STATION & FOOD Status: A Tank Status: A	23050 SUNNYMEAD BLVD	SSW 0 - 1/8 (0.115 mi.)	C22	121

Comp Number: 21909				
E-Z SERVE #0089 Status: A Tank Status: A Comp Number: 49172	12400 PERRIS BLVD	ESE 1/8 - 1/4 (0.127 mi.)	31	192
SOUTHLAND CORP. #235 Status: A Tank Status: A Comp Number: 12381	23021 SUNNYMEAD BLVD	SW 1/8 - 1/4 (0.151 mi.)	C39	216
MOBIL Status: A Tank Status: A Comp Number: 1881	12625 FREDERICK ST	SW 1/8 - 1/4 (0.236 mi.)	J66	439

CA FID UST: The Facility Inventory Database contains active and inactive underground storage tank locations. The source is the State Water Resource Control Board.

A review of the CA FID UST list, as provided by EDR, and dated 10/31/1994 has revealed that there are 4 CA FID UST sites within approximately 0.25 miles of the target property.

Lower Elevation	Address	Direction / Distance	Map ID	Page
SHELL STATION & FOOD Facility Id: 33000649 Status: A	23050 SUNNYMEAD BLVD	SSW 0 - 1/8 (0.115 mi.)	C22	121
E-Z SERVE #0089 Facility Id: 33007065 Status: A	12400 PERRIS BLVD	ESE 1/8 - 1/4 (0.127 mi.)	31	192
SOUTHLAND CORP. #235 Facility Id: 33002377 Status: A	23021 SUNNYMEAD BLVD	SW 1/8 - 1/4 (0.151 mi.)	C39	216
MOBIL Facility Id: 33004346 Status: A	12625 FREDERICK ST	SW 1/8 - 1/4 (0.236 mi.)	J66	439

CERS TANKS: List of sites in the California Environmental Protection Agency (CalEPA) Regulated Site Portal which fall under the Aboveground Petroleum Storage and Underground Storage Tank regulatory programs.

A review of the CERS TANKS list, as provided by EDR, and dated 01/18/2022 has revealed that there are 5 CERS TANKS sites within approximately 0.25 miles of the target property.

Lower Elevation	Address	Direction / Distance	Map ID	Page
VALVOLINE INSTANT OI	23165 HEMLOCK AVE	SSW 0 - 1/8 (0.009 mi.)	A3	10
ARCO FACILITY NO 655	23145 HEMLOCK	SW 0 - 1/8 (0.036 mi.)	A14	33
SHELL SERVICE STATIO	23050 SUNNYMEAD / FR	SSW 0 - 1/8 (0.115 mi.)	C24	123
SOUTHLAND CORP. #235	23021 SUNNYMEAD BLVD	SW 1/8 - 1/4 (0.151 mi.)	C39	216
CIRCLE K STORES INC.	12625 FREDERICK ST S	SW 1/8 - 1/4 (0.236 mi.)	J62	407

Other Ascertainable Records

RCRA NonGen / NLR: RCRAInfo is EPA's comprehensive information system, providing access to data supporting the Resource Conservation and Recovery Act (RCRA) of 1976 and the Hazardous and Solid Waste Amendments (HSWA) of 1984. The database includes selective information on sites which generate, transport, store, treat and/or dispose of hazardous waste as defined by the Resource Conservation and Recovery Act (RCRA). Non-Generators do not presently generate hazardous waste.

A review of the RCRA NonGen / NLR list, as provided by EDR, and dated 02/28/2022 has revealed that there are 35 RCRA NonGen / NLR sites within approximately 0.25 miles of the target property.

Equal/Higher Elevation	Address	Direction / Distance	Map ID	Page
MORENO VALLEY COMMUN DUNN-EDWARDS PAINTS EPA ID:: CAL000382707	23180 HEMLOCK AVE ST 23050 HEMLOCK AVE	NW 0 - 1/8 (0.030 mi.) W 1/8 - 1/4 (0.133 mi.)	A7 E34	23 203
COREY K HOUMAND DDS EPA ID:: CAL000162734	12220 PIGEON PASS RD	WNW 1/8 - 1/4 (0.178 mi.)	E46	254
RAIN FRESH CLEANERS EPA ID:: CAL000357842	12220 PIGEON PASS RD	WNW 1/8 - 1/4 (0.178 mi.)	E47	257
JAMES KENNETH ARTURO MONTES LARRY HOLMES	12134 ZINNIA STREET 12093 BAYLESS ST 12110 BAYLESS	ENE 1/8 - 1/4 (0.185 mi.) ENE 1/8 - 1/4 (0.227 mi.) ENE 1/8 - 1/4 (0.234 mi.)	F49 F59 F60	261 390 393
Lower Elevation	Address	Direction / Distance	Map ID	Page
VALVOLINE INSTANT OI EPA ID:: CAL000370665	23165 HEMLOCK AVE	SSW 0 - 1/8 (0.009 mi.)	A4	16
WESTERN DENTAL SERVI EPA ID:: CAL000178658	23185 HEMLOCK AVE	S 0 - 1/8 (0.013 mi.)	A5	18
FAST SIGNS OF MORENO SAHAARA OIL INC EPA ID:: CAL000431557	23209 SUNNYMEAD BLVD 23145 HEMLOCK AVE	SSE 0 - 1/8 (0.026 mi.) SW 0 - 1/8 (0.036 mi.)	6 A12	21 28
SAHARA OIL INC CERTIFIED TIRE-1648 EPA ID:: CAL000444683	23145 HEMLOCK AVE. 23135 HEMLOCK AVE	SW 0 - 1/8 (0.036 mi.) SSW 0 - 1/8 (0.045 mi.)	A13 B15	31 59
CERTIFIED TIRE & SER EPA ID:: CAL000381302	23135 HEMLOCK AVE	SSW 0 - 1/8 (0.045 mi.)	B18	111
MORENO VALLEY ANIMAL EPA ID:: CAL000091473	23051 SUNNYMEAD AVE	SSW 0 - 1/8 (0.105 mi.)	C19	113
ANTONIO A TAN MD PRO SUNNYMEAD VILLAGE DE EPA ID:: CAL000409572	12980 FREDERICK ST S 12900 FREDERICK ST	S 0 - 1/8 (0.106 mi.) SSW 0 - 1/8 (0.108 mi.)	20 21	116 118
SHELL SERVICE STATIO EPA ID:: CAR000125658	23050 SUNNYMEAD / FR	SSW 0 - 1/8 (0.115 mi.)	C24	123
BROTHERS GAS MADALA INVESTMENTS L EPA ID:: CAL000427659	23050 SUNNYMEAD BLVD 23050 SUNNYMEAD BLVD	SSW 0 - 1/8 (0.115 mi.) SSW 0 - 1/8 (0.115 mi.)	C25 C28	163 167
ANDONIAN ENTERPRISES EPA ID:: CAL000009348	23316 SUNNYMEAD BLVD	SE 0 - 1/8 (0.123 mi.)	D30	189
VISTA PAINT CORPORAT	23030 SUNNYMEAD BLVD	SW 1/8 - 1/4 (0.132 mi.)	C33	200

EPA ID:: CAL000345783				
7-ELEVEN STORE 23520 EPA ID:: CAD981464712	23021 SUNNYMEAD	SW 1/8 - 1/4 (0.151 mi.)	C36	212
O'REILLY AUTO PARTS EPA ID:: CAL000402838	23334 SUNNYMEAD BLVD	SE 1/8 - 1/4 (0.171 mi.)	D41	234
EUNICESA THOMAS EUNICESA THOMAS DIAZ'S AUTO MECHANIC AUTOZONE 5565 EPA ID:: CAL000309750	12581 SOFTWIND DR 12581 SOFT WIND DRIV 23550 SUNNYMEAD BLVD 23510 SUNNYMEAD BLVD	SSE 1/8 - 1/4 (0.188 mi.) SSE 1/8 - 1/4 (0.188 mi.) ESE 1/8 - 1/4 (0.208 mi.) SE 1/8 - 1/4 (0.225 mi.)	G50 G51 I56 I57	263 266 338 341
TJ MAXX 1301 EPA ID:: CAL000383045	12625 FREDERICK ST	SW 1/8 - 1/4 (0.236 mi.)	J63	432
DOLLAR TREE #04073 EPA ID:: CAL000380713	12625 FREDERICK ST S	SW 1/8 - 1/4 (0.236 mi.)	J64	434
BURLINGTON STORE # 7 EPA ID:: CAL000403256	12625 FREDERICK ST S	SW 1/8 - 1/4 (0.236 mi.)	J65	437
CIRCLE K STORE #2709 EPA ID:: CAL000369447	12625 FREDERICK ST S	SW 1/8 - 1/4 (0.236 mi.)	J69	444
SHERWIN-WILLIAMS #82 EPA ID:: CAL000439382	12625 FREDRICK ST ST	SW 1/8 - 1/4 (0.236 mi.)	J71	447
ULTA BEAUTY 697 EPA ID:: CAL000388910	12625 FREDERICK ST	SW 1/8 - 1/4 (0.236 mi.)	J75	476
ROSS DRESS FOR LESS EPA ID:: CAL000397373	12625 FREDERICK ST S	SW 1/8 - 1/4 (0.236 mi.)	J80	492

Cortese: The sites for the list are designated by the State Water Resource Control Board (LUST), the Integrated Waste Board (SWF/LS), and the Department of Toxic Substances Control (Cal-Sites).

A review of the Cortese list, as provided by EDR, and dated 12/16/2021 has revealed that there are 6 Cortese sites within approximately 0.5 miles of the target property.

Lower Elevation	Address	Direction / Distance	Map ID	Page
ARCO FACILITY NO 655 Cleanup Status: COMPLETED - CA	23145 HEMLOCK ASE CLOSED	SW 0 - 1/8 (0.036 mi.)	A14	33
SHELL SERVICE STATIO Cleanup Status: COMPLETED - CA	23050 SUNNYMEAD / FR ASE CLOSED	SSW 0 - 1/8 (0.115 mi.)	C24	123
SOUTHLAND CORP. #235 Cleanup Status: COMPLETED - CA	23021 SUNNYMEAD BLVD ASE CLOSED	SW 1/8 - 1/4 (0.151 mi.)	C39	216
MOBIL STATION 18-GOY Cleanup Status: COMPLETED - CA	12625 FREDERICK ST ASE CLOSED	SW 1/8 - 1/4 (0.236 mi.)	J81	495
CIRCLE K #0312 Cleanup Status: COMPLETED - CA	12255 HEACOCK ST ASE CLOSED	E 1/4 - 1/2 (0.486 mi.)	K84	511
SHELL SERVICE STATIO Cleanup Status: COMPLETED - CA	12301 HEACOCK ASE CLOSED	E 1/4 - 1/2 (0.498 mi.)	K85	538

DRYCLEANERS: A list of drycleaner related facilities that have EPA ID numbers. These are facilities with certain SIC codes: power laundries, family and commercial; garment pressing and cleaners' agents; linen supply; coin-operated laundries and cleaning; drycleaning plants except rugs; carpet and upholster cleaning; industrial launderers; laundry and garment services.

A review of the DRYCLEANERS list, as provided by EDR, has revealed that there are 8 DRYCLEANERS sites within approximately 0.25 miles of the target property.

Equal/Higher Elevation	ligher Elevation Address		Map ID	Page
RAINFRESH CLEANERS Database: DRYCLEAN SOUTH COAST	12220 PIGEON PASS RD		E43	244
RAINBOW CLEANERS, ST Database: DRYCLEAN SOUTH COAST	12220 PIGEON PASS RD T, Date of Government Version: 02	WNW 1/8 - 1/4 (0.178 mi.) 2/17/2022	E44	245
RAIN FRESH CLEANERS Database: DRYCLEANERS, Date of Go EPA Id: CAL000357842	12220 PIGEON PASS RD overnment Version: 08/27/2021	WNW 1/8 - 1/4 (0.178 mi.)	E45	245
RAINFRESH CLEANERS, Database: DRYCLEAN SOUTH COAST	12220 PIGEON PASS RD T, Date of Government Version: 02	,	E48	259
Lower Elevation	Address	Direction / Distance	Map ID	Page
	12625 FREDERICK ST#	SW 1/8 - 1/4 (0.236 mi.)	Map ID J68	Page 442
TOWNGATE CLEANERS, Y	12625 FREDERICK ST # T, Date of Government Version: 02 12625 FREDERICK ST #	SW 1/8 - 1/4 (0.236 mi.) 2/17/2022 SW 1/8 - 1/4 (0.236 mi.)		
TOWNGATE CLEANERS, Y Database: DRYCLEAN SOUTH COAST DRY CLEAN U.S.A. Database: DRYCLEAN SOUTH COAST	12625 FREDERICK ST # T, Date of Government Version: 02 12625 FREDERICK ST # T, Date of Government Version: 02 12625 FREDERICK ST #	SW 1/8 - 1/4 (0.236 mi.) 2/17/2022 SW 1/8 - 1/4 (0.236 mi.) 2/17/2022 SW 1/8 - 1/4 (0.236 mi.)	J68	442

HIST CORTESE: The sites for the list are designated by the State Water Resource Control Board [LUST], the Integrated Waste Board [SWF/LS], and the Department of Toxic Substances Control [CALSITES]. This listing is no longer updated by the state agency.

A review of the HIST CORTESE list, as provided by EDR, and dated 04/01/2001 has revealed that there are 3 HIST CORTESE sites within approximately 0.5 miles of the target property.

Lower Elevation	Address	Direction / Distance	Map ID	<u>Page</u> 121	
SHELL STATION & FOOD Reg Id: 083303323T	23050 SUNNYMEAD BLVD	SSW 0 - 1/8 (0.115 mi.)	C22		
E-Z SERVE #0089 Reg ld: 083300085T	12400 PERRIS BLVD	ESE 1/8 - 1/4 (0.127 mi.)	31	192	
SOUTHLAND CORP. #235 Reg ld: 083303057T	23021 SUNNYMEAD BLVD	SW 1/8 - 1/4 (0.151 mi.)	C39	216	

Notify 65: Listings of all Proposition 65 incidents reported to counties by the State Water Resources Control Board and the Regional Water Quality Control Board. This database is no longer updated by the reporting agency.

A review of the Notify 65 list, as provided by EDR, and dated 12/13/2021 has revealed that there are 4 Notify 65 sites within approximately 1 mile of the target property.

Lower Elevation	Address	Direction / Distance	Map ID	Page	
ROSS DRESS FOR LESS	12625 FREDERICK ST S	SW 1/8 - 1/4 (0.236 mi.)	J61	395	
CHEVRON #9-7568	12431 HEACOCK ST	E 1/2 - 1 (0.503 mi.)	L86	560	
ARCO STATION #1807	12428 HEACOCK	E 1/2 - 1 (0.527 mi.)	L87	569	
RIVERSIDE INTERNATIO	22255 EUCALYPTUS	SW 1/2 - 1 (0.862 mi.)	90	608	

EDR HIGH RISK HISTORICAL RECORDS

EDR Exclusive Records

EDR Hist Auto: EDR has searched selected national collections of business directories and has collected listings of potential gas station/filling station/service station sites that were available to EDR researchers. EDR's review was limited to those categories of sources that might, in EDR's opinion, include gas station/filling station/service station establishments. The categories reviewed included, but were not limited to gas, gas station, gasoline station, filling station, auto, automobile repair, auto service station, service station, etc. This database falls within a category of information EDR classifies as "High Risk Historical Records", or HRHR. EDR's HRHR effort presents unique and sometimes proprietary data about past sites and operations that typically create environmental concerns, but may not show up in current government records searches.

A review of the EDR Hist Auto list, as provided by EDR, has revealed that there are 2 EDR Hist Auto sites within approximately 0.125 miles of the target property.

Lower Elevation	Address	Direction / Distance	Map ID	Page	
ARCO STORE 81684	23145 HEMLOCK AVE	SW 0 - 1/8 (0.036 mi.)	A11	28	
TAKEDA ATSUKO	23050 SUNNYMEAD BLVD	SSW 0 - 1/8 (0.115 mi.)	C27	167	

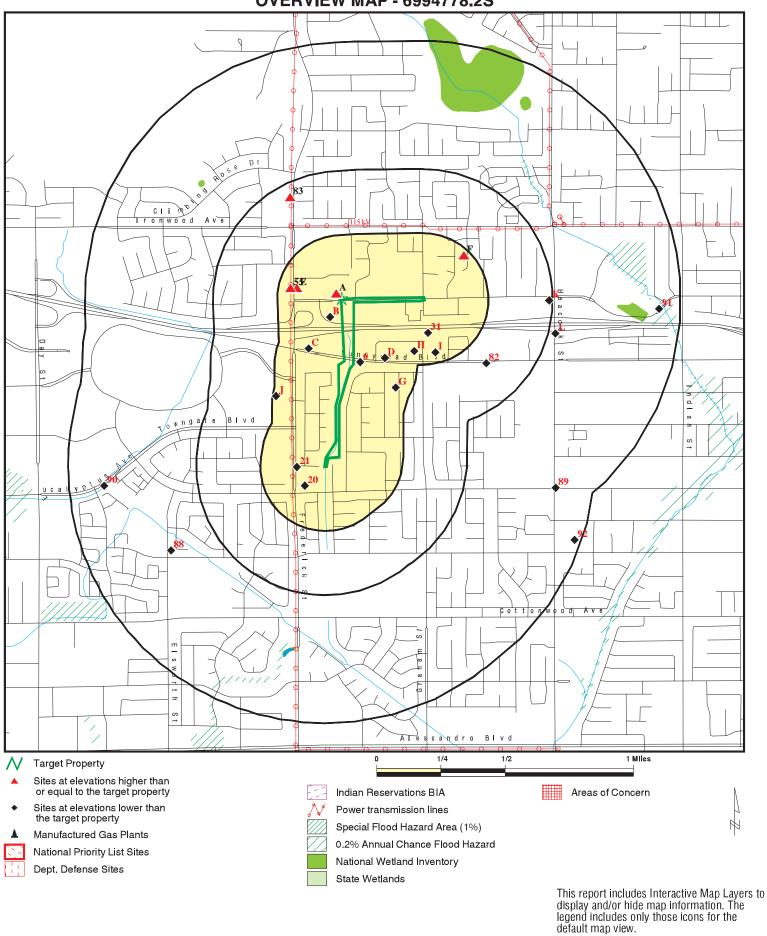
Due to poor or inadequate address information, the following sites were not mapped. Count: 5 records.

 Site Name
 Database(s)

 SHELL SUNNYMEAD RANCH
 RGA LUST CDL CDL CDL

 CHOCOLATE MOUNTAIN AERIAL GUNNERY
 SEMS-ARCHIVE U.S. AIR FORCE - MARCH AFB (FORMER

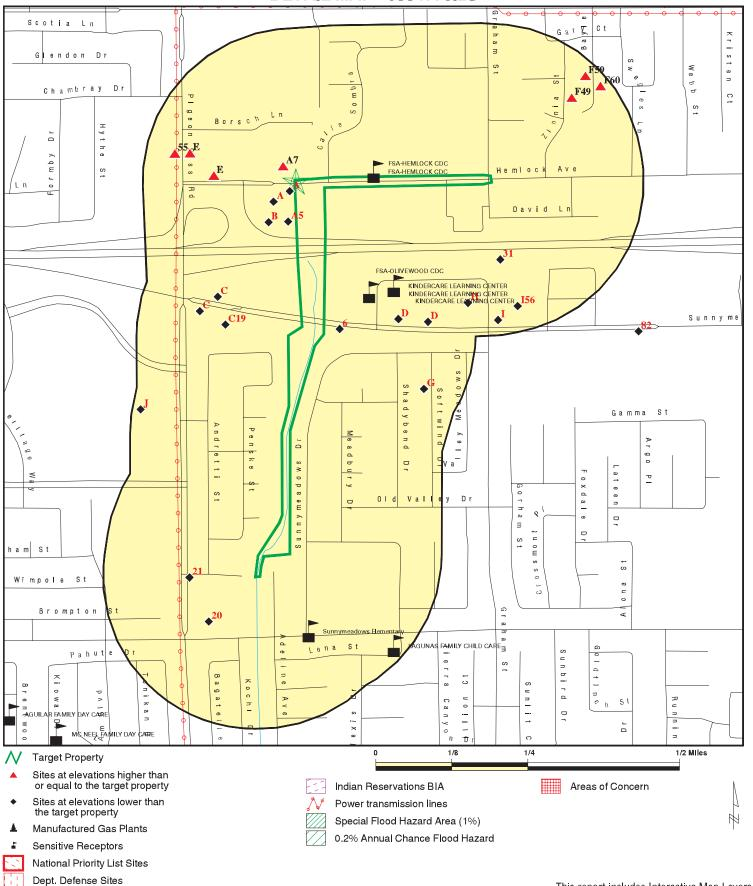
OVERVIEW MAP - 6994778.2S



SITE NAME: Sunnymead
ADDRESS: Graham/Hemlock
Moreno Valley CA 92557
LAT/LONG: 33.9425 / 117.258217

CLIENT: WSP USA Inc.
CONTACT: Becky Sundilson
INQUIRY #: 6994778.2s
DATE: May 25, 2022 1:46 pm

DETAIL MAP - 6994778.2S



display and/or hide map information. The legend includes only those icons for the

SITE NAME: Sunnymead ADDRESS: Graham/Hemlock Moreno Valley CA 92557 LAT/LONG: 33.9425 / 117.258217

WSP USA Inc. CLIENT: CONTACT: Becky Sundilson INQUIRY#: 6994778.2s DATE: May 25, 2022 1:49 pm

Copyright © 2022 EDR, Inc. © 2015 TomTom Rel. 2015.

This report includes Interactive Map Layers to default map view.

Database	Search Distance (Miles)	Target Property	< 1/8	1/8 - 1/4	1/4 - 1/2	1/2 - 1	> 1	Total Plotted	
STANDARD ENVIRONMENT	STANDARD ENVIRONMENTAL RECORDS								
Lists of Federal NPL (Su	perfund) site:	s							
NPL Proposed NPL NPL LIENS	1.000 1.000 1.000		0 0 0	0 0 0	0 0 0	0 0 0	NR NR NR	0 0 0	
Lists of Federal Delisted	NPL sites								
Delisted NPL	1.000		0	0	0	0	NR	0	
Lists of Federal sites sur CERCLA removals and C		rs							
FEDERAL FACILITY SEMS	0.500 0.500		0	0	0	NR NR	NR NR	0 0	
Lists of Federal CERCLA	A sites with N	FRAP							
SEMS-ARCHIVE	0.500		0	0	0	NR	NR	0	
Lists of Federal RCRA facilities undergoing Corrective Action									
CORRACTS	1.000		0	0	0	0	NR	0	
Lists of Federal RCRA To	SD facilities								
RCRA-TSDF	0.500		0	0	0	NR	NR	0	
Lists of Federal RCRA g	enerators								
RCRA-LQG RCRA-SQG RCRA-VSQG	0.250 0.250 0.250		0 2 0	1 3 0	NR NR NR	NR NR NR	NR NR NR	1 5 0	
Federal institutional con engineering controls reg									
LUCIS US ENG CONTROLS US INST CONTROLS	0.500 0.500 0.500		0 0 0	0 0 0	0 0 0	NR NR NR	NR NR NR	0 0 0	
Federal ERNS list									
ERNS	TP		NR	NR	NR	NR	NR	0	
Lists of state- and tribal (Superfund) equivalent s	sites								
RESPONSE	1.000		0	0	0	0	NR	0	
Lists of state- and tribal hazardous waste facilities	es								
ENVIROSTOR	1.000		0	1	1	4	NR	6	
Lists of state and tribal land solid waste disposa									
SWF/LF	0.500		0	0	0	NR	NR	0	

Database	Search Distance (Miles)	Target Property	< 1/8	1/8 - 1/4	1/4 - 1/2	1/2 - 1	> 1	Total Plotted
Lists of state and tribal l	eaking storag	ge tanks						
LUST INDIAN LUST CPS-SLIC	0.500 0.500 0.500		4 0 0	5 0 1	2 0 1	NR NR NR	NR NR NR	11 0 2
Lists of state and tribal I	registered sto	rage tanks						
FEMA UST UST AST INDIAN UST	0.250 0.250 0.250 0.250		0 4 1 0	0 5 0 0	NR NR NR NR	NR NR NR NR	NR NR NR NR	0 9 1 0
Lists of state and tribal	-	anup sites						
INDIAN VCP VCP	0.500 0.500		0 0	0 1	0 1	NR NR	NR NR	0 2
Lists of state and tribal l	brownfield sit	es						
BROWNFIELDS	0.500		0	0	0	NR	NR	0
ADDITIONAL ENVIRONMEN	ITAL RECORD	<u>s</u>						
Local Brownfield lists								
US BROWNFIELDS	0.500		0	0	0	NR	NR	0
Local Lists of Landfill / S Waste Disposal Sites	Solid							
WMUDS/SWAT SWRCY HAULERS INDIAN ODI DEBRIS REGION 9 ODI IHS OPEN DUMPS	0.500 0.500 TP 0.500 0.500 0.500 0.500		0 0 NR 0 0 0	0 0 NR 0 0 0	0 0 NR 0 0 0	NR NR NR NR NR NR	NR NR NR NR NR NR	0 0 0 0 0 0
Local Lists of Hazardous Contaminated Sites	s waste /							
US HIST CDL HIST Cal-Sites SCH CDL Toxic Pits CERS HAZ WASTE US CDL PFAS AQUEOUS FOAM	TP 1.000 0.250 TP 1.000 0.250 TP 0.500 TP		NR 0 0 NR 0 5 NR 0 NR	NR 0 0 NR 0 11 NR 0 NR	NR 0 NR NR 0 NR NR 0	NR 0 NR NR 0 NR NR NR	NR NR NR NR NR NR NR	0 0 0 0 0 16 0
Local Lists of Registered	d Storage Tar	iks						
SWEEPS UST HIST UST CA FID UST	0.250 0.250 0.250		1 0 1	3 0 3	NR NR NR	NR NR NR	NR NR NR	4 0 4

Database	Search Distance (Miles)	Target Property	< 1/8	1/8 - 1/4	1/4 - 1/2	1/2 - 1	> 1	Total Plotted
CERS TANKS	0.250		3	2	NR	NR	NR	5
Local Land Records								
LIENS LIENS 2 DEED	TP TP 0.500		NR NR 0	NR NR 0	NR NR 0	NR NR NR	NR NR NR	0 0 0
Records of Emergency F	Release Repo	rts						
HMIRS CHMIRS LDS MCS SPILLS 90	TP TP TP TP TP		NR NR NR NR NR	NR NR NR NR NR	NR NR NR NR NR	NR NR NR NR NR	NR NR NR NR NR	0 0 0 0
Other Ascertainable Rec	ords							
RCRA NonGen / NLR FUDS DOD SCRD DRYCLEANERS US FIN ASSUR EPA WATCH LIST 2020 COR ACTION TSCA TRIS SSTS ROD RMP RAATS PRP PADS ICIS FTTS MLTS COAL ASH DOE COAL ASH EPA PCB TRANSFORMER RADINFO HIST FTTS DOT OPS CONSENT INDIAN RESERV FUSRAP UMTRA LEAD SMELTERS US AIRS	0.250 1.000 1.000 0.500 TP TP TP 0.250 TP TP TP 1.000 TP		15 0 0 0 R R O R R R O R R R R R R R R R R	20 0 0 0 R R O R R R O R R R R R R R R N N O R R R N N N N	NO O O R R R R R R O R R R R R R R O O O R R R R R R O O O O R R N N N N	NG	NR	35 0 0 0 0 0 0 0 0 0 0 0 0 0 0 0 0 0 0 0
US MINES ABANDONED MINES FINDS DOCKET HWC ECHO UXO	0.250 0.250 TP TP TP 1.000		0 0 NR NR NR 0	0 0 NR NR NR 0	NR NR NR NR NR	NR NR NR NR NR	NR NR NR NR NR NR	0 0 0 0 0

Database	Search Distance (Miles)	Target Property	< 1/8	1/8 - 1/4	1/4 - 1/2	1/2 - 1	> 1	Total Plotted
FUELS PROGRAM CA BOND EXP. PLAN Cortese CUPA Listings DRYCLEANERS EMI ENF Financial Assurance HAZNET ICE HIST CORTESE HWP HWT MINES MWMP NPDES PEST LIC PROC Notify 65 UIC UIC GEO WASTEWATER PITS WDS WIP MILITARY PRIV SITES PROJECT WDR CIWQS CERS NON-CASE INFO OTHER OIL GAS PROD WATER PONDS SAMPLING POINT	0.250 1.000 0.500 0.250 0.250 TP TP TP TP 0.500 1.000 0.250 0.250 TP TP 0.500 1.000 TP TP 0.500 1.000 TP TP 0.500 TP	Property		1/8 - 1/4 0 0 2 0 8 NR NR NR NR 2 0 0 0 0 NR NO 1 NR	1/4 - 1/2 NR	1/2 - 1 NR O NR NR NR NR NR O R NR N	1	Plotted 0 0 6 0 8 0 0 0 0 0 0 0 0 0 0 0 0 0 0
WELL STIM PROJ MINES MRDS HWTS	TP TP TP		NR NR NR	NR NR NR	NR NR NR	NR NR NR	NR NR NR	0 0 0
EDR HIGH RISK HISTORICA	L RECORDS							
EDR Exclusive Records								
EDR MGP EDR Hist Auto EDR Hist Cleaner	1.000 0.125 0.125		0 2 0	0 NR NR	0 NR NR	0 NR NR	NR NR NR	0 2 0
EDR RECOVERED GOVERNMENT ARCHIVES								
Exclusive Recovered Go	vt. Archives							
RGA LF RGA LUST	TP TP		NR NR	NR NR	NR NR	NR NR	NR NR	0 0
- Totals		0	41	69	7	7	0	124

Search

Distance (Miles)

Target Property

< 1/8 1/8 - 1/4

1/4 - 1/2

1/2 - 1 > 1

Total Plotted

NOTES:

Database

TP = Target Property

NR = Not Requested at this Search Distance

Sites may be listed in more than one database

Direction Distance

Elevation Site Database(s) EPA ID Number

A1 GREASE MONKEY UST 1007679489
SSW 23165 HEMLOCK AVE N/A

23165 HEMLOCK AVE MORENO VALLEY, CA 92557

0.009 mi.

< 1/8

46 ft. Site 1 of 13 in cluster A

Relative: UST:

Lower Name: GREASE MONKEY

Actual: Address: 23165 HEMLOCK AVE

1660 ft. City,State,Zip: MORENO VALLEY, CA 92557

Facility ID: 377

Permitting Agency: RIVERSIDE COUNTY

CERSID: Not reported Latitude: 33.9434475 Longitude: -117.2570711

A2 VALVOLINE INSTANT OIL CHANGE GN0114 AST A100425793

SSW 23165 HEMLOCK AVE < 1/8 MORENO VALLEY, CA 92557

0.009 mi.

46 ft. Site 2 of 13 in cluster A

Relative: AST:
Lower Name: VALVOLINE INSTANT OIL CHANGE GN0114

 Actual:
 Address:
 23165 HEMLOCK AVE

 1660 ft.
 City/Zip:
 MORENO VALLEY,92557

Certified Unified Program Agencies: Not reported
Owner: Henley Pacific LA LLC

Owner: Henley Pacific LA L
Total Gallons: Not reported

 Total Gallons:
 Not reported

 CERSID:
 10160777

 Facility ID:
 FA0037526

Business Name: Henley Pacific LA LLC dba Valvoline Instant Oil

Phone: 951-247-1873 Fax: Not reported

Mailing Address: 17802 Sky Park Circle Ste 104

Mailing Address City: Irvine
Mailing Address State: CA

Mailing Address Zip Code:
Operator Name:
Operator Phone:
Owner Phone:

Mot reported
Henley Pacific LA LLC
617-243-0404
617-243-0404

Owner Mail Address: 54 Jaconnet Street Ste 100

Owner State: MA
Owner Zip Code: 2461
Owner Country: United States

Property Owner Name: ABB Development Corp.

Property Owner Phone: 951-686-7151

Property Owner Mailing Address: 7095 Indiana Avenue, Suite 100

Property Owner City: Riverside
Property Owner Stat: CA
Property Owner Zip Code: 92506
Property Owner Country: United States
EPAID: CAL000370665

EDR ID Number

N/A

Direction Distance

Distance Elevation Site EDR ID Number

EDR ID Number

EPA ID Number

A3 VALVOLINE INSTANT OIL CHANGE GN0114 CERS HAZ WASTE S113136562

SSW 23165 HEMLOCK AVE CERS TANKS N/A

< 1/8 MORENO VALLEY, CA 92557 CERS

0.009 mi.

46 ft. Site 3 of 13 in cluster A

Relative: CERS HAZ WASTE:

Lower Name: VALVOLINE INSTANT OIL CHANGE GN0114

 Actual:
 Address:
 23165 HEMLOCK AVE

 1660 ft.
 City,State,Zip:
 MORENO VALLEY, CA 92557

 Site ID:
 80089

 CERS ID:
 10160777

CERS Description: Hazardous Waste Generator

CERS TANKS:

Name: VALVOLINE INSTANT OIL CHANGE GN0114

Address: 23165 HEMLOCK AVE
City,State,Zip: MORENO VALLEY, CA 92557

 Site ID:
 80089

 CERS ID:
 10160777

CERS Description: Aboveground Petroleum Storage

CERS:

Name: VALVOLINE INSTANT OIL CHANGE GN0114

Address: 23165 HEMLOCK AVE
City,State,Zip: MORENO VALLEY, CA 92557

 Site ID:
 80089

 CERS ID:
 10160777

CERS Description: Chemical Storage Facilities

Violations:

Site ID: 80089

Site Name: Valvoline Instant Oil Change GN0114

Violation Date: 09-10-2019

Citation: 22 CCR 15 66265.35 - California Code of Regulations, Title 22, Chapter

15, Section(s) 66265.35

Violation Description: Failure to maintain aisle space to allow the unobstructed movement of

personnel, fire protection equipment, spill control equipment, and decontamination equipment to any area of facility operation in an emergency, unless it can be demonstrated to the Department that aisle

space is not needed for any of these purposes.

Violation Notes: Returned to compliance on 10/08/2019.
Violation Division: Riverside County Department of Env Health

Violation Program: HW Violation Source: CERS,

Site ID: 80089

Site Name: Valvoline Instant Oil Change GN0114

Violation Date: 09-10-2019

Citation: HSC 6.95 25508(a)(1) - California Health and Safety Code, Chapter

6.95, Section(s) 25508(a)(1)

Violation Description: Failure to complete and electronically submit a site map with all

required content.

Violation Notes: Returned to compliance on 10/08/2019. OBSERVATION: Site map submitted

in CERS was missing an emergency staging area. CORRECTIVE ACTION: Owner/operator shall complete an annotated site map which includes all elements outlines in CA Health and Safety Code and submit into the statewide information management system at http://cers.calepa.ca.gov.

Violation Division: Riverside County Department of Env Health

Map ID MAP FINDINGS
Direction

Distance Elevation

on Site Database(s) EPA ID Number

VALVOLINE INSTANT OIL CHANGE GN0114 (Continued)

S113136562

EDR ID Number

Violation Program: HMRRP Violation Source: CERS,

Site ID: 80089

Site Name: Valvoline Instant Oil Change GN0114

Violation Date: 09-02-2021

Citation: HSC 6.67 25270.4.5(a) - California Health and Safety Code, Chapter

6.67, Section(s) 25270.4.5(a)

Violation Description: Failure to comply with one or more of the following requirements: 1.

Have record of inspections and tests, including integrity tests, signed by the appropriate supervisor or inspector. 2. Keep written procedures and records of inspections and tests, including integrity

tests, for at least three years. 3. Keep comparison records.

Violation Notes: Not reported

Violation Division: Riverside County Department of Env Health

Violation Program: APSA Violation Source: CERS,

Site ID: 80089

Site Name: Valvoline Instant Oil Change GN0114

Violation Date: 09-23-2015

Citation: 22 CCR 16 66266.130 - California Code of Regulations, Title 22,

Chapter 16, Section(s) 66266.130

Violation Description: Failure to properly handle, manage, label, and recycle used oil and

fuel filters.

Violation Notes: Returned to compliance on 09/23/2015.
Violation Division: Riverside County Department of Env Health

Violation Program: HW
Violation Source: CERS,

Site ID: 80089

Site Name: Valvoline Instant Oil Change GN0114

Violation Date: 09-02-2021

Citation: HSC 6.67 25270.4.5(a) - California Health and Safety Code, Chapter

6.67, Section(s) 25270.4.5(a)

Violation Description: Failure to provide the following training to all oil-handling

personnel: 1. Operation and maintenance of equipment to prevent discharges. 2. Discharge procedure protocols. 3. Applicable pollution control laws, rules, and regulations. 4. General facility operations.

5. Contents of the SPCC Plan.

Violation Notes: Not reported

Violation Division: Riverside County Department of Env Health

Violation Program: APSA Violation Source: CERS,

Site ID: 80089

Site Name: Valvoline Instant Oil Change GN0114

Violation Date: 09-10-2019

Citation: HSC 6.95 25508(a)(1) - California Health and Safety Code, Chapter

6.95, Section(s) 25508(a)(1)

Violation Description: Failure to complete and electronically submit a business plan when

storing/handling a hazardous material at or above reportable

quantities.

Violation Notes: Returned to compliance on 10/08/2019. OBSERVATION: Owner/operator has

previously submitted a business plan into the statewide information management system which had one or more sections rejected. Specifically, the site map was rejected for not meeting minimum Map ID MAP FINDINGS
Direction

Distance EDR ID Number Elevation Site EDR ID Number Database(s) EPA ID Number

VALVOLINE INSTANT OIL CHANGE GN0114 (Continued)

S113136562

standards. CORRECTIVE ACTION: Owner/operator shall review the rejection comments attached to the previously submitted business plan, make required corrections, and resubmit corrected sections into the statewide information management system at http://cers.calepa.ca.gov.

Violation Division: Riverside County Department of Env Health

Violation Program: HMRRP Violation Source: CERS,

Site ID: 80089

Site Name: Valvoline Instant Oil Change GN0114

Violation Date: 09-10-2019

Citation: 22 CCR 12 66262.40(a) - California Code of Regulations, Title 22,

Chapter 12, Section(s) 66262.40(a)

Violation Description: Failure to keep a copy of each properly signed manifest for at least

three years from the date the waste was accepted by the initial transporter. The manifest signed at the time the waste was accepted for transport shall be kept until receiving a signed copy from the

designated facility which received the waste. Returned to compliance on 10/08/2019. Riverside County Department of Env Health

Violation Program: HW
Violation Source: CERS,

Violation Notes:

Violation Division:

Site ID: 80089

Site Name: Valvoline Instant Oil Change GN0114

Violation Date: 09-10-2019
Citation: Un-Specified

Violation Description: Business Plan Program - Operations/Maintenance - General Local

Ordinance

Violation Notes: Returned to compliance on 10/08/2019. OBSERVATION: Observed faded

NFPA-704 signs located in the North East corner of the building.

CORRECTIVE ACTION: Owner/operator shall replace all faded or otherwise

unrecognizable NFPA-704 signs. Submit photos to this department.

Violation Division: Riverside County Department of Env Health

Violation Program: HMRRP Violation Source: CERS,

Site ID: 80089

Site Name: Valvoline Instant Oil Change GN0114

Violation Date: 09-10-2019

Citation: 22 CCR 11 66261.7 - California Code of Regulations, Title 22, Chapter

11, Section(s) 66261.7

Violation Description: Failure to manage empty containers greater than 5 gallons in capacity

that previously held a hazardous material/waste in accordance with 22 CCR 11 66261.7 including but not limited to the following: (e)(2)By reclaiming its scrap value onsite or shipping the container or inner

liner to a person who reclaims its scrap value; or (3) By $\,$

reconditioning or re manufacturing the container or inner liner onsite for subsequent reuse, or shipping the container or inner liner to a person who reconditions or re-manufactures the container or inner liner; or (4) By shipping the container or inner liner to a supplier or to another intermediate collection location for accumulation prior to managing the container or inner liner pursuant to subsections (e)(2) or (e)(3) of 22 CCR 11 66261.7; or (i) By shipping the container or inner liner back to the supplier for the purpose of being refilled. (f) A container or an inner liner removed from a container larger than five gallons in capacity which is managed pursuant to

Direction Distance

Elevation Site Database(s) EPA ID Number

VALVOLINE INSTANT OIL CHANGE GN0114 (Continued)

S113136562

EDR ID Number

subsection (e) of 22 CCR 11 66261.7 shall be marked with the date it has been emptied and shall be managed within one year of being

emptied.

Violation Notes: Returned to compliance on 10/18/2019.
Violation Division: Riverside County Department of Env Health

Violation Program: HW Violation Source: CERS,

Evaluation:

Eval General Type: Compliance Evaluation Inspection

Eval Date: 09-02-2021

Violations Found: Yes

Eval Type: Routine done by local agency

Eval Notes: Not reported

Eval Division: Riverside County Department of Env Health

Eval Program: APSA Eval Source: CERS,

Eval General Type: Compliance Evaluation Inspection

Eval Date: 09-10-2019

Violations Found: No

Eval Type: Routine done by local agency

Eval Notes: Not reported

Eval Division: Riverside County Department of Env Health

Eval Program: APSA Eval Source: CERS,

Eval General Type: Compliance Evaluation Inspection

Eval Date: 09-10-2019

Violations Found: Yes

Eval Type: Routine done by local agency

Eval Notes: Facility is a lube shop with new oil and new antifreeze.

Eval Division: Riverside County Department of Env Health

Eval Program: HMRRP Eval Source: CERS,

Eval General Type: Compliance Evaluation Inspection

Eval Date: 09-10-2019

Violations Found: Yes

Eval Type: Routine done by local agency

Eval Notes: Not reported

Eval Division: Riverside County Department of Env Health

Eval Program: HW Eval Source: CERS,

Eval General Type: Compliance Evaluation Inspection

Eval Date: 09-23-2015

Violations Found: No

Eval Type: Routine done by local agency

Eval Notes: Not reported

Eval Division: Riverside County Department of Env Health

Eval Program: APSA Eval Source: CERS,

Eval General Type: Compliance Evaluation Inspection

Eval Date: 09-23-2015

Violations Found: No

Direction Distance

Elevation Site Database(s) EPA ID Number

VALVOLINE INSTANT OIL CHANGE GN0114 (Continued)

S113136562

EDR ID Number

Eval Type: Routine done by local agency

Eval Notes: Not reported

Eval Division: Riverside County Department of Env Health

Eval Program: HMRRP Eval Source: CERS,

Eval General Type: Compliance Evaluation Inspection

Eval Date: 09-23-2015 Violations Found: Yes

Eval Type: Routine done by local agency

Eval Notes: Not reported

Eval Division: Riverside County Department of Env Health

Eval Program: HW Eval Source: CERS,

Enforcement Action:

Site ID: 80089

Site Name: Valvoline Instant Oil Change GN0114

Site Address: 23165 HEMLOCK AVE Site City: MORENO VALLEY

Site Zip: 92557 Enf Action Date: 92527

Enf Action Type: Notice of Violation (Unified Program)

Enf Action Description: Notice of Violation Issued by the Inspector at the Time of Inspection

Enf Action Notes: Not reported

Enf Action Division: Riverside County Department of Env Health

Enf Action Program: HW Enf Action Source: CERS,

Coordinates:

Site ID: 80089

Facility Name: Valvoline Instant Oil Change GN0114

Env Int Type Code: HWG
Program ID: 10160777
Coord Name: Not reported

Ref Point Type Desc: Center of a facility or station.,

Latitude: 33.942080 Longitude: -117.258380

Affiliation:

Affiliation Type Desc: Identification Signer Entity Name: Keith Rondeau

Entity Title: Asset Protection and EH&S Manager

Affiliation Address: Not reported
Affiliation City: Not reported
Affiliation State: Not reported
Affiliation Country: Not reported
Affiliation Zip: Not reported

Affiliation Phone: ,

Affiliation Type Desc: Legal Owner

Entity Name: Henley Pacific LA LLC

Entity Title: Not reported

Affiliation Address: 54 Jaconnet Street Ste 100

Affiliation City: Newton Highlands

Affiliation State: MA

MAP FINDINGS Map ID

Direction Distance

EDR ID Number Elevation Site Database(s) **EPA ID Number**

VALVOLINE INSTANT OIL CHANGE GN0114 (Continued)

S113136562

Affiliation Country: **United States** Affiliation Zip: 02461 Affiliation Phone: (617) 243-0404,

Affiliation Type Desc: Parent Corporation

Entity Name: Henley Pacific LA LLC dba Valvoline Instant Oil Change

Entity Title: Not reported Affiliation Address: Not reported Affiliation City: Not reported Affiliation State: Not reported Affiliation Country: Not reported Affiliation Zip: Not reported

Affiliation Phone:

Affiliation Type Desc: **Environmental Contact Entity Name:** Keith Rondeau Entity Title: Not reported

Affiliation Address: 54 Jaconnet Street Ste 100

Affiliation City: Newton Affiliation State: MA

Affiliation Country: Not reported Affiliation Zip: 02461 Affiliation Phone:

Affiliation Type Desc: Facility Mailing Address Entity Name: Mailing Address Entity Title: Not reported

Affiliation Address: 17802 Sky Park Circle Ste 104

Affiliation City: Irvine Affiliation State: CA

Affiliation Country: Not reported Affiliation Zip: 92614-6405

Affiliation Phone:

Affiliation Type Desc: **CUPA District**

Entity Name: Riverside Cnty Env Health

Entity Title: Not reported

Affiliation Address: 4065 County Circle Drive, Room 104

Affiliation City: Riverside Affiliation State: CA Affiliation Country: Not reported Affiliation Zip: 92503

Affiliation Phone: (951) 358-5055,

Affiliation Type Desc: **Document Preparer** Entity Name: Keith Rondeau **Entity Title:** Not reported Affiliation Address: Not reported Affiliation City: Not reported Affiliation State: Not reported Not reported Affiliation Country: Affiliation Zip: Not reported

Affiliation Phone:

Affiliation Type Desc: Operator

Henley Pacific LA LLC Entity Name:

Entity Title: Not reported

Direction Distance

Distance Elevation Site EDR ID Number

Database(s) EPA ID Number

VALVOLINE INSTANT OIL CHANGE GN0114 (Continued)

S113136562

1024832543

CAL000370665

RCRA NonGen / NLR

Affiliation Address:

Affiliation City:

Affiliation State:

Affiliation Country:

Affiliation Country:

Affiliation Zip:

Affiliation Phone:

Not reported

Not reported

Not reported

Not reported

Not reported

(617) 243-0404,

Affiliation Type Desc: Property Owner
Entity Name: ABB Development Corp.

Entity Title: Not reported

Affiliation Address: 7095 Indiana Avenue, Suite 100

Affiliation City: Riverside
Affiliation State: CA
Affiliation Country: United States
Affiliation Zip: 92506

Affiliation Phone: (951) 686-7151,

VALVOLINE INSTANT OIL CHANGE GN0114

SSW 23165 HEMLOCK AVE < 1/8 MORENO VALLEY, CA 92557

0.009 mi.

Α4

46 ft. Site 4 of 13 in cluster A

Relative: RCRA NonGen / NLR:
Lower Date Form Received by Agency:

Lower Date Form Received by Agency: 20120109

Actual: VALVOLINE INSTANT OIL CHANGE GN0114

1660 ft. Handler Address: 23165 HEMLOCK AVE

Handler City, State, Zip: MORENO VALLEY, CA 92557

EPA ID: CAL000370665
Contact Name: JOSE HERRERA

Contact Address: 17802 SKY PARK CIRCLE STE 104

Contact City,State,Zip: IRVINE, CA 92614
Contact Telephone: 949-474-1300
Contact Fax: Not reported

Contact Email: LICENSING@VIOC.NET

Contact Title: Not reported

EPA Region: 09

Land Type: Not reported

Federal Waste Generator Description: Not a generator, verified

Non-Notifier:

Biennial Report Cycle:
Accessibility:
Active Site Indicator:
State District Owner:

Not reported
Handler Activities
Not reported
Not reported
Not reported
Not reported
Not reported

Mailing Address: 17802 SKY PARK CIRCLE STE 104

Mailing City, State, Zip: IRVINE, CA 92614-0000
Owner Name: HENLEY PACIFIC LA LLC

Owner Type: Other

Operator Name: JOSE HERRERA

Operator Type: Other
Short-Term Generator Activity: No
Importer Activity: No
Mixed Waste Generator: No
Transporter Activity: No
Transfer Facility Activity: No
Recycler Activity with Storage: No

Distance Elevation Site

Database(s) EPA ID Number

VALVOLINE INSTANT OIL CHANGE GN0114 (Continued)

1024832543

EDR ID Number

 Small Quantity On-Site Burner Exemption:
 No

 Smelting Melting and Refining Furnace Exemption:
 No

 Underground Injection Control:
 No

 Off-Site Waste Receipt:
 No

 Universal Waste Indicator:
 Yes

 Universal Waste Destination Facility:
 Yes

 Federal Universal Waste:
 No

Active Site Fed-Reg Treatment Storage and Disposal Facility:

Active Site Converter Treatment storage and Disposal Facility:

Active Site State-Reg Treatment Storage and Disposal Facility:

Not reported

Not reported

Active Site State-Reg Handler: -

Federal Facility Indicator: Not reported

Hazardous Secondary Material Indicator: N

Sub-Part K Indicator: Not reported

Commercial TSD Indicator: No

Treatment Storage and Disposal Type: Not reported Not on the Baseline 2018 GPRA Permit Baseline: 2018 GPRA Renewals Baseline: Not on the Baseline Permit Renewals Workload Universe: Not reported Permit Workload Universe: Not reported Permit Progress Universe: Not reported Post-Closure Workload Universe: Not reported Closure Workload Universe: Not reported

202 GPRA Corrective Action Baseline:

Corrective Action Workload Universe:

No Subject to Corrective Action Universe:

Non-TSDFs Where RCRA CA has Been Imposed Universe:

TSDFs Potentially Subject to CA Under 3004 (u)/(v) Universe:

TSDFs Only Subject to CA under Discretionary Auth Universe:

No

Corrective Action Priority Ranking: No NCAPS ranking

Environmental Control Indicator:

Institutional Control Indicator:

Human Exposure Controls Indicator:

Groundwater Controls Indicator:

N/A

Operating TSDE Usingson

Operating TSDF Universe:

Full Enforcement Universe:

Not reported

Not reported

Significant Non-Complier Universe: No Unaddressed Significant Non-Complier Universe: No Addressed Significant Non-Complier Universe: No Significant Non-Complier With a Compliance Schedule Universe: No

Financial Assurance Required: Not reported Handler Date of Last Change: 20180906 Recognized Trader-Importer: No Recognized Trader-Exporter: No Importer of Spent Lead Acid Batteries: No Exporter of Spent Lead Acid Batteries: No Recycler Activity Without Storage: No Manifest Broker: No Sub-Part P Indicator: No

Handler - Owner Operator:

Owner/Operator Indicator: Operator

Owner/Operator Name: JOSE HERRERA

 Legal Status:
 Other

 Date Became Current:
 Not reported

 Date Ended Current:
 Not reported

MAP FINDINGS Map ID

Direction Distance

EDR ID Number Elevation Site Database(s) **EPA ID Number**

VALVOLINE INSTANT OIL CHANGE GN0114 (Continued)

1024832543

Owner/Operator Address: 17802 SKY PARK CIRCLE STE 104

IRVINE, CA 92614 Owner/Operator City, State, Zip: Owner/Operator Telephone: 949-474-1300 Owner/Operator Telephone Ext: Not reported Owner/Operator Fax: Not reported Owner/Operator Email: Not reported

Owner/Operator Indicator: Owner

Owner/Operator Name: HENLEY PACIFIC LA LLC

Legal Status: Other Date Became Current: Not reported Date Ended Current: Not reported

Owner/Operator Address: 54 JACONNET ST STE 100

Owner/Operator City, State, Zip: NEWTON HIGHLANDS, MA 02461-1956

Owner/Operator Telephone: 617-243-0404 Owner/Operator Telephone Ext: Not reported Owner/Operator Fax: Not reported Owner/Operator Email: Not reported

Historic Generators:

20120109 Receive Date: Handler Name: **VALVOLINE INSTANT OIL CHANGE GN0114**

Federal Waste Generator Description: Not a generator, verified

State District Owner: Not reported

Large Quantity Handler of Universal Waste: No Recognized Trader Importer: No Recognized Trader Exporter: No Spent Lead Acid Battery Importer: No Spent Lead Acid Battery Exporter: No Current Record: Yes

Non Storage Recycler Activity: Not reported Electronic Manifest Broker: Not reported

List of NAICS Codes and Descriptions:

NAICS Code:

NAICS Description: ALL OTHER AUTOMOTIVE REPAIR AND MAINTENANCE

Facility Has Received Notices of Violations:

Violations: No Violations Found

Evaluation Action Summary:

No Evaluations Found **Evaluations:**

1024796705 Α5 **WESTERN DENTAL SERVICES INC** RCRA NonGen / NLR CAL000178658

South 23185 HEMLOCK AVE < 1/8 **MORENO VALLEY, CA 92557**

0.013 mi.

69 ft. Site 5 of 13 in cluster A

Relative: RCRA NonGen / NLR:

Lower Date Form Received by Agency: 19961008 Handler Name: WESTERN DENTAL SERVICES INC Actual:

23185 HEMLOCK AVE Handler Address: 1654 ft.

> Handler City, State, Zip: MORENO VALLEY, CA 92557-8043

EPA ID: CAL000178658

Distance

Elevation Site Database(s) EPA ID Number

WESTERN DENTAL SERVICES INC (Continued)

1024796705

EDR ID Number

Contact Name: KAREN NGUYEN
Contact Address: 530 S MAIN ST

Contact City, State, Zip: ORANGE, CA 92868-0000

 Contact Telephone:
 714-571-3564

 Contact Fax:
 714-571-3599

Contact Email: KNGUYEN@WESTERNDENTAL.COM

Contact Title: Not reported

EPA Region: 09

Land Type: Not reported
Federal Waste Generator Description: Not a generator, verified

Non-Notifier: Not reported

Biennial Report Cycle:

Accessibility:

Active Site Indicator:

State District Owner:

State District:

Not reported

Handler Activities

Not reported

Not reported

Not reported

Mailing Address: 530 S MAIN STREET
Mailing City, State, Zip: ORANGE, CA 92868-0000

Owner Name: WESTERN DENTAL SERVICES, INC

No

Owner Type: Other

Operator Name: KAREN NGUYEN

Operator Type: Other Short-Term Generator Activity: No Importer Activity: No Mixed Waste Generator: No Transporter Activity: Nο Transfer Facility Activity: Nο Recycler Activity with Storage: No Small Quantity On-Site Burner Exemption: No Smelting Melting and Refining Furnace Exemption: No **Underground Injection Control:** Nο Off-Site Waste Receipt: No Universal Waste Indicator: Yes Universal Waste Destination Facility: Yes

Active Site Fed-Reg Treatment Storage and Disposal Facility:
Active Site Converter Treatment storage and Disposal Facility:
Active Site State-Reg Treatment Storage and Disposal Facility:
Not reported
Not reported

Active Site State-Reg Handler: --

Federal Universal Waste:

Federal Facility Indicator: Not reported

Hazardous Secondary Material Indicator: N

Sub-Part K Indicator: Not reported

Commercial TSD Indicator: No

Treatment Storage and Disposal Type:

2018 GPRA Permit Baseline:

2018 GPRA Renewals Baseline:

Not on the Baseline

Permit Renewals Workload Universe:

Not reported

Not reported

Permit Workload Universe:

Permit Progress Universe:

Post-Closure Workload Universe:

Not reported

202 GPRA Corrective Action Baseline: No
Corrective Action Workload Universe: No
Subject to Corrective Action Universe: No
Non-TSDFs Where RCRA CA has Been Imposed Universe: No
TSDFs Potentially Subject to CA Under 3004 (u)/(v) Universe: No
TSDFs Only Subject to CA under Discretionary Auth Universe: No

MAP FINDINGS Map ID Direction

Distance

EDR ID Number Elevation Site Database(s) **EPA ID Number**

WESTERN DENTAL SERVICES INC (Continued)

1024796705

Corrective Action Priority Ranking: No NCAPS ranking

Environmental Control Indicator: No Institutional Control Indicator: No Human Exposure Controls Indicator: N/A Groundwater Controls Indicator: N/A

Operating TSDF Universe: Not reported Full Enforcement Universe: Not reported

Significant Non-Complier Universe: No Unaddressed Significant Non-Complier Universe: No Addressed Significant Non-Complier Universe: No Significant Non-Complier With a Compliance Schedule Universe: No

Financial Assurance Required: Not reported 20180905 Handler Date of Last Change: Recognized Trader-Importer: No Recognized Trader-Exporter: No Importer of Spent Lead Acid Batteries: No Exporter of Spent Lead Acid Batteries: No Recycler Activity Without Storage: No Manifest Broker: No Sub-Part P Indicator: No

Handler - Owner Operator:

Owner/Operator Indicator: Owner

WESTERN DENTAL SERVICES, INC Owner/Operator Name:

Legal Status: Other Date Became Current: Not reported Date Ended Current: Not reported

Owner/Operator Address: 530 S MAIN STREET Owner/Operator City, State, Zip: ORANGE, CA 92868-0000

Owner/Operator Telephone: 714-480-3000 Owner/Operator Telephone Ext: Not reported Owner/Operator Fax: Not reported Owner/Operator Email: Not reported

Owner/Operator Indicator: Operator

KAREN NGUYEN Owner/Operator Name:

Legal Status: Other Date Became Current: Not reported Date Ended Current: Not reported 530 S MAIN ST Owner/Operator Address:

Owner/Operator City, State, Zip: ORANGE, CA 92868-0000

Owner/Operator Telephone: 714-571-3564 Owner/Operator Telephone Ext: Not reported Owner/Operator Fax: Not reported Owner/Operator Email: Not reported

Historic Generators:

19961008 Receive Date: WESTERN DENTAL SERVICES INC Handler Name:

Federal Waste Generator Description: Not a generator, verified

State District Owner: Not reported

Large Quantity Handler of Universal Waste: No Recognized Trader Importer: No Recognized Trader Exporter: No Spent Lead Acid Battery Importer: No

MAP FINDINGS Map ID

Direction Distance

EDR ID Number Elevation Site Database(s) **EPA ID Number**

WESTERN DENTAL SERVICES INC (Continued)

1024796705

Spent Lead Acid Battery Exporter: No Current Record: Yes

Non Storage Recycler Activity: Not reported Electronic Manifest Broker: Not reported

List of NAICS Codes and Descriptions:

NAICS Code: 62121

NAICS Description: OFFICES OF DENTISTS

Facility Has Received Notices of Violations:

Violations: No Violations Found

Evaluation Action Summary:

No Evaluations Found Evaluations:

FAST SIGNS OF MORENO VALLEY RCRA NonGen / NLR 1026490623 SSE 23209 SUNNYMEAD BLVD CAL000455353

< 1/8 **MORENO VALLEY, CA 92553**

0.026 mi. 137 ft.

Relative: RCRA NonGen / NLR:

Lower Date Form Received by Agency: 20200630

Handler Name: FAST SIGNS OF MORENO VALLEY Actual:

23209 SUNNYMEAD BLVD Handler Address: 1641 ft. Handler City, State, Zip: MORENO VALLEY, CA 92553

EPA ID: CAL000455353 Contact Name: RON ST. ONGE

Contact Address: 23209 SUNNYMEAD BLVD Contact City, State, Zip: MORENO VALLEY, CA 92553

Contact Telephone: 951-243-1494 Contact Fax: Not reported

Contact Email: 70@FASTSIGNS.COM

Contact Title: Not reported EPA Region: 09

Not reported Land Type:

Federal Waste Generator Description: Not a generator, verified

Non-Notifier: Not reported Biennial Report Cycle: Not reported Accessibility: Not reported Active Site Indicator: Not reported State District Owner: Not reported State District: Not reported

Mailing Address: 23209 SUNNYMEAD BLVD Mailing City, State, Zip: MORENO VALLEY, CA 92553

Owner Name: RON ST. ONGE

Owner Type: Other

Operator Name: RON ST. ONGE

Operator Type: Other Short-Term Generator Activity: No Importer Activity: No Mixed Waste Generator: No Transporter Activity: No Transfer Facility Activity: No Recycler Activity with Storage: Nο

MAP FINDINGS Map ID

Direction Distance

EDR ID Number Elevation Site Database(s) **EPA ID Number**

FAST SIGNS OF MORENO VALLEY (Continued)

1026490623

Small Quantity On-Site Burner Exemption: No Smelting Melting and Refining Furnace Exemption: No **Underground Injection Control:** No Off-Site Waste Receipt: No Universal Waste Indicator: No Universal Waste Destination Facility: No Federal Universal Waste: No

Active Site Fed-Reg Treatment Storage and Disposal Facility: Not reported Active Site Converter Treatment storage and Disposal Facility: Not reported Active Site State-Reg Treatment Storage and Disposal Facility: Not reported

Active Site State-Reg Handler:

Federal Facility Indicator: Not reported

Hazardous Secondary Material Indicator:

Sub-Part K Indicator: Not reported

Commercial TSD Indicator: No

Treatment Storage and Disposal Type: Not reported 2018 GPRA Permit Baseline: Not on the Baseline 2018 GPRA Renewals Baseline: Not on the Baseline Permit Renewals Workload Universe: Not reported Permit Workload Universe: Not reported Permit Progress Universe: Not reported Post-Closure Workload Universe: Not reported Closure Workload Universe: Not reported

202 GPRA Corrective Action Baseline: No Corrective Action Workload Universe: No Subject to Corrective Action Universe: No Non-TSDFs Where RCRA CA has Been Imposed Universe: No TSDFs Potentially Subject to CA Under 3004 (u)/(v) Universe: No TSDFs Only Subject to CA under Discretionary Auth Universe: No

Corrective Action Priority Ranking: No NCAPS ranking

Environmental Control Indicator: No Institutional Control Indicator: No Human Exposure Controls Indicator: N/A Groundwater Controls Indicator: N/A

Operating TSDF Universe: Not reported Full Enforcement Universe: Not reported

Significant Non-Complier Universe: No Unaddressed Significant Non-Complier Universe: No Addressed Significant Non-Complier Universe: No Significant Non-Complier With a Compliance Schedule Universe: No

Financial Assurance Required: Not reported Handler Date of Last Change: 20200710 Recognized Trader-Importer: No Recognized Trader-Exporter: No Importer of Spent Lead Acid Batteries: No Exporter of Spent Lead Acid Batteries: No Recycler Activity Without Storage: No Manifest Broker: No Sub-Part P Indicator: No

Handler - Owner Operator:

Operator Owner/Operator Indicator:

Owner/Operator Name: RON ST. ONGE

Legal Status: Other Date Became Current: Not reported Date Ended Current: Not reported

Direction Distance

Elevation Site Database(s) EPA ID Number

FAST SIGNS OF MORENO VALLEY (Continued)

1026490623

EDR ID Number

Owner/Operator Address: 23209 SUNNYMEAD BLVD
Owner/Operator City, State, Zip: MORENO VALLEY, CA 92553

Owner/Operator Telephone: 951-243-1494
Owner/Operator Telephone Ext: Not reported
Owner/Operator Fax: Not reported
Owner/Operator Email: Not reported

Owner/Operator Indicator: Owner

Owner/Operator Name: RON ST. ONGE

Legal Status:OtherDate Became Current:Not reportedDate Ended Current:Not reported

Owner/Operator Address: 23209 SUNNYMEAD BLVD
Owner/Operator City, State, Zip: MORENO VALLEY, CA 92553

Owner/Operator Telephone: 951-243-1494
Owner/Operator Telephone Ext: Not reported
Owner/Operator Fax: Not reported
Owner/Operator Email: Not reported

Historic Generators:

Receive Date: 20200630 Handler Name: FAST SIGNS OF MORENO VALLEY

Federal Waste Generator Description: Not a generator, verified

State District Owner: Not reported

Large Quantity Handler of Universal Waste:

Recognized Trader Importer:

No
Recognized Trader Exporter:

No
Spent Lead Acid Battery Importer:

No
Spent Lead Acid Battery Exporter:

No
Current Record:

Yes

Non Storage Recycler Activity: Not reported Electronic Manifest Broker: Not reported

List of NAICS Codes and Descriptions:

NAICS Code: 339950

NAICS Description: SIGN MANUFACTURING

Facility Has Received Notices of Violations:

Violations: No Violations Found

Evaluation Action Summary:

Evaluations: No Evaluations Found

A7 MORENO VALLEY COMMUNITY MEDICAL GRP RCRA NonGen / NLR 1026490485
NW 23180 HEMLOCK AVE STE 201 CAL000455214

NW 23180 HEMLOCK AVE STE 201 < 1/8 MORENO VALLEY, CA 92557

0.030 mi.

159 ft. Site 6 of 13 in cluster A

Relative: RCRA NonGen / NLR:

 Higher
 Date Form Received by Agency:
 20200623

 Actual:
 Handler Name:
 MORENO VALLEY COMMUNITY MEDICAL GRP

1665 ft.Handler Address:23180 HEMLOCK AVE STE 201Handler City, State, Zip:MORENO VALLEY, CA 92557

EPA ID: CAL000455214

MAP FINDINGS Map ID Direction

Distance

EDR ID Number Elevation Site Database(s) **EPA ID Number**

MORENO VALLEY COMMUNITY MEDICAL GRP (Continued)

1026490485

Contact Name: JOSHUA PENGSON

23180 HEMLOCK AVE STE 201 Contact Address: Contact City, State, Zip: MORENO VALLEY, CA 92557

Contact Telephone: 951-243-6460 Contact Fax: 951-243-5871

ADMIN@MVCMG.COM Contact Email:

Contact Title: Not reported

EPA Region: Land Type: Not reported

Federal Waste Generator Description: Not a generator, verified

Non-Notifier: Not reported Biennial Report Cycle: Not reported Accessibility: Not reported Active Site Indicator: Not reported State District Owner: Not reported Not reported State District:

Mailing Address: 23180 HEMLOCK AVE STE 201 Mailing City, State, Zip: MORENO VALLEY, CA 92557

Owner Name: JOEL PENGSON

Owner Type: Other

Operator Name: JOSHUA PENGSON

Operator Type: Other Short-Term Generator Activity: No Importer Activity: No Mixed Waste Generator: No Transporter Activity: Nο Transfer Facility Activity: Nο Recycler Activity with Storage: No Small Quantity On-Site Burner Exemption: No Smelting Melting and Refining Furnace Exemption: No **Underground Injection Control:** Nο Off-Site Waste Receipt: No Universal Waste Indicator: No Universal Waste Destination Facility: No Federal Universal Waste: No

Active Site Fed-Reg Treatment Storage and Disposal Facility: Not reported Active Site Converter Treatment storage and Disposal Facility: Not reported Active Site State-Reg Treatment Storage and Disposal Facility: Not reported

Active Site State-Reg Handler:

Federal Facility Indicator: Not reported

Hazardous Secondary Material Indicator: Ν

Sub-Part K Indicator: Not reported

Commercial TSD Indicator: No

Treatment Storage and Disposal Type: Not reported 2018 GPRA Permit Baseline: Not on the Baseline 2018 GPRA Renewals Baseline: Not on the Baseline Permit Renewals Workload Universe: Not reported

Permit Workload Universe: Not reported Permit Progress Universe: Not reported Post-Closure Workload Universe: Not reported Closure Workload Universe: Not reported

202 GPRA Corrective Action Baseline: No Corrective Action Workload Universe: No Subject to Corrective Action Universe: No Non-TSDFs Where RCRA CA has Been Imposed Universe: No TSDFs Potentially Subject to CA Under 3004 (u)/(v) Universe: No TSDFs Only Subject to CA under Discretionary Auth Universe: No

Distance Elevation

on Site Database(s) EPA ID Number

MORENO VALLEY COMMUNITY MEDICAL GRP (Continued)

1026490485

EDR ID Number

Corrective Action Priority Ranking: No NCAPS ranking

Environmental Control Indicator:

Institutional Control Indicator:

Human Exposure Controls Indicator:

N/A

Groundwater Controls Indicator:

N/A

Operating TSDF Universe:

Full Enforcement Universe:

Not reported
Not reported

Significant Non-Complier Universe: No Unaddressed Significant Non-Complier Universe: No Addressed Significant Non-Complier Universe: No Significant Non-Complier With a Compliance Schedule Universe: No

Financial Assurance Required: Not reported Handler Date of Last Change: 20200710 Recognized Trader-Importer: No Recognized Trader-Exporter: No Importer of Spent Lead Acid Batteries: No Exporter of Spent Lead Acid Batteries: No Recycler Activity Without Storage: No Manifest Broker: No Sub-Part P Indicator: No

Handler - Owner Operator:

Owner/Operator Indicator: Operator

Owner/Operator Name: JOSHUA PENGSON

Legal Status:OtherDate Became Current:Not reportedDate Ended Current:Not reported

Owner/Operator Address: 23180 HEMLOCK AVE STE 201
Owner/Operator City, State, Zip: MORENO VALLEY, CA 92557

Owner/Operator Telephone: 951-243-6460
Owner/Operator Telephone Ext: Not reported
Owner/Operator Fax: Not reported
Owner/Operator Email: Not reported

Owner/Operator Indicator: Owner

Owner/Operator Name: JOEL PENGSON

 Legal Status:
 Other

 Date Became Current:
 Not reported

 Date Ended Current:
 Not reported

Owner/Operator Address: 23180 HEMLOCK AVE STE 201
Owner/Operator City, State, Zip: MORENO VALLEY, CA 92557

Owner/Operator Telephone: 951-243-6460
Owner/Operator Telephone Ext: Not reported
Owner/Operator Fax: Not reported
Owner/Operator Email: Not reported

Historic Generators:

Receive Date: 20200623
Handler Name: MORENO VALLEY COMMUNITY MEDICAL GRP
Federal Waste Generator Description: Not a generator, verified

State District Owner: Not reported

Large Quantity Handler of Universal Waste: No Recognized Trader Importer: No Recognized Trader Exporter: No Spent Lead Acid Battery Importer: No

Direction Distance

EDR ID Number Elevation Site Database(s) **EPA ID Number**

MORENO VALLEY COMMUNITY MEDICAL GRP (Continued)

1026490485

Spent Lead Acid Battery Exporter: No Current Record: Yes Non Storage Recycler Activity: Not reported

Electronic Manifest Broker: Not reported

List of NAICS Codes and Descriptions:

NAICS Code: 621493

NAICS Description: FREESTANDING AMBULATORY SURGICAL AND EMERGENCY CENTERS

Facility Has Received Notices of Violations:

Violations: No Violations Found

Evaluation Action Summary:

Evaluations: No Evaluations Found

ARCO AM/PM (PIGEON PASS) UST U004350534 **8**A SW 23145 HEMLOCK AVE N/A

MORENO VALLEY, CA 92557 < 1/8

0.036 mi.

190 ft. Site 7 of 13 in cluster A

Relative: UST: Lower Name:

ARCO AM/PM (PIGEON PASS) Address: 23145 HEMLOCK AVE Actual:

City, State, Zip: MORENO VALLEY, CA 92557 1659 ft.

Facility ID:

Permitting Agency: RIVERSIDE COUNTY

CERSID: Not reported Latitude: 33.9432694 Longitude: -117.2575163

Α9 SAHAARA OIL INC. UST U004354727 N/A

SW 23145 HEMLOCK AVE < 1/8 **MORENO VALLEY, CA 92557**

0.036 mi.

190 ft. Site 8 of 13 in cluster A Relative: RIVERSIDE CO. UST:

SAHAARA OIL INC. Lower Name: Address: 23145 HEMLOCK AVE Actual: MORENO VALLEY, CA 92557 City,State,Zip: 1659 ft.

Region: **RIVERSIDE**

Total Tanks: 4

UST:

Name: SAHAARA OIL INC. 23145 HEMLOCK AVE Address: City,State,Zip: MORENO VALLEY, CA 92557

Facility ID: FA0051577

Permitting Agency: Riverside County Department of Environmental Health

CERSID: 10325836 Latitude: 33.94201 Longitude: -117.25885

Direction Distance

Elevation Site Database(s) EPA ID Number

A10 ARCO LUST S105691985 SW 23145 HEMLOCK AVENUE N/A

SW 23145 HEMLOCK AVENUE < 1/8 MORENO VALLEY, CA 92557

0.036 mi.

190 ft. Site 9 of 13 in cluster A

Relative: LUST REG 8: Lower Name:

 Lower
 Name:
 ARCO

 Actual:
 Address:
 23145 HEMLOCK AVENUE

1659 ft. City: MORENO VALLEY

Region: 8

County: Riverside
Regional Board: Santa Ana Region
Facility Status: Case Closed
Case Number: 083303950T
Local Case Num: 200218731
Case Type: Soil only
Substance: Gasoline

Qty Leaked: Not reported
Abate Method: Not reported

Cross Street: PIGEON PASS RD/HWY 60

Enf Type: Not reported Funding: Not reported

How Discovered: Subsurface Monitoring

How Stopped: Other Means Leak Cause: UNK

Leak Source:

Global ID:

T0606539627

How Stopped Date:

Find Date:

Date Confirmation of Leak Began:

Date Preliminary Assessment Began:

Discover Date:

UNK

T0606539627

7/10/2002

Not reported

Not reported

Not reported

7/9/2002

Enforcement Date: Not reported Close Date: 6/4/2004 Date Prelim Assessment Workplan Submitted: 7/10/2003 Date Pollution Characterization Began: Not reported Date Remediation Plan Submitted: Not reported Date Remedial Action Underway: Not reported Date Post Remedial Action Monitoring: Not reported Enter Date: Not reported GW Qualifies: Not reported

Soil Qualifies:

Operator:

Facility Contact:

Interim:

Oversite Program:

Lust
Latitude:

Not reported
Not reported
Not reported
Not reported
Not reported
Oversite Program:

LUST

O

Longitude:

O
MTBE Date:

Max MTBE GW:

Not reported

Not reported

MTBE Concentration: 0
Max MTBE Soil: Not reported

MTBE Fuel:

MTBE Tested: Site NOT Tested for MTBE.Includes Unknown and Not Analyzed.

MTBE Class: *
Staff: VJJ
Staff Initials: SCB

Lead Agency: Local Agency

EDR ID Number

Direction Distance

EDR ID Number Elevation Site Database(s) **EPA ID Number**

ARCO (Continued) S105691985

Local Agency: 33000L Hydr Basin #: Not reported Beneficial: Not reported Priority: Not reported Cleanup Fund Id: Not reported Work Suspended: Not reported

Summary: Not reported

A11 **ARCO STORE 81684 EDR Hist Auto** 1021803850 23145 HEMLOCK AVE N/A

SW **MORENO VALLEY, CA 92557** < 1/8

EDR Hist Auto

0.036 mi.

190 ft. Site 10 of 13 in cluster A

Relative: Lower

Year: Name: Type: Actual:

1997 NORWEST GROUP OF COMPANIES Gasoline Service Stations 1659 ft.

2002 ARCO STORE 81684 Gasoline Service Stations ARCO STORE 81684 2003 Gasoline Service Stations 2004 ARCO STORE 81684 Gasoline Service Stations 2005 ARCO STORE 81684 Gasoline Service Stations, NEC 2006 ARCO STORE 81684 Gasoline Service Stations, NEC 2007 ARCO STORE 81684 Gasoline Service Stations, NEC 2008 ARCO STORE 81684 Gasoline Service Stations, NEC ARCO STORE 81684 Gasoline Service Stations, NEC 2009 2010 ARCO STORE 81684 Gasoline Service Stations, NEC 2011 ARCO STORE 81684 Gasoline Service Stations, NEC 2012 Gasoline Service Stations, NEC ARCO STORE 81684 2013 ARCO STORE 81684 Gasoline Service Stations, NEC 2014 ARCO STORE 81684 Gasoline Service Stations, NEC

A12 SAHAARA OIL INC RCRA NonGen / NLR 1024863020 23145 HEMLOCK AVE CAL000431557

SW < 1/8 **MORENO VALLEY, CA 92557**

0.036 mi.

190 ft. Site 11 of 13 in cluster A

Relative: RCRA NonGen / NLR: Lower Date Form Received by Agency: 20171017

Handler Name: SAHAARA OIL INC Actual:

Handler Address: 23145 HEMLOCK AVE 1659 ft.

Handler City, State, Zip: MORENO VALLEY, CA 92557

EPA ID: CAL000431557 Contact Name: SAM YASSIN Contact Address: 911 N MILLIKEN AVE Contact City, State, Zip: ONTARIO, CA 91764 Contact Telephone: 626-485-9769 Contact Fax: Not reported

TMANSOURENV@GMAIL.COM Contact Email:

Contact Title: Not reported

EPA Region: 09

Land Type: Not reported

Federal Waste Generator Description: Not a generator, verified

Non-Notifier: Not reported Biennial Report Cycle: Not reported

Distance

Elevation Site Database(s) EPA ID Number

SAHAARA OIL INC (Continued)

1024863020

EDR ID Number

Accessibility: Not reported
Active Site Indicator: Handler Activities
State District Owner: Not reported
State District: Not reported

Mailing Address: 23145 HEMLOCK AVE
Mailing City, State, Zip: MORENO VALLEY, CA 92557
Owner Name: SAHAARA PROPERTIES LLC

Owner Type: Other
Operator Name: SAM YASSIN
Operator Type: Other
Short-Term Generator Activity: No
Importer Activity: No

Mixed Waste Generator: No Transporter Activity: No Transfer Facility Activity: No Recycler Activity with Storage: No Small Quantity On-Site Burner Exemption: Nο Smelting Melting and Refining Furnace Exemption: No **Underground Injection Control:** No Off-Site Waste Receipt: No Universal Waste Indicator: Yes Universal Waste Destination Facility: Yes Federal Universal Waste: No

Active Site Fed-Reg Treatment Storage and Disposal Facility:

Active Site Converter Treatment storage and Disposal Facility:

Active Site State-Reg Treatment Storage and Disposal Facility:

Not reported

Not reported

Active Site State-Reg Handler:

Closure Workload Universe:

Federal Facility Indicator: Not reported

Hazardous Secondary Material Indicator: N

Sub-Part K Indicator: Not reported

Commercial TSD Indicator: No

Treatment Storage and Disposal Type:

2018 GPRA Permit Baseline:

2018 GPRA Renewals Baseline:

Permit Renewals Workload Universe:

Permit Workload Universe:

Permit Progress Universe:

Post-Closure Workload Universe:

Not reported

Not reported

Not reported

Not reported

Not reported

Not reported

202 GPRA Corrective Action Baseline:

Corrective Action Workload Universe:

No Subject to Corrective Action Universe:

No Non-TSDFs Where RCRA CA has Been Imposed Universe:

TSDFs Potentially Subject to CA Under 3004 (u)/(v) Universe:

No TSDFs Only Subject to CA under Discretionary Auth Universe:

No

Corrective Action Priority Ranking: No NCAPS ranking

Environmental Control Indicator:

Institutional Control Indicator:

Human Exposure Controls Indicator:

N/A

Groundwater Controls Indicator:

N/A

Operating TSDF Universe:

Full Enforcement Universe:

Not reported
Not reported

Significant Non-Complier Universe: No Unaddressed Significant Non-Complier Universe: No Addressed Significant Non-Complier Universe: No Significant Non-Complier With a Compliance Schedule Universe: No

Financial Assurance Required: Not reported

Distance EDR ID Number
Elevation Site EDR ID Number
Database(s) EPA ID Number

SAHAARA OIL INC (Continued) 1024863020

Handler Date of Last Change: 20180907 Recognized Trader-Importer: No Recognized Trader-Exporter: No Importer of Spent Lead Acid Batteries: No Exporter of Spent Lead Acid Batteries: No Recycler Activity Without Storage: No Manifest Broker: No Sub-Part P Indicator: No

Handler - Owner Operator:

Owner/Operator Indicator: Owner

Owner/Operator Name: SAHAARA PROPERTIES LLC

 Legal Status:
 Other

 Date Became Current:
 Not reported

 Date Ended Current:
 Not reported

 Owner/Operator Address:
 683 CLIFFSIDE DR

 Owner/Operator City, State, Zip:
 SAN DIMAS, CA 91773

Owner/Operator Telephone: 719-293-7588
Owner/Operator Telephone Ext: Not reported
Owner/Operator Fax: Not reported
Owner/Operator Email: Not reported

Owner/Operator Indicator:
Owner/Operator Name:
SAM YASSIN
Legal Status:
Other
Date Became Current:
Not reported
Date Ended Current:
Owner/Operator Address:
911 N MILLIKEN AVE

Owner/Operator City, State, Zip:
Owner/Operator Telephone:
Owner/Operator Telephone Ext:
Owner/Operator Fax:
Owner/Operator Email:
Owner/Operator Email:
ONTARIO, CA 91764
626-485-9769
Not reported
Not reported
Not reported

Historic Generators:

Receive Date: 20171017

Handler Name: SAHAARA OIL INC

Federal Waste Generator Description: Not a generator, verified

State District Owner: Not reported

Large Quantity Handler of Universal Waste: No Recognized Trader Importer: No Recognized Trader Exporter: No Spent Lead Acid Battery Importer: No Spent Lead Acid Battery Exporter: No Current Record: Yes

Non Storage Recycler Activity: Not reported Electronic Manifest Broker: Not reported

List of NAICS Codes and Descriptions:

NAICS Code: 447190

NAICS Description: OTHER GASOLINE STATIONS

Facility Has Received Notices of Violations:

Violations: No Violations Found

MAP FINDINGS Map ID Direction

Distance

EDR ID Number Elevation Site Database(s) **EPA ID Number**

SAHAARA OIL INC (Continued)

1024863020

Evaluation Action Summary:

Evaluations: No Evaluations Found

A13 **SAHARA OIL INC** RCRA NonGen / NLR 1026161139

SW 23145 HEMLOCK AVE. CAC003061119

< 1/8 **MORENO VALLEY, CA 92557**

RCRA NonGen / NLR:

Land Type:

0.036 mi.

Relative:

190 ft. Site 12 of 13 in cluster A

Lower Date Form Received by Agency: 20200324

Handler Name: SAHARA OIL INC Actual:

1659 ft. Handler Address: 23145 HEMLOCK AVE.

Handler City, State, Zip: MORENO VALLEY, CA 92557 EPA ID: CAC003061119 Contact Name: TAMAR HALBRIDGE

Contact Address: 23145 HEMLOCK AVE. Contact City, State, Zip: MORENO VALLEY, CA 92557

Contact Telephone: 951-455-9985 Contact Fax: Not reported

OPERATIONS@HECHAYWARD.COM Contact Email:

Not reported

Contact Title: Not reported EPA Region: 09

Not a generator, verified Federal Waste Generator Description:

Non-Notifier: Not reported Biennial Report Cycle: Not reported Accessibility: Not reported

Active Site Indicator: Not reported State District Owner: Not reported State District: Not reported

23145 HEMLOCK AVE. Mailing Address: Mailing City, State, Zip: MORENO VALLEY, CA 92557 Owner Name: TAMAR HALBRIDGE

Owner Type: Other

TAMAR HALBRIDGE Operator Name:

Operator Type: Other Short-Term Generator Activity: No Importer Activity: No Mixed Waste Generator: No Transporter Activity: No Transfer Facility Activity: No

Recycler Activity with Storage: No Small Quantity On-Site Burner Exemption: No Smelting Melting and Refining Furnace Exemption: No Underground Injection Control: No Off-Site Waste Receipt: Nο Universal Waste Indicator: No Universal Waste Destination Facility: No

Federal Universal Waste: No Active Site Fed-Reg Treatment Storage and Disposal Facility: Not reported Active Site Converter Treatment storage and Disposal Facility: Not reported Active Site State-Reg Treatment Storage and Disposal Facility: Not reported

Active Site State-Reg Handler:

Federal Facility Indicator: Not reported

Hazardous Secondary Material Indicator: Ν

Distance Elevation Site

Site Database(s) EPA ID Number

SAHARA OIL INC (Continued)

1026161139

EDR ID Number

Sub-Part K Indicator: Not reported

Commercial TSD Indicator: No

Treatment Storage and Disposal Type: Not reported 2018 GPRA Permit Baseline: Not on the Baseline 2018 GPRA Renewals Baseline: Not on the Baseline Permit Renewals Workload Universe: Not reported Not reported Permit Workload Universe: Permit Progress Universe: Not reported Post-Closure Workload Universe: Not reported Closure Workload Universe: Not reported

202 GPRA Corrective Action Baseline:

Corrective Action Workload Universe:

Subject to Corrective Action Universe:

No
Non-TSDFs Where RCRA CA has Been Imposed Universe:

TSDFs Potentially Subject to CA Under 3004 (u)/(v) Universe:

No
TSDFs Only Subject to CA under Discretionary Auth Universe:

No

Corrective Action Priority Ranking: No NCAPS ranking

Environmental Control Indicator:

Institutional Control Indicator:

No
Human Exposure Controls Indicator:

N/A
Groundwater Controls Indicator:

N/A

Operating TSDF Universe:

Full Enforcement Universe:

Not reported

Not reported

Significant Non-Complier Universe:
Unaddressed Significant Non-Complier Universe:
No Addressed Significant Non-Complier Universe:
No Significant Non-Complier With a Compliance Schedule Universe:
No

Financial Assurance Required:
Handler Date of Last Change:

Not reported
20200408

Recognized Trader-Importer:

Recognized Trader-Exporter:

No
Importer of Spent Lead Acid Batteries:

No
Exporter of Spent Lead Acid Batteries:

No
Recycler Activity Without Storage:

No
Manifest Broker:

No
Sub-Part P Indicator:

No

Handler - Owner Operator:

Owner/Operator Indicator: Operator

Owner/Operator Name: TAMAR HALBRIDGE

 Legal Status:
 Other

 Date Became Current:
 Not reported

 Date Ended Current:
 Not reported

Owner/Operator Address: 23145 HEMLOCK AVE.
Owner/Operator City, State, Zip: MORENO VALLEY, CA 92557

Owner/Operator Telephone: 951-455-9985
Owner/Operator Telephone Ext: Not reported
Owner/Operator Fax: Not reported
Owner/Operator Email: Not reported

Owner/Operator Indicator: Owner

Owner/Operator Name: TAMAR HALBRIDGE

Legal Status: Other
Date Became Current: Not reported
Date Ended Current: Not reported

Owner/Operator Address: 23145 HEMLOCK AVE.

MAP FINDINGS Map ID

Direction Distance

EDR ID Number Elevation Site Database(s) **EPA ID Number**

SAHARA OIL INC (Continued) 1026161139

Owner/Operator City, State, Zip: MORENO VALLEY, CA 92557

951-455-9985 Owner/Operator Telephone: Owner/Operator Telephone Ext: Not reported Owner/Operator Fax: Not reported Owner/Operator Email: Not reported

Historic Generators:

20200324 Receive Date:

Handler Name: SAHARA OIL INC

Federal Waste Generator Description: Not a generator, verified

State District Owner: Not reported

Large Quantity Handler of Universal Waste: No Recognized Trader Importer: No Recognized Trader Exporter: No Spent Lead Acid Battery Importer: No Spent Lead Acid Battery Exporter: No Current Record: Yes

Non Storage Recycler Activity: Not reported Electronic Manifest Broker: Not reported

List of NAICS Codes and Descriptions:

NAICS Code:

NAICS Description: SITE PREPARATION CONTRACTORS

Facility Has Received Notices of Violations:

Violations: No Violations Found

Evaluation Action Summary:

Evaluations: No Evaluations Found

A14 **ARCO FACILITY NO 6555** RCRA-SQG 1006804989 SW 23145 HEMLOCK LUST CAR000119388

< 1/8 **MORENO VALLEY, CA 92557 CERS HAZ WASTE CERS TANKS**

0.036 mi. Site 13 of 13 in cluster A 190 ft. **FINDS ECHO** Relative: Cortese Lower **CERS**

Actual: RCRA-SQG: 1659 ft.

Date Form Received by Agency: 20040420

ARCO FACILITY NO 6555 Handler Name:

Handler Address: 23145 HEMLOCK

MORENO VALLEY, CA 92557 Handler City, State, Zip:

CAR000119388 EPA ID: Contact Name: TERESA SANTANA Contact Address: PO BOX 6038

Contact City, State, Zip: ARTESIA, CA 90702-6038

Contact Telephone: 714-670-3958 Contact Fax: Not reported Contact Email: Not reported Contact Title: Not reported EPA Region: 09

Land Type: Private

Federal Waste Generator Description: **Small Quantity Generator**

MAP FINDINGS Map ID Direction

Distance Elevation Site

EDR ID Number Database(s) **EPA ID Number**

ARCO FACILITY NO 6555 (Continued)

1006804989

Non-Notifier: Not reported Biennial Report Cycle: Not reported Not reported Accessibility: Active Site Indicator: Handler Activities State District Owner: Not reported State District: Not reported Mailing Address: PO BOX 6038

Mailing City, State, Zip: ARTESIA, CA 90702-6038

Owner Name: BP WEST COAST PRODUCTS LLC

Owner Type:

BP WEST COAST PRODUCTS LLC Operator Name:

Operator Type: Private Short-Term Generator Activity: No Importer Activity: No Mixed Waste Generator: No Transporter Activity: No Transfer Facility Activity: Nο Recycler Activity with Storage: No Small Quantity On-Site Burner Exemption: No Smelting Melting and Refining Furnace Exemption: No **Underground Injection Control:** No Off-Site Waste Receipt: No Universal Waste Indicator: No Universal Waste Destination Facility: No Federal Universal Waste: No

Active Site Fed-Reg Treatment Storage and Disposal Facility: Not reported Active Site Converter Treatment storage and Disposal Facility: Not reported Active Site State-Reg Treatment Storage and Disposal Facility: Not reported

Active Site State-Reg Handler:

Federal Facility Indicator: Not reported

Hazardous Secondary Material Indicator: NN Sub-Part K Indicator: Not reported

Commercial TSD Indicator: No

Treatment Storage and Disposal Type: Not reported 2018 GPRA Permit Baseline: Not on the Baseline 2018 GPRA Renewals Baseline: Not on the Baseline Permit Renewals Workload Universe: Not reported Permit Workload Universe: Not reported Permit Progress Universe: Not reported Post-Closure Workload Universe: Not reported Closure Workload Universe: Not reported

202 GPRA Corrective Action Baseline: No Corrective Action Workload Universe: No Subject to Corrective Action Universe: No Non-TSDFs Where RCRA CA has Been Imposed Universe: No TSDFs Potentially Subject to CA Under 3004 (u)/(v) Universe: No TSDFs Only Subject to CA under Discretionary Auth Universe:

Corrective Action Priority Ranking: No NCAPS ranking

Environmental Control Indicator: No Institutional Control Indicator: Nο Human Exposure Controls Indicator: N/A Groundwater Controls Indicator: N/A

Operating TSDF Universe: Not reported Full Enforcement Universe: Not reported

Significant Non-Complier Universe: No Unaddressed Significant Non-Complier Universe: No Addressed Significant Non-Complier Universe: No

Distance Elevation Site

Site Database(s) EPA ID Number

ARCO FACILITY NO 6555 (Continued)

1006804989

EDR ID Number

Significant Non-Complier With a Compliance Schedule Universe: No

Financial Assurance Required:
Handler Date of Last Change:
Recognized Trader-Importer:
No
Recognized Trader-Exporter:
Importer of Spent Lead Acid Batteries:
No
Exporter of Spent Lead Acid Batteries:
No
No

Recycler Activity Without Storage:

Manifest Broker:

Not reported

Not reported

Sub-Part P Indicator: No

Hazardous Waste Summary:

Waste Code: D000
Waste Description: Not Defined

Waste Code: D001

Waste Description: IGNITABLE WASTE

Waste Code: D018
Waste Description: BENZENE

Handler - Owner Operator:

Owner/Operator Indicator: Operator

Owner/Operator Name: BP WEST COAST PRODUCTS LLC

Legal Status: Private Date Became Current: 20020731 Date Ended Current: Not reported Owner/Operator Address: Not reported Owner/Operator City, State, Zip: Not reported Owner/Operator Telephone: Not reported Owner/Operator Telephone Ext: Not reported Owner/Operator Fax: Not reported Owner/Operator Email: Not reported

Owner/Operator Indicator: Owner

Owner/Operator Name: B P WEST COAST PRODUCTS L LC

Legal Status:PrivateDate Became Current:Not reportedDate Ended Current:Not reportedOwner/Operator Address:P O BOX 6038

Owner/Operator City, State, Zip: ARTESIA, CA 90702-6038

Owner/Operator Telephone: 714-690-2425
Owner/Operator Telephone Ext: Not reported
Owner/Operator Fax: Not reported
Owner/Operator Email: Not reported

Owner/Operator Indicator: Owner

Owner/Operator Name: BP WEST COAST PRODUCTS LLC

Legal Status: Private
Date Became Current: 20020731
Date Ended Current: Not reported
Owner/Operator Address: Not reported
Owner/Operator City, State, Zip: Not reported
Owner/Operator Telephone: Not reported
Owner/Operator Telephone Ext: Not reported

MAP FINDINGS Map ID

Direction Distance

EDR ID Number Elevation Site Database(s) **EPA ID Number**

ARCO FACILITY NO 6555 (Continued)

1006804989

Owner/Operator Fax: Not reported Owner/Operator Email: Not reported

Historic Generators:

Receive Date: 20020724

ARCO FACILITY NO 06555 Handler Name:

Federal Waste Generator Description: Not a generator, verified

State District Owner: Not reported

Large Quantity Handler of Universal Waste: No Recognized Trader Importer: No Recognized Trader Exporter: No Spent Lead Acid Battery Importer: No Spent Lead Acid Battery Exporter: No Current Record: No

Non Storage Recycler Activity: Not reported Electronic Manifest Broker: Not reported

Receive Date: 20040420

Handler Name: ARCO FACILITY NO 6555

Federal Waste Generator Description: **Small Quantity Generator**

State District Owner: Not reported

Large Quantity Handler of Universal Waste: No Recognized Trader Importer: No Recognized Trader Exporter: No Spent Lead Acid Battery Importer: No Spent Lead Acid Battery Exporter: No Current Record: Yes

Non Storage Recycler Activity: Not reported Electronic Manifest Broker: Not reported

List of NAICS Codes and Descriptions:

NAICS Code:

NAICS Description: GASOLINE STATIONS WITH CONVENIENCE STORES

Facility Has Received Notices of Violations:

Violations: No Violations Found

Evaluation Action Summary:

No Evaluations Found Evaluations:

LUST:

Name: ARCO HEMLOCK

23145 HEMLOCK AVENUE Address: City, State, Zip: MORENO VALLEY, CA 92557 RIVERSIDE COUNTY LOP Lead Agency:

Case Type: LUST Cleanup Site

Geo Track: http://geotracker.waterboards.ca.gov/profile_report.asp?global_id=T0606539627

Global Id: T0606539627 Latitude: 33.9421821487226 Longitude: -117.258888915344 Status: Completed - Case Closed

06/04/2004 Status Date: Case Worker: SCB 083303950T RB Case Number:

Direction Distance

Elevation Site Database(s) EPA ID Number

ARCO FACILITY NO 6555 (Continued)

1006804989

EDR ID Number

Local Agency: RIVERSIDE COUNTY LOP

File Location: Not reported Local Case Number: 200218731
Potential Media Affect: Soil
Potential Contaminants of Concern: Gasoline
Site History: Not reported

LUST:

Global Id: T0606539627

Contact Type: Local Agency Caseworker
Contact Name: SHARON BOLTINGHOUSE
Organization Name: RIVERSIDE COUNTY LOP
Address: 3880 LEMON ST SUITE 200

City: RIVERSIDE
Email: sbolting@rivco.org
Phone Number: 9519558980

Global Id: T0606539627

Contact Type: Regional Board Caseworker
Contact Name: VALERIE JAHN-BULL

Organization Name: SANTA ANA RWQCB (REGION 8)
Address: 3737 MAIN STREET, SUITE 500

City: RIVERSIDE

Email: valerie.jahn-bull@waterboards.ca.gov

Phone Number: 9517824903

LUST:

 Global Id:
 T0606539627

 Action Type:
 ENFORCEMENT

 Date:
 06/04/2004

Action: Closure/No Further Action Letter - #Riv Co Closure

 Global Id:
 T0606539627

 Action Type:
 Other

 Date:
 07/09/2002

 Action:
 Leak Discovery

 Global Id:
 T0606539627

 Action Type:
 REMEDIATION

 Date:
 07/10/2002

Action: Other (Use Description Field)

 Global Id:
 T0606539627

 Action Type:
 ENFORCEMENT

 Date:
 06/03/2004

Action: File review - #RCDEH uploaded site file 12/16/2014

 Global Id:
 T0606539627

 Action Type:
 Other

 Date:
 07/10/2002

 Action:
 Leak Reported

 Global Id:
 T0606539627

 Action Type:
 ENFORCEMENT

 Date:
 06/03/2004

Action: Other Report - #UAR

Direction Distance

Elevation Site Database(s) EPA ID Number

ARCO FACILITY NO 6555 (Continued)

1006804989

EDR ID Number

 Global Id:
 T0606539627

 Action Type:
 Other

 Date:
 07/10/2002

 Action:
 Leak Stopped

LUST:

Global Id: T0606539627

Status: Open - Case Begin Date

Status Date: 07/09/2002

Global Id: T0606539627

Status: Open - Site Assessment

Status Date: 07/10/2003

Global Id: T0606539627

Status: Completed - Case Closed

Status Date: 06/04/2004

RIVERSIDE CO. LUST:

Name: ARCO HEMLOCK Address: 23145 HEMLOCK AVE City,State,Zip: MORENO VALLEY, CA

Region: RIVERSIDE Facility ID: 200218731 Employee: Boltinghous-LOP

Site Closed: Yes
Case Type: Soil only

Facility Status: closed/action completed
Casetype Decode: Soil only is impacted
Fstatus Decode: Closed/Action completed

CERS HAZ WASTE:

Name: SAHAARA OIL INC. Address: 23145 HEMLOCK AVE

City, State, Zip: MORENO VALLEY, CA 92557

 Site ID:
 405155

 CERS ID:
 10325836

CERS Description: Hazardous Waste Generator

CERS TANKS:

Name: SAHAARA OIL INC.
Address: 23145 HEMLOCK AVE
City,State,Zip: MORENO VALLEY, CA 92557

 Site ID:
 405155

 CERS ID:
 10325836

CERS Description: Underground Storage Tank

FINDS:

Registry ID: 110013290508

Click Here:

Environmental Interest/Information System:

RCRAInfo is a national information system that supports the Resource

Direction Distance Elevation

ation Site Database(s) EPA ID Number

ARCO FACILITY NO 6555 (Continued)

1006804989

EDR ID Number

Conservation and Recovery Act (RCRA) program through the tracking of events and activities related to facilities that generate, transport, and treat, store, or dispose of hazardous waste. RCRAInfo allows RCRA program staff to track the notification, permit, compliance, and corrective action activities required under RCRA.

<u>Click this hyperlink</u> while viewing on your computer to access additional FINDS: detail in the EDR Site Report.

ECHO:

Envid: 1006804989 Registry ID: 110013290508

DFR URL: http://echo.epa.gov/detailed-facility-report?fid=110013290508

Name: ARCO FACILITY NO 6555

Address: 23145 HEMLOCK

City, State, Zip: MORENO VALLEY, CA 92557

CORTESE:

Name: ARCO HEMLOCK

Address: 23145 HEMLOCK AVENUE
City, State, Zip: MORENO VALLEY, CA 92557

Region: CORTESE
Envirostor Id: Not reported
Global ID: T0606539627

Site/Facility Type: LUST CLEANUP SITE

Cleanup Status: COMPLETED - CASE CLOSED

Status Date: Not reported Site Code: Not reported Latitude: Not reported Longitude: Not reported Not reported Owner: Enf Type: Not reported Swat R: Not reported Flag: active Order No: Not reported Waste Discharge System No: Not reported Effective Date: Not reported Region 2: Not reported WID Id: Not reported Solid Waste Id No: Not reported Waste Management Uit Name: Not reported File Name: Active Open

CERS:

Name: SAHAARA OIL INC.
Address: 23145 HEMLOCK AVE
City,State,Zip: MORENO VALLEY, CA 92557

 Site ID:
 405155

 CERS ID:
 10325836

CERS Description: Chemical Storage Facilities

Violations:

Site ID: 405155
Site Name: Sahaara Oil Inc.
Violation Date: 06-19-2018

Citation: HSC 6.7 25284, 25286 - California Health and Safety Code, Chapter 6.7,

Section(s) 25284, 25286

MAP FINDINGS Map ID Direction

EDR ID Number Distance Elevation Site **EPA ID Number** Database(s)

ARCO FACILITY NO 6555 (Continued)

Violation Notes:

Violation Program:

1006804989

Violation Description: Failure to submit a complete and accurate application for a permit to

> operate a UST, or for renewal of the permit. Returned to compliance on 07/17/2018. Riverside County Department of Env Health

Violation Division: Violation Program: UST CERS, Violation Source:

Site ID: 405155 Site Name: Sahaara Oil Inc. Violation Date: 06-24-2019

23 CCR 16 2712 - California Code of Regulations, Title 23, Chapter 16, Citation:

Section(s) 2712

Violation Description: Failure to comply with any of the applicable requirements of the

permit issued for the operation of the UST system.

Violation Notes: Returned to compliance on 07/25/2019. OBSERVATION: Owner/operator

> failed to comply with all the required operating permit conditions. Observed all UST tank information pages submitted in CERS to be inaccurate and/or missing information. The tank information forms indicate that there are double walled vent and vapor lines at the facility. Verification on site at the time of inspection indicates

that vent and vapor lines are single-walled; thus the form in CERS is inaccurate. CORRECTIVE ACTION: Owner/operator shall make the corrections noted above to the UST tank information pages and

re-submit updated forms in CERS.

Violation Division: Riverside County Department of Env Health UST

Violation Source: CERS, Site ID: 405155 Sahaara Oil Inc. Site Name:

06-05-2017 Violation Date:

Citation: 22 CCR 12 66262.34(f) - California Code of Regulations, Title 22,

Chapter 12, Section(s) 66262.34(f)

Failure to properly label hazardous waste accumulation containers and Violation Description:

> portable tanks with the following requirements: "Hazardous Waste", name and address of the generator, physical and chemical

characteristics of the Hazardous Waste, and starting accumulation

Violation Notes: Returned to compliance on 08/23/2017. Violation Division: Riverside County Department of Env Health

Violation Program: HW Violation Source: CERS,

Site ID: 405155 Sahaara Oil Inc. Site Name: Violation Date: 06-19-2018

Citation: HSC 6.7 25284 - California Health and Safety Code, Chapter 6.7,

Section(s) 25284

Violation Description: Failure to obtain a valid permit to operate from the UPA including but

not limited to unpaid permit fees.

Violation Notes: Returned to compliance on 07/17/2018. Violation Division: Riverside County Department of Env Health

Violation Program: UST CERS, Violation Source:

Site ID: 405155 Site Name: Sahaara Oil Inc.

Distance EDR ID Number
Elevation Site EPA ID Number

ARCO FACILITY NO 6555 (Continued)

1006804989

Violation Date: 06-06-2016

Citation: 23 CCR 16 2665 - California Code of Regulations, Title 23, Chapter 16,

Section(s) 2665

Violation Description: Failure to comply with one or more of the following: Failure to

install or maintain a liquid-tight spill bucket. Have a minimum capacity of five gallons. Have a functional drain valve or other method for the removal of liquid from the spill bucket/spill

container. Be resistant to galvanic corrosion.

Violation Notes: Returned to compliance on 06/06/2016. 89

Violation Division: Riverside County Department of Env Health

Violation Program: UST Violation Source: CERS,

 Site ID:
 405155

 Site Name:
 Sahaara Oil Inc.

 Violation Date:
 07-19-2018

Citation: HSC 6.95 25508(a)(1) - California Health and Safety Code, Chapter

6.95, Section(s) 25508(a)(1)

Violation Description: Failure to annually review and electronically certify that the

business plan is complete and accurate on or before the annual due

date.

Violation Notes: Returned to compliance on 08/01/2018. Facility is OOB

Violation Division: Riverside County Department of Env Health

Violation Program: HMRRP Violation Source: CERS,

 Site ID:
 405155

 Site Name:
 Sahaara Oil Inc.

 Violation Date:
 06-06-2016

Citation: 23 CCR 16 2665 - California Code of Regulations, Title 23, Chapter 16,

Section(s) 2665

Violation Description: Failure to comply with one or more of the following: Failure to

install or maintain a liquid-tight spill bucket. Have a minimum capacity of five gallons. Have a functional drain valve or other method for the removal of liquid from the spill bucket/spill

container. Be resistant to galvanic corrosion. Returned to compliance on 06/06/2016. 91

Violation Notes: Returned to compliance on 06/06/2016. 91
Violation Division: Riverside County Department of Env Health
Violation Program: UST

Violation Program: UST Violation Source: UST CERS,

Site ID: 405155

Site Name: Sahaara Oil Inc. Violation Date: 06-06-2016

Citation: HSC 6.7 25290.1(c)(3), 25290.2(c)(3) - California Health and Safety

Code, Chapter 6.7, Section(s) 25290.1(c)(3), 25290.2(c)(3)

Violation Description: Failure to keep water out of the secondary containment of UST systems

installed on or after July 1, 2003 and before July 1, 2004, or on or

after July 1, 2004.

Violation Notes: Returned to compliance on 06/06/2016. 91 STP had liquid

Violation Division: Riverside County Department of Env Health

Violation Program: UST Violation Source: CERS,

Site ID: 405155
Site Name: Sahaara Oil Inc.
Violation Date: 06-19-2018

Distance

Elevation Site Database(s) EPA ID Number

ARCO FACILITY NO 6555 (Continued)

1006804989

EDR ID Number

Citation: 23 CCR 16 2641(h) - California Code of Regulations, Title 23, Chapter

16, Section(s) 2641(h)

Violation Description: Failure to have an approved UST Monitoring Plan.

Violation Notes: Returned to compliance on 09/24/2018.

Violation Division: Riverside County Department of Env Health

Violation Program: UST Violation Source: UST CERS,

Site ID:405155Site Name:Sahaara Oil Inc.Violation Date:06-05-2017

Citation: HSC 6.7 25284.2 - California Health and Safety Code, Chapter 6.7,

Section(s) 25284.2

Violation Description: Failure to test the spill bucket annually.
Violation Notes: Returned to compliance on 06/23/2017. 87
Violation Division: Riverside County Department of Env Health

Violation Program: UST Violation Source: CERS,

Site ID: 405155
Site Name: Sahaara Oil Inc.
Violation Date: 06-19-2018

Citation: 23 CCR 16 2636(f)(1) - California Code of Regulations, Title 23,

Chapter 16, Section(s) 2636(f)(1)

Violation Description: Failure of the leak detection equipment to have an audible and visual

alarm as required.

Violation Notes: Returned to compliance on 09/24/2018.

Violation Division: Riverside County Department of Env Health

Violation Program: UST
Violation Source: CERS,
Site ID: 405155

Site ID. 405155
Site Name: Sahaara Oil Inc.
Violation Date: 06-05-2017

Citation: 23 CCR 16 2636(f)(1) - California Code of Regulations, Title 23,

Chapter 16, Section(s) 2636(f)(1)

Violation Description: Failure of the leak detection equipment to have an audible and visual

alarm as required.

Violation Notes: Returned to compliance on 06/05/2017. 87 Fill Violation Division: Riverside County Department of Env Health

Violation Program: UST Violation Source: CERS,

 Site ID:
 405155

 Site Name:
 Sahaara Oil Inc.

 Violation Date:
 12-21-2018

Citation: 23 CCR 16 2712(b)(1)(G) - California Code of Regulations, Title 23,

Chapter 16, Section(s) 2712(b)(1)(G)

Violation Description: Failure to comply with one or more of the following overfill

prevention equipment requirements: Alert the transfer operator when the tank is 90 percent full by restricting the flow into the tank or triggering an audible and visual alarm; or Restrict delivery of flow to the tank at least 30 minutes before the tank overfills, provided the restriction occurs when the tank is filled to no more than 95 percent of capacity; and activate an audible alarm at least five minutes before the tank overfills; or Provide positive shut-off of flow to the tank when the tank is filled to no more than 95 percent of

Direction Distance

Elevation Site Database(s) EPA ID Number

ARCO FACILITY NO 6555 (Continued)

1006804989

EDR ID Number

capacity; or Provide positive shut-off of flow to the tank so that none of the fittings located on the top of the tank are exposed to product due to overfilling. Install/retrofit overfill prevention equipment that does not use flow restrictors on vent piping to meet overfill prevention equipment requirements when the overfill prevention equipment is installed, repaired, or replaced on and after October 1, 2018. For USTs installed before October 1, 2018, perform an inspection by October 13, 2018 and every 36 months thereafter. For USTs installed on and after October 1, 2018, perform an inspection at installation and every 36 months thereafter. Inspected within 30 days after a repair to the overfill prevention equipment. Inspected using an applicable manufacturer guidelines, industry codes, engineering standards, or a method approved by a professional engineer. Inspected by a certified UST service technician. Maintain records of overfill

prevention equipment inspection for 36 months.

Violation Notes: Returned to compliance on 05/22/2019.
Violation Division: Riverside County Department of Env Health

Violation Program: UST Violation Source: CERS,

 Site ID:
 405155

 Site Name:
 Sahaara Oil Inc.

 Violation Date:
 06-06-2016

Citation: 23 CCR 16 2712 - California Code of Regulations, Title 23, Chapter 16,

Section(s) 2712

Violation Description: Failure to comply with any of the applicable requirements of the

permit issued for the operation of the UST system.

Violation Notes: Returned to compliance on 06/06/2016.
Violation Division: Riverside County Department of Env Health

Violation Program: UST Violation Source: UST CERS,

 Site ID:
 405155

 Site Name:
 Sahaara Oil Inc.

 Violation Date:
 06-06-2016

Citation: HSC 6.7 25294 - California Health and Safety Code, Chapter 6.7,

Section(s) 25294

Violation Description: Failure to record any unauthorized release from the primary

containment.

Violation Notes: Returned to compliance on 06/06/2016.

Violation Division: Riverside County Department of Env Health

Violation Program: UST Violation Source: CERS,

 Site ID:
 405155

 Site Name:
 Sahaara Oil Inc.

 Violation Date:
 06-06-2016

Citation: 23 CCR 16 2665 - California Code of Regulations, Title 23, Chapter 16,

Section(s) 2665

Violation Description: Failure to comply with one or more of the following: Failure to

install or maintain a liquid-tight spill bucket. Have a minimum capacity of five gallons. Have a functional drain valve or other method for the removal of liquid from the spill bucket/spill

container. Be resistant to galvanic corrosion.
Returned to compliance on 06/06/2016. 87 W
Riverside County Department of Env Health

Violation Program: UST

Violation Notes:

Violation Division:

Distance EDR ID Number Elevation Site EDR ID Number Database(s) EPA ID Number

ARCO FACILITY NO 6555 (Continued)

1006804989

Violation Source: CERS,

Site ID: 405155
Site Name: Sahaara Oil Inc.
Violation Date: 06-06-2016

Citation: HSC 6.7 25290.1(c)(3), 25290.2(c)(3) - California Health and Safety

Code, Chapter 6.7, Section(s) 25290.1(c)(3), 25290.2(c)(3)

Violation Description: Failure to keep water out of the secondary containment of UST systems

installed on or after July 1, 2003 and before July 1, 2004, or on or

after July 1, 2004.

Violation Notes: Returned to compliance on 06/06/2016. 87 E had liquid

Violation Division: Riverside County Department of Env Health

Violation Program: UST Violation Source: CERS,

 Site ID:
 405155

 Site Name:
 Sahaara Oil Inc.

 Violation Date:
 06-24-2019

Citation: 40 CFR 1 265.174 - U.S. Code of Federal Regulations, Title 40, Chapter

1, Section(s) 265.174

Violation Description: Failure to inspect hazardous waste storage areas at least weekly and

look for leaking and deteriorating containers.

Violation Notes: Returned to compliance on 08/12/2019. OBSERVATION: Observed the

presence of multiple hazardous waste violations at this facility. The presence of multiple violations indicates that inspections of the hazardous waste areas are not being conducted. The hazardous waste containers on site were not properly labeled. CORRECTIVE ACTION: Owner/operator shall conduct weekly inspections of all hazardous waste storage areas and take corrective action as needed (e.g. hazardous

waste labels).

Violation Division: Riverside County Department of Env Health

Violation Program: HW Violation Source: CERS,

 Site ID:
 405155

 Site Name:
 Sahaara Oil Inc.

 Violation Date:
 06-05-2017

Citation: HSC 6.7 25290.1(c)(3), 25290.2(c)(3) - California Health and Safety

Code, Chapter 6.7, Section(s) 25290.1(c)(3), 25290.2(c)(3)

Violation Description: Failure to keep water out of the secondary containment of UST systems

installed on or after July 1, 2003 and before July 1, 2004, or on or

after July 1, 2004.

Violation Notes: Returned to compliance on 06/05/2017.

Violation Division: Riverside County Department of Env Health

Violation Program: UST Violation Source: CERS,

 Site ID:
 405155

 Site Name:
 Sahaara Oil Inc.

 Violation Date:
 06-05-2017

Citation: HSC 6.95 25505(c) - California Health and Safety Code, Chapter 6.95,

Section(s) 25505(c)

Violation Description: Failure to have a business plan readily available to personnel of the

business or the unified program facility with responsibilities for

emergency response or training.

Violation Notes: Returned to compliance on 08/03/2017.
Violation Division: Riverside County Department of Env Health

Distance

Elevation Site Database(s) EPA ID Number

ARCO FACILITY NO 6555 (Continued)

1006804989

EDR ID Number

Violation Program: HMRRP Violation Source: CERS,

 Site ID:
 405155

 Site Name:
 Sahaara Oil Inc.

 Violation Date:
 06-19-2018

Citation: 23 CCR 16 2711(a)(8) - California Code of Regulations, Title 23,

Chapter 16, Section(s) 2711(a)(8)

Violation Description: Failure to submit or maintain a current facility plot plan.

Violation Notes: Returned to compliance on 09/24/2018.
Violation Division: Riverside County Department of Env Health

Violation Program: UST Violation Source: CERS,

 Site ID:
 405155

 Site Name:
 Sahaara Oil Inc.

 Violation Date:
 06-05-2017

Citation: 22 CCR 12 66262.12 - California Code of Regulations, Title 22, Chapter

12, Section(s) 66262.12

Violation Description: Failure to obtain an Identification Number prior to treating, storing,

disposing of, transporting or offering for transportation any

hazardous waste.

Violation Notes: Returned to compliance on 06/14/2017.
Violation Division: Riverside County Department of Env Health

Violation Program: HW
Violation Source: CERS,

 Site ID:
 405155

 Site Name:
 Sahaara Oil Inc.

 Violation Date:
 06-19-2018

Citation: 23 CCR 16 2712(i) - California Code of Regulations, Title 23, Chapter

16, Section(s) 2712(i)

Violation Description: Failure to have current UST Monitoring Plan available on site.

Violation Notes: Returned to compliance on 09/24/2018.
Violation Division: Riverside County Department of Env Health

Violation Program: UST Violation Source: CERS,

 Site ID:
 405155

 Site Name:
 Sahaara Oil Inc.

 Violation Date:
 06-19-2018

Citation: 23 CCR 16 2632(c)(2)(A)&(B) - California Code of Regulations, Title

23, Chapter 16, Section(s) 2632(c)(2)(A)&(B)

Violation Description: Failure to continuously monitor the interstitial space of a

double-walled tank with an audible and visual alarm system.

Violation Notes: Returned to compliance on 12/04/2018.
Violation Division: Riverside County Department of Env Health

Violation Program: UST Violation Source: CERS,

 Site ID:
 405155

 Site Name:
 Sahaara Oil Inc.

 Violation Date:
 06-05-2017

Citation: 23 CCR 16 2715(f) - California Code of Regulations, Title 23, Chapter

16, Section(s) 2715(f)

Violation Description: Failure to have at least one employee present during operating hours

that has been trained in the proper operation and maintenance of the

Distance

Elevation Site Database(s) EPA ID Number

ARCO FACILITY NO 6555 (Continued)

1006804989

EDR ID Number

UST system by a designated operator (DO).

Violation Notes: Returned to compliance on 08/03/2017.

Violation Division: Riverside County Department of Env Health

Violation Program: UST Violation Source: CERS,

 Site ID:
 405155

 Site Name:
 Sahaara Oil Inc.

 Violation Date:
 06-24-2019

Citation: HSC 6.95 25505(a)(4) - California Health and Safety Code, Chapter

6.95, Section(s) 25505(a)(4)

Violation Description: Failure to provide initial and annual training to all employees in

safety procedures in the event of a release or threatened release of a hazardous material or failure to document and maintain training

records for a minimum of three years.

Violation Notes: Returned to compliance on 08/12/2019. OBSERVATION: Owner/operator

failed to update employee training relative to the Hazardous Materials Business Plan (HMBP) program. Observed employee training records documenting most recent HMBP employee training occurred on March 1, 2017. Observed UST designated operator training occurring on January 16, 2019 but no recent training records were observed for the HMBP program. CORRECTIVE ACTION: Owner/operator shall provide training to all employees who handle hazardous materials (e.g. gasoline, carbon dioxide, car wash chemicals,etc.) on an annual basis. Documentation shall be retained and be made available for inspection for a minimum

period of 3 years from the date of the training. Riverside County Department of Env Health

Violation Program: HMRRP
Violation Source: CERS,

Violation Division:

Site ID: 405155
Site Name: Sahaara Oil Inc.
Violation Date: 06-19-2018

Citation: HSC 6.7 25295(a)(1) - California Health and Safety Code, Chapter 6.7,

Section(s) 25295(a)(1)

Violation Description: Failure to notify and/or prepare a report to the UPA upon discovery of

a reportable or failed to record unauthorized release.

Violation Notes: Returned to compliance on 09/24/2018.

Violation Division: Riverside County Department of Env Health

Violation Program: UST Violation Source: CERS,

Site ID: 405155

Site Name: Sahaara Oil Inc. Violation Date: 06-05-2017

Citation: 23 CCR 16 2715(e) - California Code of Regulations, Title 23, Chapter

16, Section(s) 2715(e)

Violation Description: Failure to maintain a copy of the designated operator monthly

inspections for the last 12 months on-site or off-site at a readily

available location, if approved by the UPA.

Violation Notes: Returned to compliance on 08/03/2017.
Violation Division: Riverside County Department of Env Health

Violation Program: UST Violation Source: CERS,

Site ID: 405155 Site Name: Sahaara Oil Inc.

Distance EDR ID Number Elevation Site EDR ID Number Database(s) EPA ID Number

ARCO FACILITY NO 6555 (Continued)

1006804989

Violation Date: 06-19-2018

Citation: 23 CCR 16 2715(a) - California Code of Regulations, Title 23, Chapter

16, Section(s) 2715(a)

Violation Description: Failure to submit the UPA. of the designated operator (DO)

identification and/or change of the DO within 30 days.

Violation Notes: Returned to compliance on 09/24/2018.
Violation Division: Riverside County Department of Env Health

Violation Program: UST Violation Source: CERS,

Site ID: 405155
Site Name: Sahaara Oil Inc.
Violation Date: 06-19-2018

Citation: 23 CCR 16 2712(b) - California Code of Regulations, Title 23, Chapter

16, Section(s) 2712(b)

Violation Description: Failure to maintain monitoring and maintenance records and/or maintain

records of appropriate follow-up actions. Returned to compliance on 09/24/2018.

Violation Notes: Returned to compliance on 09/24/2018.
Violation Division: Riverside County Department of Env Health

Violation Program: UST Violation Source: CERS,

Site ID: 405155
Site Name: Sahaara Oil Inc.
Violation Date: 01-08-2019

Citation: 23 CCR 16 2712(b)(1)(G) - California Code of Regulations, Title 23,

Chapter 16, Section(s) 2712(b)(1)(G)

Violation Description: Failure to comply with one or more of the following overfill

prevention equipment requirements: Alert the transfer operator when the tank is 90 percent full by restricting the flow into the tank or triggering an audible and visual alarm; or Restrict delivery of flow to the tank at least 30 minutes before the tank overfills, provided the restriction occurs when the tank is filled to no more than 95 percent of capacity; and activate an audible alarm at least five minutes before the tank overfills; or Provide positive shut-off of flow to the tank when the tank is filled to no more than 95 percent of capacity; or Provide positive shut-off of flow to the tank so that none of the fittings located on the top of the tank are exposed to product due to overfilling. Install/retrofit overfill prevention

equipment that does not use flow restrictors on vent piping to meet overfill prevention equipment requirements when the overfill prevention equipment is installed, repaired, or replaced on and after

October 1, 2018. For USTs installed before October 1, 2018, perform an inspection by October 13, 2018 and every 36 months thereafter. For USTs installed on and after October 1, 2018, perform an inspection at installation and every 36 months thereafter. Inspected within 30 days after a repair to the overfill prevention equipment. Inspected using an applicable manufacturer guidelines, industry codes, engineering standards, or a method approved by a professional engineer. Inspected by a certified UST service technician. Maintain records of overfill

prevention equipment inspection for 36 months.

Violation Notes: Returned to compliance on 05/22/2019.
Violation Division: Riverside County Department of Env Health

Violation Program: UST Violation Source: CERS,

Site ID: 405155

EDR ID Number Distance Elevation Site **EPA ID Number** Database(s)

ARCO FACILITY NO 6555 (Continued)

1006804989

Site Name: Sahaara Oil Inc. Violation Date: 06-05-2017

22 CCR 12 66262.40(a) - California Code of Regulations, Title 22, Citation:

Chapter 12, Section(s) 66262.40(a)

Violation Description: Failure to keep a copy of each properly signed manifest for at least

> three years from the date the waste was accepted by the initial transporter. The manifest signed at the time the waste was accepted for transport shall be kept until receiving a signed copy from the

designated facility which received the waste.

Violation Notes: Returned to compliance on 08/03/2017. Violation Division: Riverside County Department of Env Health

HW Violation Program: Violation Source: CERS,

Site ID: 405155 Site Name: Sahaara Oil Inc. Violation Date: 06-19-2018

Citation: 23 CCR 16 2712 - California Code of Regulations, Title 23, Chapter 16,

Section(s) 2712

Violation Description: Failure to comply with any of the applicable requirements of the

permit issued for the operation of the UST system.

Violation Notes: Returned to compliance on 12/04/2018. Riverside County Department of Env Health Violation Division: UST

Violation Source: CERS, Site ID: 405155

Violation Program:

Violation Source:

Site Name: Sahaara Oil Inc. Violation Date: 06-19-2018

23 CCR 16 2712(i) - California Code of Regulations, Title 23, Chapter Citation:

16, Section(s) 2712(i)

Violation Description: Failure to retain a copy of the permit to operate at the facility.

Violation Notes: Returned to compliance on 09/24/2018. Violation Division: Riverside County Department of Env Health

Violation Program: UST Violation Source: CERS,

Site ID: 405155 Site Name: Sahaara Oil Inc. Violation Date: 06-19-2018

Citation: HSC 6.75 25299.30-25299.34 - California Health and Safety Code,

Chapter 6.75, Section(s) 25299.30-25299.34

Violation Description: Failure to submit and maintain complete and current Certification of

Financial Responsibility or other mechanism of financial assurance.

Violation Notes: Returned to compliance on 09/24/2018. Violation Division: Riverside County Department of Env Health Violation Program: UST

CERS,

Site ID: 405155 Site Name: Sahaara Oil Inc. Violation Date: 06-24-2019

HSC 6.7 25284, 25286 - California Health and Safety Code, Chapter 6.7, Citation:

Section(s) 25284, 25286

Failure to submit a complete and accurate application for a permit to Violation Description:

operate a UST, or for renewal of the permit.

Violation Notes: Returned to compliance on 07/25/2019. OBSERVATION: Observed all UST

Direction Distance

Elevation Site Database(s) EPA ID Number

ARCO FACILITY NO 6555 (Continued)

1006804989

EDR ID Number

tank information pages submitted in CERS to be inaccurate and/or missing information. The tank information forms indicate that there are double walled vent and vapor lines at the facility. Verification on site at the time of inspection indicates that vent and vapor lines are single-walled; thus the form in CERS is inaccurate. CORRECTIVE ACTION: Owner/operator shall make the corrections noted above to the UST tank information pages and re-submit updated forms in CERS.

Violation Division: Riverside County Department of Env Health

Violation Program: UST Violation Source: CERS,

 Site ID:
 405155

 Site Name:
 Sahaara Oil Inc.

 Violation Date:
 06-02-2014

Citation: HSC 6.95 25505(c) - California Health and Safety Code, Chapter 6.95,

Section(s) 25505(c)

Violation Description: Failure to review, revise, and recertify the business plan at least

once every three years.

Violation Notes: Returned to compliance on 06/24/2014.
Violation Division: Riverside County Department of Env Health

Violation Program: HMRRP Violation Source: CERS,

 Site ID:
 405155

 Site Name:
 Sahaara Oil Inc.

 Violation Date:
 06-05-2017

Citation: HSC 6.95 25505(a)(4) - California Health and Safety Code, Chapter

6.95, Section(s) 25505(a)(4)

Violation Description: Failure to provide initial and annual training to all employees in

safety procedures in the event of a release or threatened release of a hazardous material or failure to document and maintain training

records for a minimum of three years.

Violation Notes: Returned to compliance on 08/03/2017.
Violation Division: Riverside County Department of Env Health

Violation Program: HMRRP Violation Source: CERS,

 Site ID:
 405155

 Site Name:
 Sahaara Oil Inc.

 Violation Date:
 06-24-2019

Citation: 22 CCR 12 66262.34(f) - California Code of Regulations, Title 22,

Chapter 12, Section(s) 66262.34(f)

Violation Description: Failure to properly label hazardous waste accumulation containers and

portable tanks with the following requirements: "Hazardous Waste",

name and address of the generator, physical and chemical

characteristics of the Hazardous Waste, and starting accumulation

date.

Violation Notes: Returned to compliance on 08/12/2019. OBSERVATION: Observed three (3)

55-gallon containers of hazardous waste in the dumpster area that were missing proper labels. CORRECTIVE ACTION: Owner/operator shall label hazardous waste containers with all the required information. Label shall include at least: the words ""hazardous waste"", generator name and address, accumulation start date, composition and physical state of waste, and hazardous property statement. Submit photos to this

department, if applicable.

Violation Division: Riverside County Department of Env Health

Violation Program: HW

Distance EDR ID Number Elevation Site EDR ID Number Database(s) EPA ID Number

ARCO FACILITY NO 6555 (Continued)

1006804989

Violation Source: CERS,

 Site ID:
 405155

 Site Name:
 Sahaara Oil Inc.

 Violation Date:
 06-24-2019

Citation: 40 CFR 1 262.34(d)(5)(iii) - U.S. Code of Federal Regulations, Title

40, Chapter 1, Section(s) 262.34(d)(5)(iii)

Violation Description: Failure to ensure that all employees are thoroughly familiar with

proper waste handling and emergency procedures, relevant to their responsibilities during normal facility operations and emergencies.

Violation Notes: Returned to compliance on 08/12/2019. OBSERVATION: Owner/Operator

failed to train facility employees on proper hazardous waste management requirements. On site interview with facility personnel indicated that employees are not familiar with hazardous waste concepts and how to properly discard of hazardous waste once it has been generated. CORRECTIVE ACTION: Owner/operator shall provide all

employees with refresher training in order to ensure appropriate safety and knowledge of hazardous wastes on site. Retain training documentation on site as evidence that hazardous waste training has

occurred.

Violation Division: Riverside County Department of Env Health Violation Program: HW

Violation Program: HW
Violation Source: CERS,

 Site ID:
 405155

 Site Name:
 Sahaara Oil Inc.

 Violation Date:
 06-02-2014

Citation: 23 CCR 16 2715(c)(2) - California Code of Regulations, Title 23,

Chapter 16, Section(s) 2715(c)(2)

Violation Description: Failure to comply with one or more of the following: maintain the

spill bucket in good condition, containment free of debris/liquid, and/or to remove the contents of the spill bucket when a

release/leak/spill was observed.

Violation Notes: Returned to compliance on 06/09/2014.
Violation Division: Riverside County Department of Env Health

Violation Program: UST Violation Source: CERS,

 Site ID:
 405155

 Site Name:
 Sahaara Oil Inc.

 Violation Date:
 08-03-2017

Citation: 22 CCR 12 66262.34(f) - California Code of Regulations, Title 22,

Chapter 12, Section(s) 66262.34(f)

Violation Description: Failure to properly label hazardous waste accumulation containers and

portable tanks with the following requirements: "Hazardous Waste", name and address of the generator, physical and chemical characteristics of the Hazardous Waste, and starting accumulation

date

Violation Notes: Returned to compliance on 08/23/2017.
Violation Division: Riverside County Department of Env Health

Violation Program: HW Violation Source: CERS,

 Site ID:
 405155

 Site Name:
 Sahaara Oil Inc.

 Violation Date:
 02-07-2019

Citation: 23 CCR 16 2712(b)(1)(G) - California Code of Regulations, Title 23,

Distance Elevation

n Site Database(s) EPA ID Number

ARCO FACILITY NO 6555 (Continued)

1006804989

EDR ID Number

Chapter 16, Section(s) 2712(b)(1)(G)

Violation Description: Failure to comply with one or more of the following overfill

prevention equipment requirements: Alert the transfer operator when the tank is 90 percent full by restricting the flow into the tank or triggering an audible and visual alarm; or Restrict delivery of flow to the tank at least 30 minutes before the tank overfills, provided the restriction occurs when the tank is filled to no more than 95 percent of capacity; and activate an audible alarm at least five minutes before the tank overfills; or Provide positive shut-off of flow to the tank when the tank is filled to no more than 95 percent of capacity; or Provide positive shut-off of flow to the tank so that none of the fittings located on the top of the tank are exposed to product due to overfilling. Install/retrofit overfill prevention equipment that does not use flow restrictors on vent piping to meet overfill prevention equipment requirements when the overfill

overfill prevention equipment requirements when the overfill prevention equipment is installed, repaired, or replaced on and after October 1, 2018. For USTs installed before October 1, 2018, perform an inspection by October 13, 2018 and every 36 months thereafter. For USTs installed on and after October 1, 2018, perform an inspection at installation and every 36 months thereafter. Inspected within 30 days after a repair to the overfill prevention equipment. Inspected using an applicable manufacturer guidelines, industry codes, engineering standards, or a method approved by a professional engineer. Inspected by a certified UST service technician. Maintain records of overfill

prevention equipment inspection for 36 months.

Violation Notes: Returned to compliance on 05/22/2019.
Violation Division: Riverside County Department of Env Health

Violation Program: UST Violation Source: CERS,

 Site ID:
 405155

 Site Name:
 Sahaara Oil Inc.

 Violation Date:
 06-19-2018

Citation: 23 CCR 16 2644.1(a)(2) - California Code of Regulations, Title 23,

Chapter 16, Section(s) 2644.1(a)(2)

Violation Description: Failure to demonstrate to the UPA that the equipment and methods used

to monitor the UST system are certified by an independent third-party

as complying with the standards set forth in 23 CCR 2643(f).

Violation Notes: Returned to compliance on 09/24/2018.

Violation Division: Riverside County Department of Env Health

Violation Program: UST
Violation Source: CERS,

Evaluation:

Eval General Type: Compliance Evaluation Inspection

Eval Date: 06-05-2017 Violations Found: Yes

Eval Type: Routine done by local agency

Eval Notes: Not reported

Eval Division: Riverside County Department of Env Health

Eval Program: UST Eval Source: CERS,

Eval General Type: Compliance Evaluation Inspection

Eval Date: 06-06-2016 Violations Found: Yes

Eval Type: Routine done by local agency

Direction Distance

Elevation Site Database(s) EPA ID Number

ARCO FACILITY NO 6555 (Continued)

1006804989

EDR ID Number

Eval Notes: Not reported

Eval Division: Riverside County Department of Env Health

Eval Program: UST Eval Source: CERS,

Eval General Type: Compliance Evaluation Inspection

Eval Date: 06-11-2020

Violations Found: No

Eval Type: Routine done by local agency

Eval Notes: Annual Monitoring Cerrtification today. Titan Compliance Testing on

site for testing. Note: Pipe penetration on the 87 main, 5/6 and 11/12 showed visual deterioration. May need follow up/ replacement by next

SB989 testing or sooner as necessary.

Eval Division: Riverside County Department of Env Health

Eval Program: UST Eval Source: CERS,

Eval General Type: Other/Unknown Eval Date: 08-03-2017

Violations Found: No

Eval Type: Other, not routine, done by local agency

Eval Notes: Not reported

Eval Division: Riverside County Department of Env Health

Eval Program: HMRRP Eval Source: CERS,

Eval General Type: Other/Unknown Eval Date: 08-12-2019

Violations Found: No

Eval Type: Other, not routine, done by local agency

Eval Notes: Re-inspection following routine inspection on June 24, 2019. All

violations were observed to be corrected at the time of re-inspection.

Eval Division: Riverside County Department of Env Health

Eval Program: HMRRP Eval Source: CERS,

Eval General Type: Compliance Evaluation Inspection

Eval Date: 06-05-2017 Violations Found: Yes

Eval Type: Routine done by local agency

Eval Notes: Not reported

Eval Division: Riverside County Department of Env Health

Eval Program: HMRRP Eval Source: CERS,

Eval General Type: Compliance Evaluation Inspection

Eval Date: 06-19-2018

Violations Found: Yes

Eval Type: Routine done by local agency

Eval Notes: Extended time due to change of ownership.
Eval Division: Riverside County Department of Env Health

Eval Program: UST Eval Source: CERS,

Eval General Type: Other/Unknown
Eval Date: 07-19-2018
Violations Found: Yes

Distance

Elevation Site Database(s) EPA ID Number

ARCO FACILITY NO 6555 (Continued)

1006804989

EDR ID Number

Eval Type: Other, not routine, done by local agency

Eval Notes: Not reported

Eval Division: Riverside County Department of Env Health

Eval Program: HMRRP Eval Source: CERS,

Eval General Type: Other/Unknown
Eval Date: 02-07-2019
Violations Found: Yes

Eval Type: Other, not routine, done by local agency
Eval Notes: Deliver NOV for overfill inspection failure
Eval Division: Riverside County Department of Env Health

Eval Program: UST Eval Source: CERS,

Eval General Type: Compliance Evaluation Inspection

Eval Date: 06-02-2014 Violations Found: Yes

Eval Type: Routine done by local agency

Eval Notes: Not reported

Eval Division: Riverside County Department of Env Health

Eval Program: HMRRP Eval Source: CERS,

Eval General Type: Compliance Evaluation Inspection

Eval Date: 06-02-2014

Violations Found: Yes

Eval Type: Routine done by local agency

Eval Notes: Not reported

Eval Division: Riverside County Department of Env Health

Eval Program: UST Eval Source: CERS,

Eval General Type: Compliance Evaluation Inspection

Eval Date: 06-02-2015

Violations Found: No

Eval Type: Routine done by local agency

Eval Notes: Not reported

Eval Division: Riverside County Department of Env Health

Eval Program: UST Eval Source: CERS,

Eval General Type: Compliance Evaluation Inspection

Eval Date: 06-05-2017 Violations Found: Yes

Eval Type: Routine done by local agency

Eval Notes: Not reported

Eval Division: Riverside County Department of Env Health

Eval Program: HW Eval Source: CERS,

Eval General Type: Compliance Evaluation Inspection

Eval Date: 06-16-2021

Violations Found: No

Eval Type: Routine done by local agency

Eval Notes: Annual Monitoring Certification today. Titan Compliance Tesiting on

site to coduct testing, Note: Overfill conducted today. Please submit

Direction Distance

Elevation Site Database(s) EPA ID Number

ARCO FACILITY NO 6555 (Continued)

1006804989

EDR ID Number

passing results to this department.

Eval Division: Riverside County Department of Env Health

Eval Program: UST Eval Source: CERS,

Eval General Type: Other/Unknown
Eval Date: 06-23-2017

Violations Found: No

Eval Type: Other, not routine, done by local agency

Eval Notes: Retest

Eval Division: Riverside County Department of Env Health

Eval Program: UST Eval Source: CERS,

Eval General Type: Other/Unknown
Eval Date: 12-21-2018

Violations Found: Yes

Eval Type: Other, not routine, done by local agency
Eval Notes: Deliver NOV for failed overfill inspection
Eval Division: Riverside County Department of Env Health

Eval Program: UST Eval Source: CERS,

Eval General Type: Other/Unknown Eval Date: 01-08-2019

Violations Found: Yes

Eval Type: Other, not routine, done by local agency

Eval Notes: Reviewing overfill prevention inspection (Failed). NOV issued.

Eval Division: Riverside County Department of Env Health

Eval Program: UST Eval Source: CERS,

Eval General Type: Compliance Evaluation Inspection

Eval Date: 06-02-2014

Violations Found: No

Eval Type: Routine done by local agency

Eval Notes: Not reported

Eval Division: Riverside County Department of Env Health

Eval Program: HW Eval Source: CERS,

Eval General Type: Compliance Evaluation Inspection

Eval Date: 06-24-2019

Violations Found: Yes

Eval Type: Routine done by local agency

Eval Notes: Annual monitoring certification. Titans Compliance Testing on site for

testing. ICC Certified Service Technician: Jerson Vargas 8180000. NOTE: Observed liquid in the 91 turbine sump. Service technician removed liquid from the 91 turbine sump at the time of inspection.

Eval Division: Riverside County Department of Env Health

Eval Program: UST Eval Source: CERS,

Eval General Type: Compliance Evaluation Inspection

Eval Date: 06-24-2019 Violations Found: Yes

Eval Type: Routine done by local agency

Distance

Elevation Site Database(s) EPA ID Number

ARCO FACILITY NO 6555 (Continued)

1006804989

EDR ID Number

Eval Notes: Facility is a gasoline service station with a convenience store.

Hazardous materials on site include gasoline in underground storage

tanks, carbon dioxide, and car wash chemicals.

Eval Division: Riverside County Department of Env Health

Eval Program: HMRRP Eval Source: CERS,

Eval General Type: Compliance Evaluation Inspection

Eval Date: 06-24-2019 Violations Found: Yes

Eval Type: Routine done by local agency

Eval Notes: Facility is a gasoline service station with a convenience store.

Hazardous waste generated on site includes potentially hazardous UST test water, contaminated absorbent material, used gasoline filters, and fluorescent light bulbs. Manifest violations, use of a registered hauler and disposal at an authorized location is marked not applicable as the facility changed owners on October 1, 2017 and has not had a

recent hazardous waste pickup since the ownership change.

Eval Division: Riverside County Department of Env Health

Eval Program: HW Eval Source: CERS,

Eval General Type: Other/Unknown Eval Date: 08-03-2017

Violations Found: No

Eval Type: Other, not routine, done by local agency

Eval Notes: Not reported

Eval Division: Riverside County Department of Env Health

Eval Program: UST Eval Source: CERS,

Eval General Type: Other/Unknown
Eval Date: 08-03-2017
Violations Found: Yes

Eval Type: Other, not routine, done by local agency

Eval Notes: Not reported

Eval Division: Riverside County Department of Env Health

Eval Program: HW Eval Source: CERS,

Eval General Type: Other/Unknown Eval Date: 08-12-2019

Violations Found: No

Eval Type: Other, not routine, done by local agency

Eval Notes: Re-inspection following routine inspection on June 24, 2019. All

violations were observed to be corrected at the time of re-inspection.

Eval Division: Riverside County Department of Env Health

Eval Program: HW Eval Source: CERS,

Enforcement Action:

Site ID: 405155
Site Name: Sahaara Oil Inc.
Site Address: 23145 HEMLOCK AVE
Site City: MORENO VALLEY

 Site Zip:
 92557

 Enf Action Date:
 06-02-2014

MAP FINDINGS Map ID

Direction Distance

EDR ID Number Elevation Site Database(s) **EPA ID Number**

ARCO FACILITY NO 6555 (Continued)

1006804989

Enf Action Type: Notice of Violation (Unified Program)

Enf Action Description: Notice of Violation Issued by the Inspector at the Time of Inspection

Enf Action Notes: Not reported

Enf Action Division: Riverside County Department of Env Health

Enf Action Program: **HMRRP** CERS, Enf Action Source:

Site ID: 405155 Site Name: Sahaara Oil Inc. 23145 HEMLOCK AVE Site Address: Site City: MORENO VALLEY

Site Zip: 92557 Enf Action Date: 06-02-2014

Enf Action Type: Notice of Violation (Unified Program)

Enf Action Description: Notice of Violation Issued by the Inspector at the Time of Inspection

Enf Action Notes: Not reported

Enf Action Division: Riverside County Department of Env Health

Enf Action Program: UST Enf Action Source: CERS,

Coordinates:

Site ID: 405155 Facility Name: Sahaara Oil Inc.

Env Int Type Code: **HMBP** Program ID: 10325836 Coord Name: Not reported

Ref Point Type Desc: Center of a facility or station.,

Latitude: 33.942010 Longitude: -117.258850

Affiliation:

Affiliation Type Desc: **Document Preparer** Entity Name: TONY MANSOUR Not reported Entity Title: Affiliation Address: Not reported Affiliation City: Not reported Affiliation State: Not reported Affiliation Country: Not reported Affiliation Zip: Not reported

Affiliation Phone:

Affiliation Type Desc: Identification Signer TONY MANSOUR Entity Name: Entity Title: **ENVironmental Services**

Affiliation Address: Not reported Affiliation City: Not reported Affiliation State: Not reported Affiliation Country: Not reported Affiliation Zip: Not reported

Affiliation Phone:

Affiliation Type Desc: Parent Corporation AMPM #42552 Entity Name: Entity Title: Not reported Affiliation Address: Not reported Affiliation City: Not reported

Distance

Elevation Site Database(s) EPA ID Number

ARCO FACILITY NO 6555 (Continued)

1006804989

EDR ID Number

Affiliation State: Not reported Affiliation Country: Not reported Affiliation Zip: Not reported

Affiliation Phone:

Affiliation Type Desc: UST Property Owner Name Entity Name: Sahaara Properties LLC

Entity Title: Not reported

Affiliation Address: 1790 S SAN DIMAS AVE

Affiliation City: SAN DIMAS

Affiliation State: CA

Affiliation Country: United States
Affiliation Zip: 91773

Affiliation Phone: (909) 293-7588,

Affiliation Type Desc: Environmental Contact

Entity Name: Tony Mansour, TM Environmental

Entity Title: Not reported
Affiliation Address: 23145 Hemlock Ave
Affiliation City: Moreno Valley

Affiliation State: CA

Affiliation Country: Not reported Affiliation Zip: 92555
Affiliation Phone: ,

Affiliation Type Desc: Property Owner

Entity Name: Sahaara Properties LLC

Entity Title: Not reported
Affiliation Address: 683 Cliffside Drive
Affiliation City: San Dimas

Affiliation State: CA

Affiliation Country: United States
Affiliation Zip: 91773

Affiliation Phone: (909) 293-7588,

Affiliation Type Desc:

Entity Name:

Entity Title:

Affiliation Address:

Affiliation City:

Legal Owner

Sahaara Oil Inc.

Not reported

23145 Hemlock Ave

Moreno Valley

Affiliation State: CA

Affiliation Country: United States
Affiliation Zip: 92555

Affiliation Phone: (909) 293-7588,

Affiliation Type Desc: CUPA District

Entity Name: Riverside Cnty Env Health

Entity Title: Not reported

Affiliation Address: 4065 County Circle Drive, Room 104

Affiliation City: Riverside
Affiliation State: CA

Affiliation State: CA
Affiliation Country: Not reported
Affiliation Zip: 92503

Affiliation Phone: (951) 358-5055,

Affiliation Type Desc: Facility Mailing Address
Entity Name: Mailing Address

Direction Distance

Elevation Site Database(s) EPA ID Number

ARCO FACILITY NO 6555 (Continued)

1006804989

EDR ID Number

Entity Title: Not reported
Affiliation Address: 23145 Hemlock Ave
Affiliation City: Moreno Valley

Affiliation State: CA

Affiliation Country: Not reported Affiliation Zip: 92555
Affiliation Phone: ,

Allillation Priorie. ,

Affiliation Type Desc: Operator Entity Name: Sahaara Oil Inc. Entity Title: Not reported Affiliation Address: Not reported Affiliation City: Not reported Affiliation State: Not reported Affiliation Country: Not reported Affiliation Zip: Not reported Affiliation Phone: (626) 485-9769,

Affiliation Type Desc: **UST Tank Operator** Sahaara Oil Inc. **Entity Name:** Entity Title: Not reported Affiliation Address: 23145 Hemlock Ave Affiliation City: Moreno Valley Affiliation State: CS Affiliation Country: **United States** Affiliation Zip: 92557 Affiliation Phone: (951) 485-4849,

Affiliation Type Desc: UST Tank Owner
Entity Name: Sahaara Properties LLC

Entity Title: Not reported

Affiliation Address: 1790 S SAN DIMAS AVE

Affiliation City: SAN DIMAS

Affiliation State: CA

Affiliation Country: United States
Affiliation Zip: 91773

Affiliation Phone: (909) 293-7588,

Name: ARCO HEMLOCK

Address: 23145 HEMLOCK AVENUE
City,State,Zip: MORENO VALLEY, CA 92557

 Site ID:
 255362

 CERS ID:
 T0606539627

CERS Description: Leaking Underground Storage Tank Cleanup Site

Affiliation:

Affiliation Type Desc: Regional Board Caseworker

Entity Name: VALERIE JAHN-BULL - SANTA ANA RWQCB (REGION 8)

Entity Title: Not reported

Affiliation Address: 3737 MAIN STREET, SUITE 500

Affiliation City: RIVERSIDE

Affiliation State: CA

Affiliation Country: Not reported
Affiliation Zip: Not reported
Affiliation Phone: 9517824903,

Affiliation Type Desc: Local Agency Caseworker

MAP FINDINGS Map ID

Direction Distance

EDR ID Number Elevation Site Database(s) **EPA ID Number**

ARCO FACILITY NO 6555 (Continued)

1006804989

Entity Name: SHARON BOLTINGHOUSE - RIVERSIDE COUNTY LOP

Entity Title: Not reported

Affiliation Address: 3880 LEMON ST SUITE 200

Affiliation City: **RIVERSIDE**

Affiliation State: CA

Affiliation Country: Not reported Not reported Affiliation Zip: 9519558980, Affiliation Phone:

B15 **CERTIFIED TIRE-1648 RCRA NonGen / NLR** 1025871568 SSW 23135 HEMLOCK AVE CAL000444683

< 1/8 **MORENO VALLEY, CA 92557**

0.045 mi.

Site 1 of 4 in cluster B 239 ft. Relative: RCRA NonGen / NLR:

Lower Date Form Received by Agency: 20190322

CERTIFIED TIRE-1648 Handler Name: Actual:

23135 HEMLOCK AVE Handler Address: 1656 ft. Handler City, State, Zip: MORENO VALLEY, CA 92557

> EPA ID: CAL000444683 Contact Name: JOHN A HEISMAN Contact Address: 200 HOLLEDER PKWY Contact City, State, Zip: ROCHESTER, NY 14615

Contact Telephone: 585-784-3384 Contact Fax: 585-647-0963

JACK.HEISMAN@MONRO.COM Contact Email:

Contact Title: Not reported EPA Region: 09

Land Type: Not reported

Federal Waste Generator Description: Not a generator, verified

Not reported Non-Notifier: Biennial Report Cycle: Not reported Accessibility: Not reported Handler Activities Active Site Indicator: State District Owner: Not reported State District: Not reported

Mailing Address: 23135 HEMLOCK AVE Mailing City, State, Zip: MORENO VALLEY, CA 92557

Owner Name: MNRO HOLDINGS LLC C/O MONRO INC

Owner Type: Other

Operator Name: JOHN A HEISMAN

Operator Type: Other Short-Term Generator Activity: No Importer Activity: No Mixed Waste Generator: No Transporter Activity: No Transfer Facility Activity: No Recycler Activity with Storage: Yes Small Quantity On-Site Burner Exemption: No Smelting Melting and Refining Furnace Exemption: No **Underground Injection Control:** No Off-Site Waste Receipt: No Universal Waste Indicator: Yes Universal Waste Destination Facility: Yes Federal Universal Waste: No

Active Site Fed-Reg Treatment Storage and Disposal Facility: Not reported

MAP FINDINGS Map ID Direction

Distance

Elevation Site Database(s) **EPA ID Number**

CERTIFIED TIRE-1648 (Continued)

1025871568

EDR ID Number

Active Site Converter Treatment storage and Disposal Facility: Not reported Active Site State-Reg Treatment Storage and Disposal Facility: Not reported Active Site State-Reg Handler:

Federal Facility Indicator: Not reported

Hazardous Secondary Material Indicator:

Sub-Part K Indicator: Not reported

Commercial TSD Indicator: No

Treatment Storage and Disposal Type: Not reported 2018 GPRA Permit Baseline: Not on the Baseline 2018 GPRA Renewals Baseline: Not on the Baseline Permit Renewals Workload Universe: Not reported Permit Workload Universe: Not reported Permit Progress Universe: Not reported Post-Closure Workload Universe: Not reported Closure Workload Universe: Not reported

202 GPRA Corrective Action Baseline: No Corrective Action Workload Universe: No Subject to Corrective Action Universe: No Non-TSDFs Where RCRA CA has Been Imposed Universe: No TSDFs Potentially Subject to CA Under 3004 (u)/(v) Universe: No TSDFs Only Subject to CA under Discretionary Auth Universe: No

Corrective Action Priority Ranking: No NCAPS ranking

Environmental Control Indicator: No Institutional Control Indicator: No Human Exposure Controls Indicator: N/A Groundwater Controls Indicator: N/A

Operating TSDF Universe: Not reported Full Enforcement Universe: Not reported

Significant Non-Complier Universe: No Unaddressed Significant Non-Complier Universe: No Addressed Significant Non-Complier Universe: No Significant Non-Complier With a Compliance Schedule Universe: No

Financial Assurance Required: Not reported Handler Date of Last Change: 20190628 Recognized Trader-Importer: No Recognized Trader-Exporter: No Importer of Spent Lead Acid Batteries: No Exporter of Spent Lead Acid Batteries: No Recycler Activity Without Storage: No Manifest Broker: No Sub-Part P Indicator: No

Handler - Owner Operator:

Owner/Operator Indicator: Owner

MNRO HOLDINGS LLC C/O MONRO INC Owner/Operator Name:

Legal Status: Other Date Became Current: Not reported Date Ended Current: Not reported

Owner/Operator Address: 200 HOLLEDER PKWY Owner/Operator City, State, Zip: ROCHESTER, NY 14615

Owner/Operator Telephone: 585-784-3384 Owner/Operator Telephone Ext: Not reported Owner/Operator Fax: Not reported Owner/Operator Email: Not reported

Owner/Operator Indicator: Operator

MAP FINDINGS Map ID

Direction Distance

EDR ID Number Elevation Site Database(s) **EPA ID Number**

CERTIFIED TIRE-1648 (Continued)

1025871568

Owner/Operator Name: JOHN A HEISMAN

Legal Status: Other Date Became Current: Not reported Date Ended Current: Not reported

Owner/Operator Address: 200 HOLLEDER PKWY Owner/Operator City, State, Zip: ROCHESTER, NY 14615

Owner/Operator Telephone: 585-784-3384 Owner/Operator Telephone Ext: Not reported Owner/Operator Fax: Not reported Owner/Operator Email: Not reported

Historic Generators:

20190322 Receive Date:

Handler Name: **CERTIFIED TIRE-1648**

Federal Waste Generator Description: Not a generator, verified

Not reported State District Owner:

Large Quantity Handler of Universal Waste: No Recognized Trader Importer: No Recognized Trader Exporter: No Spent Lead Acid Battery Importer: No Spent Lead Acid Battery Exporter: Nο Current Record: Yes

Non Storage Recycler Activity: Not reported Electronic Manifest Broker: Not reported

List of NAICS Codes and Descriptions:

NAICS Code: 811111

NAICS Description: GENERAL AUTOMOTIVE REPAIR

Facility Has Received Notices of Violations:

Violations: No Violations Found

Evaluation Action Summary:

No Evaluations Found Evaluations:

B16 **SCHER TIRE NO 14** RCRA-SQG 1004675826 SSW 23135 HEMLOCK ST CAR000077511

< 1/8 **MORENO VALLEY, CA 92557**

0.045 mi.

Site 2 of 4 in cluster B 239 ft.

Relative: RCRA-SQG:

Lower Date Form Received by Agency: 20000710

SCHER TIRE NO 14 Handler Name: Actual:

23135 HEMLOCK ST 1656 ft. Handler Address:

Handler City, State, Zip: MORENO VALLEY, CA 92557

EPA ID: CAR000077511 Contact Name: SCOTT THORNTON Contact Address: 23135 HEMLOCK ST Contact City, State, Zip: MORENO VALLEY, CA 92557

Contact Telephone: 909-243-6424 Contact Fax: Not reported Contact Email: Not reported Contact Title: Not reported

EPA Region: 09

MAP FINDINGS Map ID Direction

Distance

EDR ID Number Elevation Site Database(s) **EPA ID Number**

SCHER TIRE NO 14 (Continued)

1004675826

Land Type: Private

Federal Waste Generator Description: **Small Quantity Generator**

Non-Notifier: Not reported Biennial Report Cycle: Not reported Accessibility: Not reported Active Site Indicator: Handler Activities State District Owner: Not reported State District: Not reported

23135 HEMLOCK ST Mailing Address: Mailing City, State, Zip: MORENO VALLEY, CA 92557

Owner Name: SCHER TIRE Owner Type: Private Operator Name: Not reported Operator Type: Not reported

Short-Term Generator Activity: No Importer Activity: No Mixed Waste Generator: No Transporter Activity: No Transfer Facility Activity: No Recycler Activity with Storage: No Small Quantity On-Site Burner Exemption: No Smelting Melting and Refining Furnace Exemption: No **Underground Injection Control:** No Off-Site Waste Receipt: No Universal Waste Indicator: No Universal Waste Destination Facility: Nο Federal Universal Waste: Nο

Active Site Fed-Reg Treatment Storage and Disposal Facility: Not reported Active Site Converter Treatment storage and Disposal Facility: Not reported Active Site State-Reg Treatment Storage and Disposal Facility: Not reported Active Site State-Reg Handler:

Federal Facility Indicator: Not reported

Hazardous Secondary Material Indicator: NN

Sub-Part K Indicator: Not reported Commercial TSD Indicator: No

Treatment Storage and Disposal Type: Not reported 2018 GPRA Permit Baseline: Not on the Baseline 2018 GPRA Renewals Baseline: Not on the Baseline Permit Renewals Workload Universe: Not reported Permit Workload Universe: Not reported Permit Progress Universe: Not reported Post-Closure Workload Universe: Not reported Closure Workload Universe: Not reported

202 GPRA Corrective Action Baseline: No Corrective Action Workload Universe: No Subject to Corrective Action Universe: No Non-TSDFs Where RCRA CA has Been Imposed Universe: No TSDFs Potentially Subject to CA Under 3004 (u)/(v) Universe: No TSDFs Only Subject to CA under Discretionary Auth Universe: No

Corrective Action Priority Ranking: No NCAPS ranking

Environmental Control Indicator: No Institutional Control Indicator: No Human Exposure Controls Indicator: N/A Groundwater Controls Indicator: N/A Operating TSDF Universe: Not reported Not reported Full Enforcement Universe:

Significant Non-Complier Universe: No

Distance EDR ID Number
Elevation Site EDR ID Number
Database(s) EPA ID Number

SCHER TIRE NO 14 (Continued)

Unaddressed Significant Non-Complier Universe: No Addressed Significant Non-Complier Universe: No Significant Non-Complier With a Compliance Schedule Universe: No

Financial Assurance Required:
Handler Date of Last Change:
Recognized Trader-Importer:
Recognized Trader-Exporter:
No
No

Recycler Activity Without Storage:

Manifest Broker:

Not reported

Not reported

Sub-Part P Indicator: No

Hazardous Waste Summary:

Waste Code: D039

Waste Description: TETRACHLOROETHYLENE

Handler - Owner Operator:

Owner/Operator Indicator: Owner Owner/Operator Name: SCHER TIRE Legal Status: Private Date Became Current: Not reported Date Ended Current: Not reported 3863 TYLER ST Owner/Operator Address: Owner/Operator City, State, Zip: RIVERSIDE, CA 92502 Owner/Operator Telephone: 909-243-6424

Owner/Operator Telephone: 909-243-642
Owner/Operator Telephone Ext: Not reported
Owner/Operator Fax: Not reported
Owner/Operator Email: Not reported

Historic Generators:

Receive Date: 20000710

Handler Name: SCHER TIRE NO 14

Federal Waste Generator Description: Small Quantity Generator

State District Owner: Not reported

Large Quantity Handler of Universal Waste: No Recognized Trader Importer: No Recognized Trader Exporter: No Spent Lead Acid Battery Importer: No Spent Lead Acid Battery Exporter: No Current Record: Yes

Non Storage Recycler Activity: Not reported Electronic Manifest Broker: Not reported

List of NAICS Codes and Descriptions:

NAICS Codes: No NAICS Codes Found

Facility Has Received Notices of Violations:

Violations: No Violations Found

Evaluation Action Summary:

Evaluations: No Evaluations Found

1004675826

Direction Distance

EDR ID Number Elevation Site **EPA ID Number** Database(s)

B17 TIRE CHOICE CERS HAZ WASTE \$124400832

SSW 23135 HEMLOCK AVE **HAZNET** N/A **CERS**

< 1/8 **MORENO VALLEY, CA 92557**

0.045 mi. 239 ft. Site 3 of 4 in cluster B

Relative: **CERS HAZ WASTE:**

Lower TIRE CHOICE Name:

23135 HEMLOCK AVE Address: Actual: City,State,Zip: MORENO VALLEY, CA 92557 1656 ft.

Site ID: 17842 CERS ID: 10318774

CERS Description: Hazardous Waste Generator

HAZNET:

SCHER TIRE INC. / SCHER TIRE #14 Name:

23135 HEMLOCK AVE Address:

Address 2: Not reported

City,State,Zip: MORENO VALLEY, CA 925578042

Contact: **RUSSELL SAMMONS**

Telephone: 9513433100 Mailing Name: Not reported Mailing Address: 3863 TYLER ST

Year: 2013

CAR000077511 Gepaid: TSD EPA ID: CAT000613927

CA Waste Code: 134 - Aqueous solution with total organic residues less than 10

Disposal Method: H141 - Storage, Bulking, And/Or Transfer Off Site--No

Treatment/Reovery (H010-H129) Or (H131-H135)

Tons: 0.105

Year: 2012

Gepaid: CAR000077511 TSD EPA ID: NVT330010000

CA Waste Code: 352 - Other organic solids

Disposal Method: H132 - Landfill Or Surface Impoundment That Will Be Closed As

Landfill(To Include On-Site Treatment And/Or Stabilization)

Tons: 0.2625

2012 Year:

CAR000077511 Gepaid: TSD EPA ID: CAT000613927

CA Waste Code: 134 - Aqueous solution with total organic residues less than 10

Disposal Method: H141 - Storage, Bulking, And/Or Transfer Off Site--No

Treatment/Reovery (H010-H129) Or (H131-H135)

Tons: 0.294

2012 Year:

Gepaid: CAR000077511 TSD EPA ID: CAT000613893

CA Waste Code: 342 - Organic liquids with metals (Alkaline solution (pH >= 12.5) with

Disposal Method: H141 - Storage, Bulking, And/Or Transfer Off Site--No

Treatment/Reovery (H010-H129) Or (H131-H135)

Tons: 0.834 **HWTS**

Direction Distance

EDR ID Number Elevation Site Database(s) **EPA ID Number**

TIRE CHOICE (Continued) S124400832

Year: 2012

CAR000077511 Gepaid: TSD EPA ID: CAT000613927

CA Waste Code:

Disposal Method: H141 - Storage, Bulking, And/Or Transfer Off Site--No

Treatment/Reovery (H010-H129) Or (H131-H135)

Tons: Not reported

2011 Year:

Gepaid: CAR000077511 TSD EPA ID: CAT000613927

CA Waste Code: 134 - Aqueous solution with total organic residues less than 10

Disposal Method: H141 - Storage, Bulking, And/Or Transfer Off Site--No

Treatment/Reovery (H010-H129) Or (H131-H135)

Tons: 0.3738

Year: 2011

Gepaid: CAR000077511 TSD EPA ID: NVT330010000

CA Waste Code: 352 - Other organic solids

Disposal Method: H132 - Landfill Or Surface Impoundment That Will Be Closed As

Landfill(To Include On-Site Treatment And/Or Stabilization)

Tons: 0.24

Year: 2010

Gepaid: CAR000077511 TSD EPA ID: CAT000613927

CA Waste Code: 134 - Aqueous solution with total organic residues less than 10

H141 - Storage, Bulking, And/Or Transfer Off Site--No Disposal Method:

Treatment/Reovery (H010-H129) Or (H131-H135)

Tons:

2010 Year:

CAR000077511 Gepaid: TSD EPA ID: NVT330010000

CA Waste Code: 352 - Other organic solids

H132 - Landfill Or Surface Impoundment That Will Be Closed As Disposal Method:

Landfill(To Include On-Site Treatment And/Or Stabilization)

Tons: 0.85

Year: 2010

Gepaid: CAR000077511 TSD EPA ID: TXD077603371

CA Waste Code: 221 - Waste oil and mixed oil

Disposal Method: H061 - Fuel Blending Prior To Energy Recovery At Another Site

Tons:

Click this hyperlink while viewing on your computer to access 16 additional CA HAZNET: record(s) in the EDR Site Report.

Additional Info:

Year: 2000

Gen EPA ID: CAR000077511

Direction Distance

Elevation Site Database(s) EPA ID Number

TIRE CHOICE (Continued) S124400832

Shipment Date: 20001215 2/1/2001 0:00:00 Creation Date: Receipt Date: 20001215 Manifest ID: 20381005 Trans EPA ID: SCR000075150 Trans Name: Not reported Trans 2 EPA ID: Not reported Trans 2 Name: Not reported TSDF EPA ID: CAT000613927 Trans Name: Not reported TSDF Alt EPA ID: Not reported TSDF Alt Name: Not reported

Waste Code Description: 134 - Aqueous solution with <10% total organic residues

RCRA Code: D039

Meth Code: H01 - Transfer Station

Quantity Tons:0.0168Waste Quantity:4Quantity Unit:G

Additional Code 1: Not reported Additional Code 2: Not reported Additional Code 3: Not reported Additional Code 4: Not reported Additional Code 5: Not reported

Shipment Date: 20001215 Creation Date: 2/1/2001 0:00:00 Receipt Date: 20001215 Manifest ID: 20382605 Trans EPA ID: SCR000075150 Trans Name: Not reported Trans 2 EPA ID: Not reported Trans 2 Name: Not reported TSDF EPA ID: CAT000613927 Trans Name: Not reported TSDF Alt EPA ID: Not reported TSDF Alt Name: Not reported

Waste Code Description: 134 - Aqueous solution with <10% total organic residues

RCRA Code: D039

Meth Code: H01 - Transfer Station

Quantity Tons:0.0756Waste Quantity:18Quantity Unit:G

Additional Code 1: Not reported Additional Code 2: Not reported Additional Code 3: Not reported Additional Code 4: Not reported Additional Code 5: Not reported

Shipment Date: 20001115 Creation Date: 1/9/2001 0:00:00 Receipt Date: 20001115 Manifest ID: 20286608 SCR000075150 Trans EPA ID: Trans Name: Not reported Trans 2 EPA ID: Not reported Not reported Trans 2 Name: TSDF EPA ID: CAT000613927

EDR ID Number

Direction Distance

EDR ID Number Elevation Site Database(s) **EPA ID Number**

TIRE CHOICE (Continued) S124400832

Trans Name: Not reported Not reported TSDF Alt EPA ID: Not reported TSDF Alt Name:

Waste Code Description: 134 - Aqueous solution with <10% total organic residues

RCRA Code: D039

H01 - Transfer Station Meth Code:

Quantity Tons: 0.0966 Waste Quantity: 23 Quantity Unit: G

Additional Code 1: Not reported Additional Code 2: Not reported Additional Code 3: Not reported Additional Code 4: Not reported Additional Code 5: Not reported

Shipment Date: 20001024 Creation Date: 1/9/2001 0:00:00 Receipt Date: 20001024 Manifest ID: 20036144 SCR000075150 Trans EPA ID: Trans Name: Not reported Trans 2 EPA ID: Not reported Trans 2 Name: Not reported TSDF EPA ID: CAT000613927 Trans Name: Not reported TSDF Alt EPA ID: Not reported TSDF Alt Name: Not reported

Waste Code Description: 134 - Aqueous solution with <10% total organic residues

RCRA Code: D039

Meth Code: H01 - Transfer Station

0.0168 Quantity Tons: Waste Quantity: Quantity Unit: G

Additional Code 1: Not reported Additional Code 2: Not reported Additional Code 3: Not reported Additional Code 4: Not reported Additional Code 5: Not reported

Shipment Date: 20000920

Creation Date: 12/8/2000 0:00:00

Receipt Date: 20000920 Manifest ID: 20023415 SCR000075150 Trans EPA ID: Trans Name: Not reported Trans 2 EPA ID: Not reported Trans 2 Name: Not reported CAT000613927 TSDF EPA ID: Trans Name: Not reported TSDF Alt EPA ID: Not reported TSDF Alt Name: Not reported

Waste Code Description: 134 - Aqueous solution with <10% total organic residues

D039 RCRA Code:

H01 - Transfer Station Meth Code:

Quantity Tons: 0.105 25 Waste Quantity: Quantity Unit: G

Direction Distance

EDR ID Number Elevation Site Database(s) **EPA ID Number**

TIRE CHOICE (Continued) S124400832

Additional Code 1: Not reported Additional Code 2: Not reported Additional Code 3: Not reported Additional Code 4: Not reported Additional Code 5: Not reported

Additional Info:

2003 Year:

Gen EPA ID: CAR000077511

Shipment Date: 20031209

Creation Date: 8/24/2004 10:00:04

Receipt Date: 20031210 Manifest ID: 22956719 Trans EPA ID: TXR000050930

Trans Name: SAFETY-KLEEN SYSTEMS INC

Trans 2 EPA ID: Not reported Trans 2 Name: Not reported TSDF EPA ID: CAT000613927

SAFETY-KLEEN SYSTEMS INC Trans Name:

TSDF Alt EPA ID: CAT000613927 TSDF Alt Name: Not reported

Waste Code Description: 134 - Aqueous solution with <10% total organic residues

RCRA Code: Not reported

H01 - Transfer Station Meth Code:

Quantity Tons: 0.063 Waste Quantity: 15 Quantity Unit: G

Additional Code 1: Not reported Additional Code 2: Not reported Additional Code 3: Not reported Additional Code 4: Not reported Additional Code 5: Not reported

20031204 Shipment Date:

Creation Date: 7/30/2004 18:31:14

Receipt Date: 20031212 Manifest ID: 22610507 Trans EPA ID: CAD982413262

Trans Name: **EVERGREEN ENVIRONMENTAL SERVICES**

Trans 2 EPA ID: Not reported Trans 2 Name: Not reported TSDF EPA ID: CAD028409019 **CROSBY & OVERTON** Trans Name: TSDF Alt EPA ID: CAD028409019 TSDF Alt Name: Not reported

Waste Code Description: 343 - Unspecified organic liquid mixture

RCRA Code: Not reported

H01 - Transfer Station Meth Code:

Quantity Tons: 0.187 Waste Quantity: 55 Quantity Unit:

Additional Code 1: Not reported Additional Code 2: Not reported Additional Code 3: Not reported Additional Code 4: Not reported Additional Code 5: Not reported

Direction Distance

Elevation Site Database(s) EPA ID Number

TIRE CHOICE (Continued) S124400832

 Shipment Date:
 20031115

 Creation Date:
 8/5/2004 10:07:02

 Receipt Date:
 20031115

 Manifest ID:
 23303525

 Trans EPA ID:
 TXR000050930

Trans Name: SAFETY-KLEEN SYSTEMS INC

Trans 2 EPA ID:
Not reported
Trans 2 Name:
Not reported
TSDF EPA ID:
CAT000613927

Trans Name: SAFETY-KLEEN SYSTEMS INC

TSDF Alt EPA ID: CAT000613927
TSDF Alt Name: Not reported

Waste Code Description: 134 - Aqueous solution with <10% total organic residues

RCRA Code: Not reported

Meth Code: H01 - Transfer Station

Quantity Tons:0.0504Waste Quantity:12Quantity Unit:G

Additional Code 1: Not reported
Additional Code 2: Not reported
Additional Code 3: Not reported
Additional Code 4: Not reported
Additional Code 5: Not reported

 Shipment Date:
 20031115

 Creation Date:
 8/5/2004 10:07:02

 Receipt Date:
 20031115

 Manifest ID:
 23303525

 Trans EPA ID:
 TXR000050930

Trans Name: SAFETY-KLEEN SYSTEMS INC

Trans 2 EPA ID:
Not reported
Trans 2 Name:
Not reported
TSDF EPA ID:
CAT000613927

Trans Name: SAFETY-KLEEN SYSTEMS INC

TSDF Alt EPA ID: CAT000613927
TSDF Alt Name: Not reported

Waste Code Description: 134 - Aqueous solution with <10% total organic residues

RCRA Code: D039

Meth Code: H01 - Transfer Station

Quantity Tons:0.0168Waste Quantity:4Quantity Unit:G

Additional Code 1: Not reported
Additional Code 2: Not reported
Additional Code 3: Not reported
Additional Code 4: Not reported
Additional Code 5: Not reported

 Shipment Date:
 20031024

 Creation Date:
 8/3/2004 15:03:33

 Receipt Date:
 20031024

 Manifest ID:
 22525369

 Trans EPA ID:
 TXR000050930

Trans Name: SAFETY-KLEEN SYSTEMS INC

Trans 2 EPA ID: Not reported
Trans 2 Name: Not reported
TSDF EPA ID: CAT000613927

EDR ID Number

Direction Distance

EDR ID Number Elevation Site Database(s) **EPA ID Number**

TIRE CHOICE (Continued) S124400832

Trans Name: SAFETY-KLEEN SYSTEMS INC

TSDF Alt EPA ID: CAT000613927 TSDF Alt Name: Not reported

Waste Code Description: 134 - Aqueous solution with <10% total organic residues

RCRA Code: Not reported

Meth Code: H01 - Transfer Station

Quantity Tons: 0.063 Waste Quantity: 15 Quantity Unit: G

Additional Code 1: Not reported Additional Code 2: Not reported Additional Code 3: Not reported Additional Code 4: Not reported Additional Code 5: Not reported

Shipment Date: 20030923

7/13/2004 10:48:19 Creation Date:

Receipt Date: 20030923 Manifest ID: 22518093 TXR000050930 Trans EPA ID:

Trans Name: SAFETY-KLEEN SYSTEMS INC

Trans 2 EPA ID: Not reported Trans 2 Name: Not reported TSDF EPA ID: CAT000613927

SAFETY-KLEEN SYSTEMS INC Trans Name:

TSDF Alt EPA ID: CAT000613927 TSDF Alt Name: Not reported

Waste Code Description: 134 - Aqueous solution with <10% total organic residues

RCRA Code: D039

Meth Code: H01 - Transfer Station

0.0168 Quantity Tons: Waste Quantity: Quantity Unit: G

Additional Code 1: Not reported Additional Code 2: Not reported Additional Code 3: Not reported Additional Code 4: Not reported Additional Code 5: Not reported

Shipment Date: 20030923

Creation Date: 7/13/2004 10:48:19

Receipt Date: 20030923 Manifest ID: 22518093 Trans EPA ID: TXR000050930

Trans Name: SAFETY-KLEEN SYSTEMS INC

Trans 2 EPA ID: Not reported Trans 2 Name: Not reported TSDF EPA ID: CAT000613927

Trans Name: SAFETY-KLEEN SYSTEMS INC

TSDF Alt EPA ID: CAT000613927 TSDF Alt Name: Not reported

Waste Code Description: 134 - Aqueous solution with <10% total organic residues

RCRA Code: Not reported

H01 - Transfer Station Meth Code:

Quantity Tons: 0.063 15 Waste Quantity: Quantity Unit: G

Direction Distance Elevation

tance EDR ID Number vation Site Database(s) EPA ID Number

TIRE CHOICE (Continued)

S124400832

Additional Code 1: Not reported Additional Code 2: Not reported Additional Code 3: Not reported Additional Code 4: Not reported Additional Code 5: Not reported

Shipment Date: 20030826 Creation Date: 7/29/2004 7:43:54 Receipt Date: 20030826 Manifest ID: 22512066 TXR000050930 Trans EPA ID: Trans Name: Not reported Trans 2 EPA ID: Not reported Trans 2 Name: Not reported CAT000613927 TSDF EPA ID: Trans Name: Not reported TSDF Alt EPA ID: CAT000613927 TSDF Alt Name: Not reported

Waste Code Description: 134 - Aqueous solution with <10% total organic residues

RCRA Code: Not reported

Meth Code: H01 - Transfer Station

Quantity Tons: 0.063
Waste Quantity: 15
Quantity Unit: G

Additional Code 1: Not reported Additional Code 2: Not reported Additional Code 3: Not reported Additional Code 4: Not reported Additional Code 5: Not reported Not reported

Shipment Date: 20030811

Creation Date: 7/26/2004 18:31:36

Receipt Date: 20030814 Manifest ID: 22683452 Trans EPA ID: CAD981427669 Trans Name: Not reported Trans 2 EPA ID: Not reported Trans 2 Name: Not reported CAD008302903 TSDF EPA ID: Trans Name: Not reported CAD008302903 TSDF Alt EPA ID: TSDF Alt Name: Not reported

Waste Code Description: 214 - Unspecified solvent mixture

RCRA Code: D001

Meth Code: R01 - Recycler

Quantity Tons:0.09Waste Quantity:25Quantity Unit:G

Additional Code 1: Not reported Additional Code 2: Not reported Additional Code 3: Not reported Additional Code 4: Not reported Additional Code 5: Not reported

Shipment Date: 20030731

Creation Date: 7/23/2004 13:22:40

Receipt Date: 20030731

Direction Distance

EDR ID Number Elevation Site Database(s) **EPA ID Number**

TIRE CHOICE (Continued) S124400832

Manifest ID: 22879141 TXR000050930 Trans EPA ID: Trans Name: Not reported Trans 2 EPA ID: Not reported Trans 2 Name: Not reported TSDF EPA ID: CAT000613927 Not reported Trans Name: CAT000613927 TSDF Alt EPA ID: TSDF Alt Name: Not reported

Waste Code Description: 134 - Aqueous solution with <10% total organic residues

RCRA Code: Not reported

Meth Code: H01 - Transfer Station

Quantity Tons: 0.084 Waste Quantity: 20 Quantity Unit:

Additional Code 1: Not reported Additional Code 2: Not reported Additional Code 3: Not reported Additional Code 4: Not reported Additional Code 5: Not reported

Additional Info:

Year: 2011

Gen EPA ID: CAR000077511

Shipment Date: 20111019

Creation Date: 4/11/2012 20:30:30 Receipt Date: 20111019

Manifest ID: 002707899SKS Trans EPA ID: TXR000050930

Trans Name: SAFETY-KLEEN SYSTEMS INC

Trans 2 EPA ID: Not reported Trans 2 Name: Not reported TSDF EPA ID: CAT000613927

SAFETY-KLEEN SYSTEMS INC Trans Name:

TSDF Alt EPA ID: Not reported TSDF Alt Name: Not reported

Waste Code Description: 134 - Aqueous solution with <10% total organic residues

RCRA Code: Not reported

H141 - Storage, Bulking, And/Or Transfer Off Site--No Meth Code:

Treatment/Reovery (H010-H129) Or (H131-H135)

Quantity Tons: 0.084 Waste Quantity: 20 Quantity Unit: G

Additional Code 1: Not reported Additional Code 2: Not reported Additional Code 3: Not reported Additional Code 4: Not reported Additional Code 5: Not reported

Shipment Date: 20110822 Creation Date: 2/9/2012 20:30:13 Receipt Date: 20110822 Manifest ID: 002855081SKS Trans EPA ID: TXR000050930

Trans Name: SAFETY-KLEEN SYSTEMS INC

Trans 2 EPA ID: Not reported

Direction Distance

EDR ID Number Elevation Site Database(s) **EPA ID Number**

TIRE CHOICE (Continued) S124400832

Trans 2 Name: Not reported CAT000613927 TSDF EPA ID:

Trans Name: SAFETY-KLEEN SYSTEMS INC

TSDF Alt EPA ID: Not reported TSDF Alt Name: Not reported

134 - Aqueous solution with <10% total organic residues Waste Code Description:

RCRA Code: Not reported

Meth Code: H141 - Storage, Bulking, And/Or Transfer Off Site--No

Treatment/Reovery (H010-H129) Or (H131-H135)

Quantity Tons: 0.084 Waste Quantity: 20 Quantity Unit: G

Additional Code 1: Not reported Additional Code 2: Not reported Additional Code 3: Not reported Additional Code 4: Not reported Additional Code 5: Not reported

Shipment Date: 20110822

2/9/2012 20:30:13 Creation Date: Receipt Date: 20110822 Manifest ID: 002855081SKS Trans EPA ID: TXR000050930

Trans Name: SAFETY-KLEEN SYSTEMS INC

Trans 2 EPA ID: Not reported Trans 2 Name: Not reported TSDF EPA ID: CAT000613927

Trans Name: SAFETY-KLEEN SYSTEMS INC

TSDF Alt EPA ID: Not reported TSDF Alt Name: Not reported

134 - Aqueous solution with <10% total organic residues Waste Code Description:

RCRA Code:

Meth Code: H141 - Storage, Bulking, And/Or Transfer Off Site--No

Treatment/Reovery (H010-H129) Or (H131-H135)

Quantity Tons: Not reported Waste Quantity: Not reported

Quantity Unit:

Additional Code 1: Not reported Additional Code 2: Not reported Additional Code 3: Not reported Additional Code 4: Not reported Additional Code 5: Not reported

Shipment Date: 20110822

Creation Date: 2/9/2012 20:30:13 Receipt Date: 20110829 Manifest ID: 002809215SKS Trans EPA ID: TXR000050930

Trans Name: SAFETY-KLEEN SYSTEMS INC

Trans 2 EPA ID: OKD981588791 Trans 2 Name: TRIAD TRANSPORT TSDF EPA ID: NVT330010000 US ECOLOGY NEVADA Trans Name:

TSDF Alt EPA ID: Not reported TSDF Alt Name: Not reported

352 - Other organic solids Waste Code Description:

RCRA Code: Not reported

Direction Distance

EDR ID Number Elevation Site Database(s) **EPA ID Number**

TIRE CHOICE (Continued) S124400832

Meth Code: H132 - Landfill Or Surface Impoundment That Will Be Closed As

Landfill(To Include On-Site Treatment And/Or Stabilization)

Quantity Tons: 0.03 Waste Quantity: 60 Quantity Unit:

Additional Code 1: Not reported Additional Code 2: Not reported Additional Code 3: Not reported Additional Code 4: Not reported Additional Code 5: Not reported

Shipment Date: 20110517

Creation Date: 11/12/2011 18:30:22

Receipt Date: 20110524 Manifest ID: 002596976SKS Trans EPA ID: TXR000050930

Trans Name: SAFETY-KLEEN SYSTEMS INC

Trans 2 EPA ID: OKD981588791 Trans 2 Name: TRIAD TRANSPORT TSDF EPA ID: NVT330010000 Trans Name: **US ECOLOGY NEVADA**

TSDF Alt EPA ID: Not reported TSDF Alt Name: Not reported Waste Code Description: 352 - Other organic solids

RCRA Code: Not reported

H132 - Landfill Or Surface Impoundment That Will Be Closed As Meth Code:

Landfill(To Include On-Site Treatment And/Or Stabilization)

Quantity Tons: 0.03 Waste Quantity: 60 Quantity Unit:

Additional Code 1: Not reported Additional Code 2: Not reported Additional Code 3: Not reported Additional Code 4: Not reported Additional Code 5: Not reported

Shipment Date: 20110512

Creation Date: 10/19/2011 18:30:52

Receipt Date: 20110512 Manifest ID: 003610895FLE Trans EPA ID: TXR000050930

Trans Name: SAFETY-KLEEN SYSTEMS INC

Trans 2 EPA ID: Not reported Trans 2 Name: Not reported TSDF EPA ID: CAT000613927

Trans Name: SAFETY-KLEEN SYSTEMS INC

TSDF Alt EPA ID: Not reported TSDF Alt Name: Not reported

Waste Code Description: 134 - Aqueous solution with <10% total organic residues

RCRA Code: D039

H141 - Storage, Bulking, And/Or Transfer Off Site--No Meth Code:

Treatment/Reovery (H010-H129) Or (H131-H135)

Quantity Tons: 0.0168 Waste Quantity: Quantity Unit: G

Additional Code 1: Not reported Additional Code 2: Not reported

Direction Distance

EDR ID Number Elevation Site Database(s) **EPA ID Number**

TIRE CHOICE (Continued) S124400832

Additional Code 3: Not reported Additional Code 4: Not reported Additional Code 5: Not reported

Shipment Date: 20110512

Creation Date: 10/19/2011 18:30:52

Receipt Date: 20110512 Manifest ID: 003610895FLE Trans EPA ID: TXR000050930

Trans Name: SAFETY-KLEEN SYSTEMS INC

Trans 2 EPA ID: Not reported Trans 2 Name: Not reported CAT000613927 TSDF EPA ID:

Trans Name: SAFETY-KLEEN SYSTEMS INC

TSDF Alt EPA ID: Not reported TSDF Alt Name: Not reported

Waste Code Description: 134 - Aqueous solution with <10% total organic residues

RCRA Code: Not reported

Meth Code: H141 - Storage, Bulking, And/Or Transfer Off Site--No

Treatment/Reovery (H010-H129) Or (H131-H135)

Quantity Tons: 0.084 Waste Quantity: 20 Quantity Unit: G

Additional Code 1: Not reported Additional Code 2: Not reported Additional Code 3: Not reported Additional Code 4: Not reported Additional Code 5: Not reported

Shipment Date: 20110201

Creation Date: 8/25/2011 18:30:27

Receipt Date: 20110214 Manifest ID: 003799512FLE Trans EPA ID: TXR000050930

SAFETY-KLEEN SYSTEMS INC Trans Name:

Trans 2 EPA ID: OKD981588791 Trans 2 Name: TRIAD TRANSPORT TSDF EPA ID: NVT330010000 **US ECOLOGY NEVADA** Trans Name:

TSDF Alt EPA ID: Not reported TSDF Alt Name: Not reported

Waste Code Description: 352 - Other organic solids

RCRA Code: Not reported

Meth Code: H132 - Landfill Or Surface Impoundment That Will Be Closed As

Landfill(To Include On-Site Treatment And/Or Stabilization)

Quantity Tons: 0.18 Waste Quantity: 360 Quantity Unit:

Additional Code 1: Not reported Additional Code 2: Not reported Additional Code 3: Not reported Additional Code 4: Not reported Additional Code 5: Not reported

Shipment Date: 20110105

Creation Date: 5/27/2011 18:30:13

Receipt Date: 20110105

Direction Distance

EDR ID Number Elevation Site Database(s) **EPA ID Number**

TIRE CHOICE (Continued) S124400832

Manifest ID: 003628814FLE TXR000050930 Trans EPA ID:

Trans Name: SAFETY-KLEEN SYSTEMS INC

Trans 2 EPA ID: Not reported Trans 2 Name: Not reported CAT000613927 TSDF EPA ID:

SAFETY-KLEEN SYSTEMS INC Trans Name:

TSDF Alt EPA ID: Not reported TSDF Alt Name: Not reported

Waste Code Description: 134 - Aqueous solution with <10% total organic residues

RCRA Code: Not reported

H141 - Storage, Bulking, And/Or Transfer Off Site--No Meth Code:

Treatment/Reovery (H010-H129) Or (H131-H135)

Quantity Tons: Waste Quantity: 20 Quantity Unit: G

Additional Code 1: Not reported Additional Code 2: Not reported Additional Code 3: Not reported Additional Code 4: Not reported Additional Code 5: Not reported

Shipment Date: 20110105

Creation Date: 5/27/2011 18:30:13

Receipt Date: 20110105 Manifest ID: 003628814FLE Trans EPA ID: TXR000050930

Trans Name: SAFETY-KLEEN SYSTEMS INC

Trans 2 EPA ID: Not reported Trans 2 Name: Not reported TSDF EPA ID: CAT000613927

SAFETY-KLEEN SYSTEMS INC Trans Name:

TSDF Alt EPA ID: Not reported TSDF Alt Name: Not reported

134 - Aqueous solution with <10% total organic residues Waste Code Description:

RCRA Code: D039

Meth Code: H141 - Storage, Bulking, And/Or Transfer Off Site--No

Treatment/Reovery (H010-H129) Or (H131-H135)

Quantity Tons: 0.021 Waste Quantity: 5 Quantity Unit: G

Additional Code 1: Not reported Additional Code 2: Not reported Not reported Additional Code 3: Additional Code 4: Not reported Additional Code 5: Not reported

Additional Info:

2004 Year:

Gen EPA ID: CAR000077511

Shipment Date: 20040910

Creation Date: 12/28/2004 14:46:39

Receipt Date: 20040910 Manifest ID: 23710578 Trans EPA ID: TXR000050930

SAFETY-KLEEN SYSTEMS INC Trans Name:

Direction Distance

EDR ID Number Elevation Site Database(s) **EPA ID Number**

TIRE CHOICE (Continued) S124400832

Trans 2 EPA ID: Not reported Not reported Trans 2 Name: TSDF EPA ID: CAT000613927

SAFETY-KLEEN SYSTEMS INC Trans Name:

TSDF Alt EPA ID: CAT000613927 TSDF Alt Name: Not reported

134 - Aqueous solution with <10% total organic residues Waste Code Description:

RCRA Code: Not reported

Meth Code: H01 - Transfer Station

Quantity Tons: 0.063 Waste Quantity: 15 Quantity Unit: G

Additional Code 1: Not reported Additional Code 2: Not reported Additional Code 3: Not reported Additional Code 4: Not reported Additional Code 5: Not reported

Shipment Date: 20040812

11/5/2004 18:32:00 Creation Date:

Receipt Date: 20040812 Manifest ID: 23514274 Trans EPA ID: TXR000050930

Trans Name: SAFETY-KLEEN SYSTEMS INC

Not reported Trans 2 EPA ID: Trans 2 Name: Not reported TSDF EPA ID: CAT000613927

Trans Name: SAFETY-KLEEN SYSTEMS INC

TSDF Alt EPA ID: CAT000613927 TSDF Alt Name: Not reported

134 - Aqueous solution with <10% total organic residues Waste Code Description:

RCRA Code: Not reported

Meth Code: H01 - Transfer Station

Quantity Tons: 0.063 Waste Quantity: 15 Quantity Unit:

Additional Code 1: Not reported Additional Code 2: Not reported Additional Code 3: Not reported Additional Code 4: Not reported Additional Code 5: Not reported

Shipment Date: 20040812

Creation Date: 11/5/2004 18:32:00

Receipt Date: 20040812 Manifest ID: 23514274 Trans EPA ID: TXR000050930

Trans Name: SAFETY-KLEEN SYSTEMS INC

Trans 2 EPA ID: Not reported Trans 2 Name: Not reported TSDF EPA ID: CAT000613927

Trans Name: SAFETY-KLEEN SYSTEMS INC

CAT000613927 TSDF Alt EPA ID: TSDF Alt Name: Not reported

Waste Code Description: 134 - Aqueous solution with <10% total organic residues

RCRA Code: D039

Meth Code: H01 - Transfer Station

Direction Distance

EDR ID Number Elevation Site Database(s) **EPA ID Number**

TIRE CHOICE (Continued) S124400832

Quantity Tons: 0.0168 Waste Quantity: Quantity Unit: G

Additional Code 1: Not reported Additional Code 2: Not reported Not reported Additional Code 3: Additional Code 4: Not reported Additional Code 5: Not reported

Shipment Date: 20040714 Creation Date: 11/1/2004 9:00:46 Receipt Date: 20040714 Manifest ID: 23512346 Trans EPA ID: TXR000050930

Trans Name: SAFETY-KLEEN SYSTEMS INC

Trans 2 EPA ID: Not reported Trans 2 Name: Not reported TSDF EPA ID: CAT000613927

Trans Name: SAFETY-KLEEN SYSTEMS INC

TSDF Alt EPA ID: CAT000613927 TSDF Alt Name: Not reported

Waste Code Description: 134 - Aqueous solution with <10% total organic residues

RCRA Code: Not reported

Meth Code: H01 - Transfer Station

Quantity Tons: 0.063 Waste Quantity: 15 Quantity Unit: G

Additional Code 1: Not reported Additional Code 2: Not reported Additional Code 3: Not reported Additional Code 4: Not reported Additional Code 5: Not reported

Shipment Date: 20040617

10/15/2004 15:16:06 Creation Date:

Receipt Date: 20040618 Manifest ID: 23505762 Trans EPA ID: TXR000050930

SAFETY-KLEEN SYSTEMS INC Trans Name:

Trans 2 EPA ID: Not reported Trans 2 Name: Not reported TSDF EPA ID: CAT000613927

Trans Name: SAFETY-KLEEN SYSTEMS INC

TSDF Alt EPA ID: CAT000613927 TSDF Alt Name: Not reported

Waste Code Description: 134 - Aqueous solution with <10% total organic residues

Not reported

RCRA Code:

Meth Code: H01 - Transfer Station

Quantity Tons: Waste Quantity:

Quantity Unit: Not reported Additional Code 1: Not reported Not reported Additional Code 2: Additional Code 3: Not reported Additional Code 4: Not reported Additional Code 5: Not reported

Direction Distance

EDR ID Number Elevation Site Database(s) **EPA ID Number**

TIRE CHOICE (Continued) S124400832

Shipment Date: 20040617

10/15/2004 15:16:06 Creation Date:

Receipt Date: 20040618 Manifest ID: 23505762 Trans EPA ID: TXR000050930

SAFETY-KLEEN SYSTEMS INC Trans Name:

Trans 2 EPA ID: Not reported Trans 2 Name: Not reported TSDF EPA ID: CAT000613927

Trans Name: SAFETY-KLEEN SYSTEMS INC

CAT000613927 TSDF Alt EPA ID: TSDF Alt Name: Not reported

Waste Code Description: 134 - Aqueous solution with <10% total organic residues

RCRA Code: Not reported

H01 - Transfer Station Meth Code:

Quantity Tons: 0.063 Waste Quantity: 15 Quantity Unit: G

Additional Code 1: Not reported Additional Code 2: Not reported Additional Code 3: Not reported Additional Code 4: Not reported Additional Code 5: Not reported

Shipment Date: 20040519

Creation Date: 10/15/2004 10:47:43

Receipt Date: 20040520 Manifest ID: 23506885 Trans EPA ID: TXR000050930

Trans Name: SAFETY-KLEEN SYSTEMS INC

Trans 2 EPA ID: Not reported Trans 2 Name: Not reported TSDF EPA ID: CAT000613927

Trans Name: SAFETY-KLEEN SYSTEMS INC

TSDF Alt EPA ID: CAT000613927 TSDF Alt Name: Not reported

Waste Code Description: 134 - Aqueous solution with <10% total organic residues

RCRA Code: Not reported

H01 - Transfer Station Meth Code:

Quantity Tons: 0.063 Waste Quantity: 15 Quantity Unit: G

Additional Code 1: Not reported Not reported Additional Code 2: Not reported Additional Code 3: Additional Code 4: Not reported Additional Code 5: Not reported

Shipment Date: 20040430

Creation Date: 10/14/2004 15:19:37

Receipt Date: 20040430 Manifest ID: 23476543 TXR000050930 Trans EPA ID:

Trans Name: SAFETY-KLEEN SYSTEMS INC

Trans 2 EPA ID: Not reported Not reported Trans 2 Name: TSDF EPA ID: CAT000613927

Direction Distance

Elevation Site Database(s) EPA ID Number

TIRE CHOICE (Continued) S124400832

Trans Name: SAFETY-KLEEN SYSTEMS INC

TSDF Alt EPA ID: CAT000613927
TSDF Alt Name: Not reported

Waste Code Description: 134 - Aqueous solution with <10% total organic residues

RCRA Code: D039

Meth Code: H01 - Transfer Station

Quantity Tons: 0.0168
Waste Quantity: 4
Quantity Unit: G

Additional Code 1:

Additional Code 2:

Additional Code 3:

Additional Code 4:

Additional Code 4:

Additional Code 5:

Not reported

Not reported

Not reported

Shipment Date: 20040430

Creation Date: 10/14/2004 15:19:37

 Receipt Date:
 20040430

 Manifest ID:
 23476543

 Trans EPA ID:
 TXR000050930

Trans Name: SAFETY-KLEEN SYSTEMS INC

Trans 2 EPA ID:

Trans 2 Name:

TSDF EPA ID:

Not reported

Not reported

CAT000613927

Trans Name: SAFETY-KLEEN SYSTEMS INC

TSDF Alt EPA ID: CAT000613927
TSDF Alt Name: Not reported

Waste Code Description: 134 - Aqueous solution with <10% total organic residues

RCRA Code: Not reported

Meth Code: H01 - Transfer Station

Quantity Tons:0.063Waste Quantity:15Quantity Unit:G

Additional Code 1:

Additional Code 2:

Additional Code 3:

Additional Code 4:

Additional Code 4:

Additional Code 5:

Not reported

Not reported

Not reported

Shipment Date: 20040401

Creation Date: 8/23/2004 8:48:57

 Receipt Date:
 20040402

 Manifest ID:
 23459678

 Trans EPA ID:
 TXR000050930

Trans Name: SAFETY-KLEEN SYSTEMS INC

Trans 2 EPA ID: Not reported
Trans 2 Name: Not reported
TSDF EPA ID: CAT000613927

Trans Name: SAFETY-KLEEN SYSTEMS INC

TSDF Alt EPA ID: CAT000613927
TSDF Alt Name: Not reported

Waste Code Description: 134 - Aqueous solution with <10% total organic residues

RCRA Code: Not reported

Meth Code: H01 - Transfer Station

Quantity Tons: 0.063
Waste Quantity: 15
Quantity Unit: G

EDR ID Number

Direction Distance Elevation

EDR ID Number Site Database(s) **EPA ID Number**

TIRE CHOICE (Continued) S124400832

Additional Code 1: Not reported Additional Code 2: Not reported Additional Code 3: Not reported Additional Code 4: Not reported Additional Code 5: Not reported

Additional Info:

TSDF Alt Name:

2001 Year:

Gen EPA ID: CAR000077511

Shipment Date: 20011205 Creation Date: 1/16/2002 0:00:00 Receipt Date: 20011205 Manifest ID: 21323218 Trans EPA ID: SCR000075150 Trans Name: Not reported Trans 2 EPA ID: Not reported Trans 2 Name: Not reported TSDF EPA ID: CAT000613927 Trans Name: Not reported TSDF Alt EPA ID: Not reported

Not reported Waste Code Description: 134 - Aqueous solution with <10% total organic residues

RCRA Code: D039

H01 - Transfer Station Meth Code:

Quantity Tons: 0.1008 Waste Quantity: 24 Quantity Unit: G

Additional Code 1: Not reported Additional Code 2: Not reported Additional Code 3: Not reported Additional Code 4: Not reported Additional Code 5: Not reported

Shipment Date: 20011107 Creation Date: 1/16/2002 0:00:00 20011107

Receipt Date: Manifest ID: 21312809 Trans EPA ID: SCR000075150 Trans Name: Not reported Trans 2 EPA ID: Not reported Trans 2 Name: Not reported TSDF EPA ID: CAT000613927 Trans Name: Not reported TSDF Alt EPA ID: Not reported TSDF Alt Name: Not reported

Waste Code Description: 134 - Aqueous solution with <10% total organic residues

D039 RCRA Code:

H01 - Transfer Station Meth Code:

Quantity Tons: 0.042 Waste Quantity: 10 Quantity Unit:

Additional Code 1: Not reported Additional Code 2: Not reported Additional Code 3: Not reported Additional Code 4: Not reported Additional Code 5: Not reported

Direction Distance

EDR ID Number Elevation Site Database(s) **EPA ID Number**

TIRE CHOICE (Continued) S124400832

Shipment Date: 20011107 Creation Date: 1/16/2002 0:00:00 Receipt Date: 20011107 Manifest ID: 21312809 Trans EPA ID: SCR000075150 Trans Name: Not reported Trans 2 EPA ID: Not reported Trans 2 Name: Not reported TSDF EPA ID: CAT000613927 Trans Name: Not reported TSDF Alt EPA ID: Not reported

Not reported Waste Code Description: 134 - Aqueous solution with <10% total organic residues

RCRA Code:

TSDF Alt Name:

Meth Code: H01 - Transfer Station

0.0168 Quantity Tons: Waste Quantity: Quantity Unit: G

Additional Code 1: Not reported Additional Code 2: Not reported Additional Code 3: Not reported Additional Code 4: Not reported Additional Code 5: Not reported

Shipment Date: 20011018 Creation Date: 1/16/2002 0:00:00 Receipt Date: 20011018 Manifest ID: 21396203 Trans EPA ID: SCR000075150 Trans Name: Not reported Trans 2 EPA ID: Not reported Trans 2 Name: Not reported TSDF EPA ID: CAT000613927 Trans Name: Not reported TSDF Alt EPA ID: Not reported TSDF Alt Name: Not reported

Waste Code Description: 134 - Aqueous solution with <10% total organic residues

RCRA Code:

H01 - Transfer Station Meth Code:

Quantity Tons: 0.1092 Waste Quantity: 26 Quantity Unit: G

Additional Code 1: Not reported Additional Code 2: Not reported Not reported Additional Code 3: Additional Code 4: Not reported Additional Code 5: Not reported

Shipment Date: 20010921

Creation Date: 12/17/2001 0:00:00

20010921 Receipt Date: Manifest ID: 21455829 SCR000075150 Trans EPA ID: Trans Name: Not reported Trans 2 EPA ID: Not reported Not reported Trans 2 Name: TSDF EPA ID: CAT000613927

Direction Distance

EDR ID Number Elevation Site Database(s) **EPA ID Number**

TIRE CHOICE (Continued) S124400832

Trans Name: Not reported Not reported TSDF Alt EPA ID: Not reported TSDF Alt Name:

Waste Code Description: 134 - Aqueous solution with <10% total organic residues

RCRA Code: D039

H01 - Transfer Station Meth Code:

Quantity Tons: 0.0714 Waste Quantity: 17 Quantity Unit: G

Additional Code 1: Not reported Additional Code 2: Not reported Additional Code 3: Not reported Additional Code 4: Not reported Additional Code 5: Not reported

Shipment Date: 20010921

Creation Date: 12/17/2001 0:00:00

Receipt Date: 20010921 Manifest ID: 21455829 SCR000075150 Trans EPA ID: Trans Name: Not reported Trans 2 EPA ID: Not reported Trans 2 Name: Not reported TSDF EPA ID: CAT000613927 Trans Name: Not reported TSDF Alt EPA ID: Not reported TSDF Alt Name: Not reported

Waste Code Description: 134 - Aqueous solution with <10% total organic residues

RCRA Code: D039

Meth Code: H01 - Transfer Station

0.0168 Quantity Tons: Waste Quantity: Quantity Unit: G

Additional Code 1: Not reported Additional Code 2: Not reported Additional Code 3: Not reported Additional Code 4: Not reported Additional Code 5: Not reported

Shipment Date: 20010727

Creation Date: 10/1/2001 0:00:00

Receipt Date: 20010730 Manifest ID: 21107793 Trans EPA ID: SCR000075150 Trans Name: Not reported Trans 2 EPA ID: Not reported Trans 2 Name: Not reported TSDF EPA ID: CAT000613927 Trans Name: Not reported TSDF Alt EPA ID: Not reported TSDF Alt Name: Not reported

Waste Code Description: 134 - Aqueous solution with <10% total organic residues

D039 RCRA Code:

Meth Code: H01 - Transfer Station

Quantity Tons: 0.0168 Waste Quantity: Quantity Unit: G

Direction Distance Elevation

ance EDR ID Number
vation Site Database(s) EPA ID Number

TIRE CHOICE (Continued)

S124400832

Additional Code 1: Not reported Additional Code 2: Not reported Additional Code 3: Not reported Additional Code 4: Not reported Additional Code 5: Not reported

20010727 Shipment Date: Creation Date: 10/1/2001 0:00:00 Receipt Date: 20010730 Manifest ID: 21099056 SCR000075150 Trans EPA ID: Trans Name: Not reported Trans 2 EPA ID: Not reported Trans 2 Name: Not reported CAT000613927 TSDF EPA ID: Trans Name: Not reported TSDF Alt EPA ID: Not reported TSDF Alt Name: Not reported

Waste Code Description: 134 - Aqueous solution with <10% total organic residues

RCRA Code: D039

Meth Code: H01 - Transfer Station

Quantity Tons:0.0882Waste Quantity:21Quantity Unit:G

Additional Code 1: Not reported Additional Code 2: Not reported Additional Code 3: Not reported Additional Code 4: Not reported Additional Code 5: Not reported

Shipment Date: 20010625 Creation Date: 8/29/2001 0:00:00 Receipt Date: 20010626 Manifest ID: 21132442 Trans EPA ID: SCR000075150 Trans Name: Not reported Trans 2 EPA ID: Not reported Trans 2 Name: Not reported CAT000613927 TSDF EPA ID: Trans Name: Not reported TSDF Alt EPA ID: Not reported TSDF Alt Name: Not reported

Waste Code Description: 134 - Aqueous solution with <10% total organic residues

RCRA Code: D039

Meth Code: H01 - Transfer Station

Quantity Tons:0.0924Waste Quantity:22Quantity Unit:G

Additional Code 1: Not reported Additional Code 2: Not reported Additional Code 3: Not reported Additional Code 4: Not reported Additional Code 5: Not reported Not reported

 Shipment Date:
 20010606

 Creation Date:
 7/30/2001 0:00:00

 Receipt Date:
 20010607

Direction Distance

EDR ID Number Elevation Site Database(s) **EPA ID Number**

TIRE CHOICE (Continued) S124400832

Manifest ID: 20644301 SCR000075150 Trans EPA ID: Trans Name: Not reported Trans 2 EPA ID: Not reported Trans 2 Name: Not reported TSDF EPA ID: CAT000613927 Not reported Trans Name: TSDF Alt EPA ID: Not reported TSDF Alt Name: Not reported

Waste Code Description: 134 - Aqueous solution with <10% total organic residues

RCRA Code: D039

H01 - Transfer Station Meth Code:

Quantity Tons: 0.0168 Waste Quantity: Quantity Unit:

Additional Code 1: Not reported Additional Code 2: Not reported Additional Code 3: Not reported Additional Code 4: Not reported Additional Code 5: Not reported

Additional Info:

Year: 2012

Gen EPA ID: CAR000077511

Shipment Date: 20121215

Creation Date: 4/29/2013 22:15:20

Receipt Date: 20121228 Manifest ID: 003157405SKS Trans EPA ID: TXR000081205

Trans Name: SAFETY-KLEEN SYSTEMS INC

Trans 2 EPA ID: OKD981588791

Trans 2 Name: TRIAD TRANSPORT INC

TSDF EPA ID: NVT330010000

Trans Name: US ECOLOGY NEVADA

TSDF Alt EPA ID: Not reported TSDF Alt Name: Not reported

Waste Code Description: 352 - Other organic solids

RCRA Code: Not reported

H132 - Landfill Or Surface Impoundment That Will Be Closed As Meth Code:

Landfill(To Include On-Site Treatment And/Or Stabilization)

Quantity Tons: 0.05 Waste Quantity: 100 Quantity Unit:

Additional Code 1: Not reported Additional Code 2: Not reported Additional Code 3: Not reported Additional Code 4: Not reported Additional Code 5: Not reported

Shipment Date: 20121121

Creation Date: 4/17/2013 22:15:34 Receipt Date: 20121121

Manifest ID: 003353159SKS Trans EPA ID: TXR000081205

Trans Name: SAFETY-KLEEN SYSTEMS INC

Trans 2 EPA ID: Not reported

Direction Distance

EDR ID Number Elevation Site Database(s) **EPA ID Number**

TIRE CHOICE (Continued) S124400832

Trans 2 Name: Not reported TSDF EPA ID: CAT000613927

Trans Name: SAFETY-KLEEN SYSTEMS INC

TSDF Alt EPA ID: Not reported TSDF Alt Name: Not reported

134 - Aqueous solution with <10% total organic residues Waste Code Description:

RCRA Code: Not reported

Meth Code: H141 - Storage, Bulking, And/Or Transfer Off Site--No

Treatment/Reovery (H010-H129) Or (H131-H135)

Quantity Tons: 0.084 Waste Quantity: 20 Quantity Unit: G

Additional Code 1: Not reported Additional Code 2: Not reported Additional Code 3: Not reported Additional Code 4: Not reported Additional Code 5: Not reported

Shipment Date: 20121121

4/15/2013 22:15:20 Creation Date:

Receipt Date: 20121205 Manifest ID: 002686709SKS Trans EPA ID: TXR000081205

Trans Name: SAFETY-KLEEN SYSTEMS INC

Trans 2 EPA ID: OKD981588791 Trans 2 Name: TRIAD TRANSPORT TSDF EPA ID: NVT330010000 Trans Name: **US ECOLOGY NEVADA**

TSDF Alt EPA ID: Not reported TSDF Alt Name: Not reported

352 - Other organic solids Waste Code Description:

RCRA Code: Not reported

Meth Code: H132 - Landfill Or Surface Impoundment That Will Be Closed As

Landfill(To Include On-Site Treatment And/Or Stabilization)

Quantity Tons: 0.0375 Waste Quantity: 75 Quantity Unit:

Additional Code 1: Not reported Additional Code 2: Not reported Additional Code 3: Not reported Additional Code 4: Not reported Additional Code 5: Not reported

Shipment Date: 20121121

Creation Date: 4/17/2013 22:15:34

Receipt Date: 20121121 Manifest ID: 003353159SKS Trans EPA ID: TXR000081205

Trans Name: SAFETY-KLEEN SYSTEMS INC

Trans 2 EPA ID: Not reported Trans 2 Name: Not reported TSDF EPA ID: CAT000613927

SAFETY-KLEEN SYSTEMS INC Trans Name:

TSDF Alt EPA ID: Not reported TSDF Alt Name: Not reported

134 - Aqueous solution with <10% total organic residues Waste Code Description:

RCRA Code: Not reported

Direction Distance

EDR ID Number Elevation Site Database(s) **EPA ID Number**

TIRE CHOICE (Continued) S124400832

Meth Code: H141 - Storage, Bulking, And/Or Transfer Off Site--No

Treatment/Reovery (H010-H129) Or (H131-H135)

Quantity Tons: 0.021 Waste Quantity: Quantity Unit: G

Additional Code 1: Not reported Additional Code 2: Not reported Additional Code 3: Not reported Additional Code 4: Not reported Additional Code 5: Not reported

Shipment Date: 20121102 Creation Date: 3/22/2013 22:15:24 Receipt Date: 20121113 Manifest ID: 003512779SKS Trans EPA ID: TXR000081205

Trans Name: SAFETY-KLEEN SYSTEMS INC

Trans 2 EPA ID: OKD981588791

Trans 2 Name: TRIAD TRANSPORT INC

TSDF EPA ID: NVT330010000

Trans Name: **US ECOLOGY NEVADA**

TSDF Alt EPA ID: Not reported TSDF Alt Name: Not reported

Waste Code Description: 352 - Other organic solids

RCRA Code: Not reported

Meth Code: H132 - Landfill Or Surface Impoundment That Will Be Closed As

Landfill(To Include On-Site Treatment And/Or Stabilization)

Quantity Tons: 0.05 100 Waste Quantity: Quantity Unit:

Additional Code 1: Not reported Additional Code 2: Not reported Additional Code 3: Not reported Additional Code 4: Not reported Additional Code 5: Not reported

Shipment Date: 20120914 Creation Date: 8/21/2013 22:15:07 Receipt Date: 20120914 Manifest ID: 003419683SKS Trans EPA ID: TXR000081205

Trans Name: SAFETY-KLEEN SYSTEMS

Trans 2 EPA ID: Not reported Trans 2 Name: Not reported TSDF EPA ID: CAT000613927

Trans Name: SAFETY-KLEEN SYSTEMS INC

TSDF Alt EPA ID: Not reported TSDF Alt Name: Not reported

Waste Code Description: 134 - Aqueous solution with <10% total organic residues

RCRA Code: Not reported

H141 - Storage, Bulking, And/Or Transfer Off Site--No Meth Code:

Treatment/Reovery (H010-H129) Or (H131-H135)

Quantity Tons: 0.021 Waste Quantity: Quantity Unit: G

Additional Code 1: Not reported Additional Code 2: Not reported

Direction Distance

EDR ID Number Elevation Site Database(s) **EPA ID Number**

TIRE CHOICE (Continued) S124400832

Additional Code 3: Not reported Additional Code 4: Not reported Additional Code 5: Not reported

Shipment Date: 20120914

Creation Date: 8/21/2013 22:15:07 Receipt Date: 20120914 Manifest ID: 003419683SKS Trans EPA ID: TXR000081205

Trans Name: SAFETY-KLEEN SYSTEMS

Trans 2 EPA ID: Not reported Trans 2 Name: Not reported TSDF EPA ID: CAT000613927

Trans Name: SAFETY-KLEEN SYSTEMS INC

TSDF Alt EPA ID: Not reported TSDF Alt Name: Not reported

134 - Aqueous solution with <10% total organic residues Waste Code Description:

RCRA Code: Not reported

Meth Code: H141 - Storage, Bulking, And/Or Transfer Off Site--No

Treatment/Reovery (H010-H129) Or (H131-H135)

Quantity Tons: 0.084 Waste Quantity: 20 Quantity Unit: G

Additional Code 1: Not reported Additional Code 2: Not reported Additional Code 3: Not reported Additional Code 4: Not reported Additional Code 5: Not reported

Shipment Date: 20120907

Creation Date: 8/21/2013 22:15:07

Receipt Date: 20120917 Manifest ID: 003157402SKS Trans EPA ID: TXR000081205

SAFETY-KLEEN SYSTEMS INC Trans Name:

Trans 2 EPA ID: OKD981588791 Trans 2 Name: TRIAD TRANSPORT TSDF EPA ID: NVT330010000 **US ECOLOGY NEVADA** Trans Name:

TSDF Alt EPA ID: Not reported TSDF Alt Name: Not reported

352 - Other organic solids Waste Code Description:

RCRA Code: Not reported

Meth Code: H132 - Landfill Or Surface Impoundment That Will Be Closed As

Landfill(To Include On-Site Treatment And/Or Stabilization)

Quantity Tons: 0.0375 Waste Quantity: 75 Р Quantity Unit:

Additional Code 1: Not reported Additional Code 2: Not reported Additional Code 3: Not reported Additional Code 4: Not reported Additional Code 5: Not reported

Shipment Date: 20120719

Creation Date: 5/21/2013 22:15:15

Receipt Date: 20120726

Direction Distance

Elevation Site Database(s) EPA ID Number

TIRE CHOICE (Continued) S124400832

 Manifest ID:
 003157403SKS

 Trans EPA ID:
 TXR000050930

Trans Name: SAFETY-KLEEN SYSTEMS INC

Trans 2 EPA ID: OKD981588791

Trans 2 Name: TRIAD TRANSPORT INC

TSDF EPA ID: NVT330010000

Trans Name: US ECOLOGY NEVADA

TSDF Alt EPA ID: Not reported TSDF Alt Name: Not reported

Waste Code Description: 352 - Other organic solids

RCRA Code: Not reported

Meth Code: H132 - Landfill Or Surface Impoundment That Will Be Closed As

Landfill(To Include On-Site Treatment And/Or Stabilization)

Quantity Tons:0.0Waste Quantity:75Quantity Unit:P

Additional Code 1: Not reported
Additional Code 2: Not reported
Additional Code 3: Not reported
Additional Code 4: Not reported
Additional Code 5: Not reported

Shipment Date: 20120419

Creation Date: 10/19/2012 22:15:28

 Receipt Date:
 20120427

 Manifest ID:
 003227089SKS

 Trans EPA ID:
 TXR000050930

Trans Name: SAFETY-KLEEN SYSTEMS INC

Trans 2 EPA ID:

Trans 2 Name:

TSDF EPA ID:

Not reported

Not reported

CAT000613893

Trans Name: SAFETY-KLEEN SYSTEMS INC

TSDF Alt EPA ID: Not reported TSDF Alt Name: Not reported

Waste Code Description: 342 - Organic liquids with metals (see 121

RCRA Code: Not reported

Meth Code: H141 - Storage, Bulking, And/Or Transfer Off Site--No

Treatment/Reovery (H010-H129) Or (H131-H135)

Quantity Tons:0.834Waste Quantity:200Quantity Unit:G

Additional Code 1: Not reported Additional Code 2: Not reported Additional Code 3: Not reported Additional Code 4: Not reported Additional Code 5: Not reported Not reported

Additional Info:

Year: 2009

Gen EPA ID: CAR000077511

Shipment Date: 20091223

Creation Date: 6/29/2010 18:30:46

 Receipt Date:
 20091223

 Manifest ID:
 001826185SKS

 Trans EPA ID:
 TXR000050930

Trans Name: SAFETY-KLEEN SYSTEMS INC

EDR ID Number

Direction Distance

EDR ID Number Elevation Site Database(s) **EPA ID Number**

TIRE CHOICE (Continued) S124400832

Trans 2 EPA ID: Not reported Not reported Trans 2 Name: TSDF EPA ID: CAT000613927

SAFETY-KLEEN SYSTEMS INC Trans Name:

TSDF Alt EPA ID: Not reported TSDF Alt Name: Not reported

134 - Aqueous solution with <10% total organic residues Waste Code Description:

RCRA Code: Not reported

Meth Code: H141 - Storage, Bulking, And/Or Transfer Off Site--No

Treatment/Reovery (H010-H129) Or (H131-H135)

Quantity Tons: 0.084 Waste Quantity: 20 Quantity Unit: G

Additional Code 1: Not reported Additional Code 2: Not reported Additional Code 3: Not reported Additional Code 4: Not reported Additional Code 5: Not reported

Shipment Date: 20091223

Creation Date: 6/29/2010 18:30:46

Receipt Date: 20091223 Manifest ID: 001826185SKS Trans EPA ID: TXR000050930

SAFETY-KLEEN SYSTEMS INC Trans Name:

Trans 2 EPA ID: Not reported Trans 2 Name: Not reported TSDF EPA ID: CAT000613927

Trans Name: SAFETY-KLEEN SYSTEMS INC

TSDF Alt EPA ID: Not reported TSDF Alt Name: Not reported

Waste Code Description: 134 - Aqueous solution with <10% total organic residues

RCRA Code:

Meth Code: H141 - Storage, Bulking, And/Or Transfer Off Site--No

Treatment/Reovery (H010-H129) Or (H131-H135)

0.0168 Quantity Tons: Waste Quantity: Quantity Unit: G

Additional Code 1: Not reported Additional Code 2: Not reported Additional Code 3: Not reported Additional Code 4: Not reported Additional Code 5: Not reported

Shipment Date: 20091212

Creation Date: 6/30/2010 18:30:18

Receipt Date: 20091223 Manifest ID: 002148696SKS Trans EPA ID: TXR000050930

Trans Name: SAFETY-KLEEN SYSTEMS INC

Trans 2 EPA ID: OKD981588791

Trans 2 Name: TRIAD TRANSPORT INC

NVT330010000 TSDF EPA ID:

Trans Name: **US ECOLOGY NEVADA**

TSDF Alt EPA ID: Not reported TSDF Alt Name: Not reported

Waste Code Description: 352 - Other organic solids

Direction Distance

EDR ID Number Elevation Site Database(s) **EPA ID Number**

TIRE CHOICE (Continued) S124400832

RCRA Code: Not reported

Meth Code: H132 - Landfill Or Surface Impoundment That Will Be Closed As

Landfill(To Include On-Site Treatment And/Or Stabilization)

Quantity Tons: 0.055 Waste Quantity: 110 Quantity Unit:

Additional Code 1: Not reported Additional Code 2: Not reported Additional Code 3: Not reported Additional Code 4: Not reported Additional Code 5: Not reported

Shipment Date: 20091106

Creation Date: 5/20/2010 18:30:47 Receipt Date: 20091106 Manifest ID: 000282837CEX Trans EPA ID: TXR000050930

Trans Name: SAFETY-KLEEN SYSTEMS INC

Trans 2 EPA ID: Not reported Trans 2 Name: Not reported TSDF EPA ID: CAT000613927

Trans Name: SAFETY-KLEEN SYSTEMS INC

TSDF Alt EPA ID: Not reported TSDF Alt Name: Not reported

Waste Code Description: 134 - Aqueous solution with <10% total organic residues

RCRA Code: D039

Meth Code: H141 - Storage, Bulking, And/Or Transfer Off Site--No

Treatment/Reovery (H010-H129) Or (H131-H135)

Quantity Tons: 0.0168 Waste Quantity: 4 Quantity Unit: G

Additional Code 1: Not reported Additional Code 2: Not reported Additional Code 3: Not reported Not reported Additional Code 4: Additional Code 5: Not reported

Shipment Date: 20091106

Creation Date: 5/20/2010 18:30:47 Receipt Date: 20091106 Manifest ID: 000282837CEX Trans EPA ID: TXR000050930

Trans Name: SAFETY-KLEEN SYSTEMS INC

Trans 2 EPA ID: Not reported Not reported Trans 2 Name: TSDF EPA ID: CAT000613927

Trans Name: SAFETY-KLEEN SYSTEMS INC

TSDF Alt EPA ID: Not reported TSDF Alt Name: Not reported

134 - Aqueous solution with <10% total organic residues Waste Code Description:

RCRA Code: Not reported

Meth Code: H141 - Storage, Bulking, And/Or Transfer Off Site--No

Treatment/Reovery (H010-H129) Or (H131-H135)

Quantity Tons: 0.084 Waste Quantity: 20 Quantity Unit: G

Additional Code 1: Not reported

Direction Distance

Elevation Site Database(s) EPA ID Number

TIRE CHOICE (Continued) S124400832

Additional Code 2: Not reported Additional Code 3: Not reported Additional Code 4: Not reported Additional Code 5: Not reported

 Shipment Date:
 20090815

 Creation Date:
 3/5/2010 18:30:38

 Receipt Date:
 20090831

 Manifest ID:
 002148597SKS

 Trans EPA ID:
 TXR000050930

Trans Name: SAFETY-KLEEN SYSTEMS INC

Trans 2 EPA ID: OKD981588791

Trans 2 Name: TRIAD TRANSPORT INC

TSDF EPA ID: NVT330010000

Trans Name: US ECOLOGY NEVADA

TSDF Alt EPA ID: Not reported TSDF Alt Name: Not reported

Waste Code Description: 352 - Other organic solids

RCRA Code: Not reported

Meth Code: H132 - Landfill Or Surface Impoundment That Will Be Closed As

Landfill(To Include On-Site Treatment And/Or Stabilization)

Quantity Tons:0.1Waste Quantity:200Quantity Unit:P

Additional Code 1: Not reported Additional Code 2: Not reported Additional Code 3: Not reported Additional Code 4: Not reported Additional Code 5: Not reported Not reported

 Shipment Date:
 20090815

 Creation Date:
 3/5/2010 18:30:08

 Receipt Date:
 20090903

 Manifest ID:
 002148598SKS

 Trans EPA ID:
 TXR000050930

Trans Name: SAFETY-KLEEN SYSTEMS INC

Trans 2 EPA ID: OKD981588791

Trans 2 Name: TRIAD TRANSPORT INC

TSDF EPA ID: TXD077603371

Trans Name: SAFETY-KLEEN SYSTEMS INC

TSDF Alt EPA ID: Not reported TSDF Alt Name: Not reported

Waste Code Description: 741 - Liquids with halogenated organic compounds > 1000 mg/l

RCRA Code: F002

Meth Code: H061 - Fuel Blending Prior To Energy Recovery At Another Site

 Quantity Tons:
 0.05

 Waste Quantity:
 100

 Quantity Unit:
 P

 Additional Code 1:
 F001

 Additional Code 2:
 D039

 Additional Code 3:
 D001

Additional Code 4: Not reported Additional Code 5: Not reported

Additional Info:

Year: 2008

Gen EPA ID: CAR000077511

EDR ID Number

Direction
Distance
Flevation

Elevation Site Database(s) EPA ID Number

TIRE CHOICE (Continued) S124400832

Shipment Date: 20080807

 Creation Date:
 12/8/2008 18:30:18

 Receipt Date:
 20080807

 Manifest ID:
 001279688SKS

 Trans EPA ID:
 TXR000050930

Trans Name: SAFETY-KLEEN SYSTEMS INC

Trans 2 EPA ID: Not reported
Trans 2 Name: Not reported
TSDF EPA ID: CAT000613927

Trans Name: SAFETY-KLEEN SYSTEMS INC

TSDF Alt EPA ID: Not reported TSDF Alt Name: Not reported

Waste Code Description: 134 - Aqueous solution with <10% total organic residues

RCRA Code: Not reported

Meth Code: H141 - Storage, Bulking, And/Or Transfer Off Site--No

Treatment/Reovery (H010-H129) Or (H131-H135)

Quantity Tons:0.084Waste Quantity:20Quantity Unit:G

Additional Code 1: Not reported
Additional Code 2: Not reported
Additional Code 3: Not reported
Additional Code 4: Not reported
Additional Code 5: Not reported

 Shipment Date:
 20080507

 Creation Date:
 7/3/2008 18:30:14

 Receipt Date:
 20080509

 Manifest ID:
 004113233JJK

 Trans EPA ID:
 CAD008493322

Trans Name: CLEANTECH ENVIRONMENTAL

Trans 2 EPA ID: Not reported
Trans 2 Name: Not reported
TSDF EPA ID: CAD008302903

Trans Name: VEOLIA TECHNICAL SOLUTION

TSDF Alt EPA ID: Not reported TSDF Alt Name: Not reported

Waste Code Description: 181 - Other inorganic solid waste Organics

RCRA Code: Not reported

Meth Code: H141 - Storage, Bulking, And/Or Transfer Off Site--No

Treatment/Reovery (H010-H129) Or (H131-H135)

Quantity Tons:0.1Waste Quantity:200Quantity Unit:P

Additional Code 1: Not reported
Additional Code 2: Not reported
Additional Code 3: Not reported
Additional Code 4: Not reported
Additional Code 5: Not reported

Shipment Date: 20080218

 Creation Date:
 7/22/2008 18:30:37

 Receipt Date:
 20080218

 Manifest ID:
 001038088SKS

 Trans EPA ID:
 TXR000050930

Trans Name: SAFETY-KLEEN SYSTEMS INC

Trans 2 EPA ID: Not reported

EDR ID Number

Direction Distance

EDR ID Number Elevation Site Database(s) **EPA ID Number**

TIRE CHOICE (Continued) S124400832

Trans 2 Name: Not reported CAT000613927 TSDF EPA ID:

Trans Name: SAFETY-KLEEN SYSTEMS INC

TSDF Alt EPA ID: Not reported TSDF Alt Name: Not reported

134 - Aqueous solution with <10% total organic residues Waste Code Description:

RCRA Code: Not reported

Meth Code: H141 - Storage, Bulking, And/Or Transfer Off Site--No

Treatment/Reovery (H010-H129) Or (H131-H135)

Quantity Tons: 0.084 Waste Quantity: 20 Quantity Unit: G

Additional Code 1: Not reported Additional Code 2: Not reported Additional Code 3: Not reported Additional Code 4: Not reported Additional Code 5: Not reported

Shipment Date: 20080118

3/12/2008 18:30:18 Creation Date: Receipt Date: 20080123 Manifest ID: 004094611JJK

Trans EPA ID: CAD008493322

Trans Name: **CLEANTECH ENVIRONEMENTAL**

Trans 2 EPA ID: Not reported Trans 2 Name: Not reported CAD008302903 TSDF EPA ID:

Trans Name: VEOLIA TECHNICAL SOLUTION LLC

TSDF Alt EPA ID: Not reported TSDF Alt Name: Not reported

181 - Other inorganic solid waste Organics Waste Code Description:

RCRA Code: Not reported

Meth Code: H141 - Storage, Bulking, And/Or Transfer Off Site--No

Treatment/Reovery (H010-H129) Or (H131-H135)

Quantity Tons: 0.1 Waste Quantity: 200 Quantity Unit:

Additional Code 1: Not reported Not reported Additional Code 2: Additional Code 3: Not reported Additional Code 4: Not reported Additional Code 5: Not reported

Additional Info:

2013 Year:

Gen EPA ID: CAR000077511

Shipment Date: 20130114 5/14/2013 22:15:27 Creation Date: Receipt Date: 20130114 Manifest ID: 003683661SKS Trans EPA ID: TXR000081205

Trans Name: SAFETY-KLEEN SYSTEMS INC

Trans 2 EPA ID: Not reported Not reported Trans 2 Name: TSDF EPA ID: CAT000613927

SAFETY-KLEEN SYSTEMS INC Trans Name:

Direction Distance

EDR ID Number Elevation Site Database(s) **EPA ID Number**

TIRE CHOICE (Continued) S124400832

TSDF Alt EPA ID: Not reported TSDF Alt Name: Not reported

134 - Aqueous solution with <10% total organic residues Waste Code Description:

RCRA Code: Not reported

Meth Code: H141 - Storage, Bulking, And/Or Transfer Off Site--No

Treatment/Reovery (H010-H129) Or (H131-H135)

Quantity Tons: 0.084 Waste Quantity: 20 Quantity Unit: G

Additional Code 1: Not reported Additional Code 2: Not reported Additional Code 3: Not reported Additional Code 4: Not reported Additional Code 5: Not reported

Shipment Date: 20130114

Creation Date: 5/14/2013 22:15:27 Receipt Date: 20130114 Manifest ID: 003683661SKS Trans EPA ID: TXR000081205

Trans Name: SAFETY-KLEEN SYSTEMS INC

Trans 2 EPA ID: Not reported Trans 2 Name: Not reported TSDF EPA ID: CAT000613927

Trans Name: SAFETY-KLEEN SYSTEMS INC

TSDF Alt EPA ID: Not reported TSDF Alt Name: Not reported

Waste Code Description: 134 - Aqueous solution with <10% total organic residues

RCRA Code: Not reported

H141 - Storage, Bulking, And/Or Transfer Off Site--No Meth Code:

Treatment/Reovery (H010-H129) Or (H131-H135)

Quantity Tons: 0.021 Waste Quantity: Quantity Unit: G

Additional Code 1: Not reported Additional Code 2: Not reported Additional Code 3: Not reported Additional Code 4: Not reported Additional Code 5: Not reported

Additional Info:

Year: 2010

Gen EPA ID: CAR000077511

Shipment Date: 20101111

Creation Date: 4/22/2011 18:30:20

Receipt Date: 20101122 Manifest ID: 002148697SKS TXR000050930 Trans EPA ID:

Trans Name: SAFETY-KLEEN SYSTEMS INC

Trans 2 EPA ID: OKD981588791

Trans 2 Name: TRIAD TRANSPORT INC

TSDF EPA ID: TXD077603371

Trans Name: SAFETY-KLEEN SYSTEMS INC

TSDF Alt EPA ID: Not reported TSDF Alt Name:

Waste Code Description: 741 - Liquids with halogenated organic compounds > 1000 mg/l

Direction Distance

EDR ID Number Elevation Site Database(s) **EPA ID Number**

TIRE CHOICE (Continued) S124400832

RCRA Code: F002

H061 - Fuel Blending Prior To Energy Recovery At Another Site Meth Code:

Quantity Tons: 0.03 Waste Quantity: 60 Quantity Unit: Р Additional Code 1: F001 Additional Code 2: D039 Additional Code 3: D001 Additional Code 4: Not reported Additional Code 5: Not reported

Shipment Date: 20101111

Creation Date: 5/20/2011 18:30:13

Receipt Date: 20101122 Manifest ID: 003359907FLE Trans EPA ID: TXR000050930

Trans Name: SAFETY-KLEEN SYSTEMS INC

Trans 2 EPA ID: OKD981588791

Trans 2 Name: TRIAD TRANSPORT INC

TSDF EPA ID: NVT330010000

Trans Name: **US ECOLOGY NEVADA**

TSDF Alt EPA ID: Not reported TSDF Alt Name: Not reported Waste Code Description: 352 - Other organic solids

RCRA Code: Not reported

Meth Code: H132 - Landfill Or Surface Impoundment That Will Be Closed As

Landfill(To Include On-Site Treatment And/Or Stabilization)

Quantity Tons: 0.05 100 Waste Quantity: Quantity Unit:

Additional Code 1: Not reported Additional Code 2: Not reported Additional Code 3: Not reported Additional Code 4: Not reported Additional Code 5: Not reported

Shipment Date: 20100623

Creation Date: 1/24/2011 18:30:44 Receipt Date: 20100706 Manifest ID: 001966404SKS

Trans EPA ID: TXR000050930

Trans Name: SAFETY-KLEEN SYSTEMS INC

Trans 2 EPA ID: OKD981588791

Trans 2 Name: TRIAD TRANSPORT INC

TSDF EPA ID: NVT330010000

Trans Name: **US ECOLOGY NEVADA**

TSDF Alt EPA ID: Not reported TSDF Alt Name: Not reported Waste Code Description: 352 - Other organic solids

RCRA Code: Not reported

Meth Code: H132 - Landfill Or Surface Impoundment That Will Be Closed As

Landfill(To Include On-Site Treatment And/Or Stabilization)

Quantity Tons: 0.05 Waste Quantity: 100 Quantity Unit:

Additional Code 1: Not reported Additional Code 2: Not reported

Direction Distance

EDR ID Number Elevation Site Database(s) **EPA ID Number**

TIRE CHOICE (Continued) S124400832

Additional Code 3: Not reported Additional Code 4: Not reported Additional Code 5: Not reported

Shipment Date: 20100316

12/3/2010 18:30:29 Creation Date: Receipt Date: 20100405 Manifest ID: 002286783SKS Trans EPA ID: TXR000050930

Trans Name: SAFETY-KLEEN SYSTEMS INC

Trans 2 EPA ID: OKD981588791

Trans 2 Name: TRIAD TRANSPORT INC

TSDF EPA ID: TXD077603371

Trans Name: SAFETY-KLEEN SYSTEMS INC

TSDF Alt EPA ID: Not reported TSDF Alt Name: Not reported

Waste Code Description: 221 - Waste oil and mixed oil

RCRA Code: Not reported

Meth Code: H061 - Fuel Blending Prior To Energy Recovery At Another Site

Quantity Tons: 0.6 Waste Quantity: 1200 Quantity Unit: Ρ

Additional Code 1: Not reported Additional Code 2: Not reported Additional Code 3: Not reported Additional Code 4: Not reported Additional Code 5: Not reported

Shipment Date: 20100316

Creation Date: 12/3/2010 18:30:29

Receipt Date: 20100406 Manifest ID: 002286755SKS Trans EPA ID: TXR000050930

Trans Name: SAFETY-KLEEN SYSTEMS INC

Trans 2 EPA ID: OKD981588791

TRIAD TRANSPORT INC Trans 2 Name:

TSDF EPA ID: NVT330010000

Trans Name: **US ECOLOGY NEVADA**

TSDF Alt EPA ID: Not reported TSDF Alt Name: Not reported

Waste Code Description: 352 - Other organic solids

RCRA Code: Not reported

Meth Code: H132 - Landfill Or Surface Impoundment That Will Be Closed As

Landfill(To Include On-Site Treatment And/Or Stabilization)

Quantity Tons: 0.75 Waste Quantity: 1500 Quantity Unit:

Additional Code 1: Not reported Additional Code 2: Not reported Additional Code 3: Not reported Additional Code 4: Not reported Additional Code 5: Not reported

Shipment Date: 20100202

Creation Date: 12/3/2010 18:30:16

Receipt Date: 20100202 Manifest ID: 001855928SKS

Direction Distance Elevation

Elevation Site Database(s) EPA ID Number

TIRE CHOICE (Continued) S124400832

Trans EPA ID: TXR000050930

Trans Name: SAFETY-KLEEN SYSTEMS INC

Trans 2 EPA ID:

Trans 2 Name:

TSDF EPA ID:

Not reported

Not reported

CAT000613927

Trans Name: SAFETY-KLEEN SYSTEMS INC

TSDF Alt EPA ID: Not reported TSDF Alt Name: Not reported

Waste Code Description: 134 - Aqueous solution with <10% total organic residues

RCRA Code: Not reported

Meth Code: H141 - Storage, Bulking, And/Or Transfer Off Site--No

Treatment/Reovery (H010-H129) Or (H131-H135)

Quantity Tons:0.084Waste Quantity:20Quantity Unit:G

Additional Code 1: Not reported Additional Code 2: Not reported Additional Code 3: Not reported Additional Code 4: Not reported Additional Code 5: Not reported

Additional Info:

Year: 2002

Gen EPA ID: CAR000077511

 Shipment Date:
 20021230

 Creation Date:
 4/1/2003 18:31:07

 Receipt Date:
 20021230

Manifest ID: 22176256 Trans EPA ID: SCR000075150 Trans Name: Not reported Trans 2 EPA ID: Not reported Trans 2 Name: Not reported TSDF EPA ID: CAT000613927 Not reported Trans Name: TSDF Alt EPA ID: Not reported TSDF Alt Name: Not reported

Waste Code Description: 134 - Aqueous solution with <10% total organic residues

RCRA Code: D039

Meth Code: H01 - Transfer Station

Quantity Tons: 0.0168
Waste Quantity: 4
Quantity Unit: G

Additional Code 1: Not reported Additional Code 2: Not reported Additional Code 3: Not reported Additional Code 4: Not reported Additional Code 5: Not reported Not reported

 Shipment Date:
 20021230

 Creation Date:
 4/1/2003 18:31:07

 Receipt Date:
 20021230

 Manifest ID:
 22176256

 Trans EPA ID:
 SCR000075150

Trans EPA ID: SCR0000751:
Trans Name: Not reported
Trans 2 EPA ID: Not reported
Trans 2 Name: Not reported

EDR ID Number

Direction Distance

EDR ID Number Elevation Site Database(s) **EPA ID Number**

TIRE CHOICE (Continued) S124400832

TSDF EPA ID: CAT000613927 Trans Name: Not reported TSDF Alt EPA ID: Not reported TSDF Alt Name: Not reported

Waste Code Description: 134 - Aqueous solution with <10% total organic residues

RCRA Code: Not reported

H01 - Transfer Station Meth Code:

Quantity Tons: 0.063 Waste Quantity: 15 Quantity Unit: G

Additional Code 1: Not reported Additional Code 2: Not reported Additional Code 3: Not reported Additional Code 4: Not reported Additional Code 5: Not reported

Shipment Date: 20021204

2/25/2003 18:31:38 Creation Date:

Receipt Date: 20021204 Manifest ID: 22142475 Trans EPA ID: SCR000075150 Trans Name: Not reported Trans 2 EPA ID: Not reported Trans 2 Name: Not reported CAT000613927 TSDF EPA ID: Trans Name: Not reported TSDF Alt EPA ID: Not reported TSDF Alt Name: Not reported

Waste Code Description: 134 - Aqueous solution with <10% total organic residues

RCRA Code: Not reported

Meth Code: H01 - Transfer Station

Quantity Tons: 0.063 Waste Quantity: 15 Quantity Unit: G

Additional Code 1: Not reported Additional Code 2: Not reported Additional Code 3: Not reported Additional Code 4: Not reported Additional Code 5: Not reported

Shipment Date: 20021106 Creation Date: 2/7/2003 18:31:45 Receipt Date: 20021106 Manifest ID: 22146468 Trans EPA ID: SCR000075150 Trans Name: Not reported Trans 2 EPA ID: Not reported Trans 2 Name: Not reported TSDF EPA ID: CAT000613927 Not reported Trans Name: TSDF Alt EPA ID: Not reported TSDF Alt Name: Not reported

134 - Aqueous solution with <10% total organic residues Waste Code Description:

RCRA Code: Not reported

H01 - Transfer Station Meth Code:

Quantity Tons: 0.063 Waste Quantity: 15

Direction Distance Elevation

tance EDR ID Number vation Site Database(s) EPA ID Number

TIRE CHOICE (Continued)

S124400832

Quantity Unit: G

Additional Code 1: Not reported
Additional Code 2: Not reported
Additional Code 3: Not reported
Additional Code 4: Not reported
Additional Code 5: Not reported

Shipment Date: 20021106 Creation Date: 2/7/2003 18:31:45 Receipt Date: 20021106 Manifest ID: 21939138 SCR000075150 Trans EPA ID: Trans Name: Not reported Trans 2 EPA ID: Not reported Trans 2 Name: Not reported TSDF EPA ID: CAT000613927 Not reported Trans Name: TSDF Alt EPA ID: Not reported TSDF Alt Name: Not reported

Waste Code Description: 134 - Aqueous solution with <10% total organic residues

RCRA Code: D039

Meth Code: H01 - Transfer Station

Quantity Tons:0.0168Waste Quantity:4Quantity Unit:G

Additional Code 1: Not reported Additional Code 2: Not reported Additional Code 3: Not reported Additional Code 4: Not reported Additional Code 5: Not reported

 Shipment Date:
 20020919

 Creation Date:
 2/11/2003 18:31:24

 Receipt Date:
 20020919

Manifest ID: 21903177 Trans EPA ID: SCR000075150 Trans Name: Not reported Trans 2 EPA ID: Not reported Trans 2 Name: Not reported TSDF EPA ID: CAT000613927 Trans Name: Not reported TSDF Alt EPA ID: Not reported TSDF Alt Name: Not reported

Waste Code Description: 134 - Aqueous solution with <10% total organic residues

RCRA Code: D039

Meth Code: H01 - Transfer Station

Quantity Tons:0.0168Waste Quantity:4Quantity Unit:G

Additional Code 1: Not reported Additional Code 2: Not reported Additional Code 3: Not reported Additional Code 4: Not reported Additional Code 5: Not reported

Shipment Date: 20020919

Creation Date: 2/11/2003 18:31:24

Direction Distance

EDR ID Number Elevation Site Database(s) **EPA ID Number**

TIRE CHOICE (Continued) S124400832

Receipt Date: 20020919 Manifest ID: 21903177 Trans EPA ID: SCR000075150 Trans Name: Not reported Trans 2 EPA ID: Not reported Not reported Trans 2 Name: CAT000613927 TSDF EPA ID: Trans Name: Not reported TSDF Alt EPA ID: Not reported TSDF Alt Name: Not reported

Waste Code Description: 134 - Aqueous solution with <10% total organic residues

RCRA Code: Not reported

H01 - Transfer Station Meth Code:

Quantity Tons: 0.084 Waste Quantity: 20 Quantity Unit: G

Additional Code 1: Not reported Additional Code 2: Not reported Additional Code 3: Not reported Additional Code 4: Not reported Additional Code 5: Not reported

Shipment Date: 20020723

Creation Date: 1/21/2003 18:31:48

Receipt Date: 20020723 Manifest ID: 21743343 Trans EPA ID: SCR000075150 Trans Name: Not reported Trans 2 EPA ID: Not reported Trans 2 Name: Not reported TSDF EPA ID: CAT000613927 Trans Name: Not reported TSDF Alt EPA ID: Not reported TSDF Alt Name: Not reported

134 - Aqueous solution with <10% total organic residues Waste Code Description:

Not reported RCRA Code:

Meth Code: H01 - Transfer Station

Quantity Tons: 0.0546 Waste Quantity: 13 Quantity Unit: G

Additional Code 1: Not reported Additional Code 2: Not reported Additional Code 3: Not reported Additional Code 4: Not reported Additional Code 5: Not reported

Shipment Date: 20020723

Creation Date: 1/21/2003 18:31:48

Receipt Date: 20020723 Manifest ID: 21743343 SCR000075150 Trans EPA ID: Trans Name: Not reported Not reported Trans 2 EPA ID: Trans 2 Name: Not reported TSDF EPA ID: CAT000613927 Not reported Trans Name: TSDF Alt EPA ID: Not reported

Direction Distance

EDR ID Number Elevation Site Database(s) **EPA ID Number**

TIRE CHOICE (Continued) S124400832

TSDF Alt Name: Not reported

134 - Aqueous solution with <10% total organic residues Waste Code Description:

RCRA Code: D039

Meth Code: H01 - Transfer Station

Quantity Tons: 0.0168 Waste Quantity: Quantity Unit: G

Additional Code 1: Not reported Additional Code 2: Not reported Additional Code 3: Not reported Additional Code 4: Not reported Additional Code 5: Not reported

Shipment Date: 20020624

1/14/2003 18:31:21 Creation Date:

Receipt Date: 20020624 Manifest ID: 21937841 SCR000075150 Trans EPA ID: Trans Name: Not reported Trans 2 EPA ID: Not reported Trans 2 Name: Not reported TSDF EPA ID: CAT000613927 Not reported Trans Name: TSDF Alt EPA ID: Not reported TSDF Alt Name: Not reported

134 - Aqueous solution with <10% total organic residues Waste Code Description:

RCRA Code: Not reported

Meth Code: H01 - Transfer Station

0.063 Quantity Tons: Waste Quantity: 15 Quantity Unit: G

Additional Code 1: Not reported Additional Code 2: Not reported Additional Code 3: Not reported Additional Code 4: Not reported Additional Code 5: Not reported

Additional Info:

2007 Year:

Gen EPA ID: CAR000077511

Shipment Date: 20071231

Creation Date: 5/15/2008 18:30:08

Receipt Date: 20071231 Manifest ID: 000688344SKS Trans EPA ID: TXR000050930

Trans Name: SAFETY-KLEEN SYSTEMS INC

Trans 2 EPA ID: Not reported Not reported Trans 2 Name: CAT000613927 TSDF EPA ID:

Trans Name: SAFETY-KLEEN SYSTEMS INC

TSDF Alt EPA ID: Not reported TSDF Alt Name: Not reported

134 - Aqueous solution with <10% total organic residues Waste Code Description:

RCRA Code: Not reported

Meth Code: H141 - Storage, Bulking, And/Or Transfer Off Site--No

Treatment/Reovery (H010-H129) Or (H131-H135)

Direction Distance Elevation

EDR ID Number Site Database(s) **EPA ID Number**

TIRE CHOICE (Continued) S124400832

Quantity Tons: 0.084 Waste Quantity: 20 Quantity Unit: G

Additional Code 1: Not reported Additional Code 2: Not reported Not reported Additional Code 3: Additional Code 4: Not reported Additional Code 5: Not reported

Shipment Date: 20071108 Creation Date: 4/9/2008 18:30:15 Receipt Date: 20071108 Manifest ID: 000644317SKS Trans EPA ID: TXR000050930

Trans Name: SAFETY-KLEEN SYSTEMS INC

Trans 2 EPA ID: Not reported Trans 2 Name: Not reported TSDF EPA ID: CAT000613927

Trans Name: SAFETY-KLEEN SYSTEMS INC

TSDF Alt EPA ID: Not reported TSDF Alt Name: Not reported

Waste Code Description: 134 - Aqueous solution with <10% total organic residues

RCRA Code: Not reported

Meth Code: H141 - Storage, Bulking, And/Or Transfer Off Site--No

Treatment/Reovery (H010-H129) Or (H131-H135)

Quantity Tons: 0.084 Waste Quantity: 20 Quantity Unit: G

Additional Code 1: Not reported Additional Code 2: Not reported Additional Code 3: Not reported Additional Code 4: Not reported Additional Code 5: Not reported

Shipment Date: 20070914 Creation Date: 3/4/2008 18:30:55 Receipt Date: 20070914 Manifest ID: 000601910SKS Trans EPA ID: TXR000050930

Trans Name: SAFETY-KLEEN SYSTEMS INC

Trans 2 EPA ID: Not reported Not reported Trans 2 Name: TSDF EPA ID: CAT000613927

Trans Name: SAFETY-KLEEN SYSTEMS INC

TSDF Alt EPA ID: Not reported TSDF Alt Name: Not reported

Waste Code Description: 134 - Aqueous solution with <10% total organic residues

RCRA Code: Not reported

Meth Code: H141 - Storage, Bulking, And/Or Transfer Off Site--No

Treatment/Reovery (H010-H129) Or (H131-H135)

Quantity Tons: 0.084 Waste Quantity: 20 **Quantity Unit:**

Additional Code 1: Not reported Additional Code 2: Not reported Additional Code 3: Not reported Additional Code 4: Not reported

Direction Distance Elevation

stance EDR ID Number evation Site Database(s) EPA ID Number

TIRE CHOICE (Continued) S124400832

Additional Code 5: Not reported

 Shipment Date:
 20070717

 Creation Date:
 2/4/2008 18:30:39

 Receipt Date:
 20070717

 Manifest ID:
 000556940SKS

 Trans EPA ID:
 TXR000050930

Trans Name: SAFETY-KLEEN SYSTEMS INC

Trans 2 EPA ID:
Not reported
Trans 2 Name:
Not reported
TSDF EPA ID:
CAT000613927

Trans Name: SAFETY-KLEEN SYSTEMS INC

TSDF Alt EPA ID: Not reported TSDF Alt Name: Not reported

Waste Code Description: 134 - Aqueous solution with <10% total organic residues

RCRA Code: Not reported

Meth Code: H141 - Storage, Bulking, And/Or Transfer Off Site--No

Treatment/Reovery (H010-H129) Or (H131-H135)

Quantity Tons:0.084Waste Quantity:20Quantity Unit:G

Additional Code 1: Not reported Additional Code 2: Not reported Additional Code 3: Not reported Additional Code 4: Not reported Additional Code 5: Not reported

Shipment Date: 20070522

Creation Date: 10/8/2007 18:30:33

 Receipt Date:
 20070522

 Manifest ID:
 000247776SKS

 Trans EPA ID:
 TXR000050930

Trans Name: SAFETY-KLEEN SYSTEMS INC

Trans 2 EPA ID:

Trans 2 Name:

TSDF EPA ID:

Not reported

Not reported

CAT000613927

Trans Name: SAFETY-KLEEN SYSTEMS INC

TSDF Alt EPA ID: Not reported TSDF Alt Name: Not reported

Waste Code Description: 134 - Aqueous solution with <10% total organic residues

RCRA Code: Not reported

Meth Code: H141 - Storage, Bulking, And/Or Transfer Off Site--No

Treatment/Reovery (H010-H129) Or (H131-H135)

Quantity Tons:0.084Waste Quantity:20Quantity Unit:G

Additional Code 1: Not reported Additional Code 2: Not reported Additional Code 3: Not reported Additional Code 4: Not reported Additional Code 5: Not reported

Additional Info:

Year: 2005

Gen EPA ID: CAR000077511

Shipment Date: 20050609

Trans Name:

Direction Distance

Elevation Site Database(s) EPA ID Number

TIRE CHOICE (Continued) S124400832

SAFETY-KLEEN SYSTEMS INC

 Creation Date:
 8/17/2005 18:32:04

 Receipt Date:
 20050609

 Manifest ID:
 24353216

Trans EPA ID: TXR000050930

Trans 2 EPA ID: Not reported
Trans 2 Name: Not reported
TSDF EPA ID: CAT000613927

Trans Name: SAFETY-KLEEN SYSTEMS INC

TSDF Alt EPA ID: CAT000613927
TSDF Alt Name: Not reported

Waste Code Description: 134 - Aqueous solution with <10% total organic residues

RCRA Code: D039

Meth Code: H01 - Transfer Station

Quantity Tons:0.0168Waste Quantity:4Quantity Unit:G

Additional Code 1: Not reported Additional Code 2: Not reported Additional Code 3: Not reported Additional Code 4: Not reported Additional Code 5: Not reported

Shipment Date: 20050609

Creation Date: 8/17/2005 18:32:04

 Receipt Date:
 20050609

 Manifest ID:
 24353216

 Trans EPA ID:
 TXR000050930

Trans Name: SAFETY-KLEEN SYSTEMS INC

Trans 2 EPA ID: Not reported
Trans 2 Name: Not reported
TSDF EPA ID: CAT000613927

Trans Name: SAFETY-KLEEN SYSTEMS INC

TSDF Alt EPA ID: CAT000613927
TSDF Alt Name: Not reported

Waste Code Description: 134 - Aqueous solution with <10% total organic residues

RCRA Code: Not reported

Meth Code: H01 - Transfer Station

Quantity Tons:0.063Waste Quantity:15Quantity Unit:G

Additional Code 1: Not reported Additional Code 2: Not reported Additional Code 3: Not reported Additional Code 4: Not reported Additional Code 5: Not reported

Shipment Date: 20050323

Creation Date: 5/29/2005 18:31:56

 Receipt Date:
 20050323

 Manifest ID:
 23663494

 Trans EPA ID:
 TXR000050930

Trans Name: SAFETY-KLEEN SYSTEMS INC

Trans 2 EPA ID: Not reported
Trans 2 Name: Not reported
TSDF EPA ID: CAT000613927

Trans Name: SAFETY-KLEEN SYSTEMS INC

EDR ID Number

Direction Distance

EDR ID Number Elevation Site Database(s) **EPA ID Number**

TIRE CHOICE (Continued) S124400832

TSDF Alt EPA ID: CAT000613927 TSDF Alt Name: Not reported

Waste Code Description: 134 - Aqueous solution with <10% total organic residues

RCRA Code: Not reported

Meth Code: H01 - Transfer Station

0.063 **Quantity Tons:** Waste Quantity: 15 Quantity Unit: G

Additional Code 1: Not reported Additional Code 2: Not reported Additional Code 3: Not reported Additional Code 4: Not reported Additional Code 5: Not reported

Shipment Date: 20050323

Creation Date: 5/29/2005 18:31:56

Receipt Date: 20050323 Manifest ID: 23663494 Trans EPA ID: TXR000050930

SAFETY-KLEEN SYSTEMS INC Trans Name:

Trans 2 EPA ID: Not reported Trans 2 Name: Not reported TSDF EPA ID: CAT000613927

Trans Name: SAFETY-KLEEN SYSTEMS INC

TSDF Alt EPA ID: CAT000613927 TSDF Alt Name: Not reported

Waste Code Description: 134 - Aqueous solution with <10% total organic residues

RCRA Code:

H01 - Transfer Station Meth Code:

0.0168 Quantity Tons: Waste Quantity: Quantity Unit: G

Additional Code 1: Not reported Additional Code 2: Not reported Additional Code 3: Not reported Additional Code 4: Not reported Additional Code 5: Not reported

Shipment Date: 20050127

4/20/2006 18:32:04 Creation Date:

Receipt Date: 20050127 Manifest ID: 23655190 TXR000050930 Trans EPA ID:

SAFETY-KLEEN SYSTEMS INC Trans Name:

Trans 2 EPA ID: Not reported Trans 2 Name: Not reported TSDF EPA ID: CAT000613927

Trans Name: SAFETY-KLEEN SYSTEMS INC

TSDF Alt EPA ID: CAT000613927 TSDF Alt Name: Not reported

Waste Code Description: 134 - Aqueous solution with <10% total organic residues

RCRA Code: Not reported H01 - Transfer Station Meth Code:

Quantity Tons: 0.063 Waste Quantity: 15 Quantity Unit: G

Additional Code 1: Not reported

Direction Distance

Elevation Site Database(s) EPA ID Number

TIRE CHOICE (Continued) S124400832

Additional Code 2: Not reported
Additional Code 3: Not reported
Additional Code 4: Not reported
Additional Code 5: Not reported

Shipment Date: 20050127

Creation Date: 4/20/2006 18:32:04

 Receipt Date:
 20050127

 Manifest ID:
 23655190

 Trans EPA ID:
 TXR000050930

Trans Name: SAFETY-KLEEN SYSTEMS INC

Trans 2 EPA ID:

Trans 2 Name:

TSDF EPA ID:

Not reported

Not reported

CAT000613927

Trans Name: SAFETY-KLEEN SYSTEMS INC

TSDF Alt EPA ID: CAT000613927
TSDF Alt Name: Not reported

Waste Code Description: 134 - Aqueous solution with <10% total organic residues

RCRA Code: D039

Meth Code: H01 - Transfer Station

Quantity Tons:0.0168Waste Quantity:4Quantity Unit:G

Additional Code 1: Not reported Additional Code 2: Not reported Additional Code 3: Not reported Additional Code 4: Not reported Additional Code 5: Not reported

CERS:

Name: TIRE CHOICE

Address: 23135 HEMLOCK AVE
City,State,Zip: MORENO VALLEY, CA 92557

Site ID: 17842 CERS ID: 10318774

CERS Description: Chemical Storage Facilities

Evaluation:

Eval General Type: Compliance Evaluation Inspection

Eval Date: 02-29-2016 Violations Found: No

Eval Type: Routine done by local agency

Eval Notes: Not reported

Eval Division: Riverside County Department of Env Health

Eval Program: HMRRP Eval Source: CERS,

Eval General Type: Compliance Evaluation Inspection

Eval Date: 08-04-2020

Violations Found: No

Eval Type: Routine done by local agency

Eval Notes: Facility is a auto body shop. Hazardous materials on site: motor oil,

antifreeze, helium and nitrogen.

Eval Division: Riverside County Department of Env Health

Eval Program: HMRRP Eval Source: CERS.

EDR ID Number

Direction Distance

EDR ID Number Elevation Site Database(s) **EPA ID Number**

TIRE CHOICE (Continued) S124400832

Eval General Type: Compliance Evaluation Inspection

02-29-2016 Eval Date:

Violations Found: No

Routine done by local agency Eval Type:

Eval Notes: Not reported

Eval Division: Riverside County Department of Env Health

Eval Program: HW Eval Source: CERS,

Eval General Type: Compliance Evaluation Inspection

Eval Date: 08-04-2020

Violations Found: No

Eval Type: Routine done by local agency

Eval Notes: Facility is an auto body shop. Hazardous waste generated on site: used

> motor oil, used antifreeze, spent lead acid batteries, contaminated absorbent towels, contaminated absorbent material and used oil filters. Facility only has ~ 1 year of consolidated manifest due to

recent ownership change.

Eval Division: Riverside County Department of Env Health

HW Eval Program: Eval Source: CERS,

Coordinates:

17842 Site ID: Facility Name: Tire Choice Env Int Type Code: **HWG** Program ID: 10318774 Coord Name: Not reported

Ref Point Type Desc: Center of a facility or station.,

Latitude: 33.941510 Longitude: -117.259000

Affiliation:

Affiliation Type Desc: **CUPA District**

Entity Name: Riverside Cnty Env Health

Entity Title: Not reported

Affiliation Address: 4065 County Circle Drive, Room 104

Affiliation City: Riverside Affiliation State: CA Affiliation Country: Not reported Affiliation Zip: 92503

Affiliation Phone: (951) 358-5055,

Affiliation Type Desc: Parent Corporation

Entity Name: MNRO Holdings, LLC dba Tire Choice

Entity Title: Not reported Affiliation Address: Not reported Affiliation City: Not reported Affiliation State: Not reported Not reported Affiliation Country: Affiliation Zip: Not reported

Affiliation Phone:

Affiliation Type Desc: **Environmental Contact** Entity Name: Grea Peterson **Entity Title:** Not reported

Direction Distance Elevation

ation Site Database(s) EPA ID Number

TIRE CHOICE (Continued)

Affiliation Address: 200 Holleder Parkway

Affiliation City: Rochester
Affiliation State: NY
Affiliation Country: Not reported
Affiliation Zip: 14615
Affiliation Phone: ,

Affiliation Type Desc: Facility Mailing Address
Entity Name: Mailing Address
Entity Title: Not reported

Affiliation Address: 200 Holleder Parkway

Affiliation City: Rochester
Affiliation State: NY

Affiliation Country: Not reported
Affiliation Zip: 14615
Affiliation Phone: ,

Affiliation Type Desc: Document Preparer

Entity Name: Jack Fisher
Entity Title: Not reported
Affiliation Address: Not reported
Affiliation City: Not reported
Affiliation State: Not reported
Affiliation Country: Not reported
Affiliation Zip: Not reported

Affiliation Phone: ,

Affiliation Type Desc: Operator **Entity Name:** Tire Choice Entity Title: Not reported Affiliation Address: Not reported Affiliation City: Not reported Affiliation State: Not reported Affiliation Country: Not reported Not reported Affiliation Zip: Affiliation Phone: (585) 647-6400,

Affiliation Type Desc: Identification Signer

Entity Name: Jack Fisher

Entity Title: Agent for MNRO Holdings, LLC

Affiliation Address: Not reported
Affiliation City: Not reported
Affiliation State: Not reported
Affiliation Country: Not reported
Affiliation Zip: Not reported

Affiliation Phone:

Affiliation Type Desc: Legal Owner

Entity Name: MNRO Holdings, LLC

Entity Title: Not reported
Affiliation Address: 200 Holleder Parkway

Affiliation City: Rochester
Affiliation State: NY

Affiliation Country: United States
Affiliation Zip: 14615

Affiliation Phone: (585) 647-6400,

EDR ID Number

S124400832

Direction Distance

EDR ID Number Elevation Site Database(s) **EPA ID Number**

TIRE CHOICE (Continued) S124400832

Affiliation Type Desc: **Property Owner**

ABB Development Corporation **Entity Name:**

Entity Title: Not reported

Affiliation Address: 3538 Central Avenue, Suite 200

Affiliation City: Riverside Affiliation State: CA

Affiliation Country: **United States** Affiliation Zip: 92506

Affiliation Phone: (951) 686-1452,

HWTS:

SCHER TIRE INC. / SCHER TIRE #14 Name:

Address: 23135 HEMLOCK AVE

Address 2: Not reported

MORENO VALLEY, CA 92557 City,State,Zip:

EPA ID: CAR000077511 Inactive Date: 06/30/2013 Create Date: 04/03/2001 Last Act Date: Not reported Mailing Name: Not reported Mailing Address: 3863 TYLER ST Mailing Address 2: Not reported

RIVERSIDE, CA 925033430 Mailing City, State, Zip:

Owner Name: SCHER TIRE INC Owner Address: 3863 TYLER ST Owner Address 2: Not reported

Owner City, State, Zip: RIVERSIDE, CA 925033430 Contact Name: **RUSSELL SAMMONS** Contact Address: 3863 TYLER ST

Contact Address 2: Not reported

City, State, Zip: RIVERSIDE, CA 925030000

Facility Status: Inactive Facility Type: **PERMANENT** Category: **FEDERAL** Latitude: 33.942435 Longitude: -117.258775

NAICS:

EPA ID: CAR000077511

Create Date: 2006-11-27 18:30:15.000

NAICS Code: 811118

NAICS Description: Other Automotive Mechanical and Electrical Repair and Maintenance

Issued EPA ID Date: 2001-04-03 00:00:00 Inactive Date: 2013-06-30 00:00:00

Facility Name: SCHER TIRE INC. / SCHER TIRE #14

Facility Address: 23135 HEMLOCK AVE Facility Address 2: Not reported MORENO VALLEY

Facility City: Facility County: Not reported Facility State:

CA

Facility Zip: 925578042

Direction Distance

EDR ID Number Elevation Site **EPA ID Number** Database(s)

B18 CERTIFIED TIRE & SERVICE CENTERS RCRA NonGen / NLR 1024836860 CAL000381302

SSW 23135 HEMLOCK AVE **MORENO VALLEY, CA 92557** < 1/8

RCRA NonGen / NLR:

0.045 mi.

Relative:

239 ft. Site 4 of 4 in cluster B

Lower Date Form Received by Agency: 20180726

Handler Name: **CERTIFIED TIRE & SERVICE CENTERS** Actual:

Handler Address: 23135 HEMLOCK AVE 1656 ft.

Handler City, State, Zip: MORENO VALLEY, CA 92557 EPA ID:

CAL000381302 Contact Name: JEREMY DARROW Contact Address: **IOWA AVE**

Contact City, State, Zip: RIVERSIDE, CA 92507

Contact Telephone: 951-369-0025 Contact Fax: 951-369-0690

JADARROW@CERTIFIEDTIRE.COM Contact Email:

Contact Title: **SUPERVISOR**

EPA Region: 09 Land Type: Private

Federal Waste Generator Description: Not a generator, verified

Non-Notifier: Not reported Biennial Report Cycle: Not reported Accessibility: Not reported Active Site Indicator: Not reported State District Owner: Not reported State District: Not reported Mailing Address: **IOWA AVE**

Mailing City, State, Zip: RIVERSIDE, CA 92507

Owner Name: **CERTIFIED TIRE & SERVICE CENTERS**

Owner Type: Private

Operator Name: **CERTIFIED TIRE & SERVICE CENTERS**

No

Operator Type: Private Short-Term Generator Activity: No Importer Activity: No Mixed Waste Generator: No Transporter Activity: No Transfer Facility Activity: No Recycler Activity with Storage: No Small Quantity On-Site Burner Exemption: No Smelting Melting and Refining Furnace Exemption: No **Underground Injection Control:** No Off-Site Waste Receipt: No Universal Waste Indicator: No Universal Waste Destination Facility:

Federal Universal Waste: No Active Site Fed-Reg Treatment Storage and Disposal Facility: Not reported Active Site Converter Treatment storage and Disposal Facility: Not reported Active Site State-Reg Treatment Storage and Disposal Facility: Not reported

Active Site State-Reg Handler:

Federal Facility Indicator: Not reported

Hazardous Secondary Material Indicator: NN Sub-Part K Indicator: Not reported

Commercial TSD Indicator: No Treatment Storage and Disposal Type: Not reported 2018 GPRA Permit Baseline: Not on the Baseline 2018 GPRA Renewals Baseline: Not on the Baseline Permit Renewals Workload Universe: Not reported

Distance Elevation Site EDR ID Number

Database(s) EPA ID Number

CERTIFIED TIRE & SERVICE CENTERS (Continued)

1024836860

Permit Workload Universe:

Permit Progress Universe:

Post-Closure Workload Universe:

Closure Workload Universe:

Not reported
Not reported
Not reported

202 GPRA Corrective Action Baseline:

Corrective Action Workload Universe:

Subject to Corrective Action Universe:

No
Non-TSDFs Where RCRA CA has Been Imposed Universe:

TSDFs Potentially Subject to CA Under 3004 (u)/(v) Universe:

TSDFs Only Subject to CA under Discretionary Auth Universe:

No

Corrective Action Priority Ranking: No NCAPS ranking

Environmental Control Indicator:

Institutional Control Indicator:

Human Exposure Controls Indicator:

N/A

Groundwater Controls Indicator:

N/A

Operating TSDF Universe:

Full Enforcement Universe:

Not reported

Not reported

Significant Non-Complier Universe: No Unaddressed Significant Non-Complier Universe: No Addressed Significant Non-Complier Universe: No Significant Non-Complier With a Compliance Schedule Universe: No

Financial Assurance Required: Not reported Handler Date of Last Change: 20180726 Recognized Trader-Importer: No Recognized Trader-Exporter: No Importer of Spent Lead Acid Batteries: No Exporter of Spent Lead Acid Batteries: No Recycler Activity Without Storage: No Manifest Broker: No Sub-Part P Indicator: No

Handler - Owner Operator:

Owner/Operator Indicator: Operator

Owner/Operator Name: CERTIFIED TIRE & SERVICE CENTERS

Legal Status: Private

Date Became Current: Not reported

Date Ended Current: Not reported

Owner/Operator Address: 1875 IOWA AVE

Owner/Operator City, State, Zip: RIVERSIDE, CA 92507

Owner/Operator Telephone: 951-369-0025

Owner/Operator Telephone:951-369-0025Owner/Operator Telephone Ext:Not reportedOwner/Operator Fax:951-369-0690

Owner/Operator Email: MSCHOOF@CERTIFIEDTIRE.COM

Owner/Operator Indicator: Owner

Owner/Operator Name: CERTIFIED TIRE & SERVICE CENTERS

Legal Status: Private
Date Became Current: Not reported
Date Ended Current: Not reported
Owner/Operator Address: 1875 IOWA AVE
Owner/Operator City,State,Zip: RIVERSIDE, CA 92507

Owner/Operator Telephone:951-369-0025Owner/Operator Telephone Ext:Not reportedOwner/Operator Fax:951-369-0690

Owner/Operator Email: MSCHOOF@CERTIFIEDTIRE.COM

Direction Distance

EDR ID Number Elevation Site Database(s) **EPA ID Number**

CERTIFIED TIRE & SERVICE CENTERS (Continued)

1024836860

CAL000091473

Historic Generators:

20180726 Receive Date: **CERTIFIED TIRE & SERVICE CENTERS** Handler Name:

Federal Waste Generator Description: Not a generator, verified

State District Owner: Not reported

Large Quantity Handler of Universal Waste: No Recognized Trader Importer: No Recognized Trader Exporter: No Spent Lead Acid Battery Importer: No Spent Lead Acid Battery Exporter: No Current Record: Yes Non Storage Recycler Activity: Nο Electronic Manifest Broker: No

List of NAICS Codes and Descriptions:

NAICS Code: 811111

NAICS Description: GENERAL AUTOMOTIVE REPAIR

Facility Has Received Notices of Violations:

Violations: No Violations Found

Evaluation Action Summary:

Evaluations: No Evaluations Found

C19 MORENO VALLEY ANIMAL HOSPITAL RCRA NonGen / NLR 1024790695 SSW 23051 SUNNYMEAD AVE

< 1/8 **MORENO VALLEY, CA 92553**

0.105 mi.

555 ft. Site 1 of 15 in cluster C Relative: RCRA NonGen / NLR:

Lower Date Form Received by Agency: 19940208 Handler Name: MORENO VALLEY ANIMAL HOSPITAL Actual:

1640 ft. Handler Address: 23051 SUNNYMEAD AVE

Handler City, State, Zip: MORENO VALLEY, CA 92553-0000

EPA ID: CAL000091473

Contact Name: ALBERT M. BRAJICH, DVM/PRES

Contact Address: 1199 P.O BOX

Contact City, State, Zip: MORENO VALLEY, CA 92556-0000

Contact Telephone: 951-242-2112 Contact Fax: 951-924-7284

BRAJDICH@GMAIL.COM Contact Email:

Contact Title: Not reported

EPA Region: 09

Land Type: Not reported

Federal Waste Generator Description: Not a generator, verified

Not reported Non-Notifier: Biennial Report Cycle: Not reported Accessibility: Not reported Active Site Indicator: Handler Activities State District Owner: Not reported State District: Not reported Mailing Address: P.O. BOX 1199

Mailing City, State, Zip: MORENO VALLEY, CA 92556-0000

Owner Name: ALBERT M BRAJDICH

Distance Elevation Site EDR ID Number

Database(s) EPA ID Number

MORENO VALLEY ANIMAL HOSPITAL (Continued)

1024790695

Owner Type: Other

Operator Name: ALBERT M. BRAJICH, DVM/PRES

Operator Type: Other Short-Term Generator Activity: No Importer Activity: No Mixed Waste Generator: No Transporter Activity: No Transfer Facility Activity: Nο Recycler Activity with Storage: No Small Quantity On-Site Burner Exemption: No

Smelting Melting and Refining Furnace Exemption:

Underground Injection Control:

Off-Site Waste Receipt:

Universal Waste Indicator:

Universal Waste Destination Facility:

Federal Universal Waste:

No

Active Site Fed-Reg Treatment Storage and Disposal Facility:
Active Site Converter Treatment storage and Disposal Facility:
Active Site State-Reg Treatment Storage and Disposal Facility:
Not reported
Not reported

Active Site State-Reg Handler: ---

Federal Facility Indicator: Not reported

Hazardous Secondary Material Indicator: N

Sub-Part K Indicator: Not reported

Commercial TSD Indicator: No

Treatment Storage and Disposal Type:

2018 GPRA Permit Baseline:

2018 GPRA Renewals Baseline:

Permit Renewals Workload Universe:

Permit Workload Universe:

Not reported

Not reported

Not reported

Permit Progress Universe:

Post-Closure Workload Universe:

Closure Workload Universe:

Not reported
Not reported
Not reported

202 GPRA Corrective Action Baseline:

Corrective Action Workload Universe:

Subject to Corrective Action Universe:

No
Non-TSDFs Where RCRA CA has Been Imposed Universe:

TSDFs Potentially Subject to CA Under 3004 (u)/(v) Universe:

No
TSDFs Only Subject to CA under Discretionary Auth Universe:

No

Corrective Action Priority Ranking:

No NCAPS ranking

Environmental Control Indicator:

Institutional Control Indicator:

Human Exposure Controls Indicator:

No
Groundwater Controls Indicator:

N/A

Operating TSDF Universe:

Full Enforcement Universe:

Not reported
Not reported

Significant Non-Complier Universe: No Unaddressed Significant Non-Complier Universe: No Addressed Significant Non-Complier Universe: No Significant Non-Complier With a Compliance Schedule Universe: No

Financial Assurance Required: Not reported Handler Date of Last Change: 20180905 Recognized Trader-Importer: No Recognized Trader-Exporter: No Importer of Spent Lead Acid Batteries: No Exporter of Spent Lead Acid Batteries: No Recycler Activity Without Storage: No Manifest Broker: No

Distance

Elevation Site Database(s) EPA ID Number

No

MORENO VALLEY ANIMAL HOSPITAL (Continued)

1024790695

EDR ID Number

Sub-Part P Indicator:

Handler - Owner Operator:

Owner/Operator Indicator: Operator

Owner/Operator Name: ALBERT M. BRAJICH, DVM/PRES

Legal Status: Other
Date Became Current: Not reported
Date Ended Current: Not reported
Owner/Operator Address: 1199 P.O BOX

Owner/Operator City, State, Zip: MORENO VALLEY, CA 92556-0000

Owner/Operator Telephone: 951-242-2112
Owner/Operator Telephone Ext: Not reported
Owner/Operator Fax: Not reported
Owner/Operator Email: Not reported

Owner/Operator Indicator: Owner

Owner/Operator Name: ALBERT M BRAJDICH

Legal Status: Other
Date Became Current: Not reported
Date Ended Current: Not reported

Owner/Operator Address: 23051 SUNNYMEAD BLVD

Owner/Operator City, State, Zip: MORENO VALLEY, CA 92553-0000

Owner/Operator Telephone: 951-242-2112
Owner/Operator Telephone Ext: Not reported
Owner/Operator Fax: Not reported
Owner/Operator Email: Not reported

Historic Generators:

Receive Date: 19940208 Handler Name: MORENO VALLEY ANIMAL HOSPITAL

Federal Waste Generator Description: Not a generator, verified

State District Owner: Not reported

Large Quantity Handler of Universal Waste:

Recognized Trader Importer:

No
Recognized Trader Exporter:

No
Spent Lead Acid Battery Importer:

No
Spent Lead Acid Battery Exporter:

No
Current Record:

Yes

Non Storage Recycler Activity:

Electronic Manifest Broker:

Not reported

Not reported

List of NAICS Codes and Descriptions:

NAICS Code: 54194

NAICS Description: VETERINARY SERVICES

Facility Has Received Notices of Violations:

Violations: No Violations Found

Evaluation Action Summary:

Evaluations: No Evaluations Found

Direction Distance

Distance EDR ID Number Elevation Site EDR ID Number Database(s) EPA ID Number

20 ANTONIO A TAN MD PROFESSIONAL CORPORATION RCRA NonGen / NLR 1026170717
South 12980 FREDERICK ST STE D CAL000454283

South 12980 FREDERICK ST STE D < 1/8 MORENO VALLEY, CA 92553

0.106 mi. 559 ft.

Relative: RCRA NonGen / NLR:

Lower Date Form Received by Agency: 20200422

Actual: Handler Name: ANTONIO A TAN MD PROFESSIONAL CORPORATION
1610 ft. Handler Address: 12980 FREDERICK ST STE D

Handler City, State, Zip: MORENO VALLEY, CA 92553

EPA ID: CAL000454283
Contact Name: RHODA TAN

Contact Address: 12980 FREDERICK ST STE D
Contact City, State, Zip: MORENO VALLEY, CA 92553

 Contact Telephone:
 951-485-2744

 Contact Fax:
 951-485-2749

Contact Email: TANMD1@GMAIL.COM

Contact Title: Not reported EPA Region: 09

Land Type: Not reported

Federal Waste Generator Description: Not a generator, verified

Non-Notifier:

Biennial Report Cycle:

Accessibility:

Active Site Indicator:

State District Owner:

Not reported

Mailing City, State, Zip: MORENO VALLEY, CA 92552

Owner Name: ANTONIO A TAN MD PROFESSIONAL CORP

PO BOX 8227

No

No

Owner Type: Other Operator Name: **RHODA TAN** Operator Type: Other Short-Term Generator Activity: No Importer Activity: No Mixed Waste Generator: No Transporter Activity: No Transfer Facility Activity: No Recycler Activity with Storage: No Small Quantity On-Site Burner Exemption: No Smelting Melting and Refining Furnace Exemption: No **Underground Injection Control:** No Off-Site Waste Receipt: No

Federal Universal Waste:

Active Site Fed-Reg Treatment Storage and Disposal Facility:

Active Site Converter Treatment storage and Disposal Facility:

Active Site State-Reg Treatment Storage and Disposal Facility:

Not reported

Not reported

Active Site State-Reg Handler:

Universal Waste Destination Facility:

Universal Waste Indicator:

Mailing Address:

Federal Facility Indicator: Not reported

Hazardous Secondary Material Indicator: N

Sub-Part K Indicator: Not reported

Commercial TSD Indicator: No

Treatment Storage and Disposal Type:

2018 GPRA Permit Baseline:

2018 GPRA Renewals Baseline:

Not on the Baseline

Permit Renewals Workload Universe:

Not reported

Not reported

Direction Distance Elevation

on Site Database(s) EPA ID Number

ANTONIO A TAN MD PROFESSIONAL CORPORATION (Continued)

1026170717

EDR ID Number

Permit Workload Universe:

Permit Progress Universe:

Post-Closure Workload Universe:

Not reported

Not reported

Not reported

Not reported

Not reported

202 GPRA Corrective Action Baseline:

Corrective Action Workload Universe:

Subject to Corrective Action Universe:

No
Non-TSDFs Where RCRA CA has Been Imposed Universe:

TSDFs Potentially Subject to CA Under 3004 (u)/(v) Universe:

No
TSDFs Only Subject to CA under Discretionary Auth Universe:

No

Corrective Action Priority Ranking: No NCAPS ranking

Environmental Control Indicator:

Institutional Control Indicator:

Human Exposure Controls Indicator:

N/A

Groundwater Controls Indicator:

N/A

Operating TSDF Universe:

Full Enforcement Universe:

Not reported
Not reported

Significant Non-Complier Universe: No Unaddressed Significant Non-Complier Universe: No Addressed Significant Non-Complier Universe: No Significant Non-Complier With a Compliance Schedule Universe: No

Financial Assurance Required: Not reported Handler Date of Last Change: 20200424 Recognized Trader-Importer: No Recognized Trader-Exporter: No Importer of Spent Lead Acid Batteries: No Exporter of Spent Lead Acid Batteries: No Recycler Activity Without Storage: No Manifest Broker: No Sub-Part P Indicator: No

Handler - Owner Operator:

Owner/Operator Indicator:
Owner/Operator Name:
RHODA TAN
Legal Status:
Other
Date Became Current:
Not reported
Date Ended Current:
Not reported

Owner/Operator Address: 12980 FREDERICK ST STE D Owner/Operator City,State,Zip: MORENO VALLEY, CA 92553

Owner/Operator Telephone: 951-485-2744
Owner/Operator Telephone Ext: Not reported
Owner/Operator Fax: Not reported
Owner/Operator Email: Not reported

Owner/Operator Indicator: Owner

Owner/Operator Name: ANTONIO A TAN MD PROFESSIONAL CORP

Legal Status:OtherDate Became Current:Not reportedDate Ended Current:Not reported

Owner/Operator Address: 12980 FREDERICK ST STE D Owner/Operator City, State, Zip: MORENO VALLEY, CA 92553

Owner/Operator Telephone: 951-485-2744
Owner/Operator Telephone Ext: Not reported
Owner/Operator Fax: Not reported
Owner/Operator Email: Not reported

Direction Distance

Distance EDR ID Number Elevation Site EDR ID Number Database(s) EPA ID Number

ANTONIO A TAN MD PROFESSIONAL CORPORATION (Continued)

1026170717

CAL000409572

Historic Generators:

Receive Date: 20200422

Handler Name: ANTONIO A TAN MD PROFESSIONAL CORPORATION Federal Waste Generator Description: Not a generator, verified

State District Owner: Not reported

Large Quantity Handler of Universal Waste:

Recognized Trader Importer:

No
Recognized Trader Exporter:

No
Spent Lead Acid Battery Importer:

No
Spent Lead Acid Battery Exporter:

No
Current Record:

Yes

Non Storage Recycler Activity: Not reported Electronic Manifest Broker: Not reported

List of NAICS Codes and Descriptions:

NAICS Code: 621493

NAICS Description: FREESTANDING AMBULATORY SURGICAL AND EMERGENCY CENTERS

Facility Has Received Notices of Violations:

Violations: No Violations Found

Evaluation Action Summary:

Evaluations: No Evaluations Found

21 SUNNYMEAD VILLAGE DENTAL GROUP RCRA NonGen / NLR 1026054717

SSW 12900 FREDERICK ST < 1/8 MORENO VALLEY, CA 92553

< 1/8 MOF 0.108 mi.

569 ft. Relative: RCRA NonGen / NLR:

LowerDate Form Received by Agency:20150824Actual:Handler Name:SUNNYMEAD VILLAGE DENTAL GROUP

1615 ft. Handler Address: 12900 FREDERICK ST

Handler City, State, Zip: MORENO VALLEY, CA 92553

EPA ID: CAL000409572

Contact Name: BRITTANY DAUGHENBAUGH
Contact Address: 12900 FREDERICK ST
Contact City, State, Zip: MORENO VALLEY, CA 92553

Contact Telephone: 951-242-4777
Contact Fax: 951-243-1331
Contact Email: Not reported
Contact Title: Not reported
EPA Region: 09

Land Type: Not reported

Federal Waste Generator Description: Not a generator, verified

Non-Notifier:Not reportedBiennial Report Cycle:Not reportedAccessibility:Not reportedActive Site Indicator:Not reportedState District Owner:Not reportedState District:Not reported

Mailing Address: 12900 FREDERICK ST
Mailing City, State, Zip: MORENO VALLEY, CA 92553
Owner Name: JAMES HOKYUNG LEE DDS

Distance Elevation Site EDR ID Number

Database(s) EPA ID Number

SUNNYMEAD VILLAGE DENTAL GROUP (Continued)

Federal Universal Waste:

1026054717

Owner Type: Other

Operator Name: BRITTANY DAUGHENBAUGH

No

Operator Type: Other Short-Term Generator Activity: No Importer Activity: No Mixed Waste Generator: No Transporter Activity: No Transfer Facility Activity: Nο Recycler Activity with Storage: No Small Quantity On-Site Burner Exemption: No Nο

Smelting Melting and Refining Furnace Exemption:

Underground Injection Control:

Off-Site Waste Receipt:

Universal Waste Indicator:

Universal Waste Destination Facility:

No

Active Site Fed-Reg Treatment Storage and Disposal Facility:
Active Site Converter Treatment storage and Disposal Facility:
Active Site State-Reg Treatment Storage and Disposal Facility:
Not reported
Not reported

Active Site State-Reg Handler: ---

Federal Facility Indicator: Not reported

Hazardous Secondary Material Indicator: N

Sub-Part K Indicator: Not reported Commercial TSD Indicator: No

Treatment Storage and Disposal Type:

2018 GPRA Permit Baseline:

2018 GPRA Renewals Baseline:

Not on the Baseline

Not on the Baseline

Permit Renewals Workload Universe:

Not reported

Permit Workload Universe:

Permit Progress Universe:

Post-Closure Workload Universe:

Closure Workload Universe:

Not reported
Not reported
Not reported

202 GPRA Corrective Action Baseline:

Corrective Action Workload Universe:

No Subject to Corrective Action Universe:

No Non-TSDFs Where RCRA CA has Been Imposed Universe:

No TSDFs Potentially Subject to CA Under 3004 (u)/(v) Universe:

No TSDFs Only Subject to CA under Discretionary Auth Universe:

No

Corrective Action Priority Ranking: No NCAPS ranking

Environmental Control Indicator:

Institutional Control Indicator:

Human Exposure Controls Indicator:

No
Groundwater Controls Indicator:

N/A

Operating TSDF Universe:

Full Enforcement Universe:

Not reported
Not reported

Significant Non-Complier Universe: No Unaddressed Significant Non-Complier Universe: No Addressed Significant Non-Complier Universe: No Significant Non-Complier With a Compliance Schedule Universe: No

Financial Assurance Required: Not reported Handler Date of Last Change: 20200210 Recognized Trader-Importer: No Recognized Trader-Exporter: No Importer of Spent Lead Acid Batteries: No Exporter of Spent Lead Acid Batteries: No Recycler Activity Without Storage: No Manifest Broker: No

Direction Distance Elevation

ance EDR ID Number vation Site Database(s) EPA ID Number

No

SUNNYMEAD VILLAGE DENTAL GROUP (Continued)

1026054717

Sub-Part P Indicator:

Handler - Owner Operator:

Owner/Operator Indicator: Owner

Owner/Operator Name: JAMES HOKYUNG LEE DDS

Legal Status:OtherDate Became Current:Not reportedDate Ended Current:Not reported

Owner/Operator Address: 12900 FREDERICK ST Owner/Operator City, State, Zip: MORENO VALLEY, CA 92553

Owner/Operator Telephone: 951-242-4777
Owner/Operator Telephone Ext: Not reported
Owner/Operator Fax: Not reported
Owner/Operator Email: Not reported

Owner/Operator Indicator: Operator

Owner/Operator Name: BRITTANY DAUGHENBAUGH

Legal Status: Other
Date Became Current: Not reported
Date Ended Current: Not reported

Owner/Operator Address: 12900 FREDERICK ST Owner/Operator City, State, Zip: MORENO VALLEY, CA 92553

Owner/Operator Telephone: 951-242-4777
Owner/Operator Telephone Ext: Not reported
Owner/Operator Fax: Not reported
Owner/Operator Email: Not reported

Historic Generators:

Receive Date: 20150824 Handler Name: SUNNYMEAD VILLAGE DENTAL GROUP

Federal Waste Generator Description: Not a generator, verified

State District Owner: Not reported

Large Quantity Handler of Universal Waste: No

Recognized Trader Importer:
Recognized Trader Exporter:
Not reported
Spent Lead Acid Battery Importer:
Not reported
Spent Lead Acid Battery Exporter:
Not reported
Current Record:
Yes

Non Storage Recycler Activity: Not reported Electronic Manifest Broker: Not reported

List of NAICS Codes and Descriptions:

NAICS Code: 62121

NAICS Description: OFFICES OF DENTISTS

NAICS Code: 621210

NAICS Description: OFFICES OF DENTISTS

Facility Has Received Notices of Violations:

Violations: No Violations Found

Evaluation Action Summary:

Evaluations: No Evaluations Found

Direction Distance

EDR ID Number Elevation Site Database(s) **EPA ID Number**

HIST CORTESE

C22 **SHELL STATION & FOODMART SWEEPS UST** S101589901 SSW 23050 SUNNYMEAD BLVD **CA FID UST** N/A

MORENO VALLEY, CA 92388 < 1/8 0.115 mi.

609 ft. Site 2 of 15 in cluster C

SWEEPS UST: Relative:

Lower SHELL STATION & FOODMART Name: 23050 SUNNYMEAD BLVD Address: Actual:

MORENO VALLEY City: 1646 ft.

Status: Active Comp Number: 21909 Number:

Board Of Equalization: 44-000074 11-19-92 Referral Date: Action Date: 11-19-92 Created Date: 05-04-89 Owner Tank Id: 001212

SWRCB Tank Id: 33-000-021909-000001

Tank Status: Capacity: 12000 11-19-92 Active Date: Tank Use: M.V. FUEL STG: Ρ Content: LEADED

Number Of Tanks:

Name: SHELL STATION & FOODMART Address: 23050 SUNNYMEAD BLVD

City: MORENO VALLEY

Status: Active Comp Number: 21909 Number:

Board Of Equalization: 44-000074 Referral Date: 11-19-92 Action Date: 11-19-92 05-04-89 Created Date: Owner Tank Id: 001212

SWRCB Tank Id: 33-000-021909-000002

Tank Status: 12000 Capacity: 11-19-92 Active Date: M.V. FUEL Tank Use:

STG:

Content: **REG UNLEADED** Number Of Tanks: Not reported

SHELL STATION & FOODMART Name: Address: 23050 SUNNYMEAD BLVD

City: MORENO VALLEY

Status: Active Comp Number: 21909 Number: Board Of Equalization: 44-000074 Referral Date: 11-19-92 Action Date: 11-19-92 Created Date: 05-04-89 Owner Tank Id: 001212

SWRCB Tank Id: 33-000-021909-000003

Direction Distance

EDR ID Number Elevation Site Database(s) **EPA ID Number**

SHELL STATION & FOODMART (Continued)

S101589901

Tank Status: 12000 Capacity: Active Date: 11-19-92 Tank Use: M.V. FUEL

STG:

REG UNLEADED Content: Number Of Tanks: Not reported

CA FID UST:

Facility ID: 33000649 UTNKA Regulated By: Regulated ID: Not reported Cortese Code: Not reported SIC Code: Not reported Facility Phone: 7142473905 Not reported Mail To: Mailing Address: P O BOX 4492 Mailing Address 2: Not reported

MORENO VALLEY 92388 Mailing City, St, Zip:

Contact: Not reported Contact Phone: Not reported Not reported **DUNs Number:** NPDES Number: Not reported EPA ID: Not reported Not reported Comments: Status: Active

HIST CORTESE:

edr_fname: SHELL SERVICE STATION

edr_fadd1: 23050

City,State,Zip: MORENO VALLEY, CA 92553

Region: **CORTESE** Facility County Code: 33 **LTNKA** Reg By: 083303323T Reg Id:

C23 UST U004358436 **BROTHERS GAS** N/A

ssw 23050 SUNNYMEAD BLVD < 1/8 **MORENO VALLEY, CA 92553**

0.115 mi.

609 ft. Site 3 of 15 in cluster C RIVERSIDE CO. UST: Relative:

Lower Name: **BROTHERS GAS**

Address: 23050 SUNNYMEAD BLVD Actual: City,State,Zip: MORENO VALLEY, CA 92553 1646 ft.

> **RIVERSIDE** Region:

Total Tanks: 3

UST:

Name: **BROTHERS GAS**

23050 SUNNYMEAD BLVD Address: City, State, Zip: MORENO VALLEY, CA 92553

Facility ID:

Permitting Agency: Riverside County Department of Environmental Health

CERSID: 10316215

Direction Distance

Elevation Site Database(s) EPA ID Number

BROTHERS GAS (Continued) U004358436

Latitude: 33.93985 Longitude: -117.2601

Name: SUNNYMEAD SHELL
Address: 23050 SUNNYMEAD BLVD
City,State,Zip: MORENO VALLEY, CA 92553

Facility ID: Not reported

Permitting Agency: Riverside County Department of Environme

CERSID: Not reported Latitude: 33.93985 Longitude: -117.2601

C24 SHELL SERVICE STATION LUST 1006805301
SSW 23050 SUNNYMEAD / FREDERICK CERS HAZ WASTE CAR000125658

SSW 23050 SUNNYMEAD / FREDERICK < 1/8 MORENO VALLEY, CA 92388

0.115 mi. 609 ft. Site 4 of 15 in cluster C

Relative:

Lower
Actual: LUST:
1646 ft. Name

Name: SHELL SUNNYMEAD BLVD
Address: 23050 SUNNYMEAD BLVD
City,State,Zip: MORENO VALLEY, CA 92553
Lead Agency: RIVERSIDE COUNTY LOP

Case Type: LUST Cleanup Site

Geo Track: http://geotracker.waterboards.ca.gov/profile_report.asp?global_id=T0606500557

Global Id: T0606500557
Latitude: 33.939709325
Longitude: -117.2592875

Status: Completed - Case Closed

 Status Date:
 04/14/2010

 Case Worker:
 SCB

 RB Case Number:
 083303323T

Local Agency: RIVERSIDE COUNTY LOP File Location: Local Agency Warehouse

Local Case Number: 9814760

Potential Media Affect: Aquifer used for drinking water supply

Potential Contaminants of Concern: Gasoline

Site History: ***Data prior to 2005 does not appear in GeoTracker. Consult agency

files for all site data*** Release: September 1998 Contaminant

concentrations up to 8,400 ppm TPHg, 11 ppm B, 116 ppm T, 263 ppm E, 1080 ppm X and 36 ppm MTBE were detected in soil samples collected under the dispensers during UST system upgrades. Site was entered into LOP. April 2002 UST system piping was upgraded and the remote-fill for the USTs was removed. Multiple soil samples were impacted, with the highest concentrations in the remote fill area

(5500 ppm TPHg, 83 ppm T, 45 ppm E, 560 ppm X, 42 ppm MTBE and 120 ppm TBA in sample SF-1). Assessment: Between 2001 and 2006 a total of 10 soil borings were drilled and two SVE wells, 11 GW mon wells, five air sparge wells and one combination SVE/GW monitoring well were installed. Subsurface materials observed were silty sand, sand, and clayey sand to greater than 100 feet. Highest concentrations were located south and west of the USTs and near the northeastern dispenser island. Maximum concentrations are listed in Section III above. Groundwater Monitoring: Quarterly groundwater monitoring has been conducted from 2002 to 2009. Water levels have fluctuated from 75 to 83 ft bgs with flow directions consistently to the southeast.

EDR ID Number

CERS TANKS

Cortese CERS

HWTS

RCRA NonGen / NLR

Distance EDR ID Number Elevation Site EDR ID Number Database(s) EPA ID Number

SHELL SERVICE STATION (Continued)

1006805301

GW concentrations have decreased significantly as follows: TPHg concentrations were a maximum of 110,000 ppb in June 2003 and have dropped to below detection limits, MTBE concentrations were a maximum of 88,000 ppb in June 2003 and have dropped to 4.3 ppb (MW-2), and TBA concentrations were a maximum of 2800 ppb in December 2004 and have dropped to below detection limits. Remediation: A 45-hr High Vacuum Extraction pilot test was conducted in 2004. Approximately 38 lb of hydrocarbons were removed during the test and the radius of influence (ROI) was calculated to be approximately 32 ft. A fixed soil vapor extraction (SVE) system was installed and SVE operations were conducted from 7/12/2006 to 7/10/2007 using four SVE wells (MW-2A, MW-2B, MW-2C, and MW-3). The remediation system operated a total of 6824 hours and removed 1694 lb total hydrocarbons as gasoline (TPHg), 135 lb MTBE and negligible amounts of other VOCs. Vapor concentrations were reduced from 870 ppmV to 7.5 ppmV TPHg and 92 ppmV to 0.14 ppmV MTBE. Other VOCs were less than 20 ppm at the beginning of operations and quickly decreased. Verification: Vapor verification - SVE rebound testing was conducted in April 2008 after system non-operation for approximately nine months. The system operated approximately seven days and removed 8.3 lb TPHg and 0 lb MTBE. The maximum vapor concentrations were: 37 ppmV TPHg and less than 0.7 ppmV for each of the other constituents tested using EPA Method 8260 full scan. Soil verification - October 2008: Four confirmation soil borings (CB-3 through CB-6) were drilled to 80 -85 ft bgs. Six confirmation soil borings were proposed, however, only four were able to be drilled due to underground utility obstructions. Soil samples were collected at 5-foot depth intervals to ~80 ft bgs. Groundwater was encountered at 79 ft bgs. Except for one sample, all soil samples from CB-3, CB-4, CB-5 and CB-6 were below the detection limits for all constituents tested using EPA Methods 8015M and 8260B-full scan. The one detection was 0.085 ppm MTBE at 35 ft bgs in CB-6. Estimated mass remaining based on detection at 35 ft is 0.02 lb MTBE. A 4.5-hour SVE test was conducted on MW-1 since confirmation drilling could not be conducted in this area and it was at the limits of the radius of influence of SVE operations. MW-1 screened 70-100 ft bgs. Maximum soil vapors concentrations from MW-1 were: ND<1.5 ppm TPHq, 1.5 ppbV B, 4.2 ppbV T, 0.69 ppbV E, 0.94 ppbV X, ND<2 ppbV MTBE, other oxygenates ND, 17 ppbV Ethanol. Delta states that any residual soil impacts in this area remain inaccessible to human contact as they are located beneath asphalt and concrete and are in proximity to the USTs and other utilities. Groundwater verification Over one year of post-remediation groundwater monitoring has been conducted. All wells have been very close to or below the detection limits for TPHg, BTXE, oxygenates and 8260 VOCs for over a year. The Q3-2009 groundwater sampling event showed that all wells were non-detect for all constituents tested except MTBE (4.3 ppb in MW-2). Other information: UST system currently installed and operating at the site. CASE CLOSED: 04/14/2010

LUST:

Global Id: T0606500557

Contact Type: Local Agency Caseworker
Contact Name: SHARON BOLTINGHOUSE
Organization Name: RIVERSIDE COUNTY LOP
Address: 3880 LEMON ST SUITE 200

City: RIVERSIDE
Email: sbolting@rivco.org
Phone Number: 9519558980

Direction Distance

Elevation Site Database(s) EPA ID Number

SHELL SERVICE STATION (Continued)

1006805301

EDR ID Number

Global Id: T0606500557

Contact Type: Regional Board Caseworker Contact Name: CARL BERNHARDT

Organization Name: SANTA ANA RWQCB (REGION 8)
Address: 3737 MAIN STREET, SUITE 500

City: RIVERSIDE

Email: carl.bernhardt@waterboards.ca.gov

Phone Number: 9517824495

LUST:

Global Id: T0606500557
Action Type: ENFORCEMENT
Date: 04/14/2010

Action: Closure/No Further Action Letter - #RCDEH Closure

 Global Id:
 T0606500557

 Action Type:
 Other

 Date:
 12/03/1998

 Action:
 Leak Discovery

 Global Id:
 T0606500557

 Action Type:
 RESPONSE

 Date:
 12/05/2008

Action: Other Report / Document

Global Id: T0606500557
Action Type: RESPONSE
Date: 10/06/2008

Action: Monitoring Report - Quarterly

 Global Id:
 T0606500557

 Action Type:
 RESPONSE

 Date:
 06/13/2008

Action: Other Report / Document

 Global Id:
 T0606500557

 Action Type:
 ENFORCEMENT

 Date:
 07/10/2007

Action: Technical Correspondence / Assistance / Other - #RCDEH 071007

 Global Id:
 T0606500557

 Action Type:
 ENFORCEMENT

 Date:
 04/09/2007

Action: Technical Correspondence / Assistance / Other - #04/09/07

 Global Id:
 T0606500557

 Action Type:
 ENFORCEMENT

 Date:
 09/04/2007

 Action:
 File review

 Global Id:
 T0606500557

 Action Type:
 ENFORCEMENT

 Date:
 04/11/2008

Action: Staff Letter - #RCDEH041108

Global Id: T0606500557 Action Type: ENFORCEMENT

Direction Distance

Elevation Site Database(s) EPA ID Number

SHELL SERVICE STATION (Continued)

1006805301

EDR ID Number

Date: 09/17/2008 Action: File review

 Global Id:
 T0606500557

 Action Type:
 ENFORCEMENT

 Date:
 02/06/2009

 Action:
 File review

 Global Id:
 T0606500557

 Action Type:
 ENFORCEMENT

 Date:
 03/09/2009

Action: Staff Letter - #RCDEH 030909

Global Id: T0606500557
Action Type: ENFORCEMENT
Date: 10/15/2008

Action: Staff Letter - #RCDEH 101508

Global Id: T0606500557
Action Type: ENFORCEMENT
Date: 04/13/2010

Action: Other Report - #UST Sample Analytical Report

 Global Id:
 T0606500557

 Action Type:
 RESPONSE

 Date:
 06/08/2007

Action: Other Report / Document

 Global Id:
 T0606500557

 Action Type:
 RESPONSE

 Date:
 07/15/2008

Action: Monitoring Report - Quarterly

 Global Id:
 T0606500557

 Action Type:
 REMEDIATION

 Date:
 07/12/2006

Action: Soil Vapor Extraction (SVE)

 Global Id:
 T0606500557

 Action Type:
 REMEDIATION

 Date:
 07/12/2006

Action: In Situ Physical/Chemical Treatment (other than SVE)

Global Id: T0606500557
Action Type: ENFORCEMENT
Date: 06/19/2009

Action: Staff Letter - #RCDEH 061909

Global Id: T0606500557
Action Type: ENFORCEMENT
Date: 04/13/2010

Action: File review - #RCDEH Upload Site File 11/3/2010

Global Id: T0606500557
Action Type: ENFORCEMENT
Date: 12/31/2009

Action: Staff Letter - #RCDEH 123109

Direction Distance

Elevation Site Database(s) EPA ID Number

SHELL SERVICE STATION (Continued)

1006805301

EDR ID Number

 Global Id:
 T0606500557

 Action Type:
 Other

 Date:
 12/11/1998

 Action:
 Leak Reported

Global Id: T0606500557
Action Type: RESPONSE
Date: 03/26/2010

Action: Well Destruction Report

 Global Id:
 T0606500557

 Action Type:
 RESPONSE

 Date:
 04/15/2008

Action: Monitoring Report - Quarterly

 Global Id:
 T0606500557

 Action Type:
 RESPONSE

 Date:
 01/15/2010

Action: Monitoring Report - Quarterly

Global Id: T0606500557
Action Type: RESPONSE
Date: 01/15/2009

Action: Monitoring Report - Quarterly

Global Id: T0606500557
Action Type: RESPONSE
Date: 04/24/2009

Action: Other Report / Document

 Global Id:
 T0606500557

 Action Type:
 RESPONSE

 Date:
 04/24/2009

 Action:
 Request for Closure

 Global Id:
 T0606500557

 Action Type:
 RESPONSE

 Date:
 08/14/2009

Action: Other Report / Document

 Global Id:
 T0606500557

 Action Type:
 RESPONSE

 Date:
 10/15/2007

Action: Monitoring Report - Quarterly

 Global Id:
 T0606500557

 Action Type:
 Other

 Date:
 09/08/1998

 Action:
 Leak Stopped

 Global Id:
 T0606500557

 Action Type:
 RESPONSE

 Date:
 04/15/2009

Action: Monitoring Report - Quarterly

Global Id: T0606500557
Action Type: RESPONSE

Direction Distance

Elevation Site Database(s) EPA ID Number

SHELL SERVICE STATION (Continued)

1006805301

EDR ID Number

Date: 10/15/2009

Action: Monitoring Report - Semi-Annually

 Global Id:
 T0606500557

 Action Type:
 RESPONSE

 Date:
 07/15/2009

Action: Monitoring Report - Quarterly

 Global Id:
 T0606500557

 Action Type:
 RESPONSE

 Date:
 10/15/2009

Action: Monitoring Report - Quarterly

 Global Id:
 T0606500557

 Action Type:
 RESPONSE

 Date:
 02/19/2010

Action: Other Report / Document

 Global Id:
 T0606500557

 Action Type:
 RESPONSE

 Date:
 01/15/2008

Action: Monitoring Report - Quarterly

 Global Id:
 T0606500557

 Action Type:
 ENFORCEMENT

 Date:
 08/13/2009

Action: Staff Letter - #RCDEH081309

 Global Id:
 T0606500557

 Action Type:
 ENFORCEMENT

 Date:
 12/31/2009

Action: LOP Case Closure Summary to RB

 Global Id:
 T0606500557

 Action Type:
 ENFORCEMENT

 Date:
 01/26/2010

Action: Staff Letter - #RCDEH 012610

LUST:

Global Id: T0606500557

Status: Open - Case Begin Date

Status Date: 09/08/1998

Global Id: T0606500557

Status: Open - Site Assessment

Status Date: 12/04/1998

Global Id: T0606500557

Status: Open - Site Assessment

Status Date: 04/26/2001

Global Id: T0606500557
Status: Open - Remediation

Status Date: 03/11/2005

Global Id: T0606500557

Status: Open - Verification Monitoring

Direction Distance

Elevation Site Database(s) EPA ID Number

SHELL SERVICE STATION (Continued)

1006805301

EDR ID Number

Status Date: 04/11/2008

Global Id: T0606500557

Status: Completed - Case Closed

Status Date: 04/14/2010

RIVERSIDE CO. LUST:

Name: SHELL SUNNYMEAD BLVD
Address: 23050 SUNNYMEAD BLVD
City,State,Zip: MORENO VALLEY, CA

Region: RIVERSIDE Facility ID: 9814760 Employee: Boltinghous-LOP

Site Closed: Yes

Case Type: Drinking Water Aquifer affected Facility Status: closed/action completed

Casetype Decode: An Aquifer used for Drinking Water supply has been contaminated.

Fstatus Decode: Closed/Action completed

CERS HAZ WASTE:

Name: BROTHERS GAS

Address: 23050 SUNNYMEAD BLVD
City,State,Zip: MORENO VALLEY, CA 92553

Site ID: 403199 CERS ID: 10316215

CERS Description: Hazardous Waste Generator

CERS TANKS:

Name: BROTHERS GAS

Address: 23050 SUNNYMEAD BLVD
City,State,Zip: MORENO VALLEY, CA 92553

Site ID: 403199 CERS ID: 10316215

CERS Description: Underground Storage Tank

RCRA NonGen / NLR:

Date Form Received by Agency: 20170403

Handler Name: SHELL SERVICE STATION

Handler Address: 23050 SUNNYMEAD / FREDERICK Handler City, State, Zip: MORENO VALLEY, CA 92388

EPA ID: CAR000125658

Contact Name: FRANCISCO O BERNAL

Contact Address:Not reportedContact City, State, Zip:Not reportedContact Telephone:818-759-7910Contact Fax:Not reported

Contact Email: FOBERNAL@SHELLOPUS.COM

Contact Title: Not reported EPA Region: 09
Land Type: Private

Federal Waste Generator Description: Not a generator, verified

Non-Notifier:

Biennial Report Cycle:

Accessibility:

Not reported

Not reported

Not reported

Distance

Elevation Site Database(s) EPA ID Number

SHELL SERVICE STATION (Continued)

1006805301

EDR ID Number

Active Site Indicator:
State District Owner:
Not reported
State District:
Not reported
Not reported

Mailing Address: SHELL OIL PRODUCTS US Mailing City, State, Zip: HOUSTON, TX 77067-2508

Owner Name: EQUILON ENTERPRISES LLC DBA SHELL OIL PR

Owner Type: Private

Operator Name: SHELL OIL PRODUCTS US

Operator Type: Private Short-Term Generator Activity: No Importer Activity: No Mixed Waste Generator: No Transporter Activity: No Transfer Facility Activity: No Recycler Activity with Storage: No Small Quantity On-Site Burner Exemption: No Smelting Melting and Refining Furnace Exemption: Nο **Underground Injection Control:** No Off-Site Waste Receipt: No Universal Waste Indicator: No Universal Waste Destination Facility: No Federal Universal Waste: No

Active Site Fed-Reg Treatment Storage and Disposal Facility:
Active Site Converter Treatment storage and Disposal Facility:
Active Site State-Reg Treatment Storage and Disposal Facility:

Not reported
Not reported
Not reported

Active Site State-Reg Handler:

Federal Facility Indicator: Not reported

Hazardous Secondary Material Indicator: NN

Sub-Part K Indicator: Not reported

Commercial TSD Indicator: No

Treatment Storage and Disposal Type: Not reported 2018 GPRA Permit Baseline: Not on the Baseline 2018 GPRA Renewals Baseline: Not on the Baseline Permit Renewals Workload Universe: Not reported Not reported Permit Workload Universe: Permit Progress Universe: Not reported Post-Closure Workload Universe: Not reported Closure Workload Universe: Not reported

202 GPRA Corrective Action Baseline:

Corrective Action Workload Universe:

Subject to Corrective Action Universe:

No
Non-TSDFs Where RCRA CA has Been Imposed Universe:

TSDFs Potentially Subject to CA Under 3004 (u)/(v) Universe:

TSDFs Only Subject to CA under Discretionary Auth Universe:

No

Corrective Action Priority Ranking: No NCAPS ranking

Environmental Control Indicator:

Institutional Control Indicator:

No
Human Exposure Controls Indicator:

N/A
Groundwater Controls Indicator:

N/A

Operating TSDF Universe:

Not reported
Full Enforcement Universe:

Not reported

Significant Non-Complier Universe: No
Unaddressed Significant Non-Complier Universe: No
Addressed Significant Non-Complier Universe: No
Significant Non-Complier With a Compliance Schedule Universe: No

Financial Assurance Required:

Handler Date of Last Change:

Not reported
20170412

Distance Elevation Site EDR ID Number

Database(s) EPA ID Number

SHELL SERVICE STATION (Continued)

1006805301

Recognized Trader-Importer:

Recognized Trader-Exporter:

No
Importer of Spent Lead Acid Batteries:

No
Exporter of Spent Lead Acid Batteries:

No

Recycler Activity Without Storage: Not reported Manifest Broker: Not reported

Sub-Part P Indicator: No

Biennial: List of Years

Year: 2003

Click Here for Biennial Reporting System Data:

Hazardous Waste Summary:

Waste Code: D001

Waste Description: IGNITABLE WASTE

Waste Code: D018
Waste Description: BENZENE

Handler - Owner Operator:

Owner/Operator Indicator: Owner

Owner/Operator Name: EQUILON ENTERPRISES LLC DBA SHELL OIL PR

Legal Status:PrivateDate Became Current:19980801Date Ended Current:Not reportedOwner/Operator Address:PO BOX 2648Owner/Operator City, State, Zip:HOUSTON, TX 77252

Owner/Operator Telephone:

Owner/Operator Telephone Ext:

Owner/Operator Fax:

Owner/Operator Email:

Not reported

Not reported

Not reported

Owner/Operator Indicator: Owner

Owner/Operator Name: EQUILON ENTERPRISES L L C

Legal Status: Private
Date Became Current: Not reported
Date Ended Current: Not reported
Owner/Operator Address: P O BOX 2648

Owner/Operator City, State, Zip: HOUSTON, TX 77252-2648

Owner/Operator Telephone: 713-241-5036
Owner/Operator Telephone Ext: Not reported
Owner/Operator Fax: Not reported
Owner/Operator Email: Not reported

Owner/Operator Indicator: Owner

Owner/Operator Name: EQUILON ENTERPRISES LLC DBA SHELL OIL PR

Legal Status:PrivateDate Became Current:19980801Date Ended Current:Not reportedOwner/Operator Address:PO BOX 2648Owner/Operator City, State, Zip:HOUSTON, TX 77252

Owner/Operator Telephone:

Owner/Operator Telephone Ext:

Owner/Operator Fax:

Owner/Operator Email:

Not reported

Not reported

Not reported

Direction Distance

EDR ID Number Elevation Site Database(s) **EPA ID Number**

SHELL SERVICE STATION (Continued)

1006805301

Owner/Operator Indicator: Operator

SHELL OIL PRODUCTS US Owner/Operator Name:

Legal Status: Private Date Became Current: 19980801 Date Ended Current: Not reported Not reported Owner/Operator Address: Owner/Operator City, State, Zip: Not reported Owner/Operator Telephone: Not reported Owner/Operator Telephone Ext: Not reported Owner/Operator Fax: Not reported Owner/Operator Email: Not reported

Owner/Operator Indicator: Operator

Owner/Operator Name: SHELL OIL PRODUCTS US

Legal Status: Private Date Became Current: 19980801 Date Ended Current: Not reported Owner/Operator Address: Not reported Owner/Operator City, State, Zip: Not reported Owner/Operator Telephone: Not reported Owner/Operator Telephone Ext: Not reported Owner/Operator Fax: Not reported Owner/Operator Email: Not reported

Owner/Operator Indicator: Operator

SHELL OIL PRODUCTS US Owner/Operator Name:

Legal Status: Private Date Became Current: 19980801 **Date Ended Current:** Not reported Owner/Operator Address: Not reported Owner/Operator City, State, Zip: Not reported Owner/Operator Telephone: Not reported Owner/Operator Telephone Ext: Not reported Not reported Owner/Operator Fax: Owner/Operator Email: Not reported

Owner/Operator Indicator: Owner

EQUILON ENTERPRISES LLC DBA SHELL OIL PR Owner/Operator Name:

Legal Status: Private Date Became Current: 19980801 **Date Ended Current:** Not reported Owner/Operator Address: PO BOX 2648 Owner/Operator City, State, Zip: HOUSTON, TX 77252

Owner/Operator Telephone: Not reported Owner/Operator Telephone Ext: Not reported

Owner/Operator Fax: Not reported Owner/Operator Email: Not reported

Historic Generators:

Receive Date: 20040226

Handler Name: SHELL SERVICE STATION

Federal Waste Generator Description: **Small Quantity Generator**

State District Owner: Not reported

Large Quantity Handler of Universal Waste: No Recognized Trader Importer: No Recognized Trader Exporter: No Spent Lead Acid Battery Importer: No

Distance Elevation

Site Database(s) EPA ID Number

SHELL SERVICE STATION (Continued)

1006805301

EDR ID Number

Spent Lead Acid Battery Exporter: No Current Record: No

Non Storage Recycler Activity: Not reported Electronic Manifest Broker: Not reported

Receive Date: 20020814

Handler Name: SHELL SERVICE STATION

Federal Waste Generator Description: Small Quantity Generator

State District Owner: Not reported

Large Quantity Handler of Universal Waste:

Recognized Trader Importer:

No
Recognized Trader Exporter:

No
Spent Lead Acid Battery Importer:

No
Spent Lead Acid Battery Exporter:

No
Current Record:

No

Non Storage Recycler Activity: Not reported Electronic Manifest Broker: Not reported

Receive Date: 20170403

Handler Name: SHELL SERVICE STATION

Federal Waste Generator Description: Not a generator, verified

State District Owner: Not reported

Large Quantity Handler of Universal Waste:

Recognized Trader Importer:

No
Recognized Trader Exporter:

No
Spent Lead Acid Battery Importer:

No
Spent Lead Acid Battery Exporter:

No
Current Record:

No

Non Storage Recycler Activity: Not reported Electronic Manifest Broker: Not reported

Receive Date: 20040226

Handler Name: SHELL SERVICE STATION

Federal Waste Generator Description: Large Quantity Generator

State District Owner: Not reported

Large Quantity Handler of Universal Waste: No Recognized Trader Importer: No Recognized Trader Exporter: No Spent Lead Acid Battery Importer: No Spent Lead Acid Battery Exporter: No Current Record: No

Non Storage Recycler Activity: Not reported Electronic Manifest Broker: Not reported

List of NAICS Codes and Descriptions:

NAICS Code: 44711

NAICS Description: GASOLINE STATIONS WITH CONVENIENCE STORES

Facility Has Received Notices of Violations:

Violations: No Violations Found

Evaluation Action Summary:

Evaluations: No Evaluations Found

Direction Distance

Elevation Site Database(s) EPA ID Number

SHELL SERVICE STATION (Continued)

1006805301

EDR ID Number

CORTESE:

Name: SHELL SUNNYMEAD BLVD
Address: 23050 SUNNYMEAD BLVD
City,State,Zip: MORENO VALLEY, CA 92553

Region: CORTESE
Envirostor Id: Not reported
Global ID: T0606500557

Site/Facility Type: LUST CLEANUP SITE

Cleanup Status: COMPLETED - CASE CLOSED

Status Date: Not reported Site Code: Not reported Not reported Latitude: Not reported Longitude: Owner: Not reported Enf Type: Not reported Swat R: Not reported Flag: active Order No: Not reported Waste Discharge System No: Not reported Not reported Effective Date: Region 2: Not reported WID Id: Not reported Solid Waste Id No: Not reported Waste Management Uit Name: Not reported File Name: Active Open

CERS:

Name: BROTHERS GAS

Address: 23050 SUNNYMEAD BLVD City, State, Zip: MORENO VALLEY, CA 92553

Site ID: 403199 CERS ID: 10316215

CERS Description: Chemical Storage Facilities

Violations:

Site ID: 403199
Site Name: Brothers Gas
Violation Date: 04-13-2020

Citation: HSC 6.95 25505(a)(4) - California Health and Safety Code, Chapter

6.95, Section(s) 25505(a)(4)

Violation Description: Failure to provide initial and annual training to all employees in

safety procedures in the event of a release or threatened release of a hazardous material or failure to document and maintain training

records for a minimum of three years.

Violation Notes: Returned to compliance on 09/08/2020. OBSERVATION: No training records

observed/provided during inspection for the Hazardous Materials Business Plan (HMBP) program. Observed UST Designated Operator training conducted May 16, 2019 that was not specific to the HMBP program and did not address carbon dioxide and car wash chemicals. CORRECTIVE ACTION: Owner/operator shall provide training to all employees. Documentation shall be retained and be made available for

inspection for a minimum period of 3 years from the date of the training. Ensure training is specific to the HMBP program and

addresses all hazardous materials on site. Riverside County Department of Env Health

Violation Division: Riverside County Department of Env Health

Violation Program: HMRRP Violation Source: CERS,

Distance Elevation

Elevation Site Database(s) EPA ID Number

SHELL SERVICE STATION (Continued)

1006805301

EDR ID Number

 Site ID:
 403199

 Site Name:
 Brothers Gas

 Violation Date:
 04-13-2020

Citation: 23 CCR 16 2711(a)(8) - California Code of Regulations, Title 23,

Chapter 16, Section(s) 2711(a)(8)

Violation Description: Failure to submit or maintain a current facility plot plan.

Violation Notes: Returned to compliance on 09/08/2020. OBSERVATION: Observed site plot

plan to be inaccurate and/or incomplete with missing required

information. The plan failed to show UST monitoring sensors and their respective locations. CORRECTIVE ACTION: Owner/operator shall update

the facility site plot plan making sure all required information is documented on the map (sensor locations) and submit in CERS

maintaining a copy on site and available for review.

Violation Division: Riverside County Department of Env Health

Violation Program: UST Violation Source: UST CERS,

 Site ID:
 403199

 Site Name:
 Brothers Gas

 Violation Date:
 07-26-2021

Citation: 22 CCR 12 66262.34(f) - California Code of Regulations, Title 22,

Chapter 12, Section(s) 66262.34(f)

Violation Description: Failure to properly label hazardous waste accumulation containers and

portable tanks with the following requirements: "Hazardous Waste", name and address of the generator, physical and chemical characteristics of the Hazardous Waste, and starting accumulation

date.

Violation Notes: Returned to compliance on 12/06/2021. OBSERVATION: Observed faded

labels on the 2 full black 55 gallon steel containers located behind the car wash. CORRECTIVE ACTION: Owner/operator shall re-label hazardous waste containers with all the required information. Label shall include at least: the words "hazardous waste", generator name and address, accumulation start date, composition and physical state of waste, and hazardous property statement. Submit photos to this

department, if applicable.

Violation Division: Riverside County Department of Env Health

Violation Program: HW
Violation Source: CERS,

 Site ID:
 403199

 Site Name:
 Brothers Gas

 Violation Date:
 04-13-2020

Citation: 23 CCR 16 2712(b)(2) - California Code of Regulations, Title 23,

Chapter 16, Section(s) 2712(b)(2)

Violation Description: Failure to maintain monitoring records for release detection and/or

maintain records of appropriate follow-up actions.

Violation Notes: Returned to compliance on 09/08/2020. OBSERVATION: No alarm history is

available for the UST monitoring system since December 2019. On site interview with facility personnel and DO Monthly Inspection records indicate that there was a software upgrade conducted in December 2019 which wiped away the alarm history. Facility failed to conduct a "cold start" monitoring certification after the software upgrade to verify sensor functionality. Observed DO Monthly Inspection reports and alarm set up verifying the sensors had been programmed into the system, however no alarm history was available. CORRECTIVE ACTION:

Owner/operator shall ensure a "cold start" monitoring certification is conducted immediately after a software upgrade to ensure sensor

Distance EDR ID Number Elevation Site EDR ID Number Database(s) EPA ID Number

SHELL SERVICE STATION (Continued)

1006805301

functionality.

Violation Division: Riverside County Department of Env Health

Violation Program: UST Violation Source: UST CERS,

 Site ID:
 403199

 Site Name:
 Brothers Gas

 Violation Date:
 08-31-2021

Citation: 40 CFR 1 262.34(d)(5)(ii) - U.S. Code of Federal Regulations, Title

40, Chapter 1, Section(s) 262.34(d)(5)(ii)

Violation Description: Failure to post the following information next to the telephone: (A)

The name and telephone number of the emergency coordinator; (B) Location of fire extinguishers and spill control material, and, if present, fire alarm; and (C) The telephone number of the fire

department, unless the facility has a direct alarm.

Violation Notes: Returned to compliance on 11/08/2021. Please reference original

inspection for violation details.

Violation Division: Riverside County Department of Env Health

Violation Program: HW
Violation Source: CERS,

 Site ID:
 403199

 Site Name:
 Brothers Gas

 Violation Date:
 07-26-2021

Citation: HSC 6.5 25123.3(h)(1) - California Health and Safety Code, Chapter

6.5, Section(s) 25123.3(h)(1)

Violation Description: Failure to send hazardous waste offsite for treatment, storage, or

disposal within 180 days (or 270 days if waste is transported over 200 miles) for a generator who generates less than 1000 kilogram per month

if all of the following conditions are met: (1) The quantity of

hazardous waste accumulated onsite never exceeds 6,000 kilograms. (2) The generator complies with the requirements of 40 Code of Federal Regulations section 262.34(d), (e) and (f). (3) The generator does not hold acutely hazardous waste or extremely hazardous waste in an amount

greater than one kilogram for more than 90 days.

Violation Notes: Returned to compliance on 12/06/2021. OBSERVATION: Observed 2 full

black 55 gallon steel containers located behind the car wash without an accumulation start date. CORRECTIVE ACTION: Owner/operator shall ensure all hazardous wastes are transported off site within 180 days of the accumulation start date. Owner/operator shall have the 2 full black 55 gallon steel containers located behind the car wash hazardous

waste properly hauled off site by a registered hazardous waste

transporter.

Violation Division: Riverside County Department of Env Health

Violation Program: HW Violation Source: CERS,

 Site ID:
 403199

 Site Name:
 Brothers Gas

 Violation Date:
 08-31-2021

Citation: 22 CCR 12 66262.34(f) - California Code of Regulations, Title 22,

Chapter 12, Section(s) 66262.34(f)

Violation Description: Failure to properly label hazardous waste accumulation containers and

portable tanks with the following requirements: "Hazardous Waste", name and address of the generator, physical and chemical

characteristics of the Hazardous Waste, and starting accumulation

date.

Distance EDR ID Number
Elevation Site EDR ID Number
Database(s) EPA ID Number

SHELL SERVICE STATION (Continued)

1006805301

Violation Notes: Returned to compliance on 12/06/2021. Please reference original

inspection for violation details.

Violation Division: Riverside County Department of Env Health

Violation Program: HW
Violation Source: CERS,

Site ID: 403199
Site Name: Brothers Gas
Violation Date: 06-15-2020

Citation: 23 CCR 16 2712(b)(2) - California Code of Regulations, Title 23,

Chapter 16, Section(s) 2712(b)(2)

Violation Description: Failure to maintain monitoring records for release detection and/or

maintain records of appropriate follow-up actions.

Violation Notes: Returned to compliance on 09/08/2020. Please see detailed violations

comments on routine inspection dated April 13, 2020.

Violation Division: Riverside County Department of Env Health

Violation Program: UST Violation Source: CERS,

 Site ID:
 403199

 Site Name:
 Brothers Gas

 Violation Date:
 08-31-2021

Citation: HSC 6.95 25508(a)(3) - California Health and Safety Code, Chapter

6.95, Section(s) 25508(a)(3)

Violation Description: Failure to complete and electronically submit hazardous material

inventory information for all reportable hazardous materials on site

at or above reportable quantities.

Violation Notes: Returned to compliance on 10/19/2021. Please reference original

inspection for violation details.

Violation Division: Riverside County Department of Env Health

Violation Program: HMRRP Violation Source: CERS,

Site ID: 403199
Site Name: Brothers Gas
Violation Date: 04-13-2020

Citation: 40 CFR 1 265.174 - U.S. Code of Federal Regulations, Title 40, Chapter

1, Section(s) 265.174

Violation Description: Failure to inspect hazardous waste storage areas at least weekly and

look for leaking and deteriorating containers.

Violation Notes: Returned to compliance on 06/15/2020. OBSERVATION: Observed the

presence of multiple hazardous waste violations at this facility. The presence of multiple violations indicates that inspections of the

hazardous waste areas are not being conducted. CORRECTIVE ACTION: Owner/operator shall conduct weekly inspections of all hazardous waste

storage areas.

Violation Division: Riverside County Department of Env Health

Violation Program: HW Violation Source: CERS,

Site ID: 403199
Site Name: Brothers Gas
Violation Date: 07-26-2021
Citation: Un-Specified

Violation Description: Business Plan Program - Operations/Maintenance - General Local

Ordinance

Violation Notes: Returned to compliance on 12/06/2021. OBSERVATION: Required NFPA-704

Distance EDR ID Number Elevation Site EDR ID Number Database(s) EPA ID Number

SHELL SERVICE STATION (Continued)

1006805301

signs were not posted. CORRECTIVE ACTION: Owner/operator shall research chemical safety data sheets and post proper NFPA-704 signs. Signs shall be posted at the entrance to facility. Submit photos to

this department.

Violation Division: Riverside County Department of Env Health

Violation Program: HMRRP Violation Source: CERS,

 Site ID:
 403199

 Site Name:
 Brothers Gas

 Violation Date:
 07-26-2021

Citation: HSC 6.95 25508(a)(1) - California Health and Safety Code, Chapter

6.95, Section(s) 25508(a)(1)

Violation Description: Failure to complete and electronically submit a business plan when

storing/handling a hazardous material at or above reportable

quantities.

Violation Notes: Returned to compliance on 11/22/2021. OBSERVATION: Owner/operator has

previously submitted a business plan into the statewide information management system which had one or more sections rejected. Specifically, facility information, hazardous materials inventory were rejected for not meeting minimum standards. CORRECTIVE ACTION: Owner/operator shall review the rejection comments attached to the previously submitted business plan, make required corrections, and resubmit corrected sections into the statewide information management

system at http://cers.calepa.ca.gov.

Violation Division: Riverside County Department of Env Health

Violation Program: HMRRP Violation Source: CERS,

 Site ID:
 403199

 Site Name:
 Brothers Gas

 Violation Date:
 04-13-2020

Citation: 23 CCR 16 2712(b)(1)(F) - California Code of Regulations, Title 23,

Chapter 16, Section(s) 2712(b)(1)(F)

Violation Description: "Failure to conduct secondary containment testing, or one or more of

the following requirements: Perform the test of the secondary containment system upon installation, within six months of installation and every 36 months thereafter. Perform the test of a secondary containment component within 30 days of a repair or discontinuing vacuum, pressure or hydrostatic monitoring. Use a procedure that demonstrates the system works as well as at installation. Use applicable manufacturer guidelines, industry codes, engineering standard, or professional engineer approval. Performed by

a certified service technician. Maintain records of secondary

containment testing for 36 months."

Violation Notes: Returned to compliance on 06/18/2020. OBSERVATION: Owner/operator

failed to conduct required secondary containment testing every 36 months. Secondary containment testing last conducted on November 14, 2016 and is past due. According to DO Monthly Inspections, the

secondary containment test was conducted on December 16, 2019, however

there are no results available for the test on site nor have results been sent to this department as required. CORRECTIVE ACTION: Owner/operator shall immediately schedule and conduct required secondary containment testing. Send test results to this department within 30 days of testing as required. Anniversary date does not change due to late testing and will be required to be completed ASAP.

The secondary containment test shall be conducted by November 14, 2022

TC6994778.2s Page 138

Direction Distance

Elevation Site Database(s) EPA ID Number

SHELL SERVICE STATION (Continued)

1006805301

EDR ID Number

to be back on track.

Violation Division: Riverside County Department of Env Health

Violation Program: UST Violation Source: CERS,

 Site ID:
 403199

 Site Name:
 Brothers Gas

 Violation Date:
 07-26-2021

Citation: HSC 6.95 25508(a)(3) - California Health and Safety Code, Chapter

6.95, Section(s) 25508(a)(3)

Violation Description: Failure to complete and electronically submit hazardous material

inventory information for all reportable hazardous materials on site

at or above reportable quantities.

Violation Notes: Returned to compliance on 10/19/2021. OBSERVATION: The most recent

business plan submission in the statewide information management system (CERS) failed to contain a chemical inventory description page for propane. CORRECTIVE ACTION: Owner/operator shall complete a chemical inventory page for all reportable hazardous materials on site and submit to the statewide information management system (e.g. CERS)

at http://cers.calepa.ca.gov.

Violation Division: Riverside County Department of Env Health

Violation Program: HMRRP
Violation Source: CERS,

Site ID:403199Site Name:Brothers GasViolation Date:08-31-2021

Citation: 22 CCR 12 66262.12 - California Code of Regulations, Title 22, Chapter

12, Section(s) 66262.12

Violation Description: Failure to obtain an Identification Number prior to treating, storing,

disposing of, transporting or offering for transportation any

hazardous waste.

Violation Notes: Returned to compliance on 11/22/2021. Please reference original

inspection for violation details.

Violation Division: Riverside County Department of Env Health

Violation Program: HW Violation Source: CERS,

 Site ID:
 403199

 Site Name:
 Brothers Gas

 Violation Date:
 05-25-2021

Citation: 23 CCR 16 2712 - California Code of Regulations, Title 23, Chapter 16,

Section(s) 2712

Violation Description: Failure to comply with any of the applicable requirements of the

permit issued for the operation of the UST system.

Violation Notes: Returned to compliance on 09/30/2021. OBSERVATION: Owner/operator

failed to comply with all the required operating permit conditions.

The owner/operator failed to have an accurate UST system monitoring plans submitted in CERS and available on site as the operating permit requires. Refer to violation #2010013 and/or 2030041 for details. See violation: #1 CORRECTIVE ACTION: Owner/operator shall maintain on site a complete and accurate monitoring plan that has been accepted in CERS

as required as part of the the operating permit condition.

Violation Division: Riverside County Department of Env Health

Violation Program: UST Violation Source: CERS,

Direction Distance

Elevation Site Database(s) EPA ID Number

SHELL SERVICE STATION (Continued)

1006805301

EDR ID Number

 Site ID:
 403199

 Site Name:
 Brothers Gas

 Violation Date:
 04-13-2020

Citation: 40 CFR 1 262.34(d)(5)(iii) - U.S. Code of Federal Regulations, Title

40, Chapter 1, Section(s) 262.34(d)(5)(iii)

Violation Description: Failure to ensure that all employees are thoroughly familiar with

proper waste handling and emergency procedures, relevant to their responsibilities during normal facility operations and emergencies.

Violation Notes: Returned to compliance on 09/08/2020. OBSERVATION: No training records

observed/provided during inspection for hazardous waste. Observed UST Designated Operator training conducted May 16, 2019 that was not specific to the hazardous waste program. CORRECTIVE ACTION: Owner/operator shall provide employees with initial or refresher hazardous waste training as required. Submit a copy of the roster and

the syllabus to the CUPA.

Violation Division: Riverside County Department of Env Health

Violation Program: HW
Violation Source: CERS,

Site ID: 403199
Site Name: Brothers Gas
Violation Date: 05-11-2016

Citation: 23 CCR 16 2715(c)(2) - California Code of Regulations, Title 23,

Chapter 16, Section(s) 2715(c)(2)

Violation Description: Failure to comply with one or more of the following: maintain the

spill bucket in good condition, containment free of debris/liquid, and/or to remove the contents of the spill bucket when a

release/leak/spill was observed.

Violation Notes: Returned to compliance on 05/10/2017. 87
Violation Division: Riverside County Department of Env Health

Violation Program: UST
Violation Source: CERS,

Site ID: 403199
Site Name: Brothers Gas
Violation Date: 06-15-2020

Citation: 23 CCR 16 2641(h) - California Code of Regulations, Title 23, Chapter

16, Section(s) 2641(h)

Violation Description: Failure to have an approved UST Monitoring Plan.

Violation Notes: Returned to compliance on 09/08/2020. Please see detailed violations

comments on routine inspection dated April 13, 2020.

Violation Division: Riverside County Department of Env Health

Violation Program: UST Violation Source: CERS,

Site ID: 403199
Site Name: Brothers Gas
Violation Date: 06-15-2020

Citation: HSC 6.95 25508(a)(1) - California Health and Safety Code, Chapter

6.95, Section(s) 25508(a)(1)

Violation Description: Failure to complete and electronically submit a site map with all

required content.

Violation Notes: Returned to compliance on 09/08/2020. Please see detailed violations

comments on routine inspection dated April 13, 2020.

Violation Division: Riverside County Department of Env Health

Violation Program: HMRRP Violation Source: CERS,

Distance

Elevation Site Database(s) EPA ID Number

SHELL SERVICE STATION (Continued)

1006805301

EDR ID Number

 Site ID:
 403199

 Site Name:
 Brothers Gas

 Violation Date:
 08-31-2021

Citation: HSC 6.5 25123.3(h)(1) - California Health and Safety Code, Chapter

6.5, Section(s) 25123.3(h)(1)

Violation Description: Failure to send hazardous waste offsite for treatment, storage, or

disposal within 180 days (or 270 days if waste is transported over 200 miles) for a generator who generates less than 1000 kilogram per month

if all of the following conditions are met: (1) The quantity of

hazardous waste accumulated onsite never exceeds 6,000 kilograms. (2) The generator complies with the requirements of 40 Code of Federal Regulations section 262.34(d), (e) and (f). (3) The generator does not hold acutely hazardous waste or extremely hazardous waste in an amount

greater than one kilogram for more than 90 days.

Violation Notes: Returned to compliance on 12/06/2021. Please reference original

inspection for violation details.

Violation Division: Riverside County Department of Env Health

Violation Program: HW Violation Source: CERS,

 Site ID:
 403199

 Site Name:
 Brothers Gas

 Violation Date:
 05-10-2017

Citation: HSC 6.7 25290.1(c)(3), 25290.2(c)(3) - California Health and Safety

Code, Chapter 6.7, Section(s) 25290.1(c)(3), 25290.2(c)(3)

Violation Description: Failure to keep water out of the secondary containment of UST systems

installed on or after July 1, 2003 and before July 1, 2004, or on or

after July 1, 2004.

Violation Notes: Returned to compliance on 08/01/2017. 91 Fill Sump

Violation Division: Riverside County Department of Env Health

Violation Program: UST Violation Source: CERS,

Site ID: 403199
Site Name: Brothers Gas
Violation Date: 04-13-2020

Citation: HSC 6.95 25508(a)(1) - California Health and Safety Code, Chapter

6.95, Section(s) 25508(a)(1)

Violation Description: Failure to complete and electronically submit a site map with all

required content.

Violation Notes: Returned to compliance on 09/08/2020. OBSERVATION: Site map submitted

in CERS is missing required information. Please see the reviewer's

comments in CERS. CORRECTIVE ACTION: Owner/operator shall complete an

annotated site map which includes all elements outlined in CA Health and Safety Code: north orientation, loading areas, internal roads, adjacent streets, storm and sewer drain, access and exit points, emergency shut offs, evacuation staging areas, hazardous material handling and storage areas, and emergency response equipment. Submit site map into the statewide information management system (e.g. CERS)

at http://cers.calepa.ca.gov.

Violation Division: Riverside County Department of Env Health

Violation Program: HMRRP Violation Source: CERS,

Site ID: 403199
Site Name: Brothers Gas
Violation Date: 04-13-2020

Distance EDR ID Number Elevation Site EDR ID Number Database(s) EPA ID Number

SHELL SERVICE STATION (Continued)

1006805301

Citation: HSC 6.95 25508(a)(1) - California Health and Safety Code, Chapter

6.95, Section(s) 25508(a)(1)

Violation Description: Failure to complete and electronically submit hazardous material

inventory information for all reportable hazardous materials on site

at or above reportable quantities.

Violation Notes: Returned to compliance on 09/08/2020. OBSERVATION: The chemical

inventory description page submitted for all chemicals did not contain the Federal Hazard Categories as required. Please see the reviewer's comments in CERS. CORRECTIVE ACTION: Owner/operator shall update the

chemical inventory and submit to the statewide information management

system (e.g. CERS) at http://cers.calepa.ca.gov. Please refer to a current Safety Data Sheet (SDS) for guidance.

Violation Division: Riverside County Department of Env Health

Violation Program: HMRRP Violation Source: CERS,

 Site ID:
 403199

 Site Name:
 Brothers Gas

 Violation Date:
 07-26-2021

Citation: 40 CFR 1 265.174 - U.S. Code of Federal Regulations, Title 40, Chapter

1, Section(s) 265.174

Violation Description: Failure to inspect hazardous waste storage areas at least weekly and

look for leaking and deteriorating containers.

Violation Notes: Returned to compliance on 12/06/2021. OBSERVATION: Observed the

presence of multiple hazardous waste violations at this facility. The presence of multiple violations indicates that inspections of the

hazardous waste areas are not being conducted. CORRECTIVE ACTION: Owner/operator shall conduct weekly inspections of all hazardous waste

storage areas.

Violation Division: Riverside County Department of Env Health

Violation Program: HW Violation Source: CERS,

 Site ID:
 403199

 Site Name:
 Brothers Gas

 Violation Date:
 07-26-2021

Citation: HSC 6.95 25508(a)(3) - California Health and Safety Code, Chapter

6.95, Section(s) 25508(a)(3)

Violation Description: Failure to complete and electronically submit the Business Activities

Page and/or Business Owner Operator Identification Page.

Violation Notes: Returned to compliance on 10/19/2021. OBSERVATION: The owner/operator

page submitted with the most recent hazardous materials business plan was incorrect. Specifically, property owner information still has old owner information. CORRECTIVE ACTION: Owner/operator shall complete

owner information. CORRECTIVE ACTION: Owner/operator shall complete and submit an updated owner/operator page in the statewide information management system at http://cers.calepa.ca.gov.

Riverside County Department of Env Health

Violation Program: HMRRP Violation Source: CERS,

Violation Division:

Site ID: 403199
Site Name: Brothers Gas
Violation Date: 06-15-2020

Citation: 23 CCR 16 2712 - California Code of Regulations, Title 23, Chapter 16,

Section(s) 2712

Violation Description: Failure to comply with any of the applicable requirements of the

permit issued for the operation of the UST system.

Direction Distance

Elevation Site Database(s) EPA ID Number

SHELL SERVICE STATION (Continued)

1006805301

EDR ID Number

Violation Notes: Returned to compliance on 09/08/2020. Please see detailed violations

comments on routine inspection dated April 13, 2020.

Violation Division: Riverside County Department of Env Health

Violation Program: UST Violation Source: CERS,

 Site ID:
 403199

 Site Name:
 Brothers Gas

 Violation Date:
 08-31-2021

Citation: HSC 6.95 25505(a)(4) - California Health and Safety Code, Chapter

6.95, Section(s) 25505(a)(4)

Violation Description: Failure to provide initial and annual training to all employees in

safety procedures in the event of a release or threatened release of a hazardous material or failure to document and maintain training

records for a minimum of three years.

Violation Notes: Returned to compliance on 11/08/2021. Please reference original

inspection for violation details.

Violation Division: Riverside County Department of Env Health

Violation Program: HMRRP Violation Source: CERS,

 Site ID:
 403199

 Site Name:
 Brothers Gas

 Violation Date:
 08-31-2021

Citation: HSC 6.95 25508(a)(1) - California Health and Safety Code, Chapter

6.95, Section(s) 25508(a)(1)

Violation Description: Failure to complete and electronically submit a business plan when

storing/handling a hazardous material at or above reportable

quantities.

Violation Notes: Returned to compliance on 11/22/2021. Please reference original

inspection for violation details.

Violation Division: Riverside County Department of Env Health

Violation Program: HMRRP Violation Source: CERS,

 Site ID:
 403199

 Site Name:
 Brothers Gas

 Violation Date:
 08-31-2021

Citation: HSC 6.95 25508.2 - California Health and Safety Code, Chapter 6.95,

Section(s) 25508.2

Violation Description: Failure to annually review and electronically certify that the

business plan is complete and accurate on or before the annual due

date.

Violation Notes: Returned to compliance on 10/19/2021. Please reference original

inspection for violation details.

Violation Division: Riverside County Department of Env Health Violation Program: HMRRP

Violation Source: CERS,
Site ID: 403199

Site Name: Brothers Gas
Violation Date: 08-31-2021
Citation: Un-Specified

Violation Description: Business Plan Program - Administration/Documentation - General Local

Ordinance

Violation Notes: Returned to compliance on 11/10/2021. Please reference original

inspection for violation details.

Distance

Elevation Site Database(s) EPA ID Number

SHELL SERVICE STATION (Continued)

1006805301

EDR ID Number

Violation Division: Riverside County Department of Env Health

Violation Program: HMRRP Violation Source: CERS,

 Site ID:
 403199

 Site Name:
 Brothers Gas

 Violation Date:
 08-31-2021

Citation: HSC 6.95 25508(a)(3 - California Health and Safety Code, Chapter 6.95,

Section(s) 25508(a)(3

Violation Description: Failure to report program data electronically.

Violation Notes: Returned to compliance on 10/19/2021. Please reference original

inspection for violation details.

Violation Division: Riverside County Department of Env Health

Violation Program: HMRRP Violation Source: CERS,

 Site ID:
 403199

 Site Name:
 Brothers Gas

 Violation Date:
 06-15-2020

Citation: HSC 6.95 25505(a)(4) - California Health and Safety Code, Chapter

6.95, Section(s) 25505(a)(4)

Violation Description: Failure to provide initial and annual training to all employees in

safety procedures in the event of a release or threatened release of a hazardous material or failure to document and maintain training

records for a minimum of three years.

Violation Notes: Returned to compliance on 09/08/2020. Please see detailed violations

comments on routine inspection dated April 13, 2020.

Violation Division: Riverside County Department of Env Health

Violation Program: HMRRP Violation Source: CERS,

 Site ID:
 403199

 Site Name:
 Brothers Gas

 Violation Date:
 05-11-2016

Citation: 23 CCR 16 2715(c)(2) - California Code of Regulations, Title 23,

Chapter 16, Section(s) 2715(c)(2)

Violation Description: Failure to comply with one or more of the following: maintain the

spill bucket in good condition, containment free of debris/liquid, and/or to remove the contents of the spill bucket when a

release/leak/spill was observed.

Violation Notes: Returned to compliance on 05/10/2017. 91
Violation Division: Riverside County Department of Env Health

Violation Program: UST Violation Source: CERS,

Site ID: 403199
Site Name: Brothers Gas
Violation Date: 08-31-2021

Citation: 40 CFR 1 265.174 - U.S. Code of Federal Regulations, Title 40, Chapter

1, Section(s) 265.174

Violation Description: Failure to inspect hazardous waste storage areas at least weekly and

look for leaking and deteriorating containers.

Violation Notes: Returned to compliance on 12/06/2021. Please reference original

inspection for violation details.

Violation Division: Riverside County Department of Env Health

Violation Program: HW
Violation Source: CERS,

Direction Distance

Elevation Site Database(s) EPA ID Number

SHELL SERVICE STATION (Continued)

1006805301

EDR ID Number

 Site ID:
 403199

 Site Name:
 Brothers Gas

 Violation Date:
 07-26-2021

 Citation:
 Un-Specified

Violation Description: Hazardous Waste Generator Program - Administration/Documentation -

General Local Ordinance

Violation Notes: Returned to compliance on 08/26/2021. OBSERVATION: Owner/operator is

generating hazardous waste without a valid permit issued by this

department. CORRECTIVE ACTION: Owner/operator shall obtain a hazardous

waste generator permit from this department.

Violation Division: Riverside County Department of Env Health

Violation Program: HW
Violation Source: CERS,

 Site ID:
 403199

 Site Name:
 Brothers Gas

 Violation Date:
 04-13-2020

Citation: 23 CCR 16 2637(f) - California Code of Regulations, Title 23, Chapter

16, Section(s) 2637(f)

Violation Description: Failure to submit a copy of the secondary containment test results on

the Secondary Containment Testing report Form to the UPA within 30

days after the test.

Violation Notes: Returned to compliance on 06/18/2020. OBSERVATION: Monthly DO UST

Inspections indicate secondary containment testing was conducted conducted on December 16, 2019. Observed that owner/operator failed to submit test results to the CUPA within 30 days of testing. CORRECTIVE ACTION: Owner/operator shall submit test results for secondary containment testing conducted on December 16, 2019 to the CUPA within

30 days. Documents must be provided on state-approved forms.

Violation Division: Riverside County Department of Env Health

Violation Program: UST Violation Source: CERS,

Site ID: 403199
Site Name: Brothers Gas
Violation Date: 04-30-2019

Citation: 23 CCR 16 2715(c)(4) - California Code of Regulations, Title 23,

Chapter 16, Section(s) 2715(c)(4)

Violation Description: Failure to maintain a list of employees trained by the designated

operator on-site or off-site at a readily available location, if

approved by the UPA. For training that occurs on or after October 1, 2018, failure to maintain a copy of the "Facility Employee Training Certificate" on-site or off-site at a readily available location, if

approved by the UPA.

Violation Notes: Returned to compliance on 04/13/2020. OBSERVATION: Owner/operator

unable to produce a current list of employees trained by the

 $\ designated\ operator.\ CORRECTIVE\ ACTION:\ Owner/operator\ shall\ provide$

list of employees trained by the designated operator and maintain on site readily available for review. Employees are required to be trained within 30 days of hire. Employees hired on/after 10/13/2018 are required to be trained before assuming their duties. Complete new

training state form certificate and email records to

kestrada@rivco.org.

Violation Division: Riverside County Department of Env Health

Violation Program: UST Violation Source: CERS,

Direction Distance

Elevation Site Database(s) EPA ID Number

SHELL SERVICE STATION (Continued)

1006805301

EDR ID Number

 Site ID:
 403199

 Site Name:
 Brothers Gas

 Violation Date:
 06-15-2020

Citation: 23 CCR 16 2637(f) - California Code of Regulations, Title 23, Chapter

16, Section(s) 2637(f)

Violation Description: Failure to submit a copy of the secondary containment test results on

the Secondary Containment Testing report Form to the UPA within 30

days after the test.

Violation Notes: Returned to compliance on 06/18/2020. Please see detailed violations

comments on routine inspection dated April 13, 2020.

Violation Division: Riverside County Department of Env Health

Violation Program: UST Violation Source: CERS,

 Site ID:
 403199

 Site Name:
 Brothers Gas

 Violation Date:
 04-13-2020

Citation: 23 CCR 16 2641(h) - California Code of Regulations, Title 23, Chapter

16, Section(s) 2641(h)

Violation Description: Failure to have an approved UST Monitoring Plan.

Violation Notes: Returned to compliance on 09/08/2020. OBSERVATION: Observed UST

Monitoring Plan(s) for all 3 USTs on site to be inaccurate and/or

missing information. Please see the reviewer's comments in CERS. UST Monitoring Plan is not approved as submitted. CORRECTIVE ACTION: Owner/operator shall make the appropriate updates and corrections to

the UST Monitoring Plan(s) and submit in CERS.

Violation Division: Riverside County Department of Env Health

Violation Program: UST Violation Source: CERS,

Site ID:403199Site Name:Brothers GasViolation Date:05-25-2021

Citation: HSC 6.7 25284, 25286 - California Health and Safety Code, Chapter 6.7,

Section(s) 25284, 25286

Violation Description: Failure to submit a complete and accurate application for a permit to

operate a UST, or for renewal of the permit.

Violation Notes: Returned to compliance on 09/30/2021. OBSERVATION: No UST Operating

Permit Application for Facility information and/or Tank information was observed to be submitted in CERS. Observed that the UST Permit is not reflecting the new ownership that occurred in October 2020. CORRECTIVE ACTION: Owner/operator shall submit and maintain an accurate UST Operating Permit Application for Facility information and/or Tank information. Ensure to update the Owner/Operator section

of the UST permit application page to CERS.

Violation Division: Riverside County Department of Env Health Violation Program: UST

Violation Source: CERS,
Site ID: 403199

 Site ID:
 403199

 Site Name:
 Brothers Gas

 Violation Date:
 07-26-2021

Citation: HSC 6.95 25505(c) - California Health and Safety Code, Chapter 6.95,

Section(s) 25505(c)

Violation Description: Failure to have a business plan readily available to personnel of the

business or the unified program facility with responsibilities for

emergency response or training.

Distance

Elevation Site Database(s) EPA ID Number

SHELL SERVICE STATION (Continued)

1006805301

EDR ID Number

Violation Notes: Returned to compliance on 11/22/2021. OBSERVATION: Facility personnel

were unable to access/locate a current copy of the business plan

during the inspection. CORRECTIVE ACTION: Owner/operator shall ensure

a current copy of the hazardous materials business plan is readily

available on site at all times when the facility is staffed.

Violation Division: Riverside County Department of Env Health

Violation Program: HMRRP Violation Source: CERS,

 Site ID:
 403199

 Site Name:
 Brothers Gas

 Violation Date:
 04-30-2019

Citation: 23 CCR 16 2711(a)(8) - California Code of Regulations, Title 23,

Chapter 16, Section(s) 2711(a)(8)

Violation Description: Failure to submit or maintain a current facility plot plan.

Violation Notes: Returned to compliance on 09/08/2020. OBSERVATION: Observed site plot

plan to be inaccurate and/or incomplete with missing required

information. The plan failed to show locations of sensors. CORRECTIVE ACTION: Owner/operator shall update the facility site plot plan making sure all required information is documented on the map and submit in

CERS maintaining a copy on site and available for review.

Violation Division: Riverside County Department of Env Health

Violation Program: UST Violation Source: UST

 Site ID:
 403199

 Site Name:
 Brothers Gas

 Violation Date:
 05-29-2014

Citation: HSC 6.95 25505(c) - California Health and Safety Code, Chapter 6.95,

Section(s) 25505(c)

Violation Description: Failure to review, revise, and recertify the business plan at least

once every three years.

Violation Notes: Returned to compliance on 10/09/2014.
Violation Division: Riverside County Department of Env Health

Violation Program: HMRRP Violation Source: CERS,

Site ID: 403199
Site Name: Brothers Gas
Violation Date: 01-08-2019

Citation: 23 CCR 16 2712(b)(1)(G) - California Code of Regulations, Title 23,

Chapter 16, Section(s) 2712(b)(1)(G)

Violation Description: Failure to comply with one or more of the following overfill

prevention equipment requirements: Alert the transfer operator when the tank is 90 percent full by restricting the flow into the tank or triggering an audible and visual alarm; or Restrict delivery of flow to the tank at least 30 minutes before the tank overfills, provided the restriction occurs when the tank is filled to no more than 95 percent of capacity; and activate an audible alarm at least five minutes before the tank overfills; or Provide positive shut-off of flow to the tank when the tank is filled to no more than 95 percent of capacity; or Provide positive shut-off of flow to the tank so that none of the fittings located on the top of the tank are exposed to product due to overfilling. Install/retrofit overfill prevention equipment that does not use flow restrictors on vent piping to meet overfill prevention equipment requirements when the overfill

prevention equipment is installed, repaired, or replaced on and after

Direction Distance Elevation

ation Site Database(s) EPA ID Number

SHELL SERVICE STATION (Continued)

1006805301

EDR ID Number

October 1, 2018. For USTs installed before October 1, 2018, perform an inspection by October 13, 2018 and every 36 months thereafter. For USTs installed on and after October 1, 2018, perform an inspection at installation and every 36 months thereafter. Inspected within 30 days after a repair to the overfill prevention equipment. Inspected using an applicable manufacturer guidelines, industry codes, engineering standards, or a method approved by a professional engineer. Inspected by a certified UST service technician. Maintain records of overfill

prevention equipment inspection for 36 months.

Violation Notes: Returned to compliance on 06/19/2019.
Violation Division: Riverside County Department of Env Health

Violation Program: UST Violation Source: CERS,

Site ID: 403199
Site Name: Brothers Gas
Violation Date: 06-15-2020

Citation: 40 CFR 1 262.34(d)(5)(iii) - U.S. Code of Federal Regulations, Title

40, Chapter 1, Section(s) 262.34(d)(5)(iii)

Violation Description: Failure to ensure that all employees are thoroughly familiar with

proper waste handling and emergency procedures, relevant to their responsibilities during normal facility operations and emergencies.

Returned to compliance on 09/08/2020. Please see detailed violations

Violation Notes: Returned to compliance on 09/08/2020. Please see detailed violation

comments on routine inspection dated April 13, 2020.

Violation Division: Riverside County Department of Env Health Violation Program: HW

Violation Source: CERS,
Site ID: 403199

Site ID: 403199
Site Name: Brothers Gas
Violation Date: 06-15-2020

Citation: 23 CCR 16 2711(a)(8) - California Code of Regulations, Title 23,

Chapter 16, Section(s) 2711(a)(8)

Violation Description: Failure to submit or maintain a current facility plot plan.

Violation Notes: Returned to compliance on 09/08/2020. Please see detailed violations

comments on routine inspection dated April 13, 2020.

Violation Division: Riverside County Department of Env Health Violation Program: UST

Violation Program: UST Violation Source: UST CERS,

 Site ID:
 403199

 Site Name:
 Brothers Gas

 Violation Date:
 05-11-2016

Citation: HSC 6.7 25284.2 - California Health and Safety Code, Chapter 6.7,

Section(s) 25284.2

Violation Description: Failure to test the spill bucket annually.

Violation Notes: Returned to compliance on 05/10/2017. 87

Violation Division: Riverside County Department of Env Health

UST

Violation Source: CERS,
Site ID: 403199

Violation Program:

 Site ID:
 403199

 Site Name:
 Brothers Gas

 Violation Date:
 07-26-2021

Citation: HSC 6.95 25505(a)(4) - California Health and Safety Code, Chapter

6.95, Section(s) 25505(a)(4)

Violation Description: Failure to provide initial and annual training to all employees in

Distance **EDR ID Number** Elevation **EPA ID Number** Site Database(s)

SHELL SERVICE STATION (Continued)

Violation Source:

1006805301

safety procedures in the event of a release or threatened release of a

hazardous material or failure to document and maintain training

records for a minimum of three years.

Returned to compliance on 11/08/2021. OBSERVATION: No training records Violation Notes:

observed for hazardous materials on site for 2021. CORRECTIVE ACTION: Owner/operator shall provide training to all employees. Documentation shall be retained and be made available for inspection for a minimum

period of 3 years from the date of the training. Riverside County Department of Env Health

Violation Division: Violation Program: **HMRRP** CERS,

Site ID: 403199 Site Name: **Brothers Gas** Violation Date: 04-13-2020

Citation: 22 CCR 12 66262.34(f) - California Code of Regulations, Title 22,

Chapter 12. Section(s) 66262.34(f)

Violation Description: Failure to properly label hazardous waste accumulation containers and

portable tanks with the following requirements: "Hazardous Waste",

name and address of the generator, physical and chemical characteristics of the Hazardous Waste, and starting accumulation

date.

Violation Notes: Returned to compliance on 06/15/2020. OBSERVATION: Observed one (1)

> black 55-gallon container of hazardous waste that was missing a proper label. CORRECTIVE ACTION: Owner/operator shall label hazardous waste

containers with all the required information. Label shall include at least: the words ""hazardous waste"", generator name and address, accumulation start date, composition and physical state of waste, and hazardous property statement. Submit photos to this department, if

applicable.

Violation Division: Riverside County Department of Env Health

Violation Program: HW Violation Source: CERS.

Site ID: 403199 Site Name: **Brothers Gas** Violation Date: 06-15-2020

Citation: 23 CCR 16 2712(b)(1)(F) - California Code of Regulations, Title 23,

Chapter 16, Section(s) 2712(b)(1)(F)

Violation Description: "Failure to conduct secondary containment testing, or one or more of

the following requirements: Perform the test of the secondary containment system upon installation, within six months of installation and every 36 months thereafter. Perform the test of a secondary containment component within 30 days of a repair or discontinuing vacuum, pressure or hydrostatic monitoring. Use a procedure that demonstrates the system works as well as at

installation. Use applicable manufacturer guidelines, industry codes, engineering standard, or professional engineer approval. Performed by

a certified service technician. Maintain records of secondary

containment testing for 36 months."

Violation Notes: Returned to compliance on 06/18/2020. Please see detailed violations

comments on routine inspection dated April 13, 2020.

Violation Division: Riverside County Department of Env Health

Violation Program: UST Violation Source: CERS.

Site ID: 403199

Distance Elevation Site

Site Database(s) EPA ID Number

SHELL SERVICE STATION (Continued)

1006805301

EDR ID Number

Site Name: Brothers Gas Violation Date: 06-15-2020

Citation: HSC 6.95 25508(a)(1) - California Health and Safety Code, Chapter

6.95, Section(s) 25508(a)(1)

Violation Description: Failure to complete and electronically submit hazardous material

inventory information for all reportable hazardous materials on site

at or above reportable quantities.

Violation Notes: Returned to compliance on 09/08/2020. Please see detailed violations

comments on routine inspection dated April 13, 2020.

Violation Division: Riverside County Department of Env Health

Violation Program: HMRRP Violation Source: CERS,

 Site ID:
 403199

 Site Name:
 Brothers Gas

 Violation Date:
 05-11-2016

Citation: HSC 6.7 25284.2 - California Health and Safety Code, Chapter 6.7,

Section(s) 25284.2

Violation Description: Failure to test the spill bucket annually.
Violation Notes: Returned to compliance on 05/10/2017. 91
Violation Division: Riverside County Department of Env Health

Violation Program: UST
Violation Source: CERS,
Site ID: 403199

Site Name: Brothers Gas
Violation Date: 06-15-2020

Citation: 23 CCR 16 2638(d) - California Code of Regulations, Title 23, Chapter

16, Section(s) 2638(d)

Violation Description: Failure to submit the Monitoring System Certification Form to the UPA

within 30 days of completion of the test.

Violation Notes: Returned to compliance on 09/08/2020. OBSERVATION: Owner/operator

failed to submit the annual monitoring certification forms to this Department within 30 days of testing. Results for monitoring certification conducted on April 13, 2020 were not submitted to the

Department. CORRECTIVE ACTION: Owner/operator shall ensure 12 month

monitoring certification results are submitted to the CUPA within 30

days of testing.

Violation Division: Riverside County Department of Env Health

Violation Program: UST Violation Source: CERS,

 Site ID:
 403199

 Site Name:
 Brothers Gas

 Violation Date:
 08-31-2021

Citation: HSC 6.95 25505(c) - California Health and Safety Code, Chapter 6.95,

Section(s) 25505(c)

Violation Description: Failure to have a business plan readily available to personnel of the

business or the unified program facility with responsibilities for

emergency response or training.

Violation Notes: Returned to compliance on 11/22/2021. Please reference original

inspection for violation details.

Violation Division: Riverside County Department of Env Health

Violation Program: HMRRP Violation Source: CERS,

Site ID: 403199

Direction Distance

Elevation Site **EPA ID Number** Database(s)

SHELL SERVICE STATION (Continued)

1006805301

EDR ID Number

Site Name: **Brothers Gas** Violation Date: 07-26-2021

Citation: 22 CCR 12 66262.12 - California Code of Regulations, Title 22, Chapter

12, Section(s) 66262.12

Violation Description: Failure to obtain an Identification Number prior to treating, storing,

disposing of, transporting or offering for transportation any

hazardous waste.

Violation Notes: Returned to compliance on 11/22/2021. OBSERVATION: Observed facility

> using EPA ID CAL000427659 which is not appropriate for this facility. This EPA ID number is for the previous owner. CORRECTIVE ACTION: Owner/operator shall obtain new/correct EPA ID number. Hazardous waste

shall not be offered for transport until EPA ID is updated.

Violation Division: Riverside County Department of Env Health

Violation Program: Violation Source: CERS,

403199 Site ID: Site Name: **Brothers Gas** Violation Date: 07-26-2021 Citation: **Un-Specified**

Violation Description: Business Plan Program - Administration/Documentation - General Local

Ordinance

Returned to compliance on 08/26/2021, OBSERVATION: Owner/operator is Violation Notes:

handling hazardous materials above threshold quantities without a

valid permit issued by the Riverside County Department of

Environmental Health Hazardous Materials Management Branch. CORRECTIVE

ACTION: Owner/operator shall obtain a hazardous materials disclosurer permit from this department. Permit shall be posted in a conspicuous

location upon receipt.

Violation Division: Riverside County Department of Env Health

HMRRP Violation Program: Violation Source: CERS,

Site ID: 403199 **Brothers Gas** Site Name: Violation Date: 04-13-2020

23 CCR 16 2712 - California Code of Regulations, Title 23, Chapter 16, Citation:

Section(s) 2712

Violation Description: Failure to comply with any of the applicable requirements of the

permit issued for the operation of the UST system.

Violation Notes: Returned to compliance on 09/08/2020. OBSERVATION: Owner/operator

failed to comply with all the required operating permit conditions. The owner/operator failed to have an accurate UST system monitoring plans submitted in CERS and available on site as the operating permit requires. Refer to violation #2010013 and/or 2030041 for details.

CORRECTIVE ACTION: Owner/operator shall maintain on site a complete

and accurate monitoring plan that has been accepted in CERS as

required as part of the the operating permit condition.

Violation Division: Riverside County Department of Env Health UST

Violation Source: CERS. Site ID: 403199

Violation Program:

Site Name: **Brothers Gas** Violation Date: 04-30-2019

23 CCR 16 2641(h) - California Code of Regulations, Title 23, Chapter Citation:

16, Section(s) 2641(h)

Distance Elevation Site EDR ID Number

Database(s) EPA ID Number

SHELL SERVICE STATION (Continued)

1006805301

Violation Description: Failure to have an approved UST Monitoring Plan.

Violation Notes: Returned to compliance on 09/08/2020. OBSERVATION: Observed UST

Monitoring Plan(s) for tanks 1-3 to be inaccurate and/or missing information. The automatic tank gauging information is lacking from all three tank's monitoring plans. Additionally the UDC monitoring does not stop the flow at the dispenser. UST Monitoring Plan is not approved as submitted. CORRECTIVE ACTION: Owner/operator shall make

the following corrections to the UST Monitoring Plan(s) and submit in CERS. Include the ATG information in all three tank's monitoring plans. The vent transition sump is single walled not double walled. Also, change the UDC monitoring stops flow of product dispenser to

'No.'

Violation Division: Riverside County Department of Env Health

Violation Program: UST Violation Source: CERS,

 Site ID:
 403199

 Site Name:
 Brothers Gas

 Violation Date:
 07-26-2021

Citation: 40 CFR 1 262.34(d)(5)(ii) - U.S. Code of Federal Regulations, Title

40, Chapter 1, Section(s) 262.34(d)(5)(ii)

Violation Description: Failure to post the following information next to the telephone: (A)

The name and telephone number of the emergency coordinator; (B) Location of fire extinguishers and spill control material, and, if present, fire alarm; and (C) The telephone number of the fire

department, unless the facility has a direct alarm.

Violation Notes: Returned to compliance on 11/08/2021. OBSERVATION: Observed

no/incomplete emergency response information postings. CORRECTIVE ACTION: Owner/operator shall post required information next to the

phone. [[[insert specifics]]]

Violation Division: Riverside County Department of Env Health

Violation Program: HW
Violation Source: CERS,

Site ID: 403199
Site Name: Brothers Gas
Violation Date: 07-26-2021
Citation: Un-Specified

Violation Description: Business Plan Program - Administration/Documentation - General Local

Ordinance

Violation Notes: Returned to compliance on 11/08/2021. OBSERVATION: No emergency

contact posting was observed. CORRECTIVE ACTION: Owner/operator shall post emergency contact information in a conspicuous location and shall

include but not be limited to all of the following: 911; local

appropriate hospital name and phone number; primary facility emergency contact person s name and phone number; Riverside County Environmental Health Hazardous Materials Program name and phone number; California Office of Emergency Services name and phone number; National Response Center name and phone number; Poison Control Center name and phone number; and if applicable the name and phone number of a licensed

hazardous materials cleanup contractor and location of fire extinguishers, spill control materials, and fire alarm.

Violation Division: Riverside County Department of Env Health

Violation Program: HMRRP Violation Source: CERS,

Site ID: 403199

Direction Distance

Elevation Site Database(s) EPA ID Number

SHELL SERVICE STATION (Continued)

1006805301

EDR ID Number

Site Name: Brothers Gas
Violation Date: 08-31-2021
Citation: Un-Specified

Violation Description: Business Plan Program - Administration/Documentation - General Local

Ordinance

Violation Notes: Returned to compliance on 11/08/2021. Please reference original

inspection for violation details.

Violation Division: Riverside County Department of Env Health

Violation Program: HMRRP Violation Source: CERS,

 Site ID:
 403199

 Site Name:
 Brothers Gas

 Violation Date:
 06-15-2020

Citation: 23 CCR 16 2712(i) - California Code of Regulations, Title 23, Chapter

16, Section(s) 2712(i)

Violation Description: Failure to have current UST Monitoring Plan available on site.

Violation Notes: Returned to compliance on 09/08/2020. Please see detailed violations

comments on routine inspection dated April 13, 2020.

Violation Division: Riverside County Department of Env Health

Violation Program: UST Violation Source: CERS,

 Site ID:
 403199

 Site Name:
 Brothers Gas

 Violation Date:
 05-25-2021

Citation: HSC 6.7 25284 - California Health and Safety Code, Chapter 6.7,

Section(s) 25284

Violation Description: Failure to obtain a valid permit to operate from the UPA including but

not limited to unpaid permit fees.

Violation Notes: Returned to compliance on 08/26/2021. OBSERVATION: Observed facility

operating with no permit. No person may own or operate an UST unless a permit for its operation has been issued by the local agency to the owner or operator of the UST system. Brother Shell are the new owners since approximately October 2020. CORRECTIVE ACTION: Owner/operator

shall immediately provide payment of permit fees and obtain current

operating permit.

Violation Division: Riverside County Department of Env Health

Violation Program: UST Violation Source: CERS,

 Site ID:
 403199

 Site Name:
 Brothers Gas

 Violation Date:
 07-26-2021

Citation: HSC 6.95 25508.2 - California Health and Safety Code, Chapter 6.95,

Section(s) 25508.2

Violation Description: Failure to annually review and electronically certify that the

business plan is complete and accurate on or before the annual due

date.

Violation Notes: Returned to compliance on 10/19/2021. OBSERVATION: The annual business

plan certification submitted in the statewide information management system was rejected. No resubmission was observed. CORRECTIVE ACTION: Owner/Operator shall submit an updated business plan in the statewide

information management system at http://cers.calepa.ca.gov. Business plans shall be reviewed and certified on at least an annual basis.

Violation Division: Riverside County Department of Env Health

Violation Program: HMRRP

Distance

Elevation Site Database(s) EPA ID Number

SHELL SERVICE STATION (Continued)

1006805301

EDR ID Number

Violation Source: CERS,

Site ID: 403199
Site Name: Brothers Gas
Violation Date: 07-26-2021
Citation: Un-Specified

Violation Description: Business Plan Program - Administration/Documentation - General Local

Ordinance

Violation Notes: Returned to compliance on 11/10/2021. OBSERVATION: Owner/ operator

failed to maintain Safety Data Sheets for each hazardous material stored on site. CORRECTIVE ACTION: Owner/operator shall have Safety

Data Sheets as defined in Title 8 CCR, readily accessible or

maintained on site for each hazardous material stored/handled at the

facility.

Violation Division: Riverside County Department of Env Health

Violation Program: HMRRP Violation Source: CERS,

 Site ID:
 403199

 Site Name:
 Brothers Gas

 Violation Date:
 05-25-2021

Citation: 23 CCR 16 2641(h) - California Code of Regulations, Title 23, Chapter

16, Section(s) 2641(h)

Violation Description: Failure to have an approved UST Monitoring Plan.

Violation Notes: Returned to compliance on 09/30/2021. OBSERVATION: Observed UST

Monitoring Plan(s) for Tank 2 & 3 to be inaccurate and/or missing information. UDC monitoring section: Statement "UDC monitoring stops flow of product at dispenser" should be a NO response. UST Monitoring Plan is not approved as submitted. Observed UST Monitoring Plan(s) for Tank 1, 2 & 3 to be inaccurate and/or missing information. The record keeping section of the Monitoring plan: Visual inspection records should be a YES response. Training section of Monitoring plan

"Personnel with UST Monitoring Responsibilities" should also be a YES response. CORRECTIVE ACTION: Owner/operator shall make the following corrections to the UST Monitoring Plan(s) and submit in CERS. Correct

the above mentioned entries and resubmit. Riverside County Department of Env Health

Violation Division: Riversic Violation Program: UST

Violation Program: UST Violation Source: CERS,

Site ID: 403199
Site Name: Brothers Gas
Violation Date: 08-31-2021
Citation: Un-Specified

Violation Description: Business Plan Program - Operations/Maintenance - General Local

Ordinance

Violation Notes: Returned to compliance on 12/06/2021. Please reference original

inspection for violation details.

Violation Division: Riverside County Department of Env Health

Violation Program: HMRRP Violation Source: CERS,

Site ID: 403199
Site Name: Brothers Gas
Violation Date: 04-13-2020

Citation: 23 CCR 16 2712(i) - California Code of Regulations, Title 23, Chapter

16, Section(s) 2712(i)

MAP FINDINGS Map ID

Direction Distance

EDR ID Number Elevation Site Database(s) **EPA ID Number**

SHELL SERVICE STATION (Continued)

1006805301

Violation Description: Failure to have current UST Monitoring Plan available on site.

Returned to compliance on 09/08/2020. OBSERVATION: Observed UST Violation Notes:

Monitoring Plan on site and in CERS to be inaccurate and/or missing information. Please see the reviewer's comments in CERS. CORRECTIVE ACTION: Owner/operator shall maintain a current UST Monitoring Plan on site that has been accepted (approved) CERS and make available for

review.

Violation Division: Riverside County Department of Env Health

Violation Program: UST Violation Source: CERS,

Evaluation:

Eval General Type: Compliance Evaluation Inspection

04-13-2020 Eval Date:

Violations Found: Yes

Eval Type: Routine done by local agency

Annual monitoring certification today. Clean Air Testing on site for Eval Notes:

testing. ICC Certified Service Technician: Byrone Cruz 8165942. NOTE: The Financial Responsibility will expire in 3 days. Ensure Financial

Responsibility is updated before expiration.

Eval Division: Riverside County Department of Env Health

Eval Program: UST Eval Source: CERS,

Eval General Type: Compliance Evaluation Inspection

Eval Date: 04-13-2020 Violations Found: Yes

Eval Type: Routine done by local agency

Facility is a gas station with a convenience store. Hazardous waste **Eval Notes:**

generated on site includes contaminated absorbent material, used fuel filters, potentially hazardous underground storage tank (UST) test

water and universal waste fluorescent light bulbs.

Eval Division: Riverside County Department of Env Health

Eval Program: HW Eval Source: CERS,

Eval General Type: Compliance Evaluation Inspection

Eval Date: 05-10-2017

Violations Found: No

Eval Type: Routine done by local agency

Eval Notes: Not reported

Eval Division: Riverside County Department of Env Health

Eval Program: **HMRRP** Eval Source: CERS,

Eval General Type: Compliance Evaluation Inspection

Eval Date: 05-10-2017

Violations Found: No

Eval Type: Routine done by local agency

Eval Notes: Not reported

Eval Division: Riverside County Department of Env Health

Eval Program: HW Eval Source: CERS,

Eval General Type: Other/Unknown Eval Date: 06-15-2020

Violations Found: Yes

MAP FINDINGS Map ID

Direction Distance

EDR ID Number Elevation Site Database(s) **EPA ID Number**

SHELL SERVICE STATION (Continued)

1006805301

Eval Type: Other, not routine, done by local agency

Eval Notes: Paperwork verification only. Monitoring certification took place on

April 13, 2020.

Eval Division: Riverside County Department of Env Health

Eval Program: UST Eval Source: CERS,

Eval General Type: Other/Unknown Eval Date: 06-15-2020 Violations Found: Yes

Eval Type: Other, not routine, done by local agency

Eval Notes: Re-inspection following routine inspection on April 13, 2020.

Riverside County Department of Env Health **Eval Division:**

Eval Program: **HMRRP** Eval Source: CERS,

Eval General Type: Other/Unknown Eval Date: 06-15-2020

Violations Found:

Eval Type: Other, not routine, done by local agency

Re-inspection following routine inspection on April 13, 2020. **Eval Notes:**

Riverside County Department of Env Health **Eval Division:**

Eval Program: HW Eval Source: CERS,

Other/Unknown Eval General Type: Eval Date: 11-30-2015

Violations Found: No

Eval Type: Other, not routine, done by local agency **Eval Notes:** Finishing Final Inspection Report writing Eval Division: Riverside County Department of Env Health

Eval Program: UST **Eval Source:** CERS.

Other/Unknown Eval General Type: 01-04-2016 Eval Date:

Violations Found: No

Eval Type: Other, not routine, done by local agency

Eval Notes: SB989 Repair

Eval Division: Riverside County Department of Env Health

Eval Program: UST Eval Source: CERS,

Eval General Type: Compliance Evaluation Inspection

04-30-2019 Eval Date:

Violations Found: Yes

Eval Type: Routine done by local agency

Eval Notes: Overfill testing conducted at the time of inspection. Results were

provided on site. Pending approval from our Department. Owner and operator are the same. Update CERs to include Sri Shell as both tank

operator and tank owner.

Eval Division: Riverside County Department of Env Health

Eval Program: UST Eval Source: CERS,

Eval General Type: Compliance Evaluation Inspection

Eval Date: 05-10-2017

Direction Distance

Elevation Site Database(s) EPA ID Number

SHELL SERVICE STATION (Continued)

1006805301

EDR ID Number

Violations Found: Yes

Eval Type: Routine done by local agency

Eval Notes: Not reported

Eval Division: Riverside County Department of Env Health

Eval Program: UST Eval Source: CERS,

Eval General Type: Compliance Evaluation Inspection

Eval Date: 05-29-2014

Violations Found: No

Eval Type: Routine done by local agency

Eval Notes: Not reported

Eval Division: Riverside County Department of Env Health

Eval Program: UST Eval Source: CERS,

Eval General Type: Compliance Evaluation Inspection

Eval Date: 05-29-2014

Violations Found: Yes

Eval Type: Routine done by local agency

Eval Notes: Not reported

Eval Division: Riverside County Department of Env Health

Eval Program: HMRRP Eval Source: CERS,

Eval General Type: Compliance Evaluation Inspection

Eval Date: 07-26-2021

Violations Found: Yes

Eval Type: Routine done by local agency

Eval Notes: Facility is a gasoline station. Hazardous waste generated on site:

contaminated absorbent material, breakaway nozzles and hoses, and used

fuel filters.

Eval Division: Riverside County Department of Env Health

Eval Program: HW Eval Source: CERS,

Eval General Type: Other/Unknown
Eval Date: 08-31-2021
Violations Found: Yes

Eval Type: Other, not routine, done by local agency

Eval Notes: Reinspection followin original inspection on 7/26/21. Eval Division: Riverside County Department of Env Health

Eval Program: HMRRP Eval Source: CERS,

Eval General Type: Other/Unknown
Eval Date: 01-08-2019
Violations Found: Yes

Eval Type: Other, not routine, done by local agency

Eval Notes: Reviewing overfill prevention inspection (Failed). NOV issued.

Eval Division: Riverside County Department of Env Health

Eval Program: UST Eval Source: CERS,

Eval General Type: Compliance Evaluation Inspection

Eval Date: 05-09-2018

Violations Found: No

Direction Distance

Elevation Site Database(s) EPA ID Number

SHELL SERVICE STATION (Continued)

1006805301

EDR ID Number

Eval Type: Routine done by local agency

Eval Notes: Not reported

Eval Division: Riverside County Department of Env Health

Eval Program: UST Eval Source: CERS,

Eval General Type: Compliance Evaluation Inspection

Eval Date: 05-11-2016 Violations Found: Yes

Eval Type: Routine done by local agency

Eval Notes: Not reported

Eval Division: Riverside County Department of Env Health

Eval Program: UST Eval Source: CERS,

Eval General Type: Compliance Evaluation Inspection

Eval Date: 05-13-2015

Violations Found: No

Eval Type: Routine done by local agency

Eval Notes: Not reported

Eval Division: Riverside County Department of Env Health

Eval Program: UST Eval Source: CERS,

Eval General Type: Compliance Evaluation Inspection

Eval Date: 07-26-2021

Violations Found: Yes

Eval Type: Routine done by local agency

Eval Notes: Facility is a gasoline station. Hazardous materials stored on site:

gasoline, diesel, car wash chemicals, gaseous carbon dioxide and

propane.

Eval Division: Riverside County Department of Env Health

Eval Program: HMRRP Eval Source: CERS,

Eval General Type: Other/Unknown
Eval Date: 08-31-2021
Violations Found: Yes

Eval Type: Other, not routine, done by local agency

Eval Notes: Reinspection following original inspection on 7/26/21.

Eval Division: Riverside County Department of Env Health

Eval Program: HW Eval Source: CERS,

Eval General Type: Other/Unknown Eval Date: 11-14-2016

Violations Found: No

Eval Type: Other, not routine, done by local agency

Eval Notes: SB989

Eval Division: Riverside County Department of Env Health

Eval Program: UST Eval Source: CERS,

Eval General Type: Compliance Evaluation Inspection

Eval Date: 04-13-2020 Violations Found: Yes

Eval Type: Routine done by local agency

Direction Distance

Elevation Site Database(s) EPA ID Number

SHELL SERVICE STATION (Continued)

1006805301

EDR ID Number

Eval Notes: Facility is a gas station with a convenience store. Hazardous

materials on site include gasoline, diesel, carbon dioxide and various

car wash chemicals.

Eval Division: Riverside County Department of Env Health

Eval Program: HMRRP Eval Source: CERS,

Eval General Type: Compliance Evaluation Inspection

Eval Date: 05-25-2021 Violations Found: Yes

Eval Type: Routine done by local agency

Eval Notes: Routine UST inspection for annual Monitoring Certification. Joint

inspection performed with KEstrada and TSultan. ATGs as overfill were

not tested at todays certification. Overfill testing inspection is required on or before Oct 31st 2021. Failure to comply may result in further enforcement action. Reviewed report with Manager Rubaya Habib

no signature obtained due to COVID. but report will be emailed to

owners.

Eval Division: Riverside County Department of Env Health

Eval Program: UST Eval Source: CERS,

Eval General Type: Compliance Evaluation Inspection

Eval Date: 05-29-2014

Violations Found: No

Eval Type: Routine done by local agency

Eval Notes: Not reported

Eval Division: Riverside County Department of Env Health

Eval Program: HW Eval Source: CERS,

Eval General Type: Other/Unknown Eval Date: 11-30-2015

Violations Found: No

Eval Type: Other, not routine, done by local agency

Eval Notes: Final Inspection w/Mike Walling
Eval Division: Riverside County Department of Env Health

Eval Program: UST
Eval Source: CERS,

Enforcement Action:

Site ID: 403199
Site Name: Brothers Gas

Site Address: 23050 SUNNYMEAD BLVD Site City: MORENO VALLEY

 Site Zip:
 92553

 Enf Action Date:
 05-29-2014

Enf Action Type: Notice of Violation (Unified Program)

Enf Action Description: Notice of Violation Issued by the Inspector at the Time of Inspection

Enf Action Notes: Not reported

Enf Action Division: Riverside County Department of Env Health

Enf Action Program: HMRRP Enf Action Source: CERS,

Coordinates:

Site ID: 403199

Direction Distance

Elevation Site Database(s) EPA ID Number

SHELL SERVICE STATION (Continued)

1006805301

EDR ID Number

Facility Name: Brothers Gas
Env Int Type Code: HMBP
Program ID: 10316215
Coord Name: Not reported

Ref Point Type Desc: Center of a facility or station.,

Latitude: 33.939850 Longitude: -117.260100

Affiliation:

Affiliation Type Desc: Facility Mailing Address
Entity Name: Mailing Address
Entity Title: Not reported

Affiliation Address: 23050 Sunnymead Blvd

Affiliation City: Moreno Valley

Affiliation State: CA

Affiliation Country: Not reported Affiliation Zip: 92553
Affiliation Phone: ,

Parent Corporation Affiliation Type Desc: Entity Name: **Brothers Gas** Entity Title: Not reported Affiliation Address: Not reported Affiliation City: Not reported Affiliation State: Not reported Affiliation Country: Not reported Affiliation Zip: Not reported

Affiliation Phone: ,

Affiliation Type Desc: Operator Entity Name: **Brothers Gas Entity Title:** Not reported Affiliation Address: Not reported Affiliation City: Not reported Affiliation State: Not reported Affiliation Country: Not reported Affiliation Zip: Not reported Affiliation Phone: (602) 323-7889,

Affiliation Type Desc: UST Tank Owner
Entity Name: Brothers Gas Corp.
Entity Title: Not reported

Affiliation Address: Brothers.gas@yahoo.com

Affiliation City: Moreno Valley

Affiliation State: CA

Affiliation Country: United States
Affiliation Zip: 92553

Affiliation Phone: (602) 323-7889,

Affiliation Type Desc: CUPA District

Entity Name: Riverside Cnty Env Health

Entity Title: Not reported

Affiliation Address: 4065 County Circle Drive, Room 104

Affiliation City: Riverside
Affiliation State: CA

Affiliation Country: Not reported Affiliation Zip: 92503

MAP FINDINGS Map ID

Direction Distance

EDR ID Number Elevation Site Database(s) **EPA ID Number**

SHELL SERVICE STATION (Continued)

1006805301

Affiliation Phone: (951) 358-5055,

Document Preparer Affiliation Type Desc: Entity Name: Patrick Kanchy **Entity Title:** Not reported Affiliation Address: Not reported Affiliation City: Not reported Affiliation State: Not reported Affiliation Country: Not reported Affiliation Zip: Not reported

Affiliation Phone:

Affiliation Type Desc: Legal Owner Entity Name: Nazim Uddin Entity Title: Not reported

Affiliation Address: 23050 Sunnymead Blvd

Affiliation City: Moreno Valley

Affiliation State: CA

United States Affiliation Country: 92553 Affiliation Zip:

Affiliation Phone: (602) 323-7889,

Affiliation Type Desc: **UST Property Owner Name**

Entity Name: Hari Madala Entity Title: Not reported Affiliation Address: 4315 W 190th st

Affiliation City: **Torrance** Affiliation State: CA **United States** Affiliation Country: Affiliation Zip: 90504

Affiliation Phone: (310) 974-0562,

Affiliation Type Desc: **UST Tank Operator Entity Name:** Brothers Gas Corp. Entity Title: Not reported

Affiliation Address: 23050 Sunnymead Blvd

Affiliation City: Moreno Valley

Affiliation State: CA

United States Affiliation Country: Affiliation Zip: 92553

(602) 323-7889, Affiliation Phone:

Affiliation Type Desc: **Environmental Contact**

Entity Name: Nazim Uddin Entity Title: Not reported

Affiliation Address: 23050 Sunnymead Blvd

Affiliation City: Moreno Valley Affiliation State: CA

Affiliation Country: Not reported Affiliation Zip: 92553 Affiliation Phone:

Affiliation Type Desc: Identification Signer

Entity Name: Nazim Uddin Entity Title: Owner Affiliation Address: Not reported Affiliation City: Not reported

Direction Distance

Elevation Site Database(s) EPA ID Number

SHELL SERVICE STATION (Continued)

1006805301

EDR ID Number

Affiliation State: Not reported Affiliation Country: Not reported Affiliation Zip: Not reported

Affiliation Phone:

Affiliation Type Desc: Property Owner
Entity Name: Hari Madala
Entity Title: Not reported

Affiliation Address: shellonsunnymead@yahoo.com

Affiliation City: Moreno Valley

Affiliation State: CA

Affiliation Country: United States
Affiliation Zip: 92553

Affiliation Phone: (310) 974-0562,

Name: SHELL SUNNYMEAD BLVD
Address: 23050 SUNNYMEAD BLVD
City,State,Zip: MORENO VALLEY, CA 92553

Site ID: 227341 CERS ID: T0606500557

CERS Description: Leaking Underground Storage Tank Cleanup Site

Affiliation:

Affiliation Type Desc: Local Agency Caseworker

Entity Name: SHARON BOLTINGHOUSE - RIVERSIDE COUNTY LOP

Entity Title: Not reported

Affiliation Address: 3880 LEMON ST SUITE 200

Affiliation City: RIVERSIDE

Affiliation State: CA

Affiliation Country: Not reported
Affiliation Zip: Not reported
Affiliation Phone: 9519558980,

Affiliation Type Desc: Regional Board Caseworker

Entity Name: CARL BERNHARDT - SANTA ANA RWQCB (REGION 8)

Entity Title: Not reported

Affiliation Address: 3737 MAIN STREET, SUITE 500

Affiliation City: RIVERSIDE

Affiliation State: CA

Affiliation Country: Not reported Affiliation Zip: Not reported Affiliation Phone: 9517824495,

HWTS:

Name: BROTHERS GAS

Address: 23050 SUNNYMEAD BLVD

Address 2: Not reported

City, State, Zip: MORENO VALLEY, CA 92553

EPA ID: CAL000466886
Inactive Date: Not reported
Create Date: 11/18/2021
Last Act Date: Not reported
Mailing Name: Not reported

Mailing Address: 23050 SUNNYMEAD BLVD

Mailing Address 2: Not reported

MAP FINDINGS Map ID

Direction Distance

EDR ID Number Elevation Site Database(s) **EPA ID Number**

SHELL SERVICE STATION (Continued)

1006805301

Mailing City, State, Zip: MORENO VALLEY, CA 92553 **BROTHERS GAS CORP** Owner Name: Owner Address: 26965 WINTER PARK PL

Owner Address 2: Not reported

Owner City, State, Zip: MORENO VALLEY, CA 92555

Contact Name: PATRICK KANCHY Contact Address: PO BOX 511 Contact Address 2: Not reported

City, State, Zip: YUCAIPA, CA 92399

Facility Status: Active Facility Type: **PERMANENT** Category: STATE Latitude: 33.93988 Longitude: -117.260148

C25 **BROTHERS GAS RCRA NonGen / NLR** 1027093328 CAL000466886

SSW 23050 SUNNYMEAD BLVD < 1/8 **MORENO VALLEY, CA 92553**

0.115 mi.

609 ft. Site 5 of 15 in cluster C

Relative: RCRA NonGen / NLR:

Lower Date Form Received by Agency: 20211118

BROTHERS GAS Handler Name: Actual:

Handler Address: 23050 SUNNYMEAD BLVD 1646 ft. MORENO VALLEY, CA 92553

Handler City, State, Zip: EPA ID: CAL000466886

Contact Name: PATRICK KANCHY PO BOX 511 Contact Address: Contact City, State, Zip: YUCAIPA, CA 92399 Contact Telephone: 909-790-0461 Contact Fax: Not reported

PKANCHY1@VERIZON.NET Contact Email:

Contact Title: Not reported

EPA Region: 09

Land Type: Not reported

Federal Waste Generator Description: Not a generator, verified

Non-Notifier: Not reported Biennial Report Cycle: Not reported Accessibility: Not reported Active Site Indicator: Not reported State District Owner: Not reported State District: Not reported

Mailing Address: 23050 SUNNYMEAD BLVD Mailing City, State, Zip: MORENO VALLEY, CA 92553 Owner Name: **BROTHERS GAS CORP**

Owner Type: Other

Operator Name: PATRICK KANCHY

Operator Type: Other Short-Term Generator Activity: No Importer Activity: No Mixed Waste Generator: No Transporter Activity: No Transfer Facility Activity: No Recycler Activity with Storage: No Small Quantity On-Site Burner Exemption: No Smelting Melting and Refining Furnace Exemption: No **Underground Injection Control:** No

Treatment Storage and Disposal Type:

Distance Elevation Site

Site Database(s) EPA ID Number

Not reported

BROTHERS GAS (Continued)

1027093328

EDR ID Number

Off-Site Waste Receipt:

Universal Waste Indicator:

Universal Waste Destination Facility:

No Federal Universal Waste:

No

Active Site Fed-Reg Treatment Storage and Disposal Facility:
Active Site Converter Treatment storage and Disposal Facility:
Not reported
Not reported
Not reported
Not reported

Active Site State-Reg Handler: --

Federal Facility Indicator: Not reported

Hazardous Secondary Material Indicator: N

Sub-Part K Indicator: Not reported Commercial TSD Indicator: No

2018 GPRA Permit Baseline:

2018 GPRA Renewals Baseline:

Not on the Baseline
Permit Renewals Workload Universe:

Not reported
Permit Workload Universe:

Not reported
Permit Progress Universe:

Not reported
Post-Closure Workload Universe:

Not reported
Not reported
Not reported
Not reported
Not reported

202 GPRA Corrective Action Baseline:

Corrective Action Workload Universe:

No Subject to Corrective Action Universe:

No Non-TSDFs Where RCRA CA has Been Imposed Universe:

No TSDFs Potentially Subject to CA Under 3004 (u)/(v) Universe:

No TSDFs Only Subject to CA under Discretionary Auth Universe:

No

Corrective Action Priority Ranking: No NCAPS ranking

Environmental Control Indicator:

Institutional Control Indicator:

No
Human Exposure Controls Indicator:

N/A
Groundwater Controls Indicator:

N/A

Operating TSDF Universe:

Full Enforcement Universe:

Not reported

Not reported

Significant Non-Complier Universe:

Unaddressed Significant Non-Complier Universe:

No Addressed Significant Non-Complier Universe:

No Significant Non-Complier With a Compliance Schedule Universe:

No

Financial Assurance Required: Not reported Handler Date of Last Change: 20211122 Recognized Trader-Importer: No Recognized Trader-Exporter: No Importer of Spent Lead Acid Batteries: No Exporter of Spent Lead Acid Batteries: No Recycler Activity Without Storage: No Manifest Broker: No Sub-Part P Indicator: No

Handler - Owner Operator:

Owner/Operator Indicator: Operator

Owner/Operator Name: PATRICK KANCHY

Legal Status:OtherDate Became Current:Not reportedDate Ended Current:Not reportedOwner/Operator Address:PO BOX 511Owner/Operator City,State,Zip:YUCAIPA, CA 92399Owner/Operator Telephone:909-790-0461

MAP FINDINGS Map ID

Direction Distance

EDR ID Number Elevation Site Database(s) **EPA ID Number**

BROTHERS GAS (Continued) 1027093328

Owner/Operator Telephone Ext: Not reported Not reported Owner/Operator Fax: Owner/Operator Email: Not reported

Owner/Operator Indicator: Owner

BROTHERS GAS CORP Owner/Operator Name:

Legal Status: Other Date Became Current: Not reported Date Ended Current: Not reported

Owner/Operator Address: 26965 WINTER PARK PL Owner/Operator City, State, Zip: MORENO VALLEY, CA 92555

Owner/Operator Telephone: 602-323-7889 Owner/Operator Telephone Ext: Not reported Owner/Operator Fax: Not reported Owner/Operator Email: Not reported

Historic Generators:

Receive Date: 20211118

Handler Name: **BROTHERS GAS**

Federal Waste Generator Description: Not a generator, verified

State District Owner: Not reported

Large Quantity Handler of Universal Waste: No Recognized Trader Importer: No Recognized Trader Exporter: No Spent Lead Acid Battery Importer: No Spent Lead Acid Battery Exporter: No Current Record: Yes Non Storage Recycler Activity: No Electronic Manifest Broker: No

List of NAICS Codes and Descriptions:

NAICS Code: 447190

NAICS Description: OTHER GASOLINE STATIONS

Facility Has Received Notices of Violations:

Violations: No Violations Found

Evaluation Action Summary:

Evaluations: No Evaluations Found

C26 LUST S104791928 SHELL #23050 N/A

SSW 23050 SUNNYMEAD BLVD < 1/8 **MORENO VALLEY, CA 92553**

0.115 mi.

609 ft. Site 6 of 15 in cluster C

Relative: LUST REG 8: Lower Name: SHELL #23050

23050 SUNNYMEAD BLVD Address: Actual:

MORENO VALLEY City: 1646 ft.

Region: 8

County: Riverside

Regional Board: Santa Ana Region Facility Status: Leak being confirmed

Case Number: 083303323T

MAP FINDINGS Map ID Direction

Distance

EDR ID Number Elevation Site Database(s) **EPA ID Number**

SHELL #23050 (Continued)

Local Case Num: 9814760 Aquifer affected Case Type: Substance: Gasoline Qty Leaked: Not reported Abate Method: Not reported **FREDERICK** Cross Street: Not reported Enf Type: Funding: Not reported How Discovered: Not reported How Stopped: Not reported Not reported Leak Cause: Not reported Leak Source: T0606500557 Global ID: How Stopped Date: Not reported 12/15/1998 Enter Date: Date Confirmation of Leak Began: 1/1/1965 Date Preliminary Assessment Began: Not reported 12/3/1998 Discover Date: **Enforcement Date:** Not reported Close Date: Not reported Date Prelim Assessment Workplan Submitted: Not reported Date Pollution Characterization Began: Not reported Date Remediation Plan Submitted: Not reported Date Remedial Action Underway: Not reported Date Post Remedial Action Monitoring: Not reported Enter Date: 12/15/1998

GW Qualifies: Soil Qualifies:

Operator: Not reported Facility Contact: Not reported Not reported Interim: Oversite Program: LUST Latitude: 33.939178 -117.2571125 Longitude: MTBE Date: 9/18/2003 Max MTBE GW: 76000 MTBE Concentration: 0 Max MTBE Soil: 9500 MTBE Fuel:

MTBE Tested: MTBE Detected. Site tested for MTBE & MTBE detected

MTBE Class: CAB Staff:

Staff Initials: SCB Lead Agency: Local Agency

Local Agency: 33000L Hydr Basin #: SAN JACINTO (8-5)

Beneficial: Not reported Priority: Not reported Cleanup Fund Id: Not reported Work Suspended: Not reported

Summary: Not reported S104791928

Direction Distance

Distance EDR ID Number Elevation Site EDR ID Number Database(s) EPA ID Number

C27 TAKEDA ATSUKO EDR Hist Auto 1020254499
SSW 23050 SUNNYMEAD BLVD N/A

SSW 23050 SUNNYMEAD BLVD < 1/8 MORENO VALLEY, CA 92553

0.115 mi.

609 ft. Site 7 of 15 in cluster C

Relative: Lower

EDR Hist Auto

Actual: Year: Name: Type: 1646 ft. 1998 SHELL OIL FD MART & CAR WASH Grocery Stores

1999 SHELL OIL FD MART & CAR WASH
2000 SHELL OIL FD MART & CAR WASH
Gasoline Service
Gasoline Service

Gasoline Service Stations 2001 SHELL OIL FD MART & CAR WASH **Gasoline Service Stations** 2002 SHELL OIL FD MART & CAR WASH **Gasoline Service Stations** 2003 SHELL OIL FD MART & CAR WASH **Gasoline Service Stations** 2004 SHELL OIL FD MART & CAR WASH Gasoline Service Stations 2005 TAKEDA ATSUKO Gasoline Service Stations, NEC 2006 TAKEDA ATSUKO Gasoline Service Stations, NEC 2007 TAKEDA ATSUKO Gasoline Service Stations, NEC 2008 TAKEDA ATSUKO Gasoline Service Stations, NEC 2009 TAKEDA ATSUKO Gasoline Service Stations, NEC Gasoline Service Stations, NEC 2010 TAKEDA ATSUKO 2011 TAKEDA ATSUKO Gasoline Service Stations, NEC 2012 TAKEDA ATSUKO Gasoline Service Stations, NEC Gasoline Service Stations, NEC 2013 TAKEDA ATSUKO 2014 TAKEDA ATSUKO Gasoline Service Stations, NEC

C28 MADALA INVESTMENTS LLC DBA SRI SHELL RCRA NonGen / NLR 1025870595 SSW 23050 SUNNYMEAD BLVD CAL000427659

< 1/8 MORENO VALLEY, CA 92553

0.115 mi.

609 ft. Site 8 of 15 in cluster C

Relative: RCRA NonGen / NLR:

Lower Date Form Received by Agency: 20170510

Actual: MADALA INVESTMENTS LLC DBA SRI SHELL

1646 ft.Handler Address:23050 SUNNYMEAD BLVDHandler City, State, Zip:MORENO VALLEY, CA 92553

EPA ID: CAL000427659
Contact Name: HARI MADALA

Contact Address: 23050 SUNNYMEAD BLVD
Contact City, State, Zip: MORENO VALLEY, CA 92553

Contact Telephone: 310-974-0562
Contact Fax: Not reported

Contact Email: SHELLONSUNNYMEAD@YAHOO.COM

Contact Title: Not reported EPA Region: 09

Land Type: 09

Not reported

Federal Waste Generator Description: Not a generator, verified

Non-Notifier:

Not reported
Biennial Report Cycle:

Accessibility:

Active Site Indicator:

State District Owner:

State District:

Not reported

Not reported

Not reported

Not reported

Not reported

Mailing Address: 23050 SUNNYMEAD BLVD
Mailing City, State, Zip: MORENO VALLEY, CA 92553

Owner Name: HARI MADALA

Owner Type: Other

Operator Name: HARI MADALA

Distance EDR ID Number
Elevation Site EDR ID Number
Database(s) EPA ID Number

MADALA INVESTMENTS LLC DBA SRI SHELL (Continued)

1025870595

Operator Type: Other Short-Term Generator Activity: No Importer Activity: No Mixed Waste Generator: No Transporter Activity: No Transfer Facility Activity: No Recycler Activity with Storage: Yes Small Quantity On-Site Burner Exemption: Nο Smelting Melting and Refining Furnace Exemption: No **Underground Injection Control:** No Off-Site Waste Receipt: Nο Universal Waste Indicator: Yes Universal Waste Destination Facility: Yes Federal Universal Waste: No

Active Site Fed-Reg Treatment Storage and Disposal Facility:
Active Site Converter Treatment storage and Disposal Facility:
Active Site State-Reg Treatment Storage and Disposal Facility:
Not reported
Not reported

Active Site State-Reg Handler: -

Federal Facility Indicator: Not reported

Hazardous Secondary Material Indicator: N

Sub-Part K Indicator: Not reported

Commercial TSD Indicator: No

Treatment Storage and Disposal Type: Not reported

2018 GPRA Permit Baseline:

Not on the Baseline
2018 GPRA Renewals Baseline:

Not on the Baseline

Permit Renewals Workload Universe:

Permit Workload Universe:

Permit Progress Universe:

Post-Closure Workload Universe:

Closure Workload Universe:

Not reported

Not reported

Not reported

Not reported

202 GPRA Corrective Action Baseline:

Corrective Action Workload Universe:

No Subject to Corrective Action Universe:

No Non-TSDFs Where RCRA CA has Been Imposed Universe:

No TSDFs Potentially Subject to CA Under 3004 (u)/(v) Universe:

No

TSDFs Only Subject to CA under Discretionary Auth Universe: No

Corrective Action Priority Ranking: No NCAPS ranking

Environmental Control Indicator: No
Institutional Control Indicator: No
Human Exposure Controls Indicator: N/A
Groundwater Controls Indicator: N/A

Operating TSDF Universe:

Full Enforcement Universe:

Not reported
Not reported

Significant Non-Complier Universe: No
Unaddressed Significant Non-Complier Universe: No
Addressed Significant Non-Complier Universe: No
Significant Non-Complier With a Compliance Schedule Universe: No

Financial Assurance Required:

Handler Date of Last Change:

Not reported
20190628

Recognized Trader-Importer:

Recognized Trader-Exporter:

No
Importer of Spent Lead Acid Batteries:

No
Exporter of Spent Lead Acid Batteries:

No
Recycler Activity Without Storage:

No
Manifest Broker:

No
Sub-Part P Indicator:

No

Distance Elevation

Site Database(s) EPA ID Number

MADALA INVESTMENTS LLC DBA SRI SHELL (Continued)

1025870595

EDR ID Number

Handler - Owner Operator:

Owner/Operator Indicator: Operator
Owner/Operator Name: HARI MADALA

Legal Status:OtherDate Became Current:Not reportedDate Ended Current:Not reported

Owner/Operator Address: 23050 SUNNYMEAD BLVD
Owner/Operator City, State, Zip: MORENO VALLEY, CA 92553

Owner/Operator Telephone: 310-974-0562
Owner/Operator Telephone Ext: Not reported
Owner/Operator Fax: Not reported
Owner/Operator Email: Not reported

Owner/Operator Indicator:
Owner/Operator Name:
HARI MADALA
Legal Status:
Other
Date Became Current:
Not reported
Owner/Operator Address:
Owner/Operator City, State, Zip:
Owner/Operator Indicator:
Owner/Operator City, State, Zip:
Owner/Operator Indicator:
Owner/Operator Indicator:
Owner/Operator Indicator:
Other
Not reported
Not reported
TORRANCE, CA 90504

Owner/Operator Telephone: 310-974-0562
Owner/Operator Telephone Ext: Not reported
Owner/Operator Fax: Not reported
Owner/Operator Email: Not reported

Historic Generators:

Receive Date: 20170510
Handler Name: MADALA INVESTMENTS LLC DBA SRI SHELL
Federal Waste Generator Description: Not a generator, verified

State District Owner: Not reported

Large Quantity Handler of Universal Waste: No Recognized Trader Importer: No Recognized Trader Exporter: No Spent Lead Acid Battery Importer: No Spent Lead Acid Battery Exporter: No Current Record: Yes Non Storage Recycler Activity: Not reported Electronic Manifest Broker: Not reported

List of NAICS Codes and Descriptions:

NAICS Code: 44719

NAICS Description: OTHER GASOLINE STATIONS

Facility Has Received Notices of Violations:

Violations: No Violations Found

Evaluation Action Summary:

Evaluations: No Evaluations Found

Direction Distance

Distance Elevation Site EDR ID Number Database(s) EPA ID Number

D29 DISCOUNT TIRE CENTERS #077 CERS HAZ WASTE S113024832 SE 23316 SUNNYMEAD BLVD HAZNET N/A

SE 23316 SUNNYMEAD BLVD <1/8 MORENO VALLEY, CA 92553

0.123 mi.

647 ft. Site 1 of 4 in cluster D

Relative: CERS HAZ WASTE:

LowerName:DISCOUNT TIRE CENTERS #077Actual:Address:23316 SUNNYMEAD BLVD1642 ft.City,State,Zip:MORENO VALLEY, CA 92553

 Site ID:
 25399

 CERS ID:
 10319119

CERS Description: Hazardous Waste Generator

HAZNET:

Year:

Name: ANDONIAN ENTERPRISES INC DBA DISCOUNT TIRE CENTERS #77

Address: 23316 SUNNYMEAD BLVD

Address 2: Not reported

City, State, Zip: MORENO VALLEY, CA 92801

Contact: ORLANDO FRANCO
Telephone: 7148619024
Mailing Name: Not reported

Mailing Address: 1139 N. PATT STREET

Year: 2018

 Gepaid:
 CAL000009348

 TSD EPA ID:
 CAD097030993

CA Waste Code: 352 - Other organic solids

Disposal Method: H141 - Storage, Bulking, And/Or Transfer Off Site--No

Treatment/Reovery (H010-H129) Or (H131-H135)

Tons: 0.10000

Year: 2011

 Gepaid:
 CAL000009348

 TSD EPA ID:
 CAT080013352

CA Waste Code: 223 - Unspecified oil-containing waste

2010

Disposal Method: H039 - Other Recovery Of Reclamation For Reuse Including Acid

Regeneration, Organics Recovery Ect

Tons: 0.22935

 Gepaid:
 CAL000009348

 TSD EPA ID:
 CAT080013352

CA Waste Code: 223 - Unspecified oil-containing waste

Disposal Method: H039 - Other Recovery Of Reclamation For Reuse Including Acid

Regeneration, Organics Recovery Ect

Tons: 0.22935

Year: 2007

 Gepaid:
 CAL000009348

 TSD EPA ID:
 CAT080013352

CA Waste Code: 135 - Unspecified aqueous solution

Disposal Method: H039 - Other Recovery Of Reclamation For Reuse Including Acid

Regeneration, Organics Recovery Ect

Tons: 0.21

Year: 2005

 Gepaid:
 CAL000009348

 TSD EPA ID:
 CAT080013352

CERS

HWTS

Direction Distance

Elevation Site Database(s) EPA ID Number

DISCOUNT TIRE CENTERS #077 (Continued)

S113024832

EDR ID Number

CA Waste Code: 135 - Unspecified aqueous solution

Disposal Method: -

Tons: 0.567 Year: 2005

 Gepaid:
 CAL000009348

 TSD EPA ID:
 CAT080013352

CA Waste Code: 343 - Unspecified organic liquid mixture

Disposal Method: R01 - Recycler

Tons: 0.051

Year: 2005

 Gepaid:
 CAL000009348

 TSD EPA ID:
 CAT080013352

CA Waste Code:

Disposal Method: R01 - Recycler Tons: Not reported

Year: 2003

 Gepaid:
 CAL000009348

 TSD EPA ID:
 CAT000613927

CA Waste Code: 134 - Aqueous solution with total organic residues less than 10

percent

Disposal Method: H01 - Transfer Station

Tons: 0.2436

Year: 2003

Gepaid: CAL000009348
TSD EPA ID: CAT080013352

CA Waste Code: 222 - Oil/water separation sludge

Disposal Method: R01 - Recycler Tons: 5.6295

Year: 2002

 Gepaid:
 CAL000009348

 TSD EPA ID:
 CAT000613927

CA Waste Code: 134 - Aqueous solution with total organic residues less than 10

percent

Disposal Method: H01 - Transfer Station

Tons: 0.2058

<u>Click this hyperlink</u> while viewing on your computer to access 6 additional CA HAZNET: record(s) in the EDR Site Report.

Additional Info:

Year: 1997

Gen EPA ID: CAL000009348

Shipment Date: 19971024 Creation Date: 4/16/1998 0:00:00 Receipt Date: Not reported Manifest ID: 95333963 Trans EPA ID: CAD982413262 Trans Name: Not reported Trans 2 EPA ID: Not reported Trans 2 Name: Not reported

Direction Distance

Elevation Site Database(s) EPA ID Number

DISCOUNT TIRE CENTERS #077 (Continued)

S113024832

EDR ID Number

TSDF EPA ID: CAD981696420
Trans Name: Not reported
TSDF Alt EPA ID: CAD981696420
TSDF Alt Name: Not reported

Waste Code Description: 134 - Aqueous solution with <10% total organic residues

RCRA Code:

Meth Code:

Quantity Tons:

Waste Quantity:

Quantity Unit:

Not reported

- Not reported

9.189

45

G

Additional Code 1: Not reported
Additional Code 2: Not reported
Additional Code 3: Not reported
Additional Code 4: Not reported
Additional Code 5: Not reported

 Shipment Date:
 19970326

 Creation Date:
 6/26/1997 0:00:00

Receipt Date: 19970404 Manifest ID: 96171598 Trans EPA ID: CAL000027724 Trans Name: Not reported Trans 2 EPA ID: Not reported Trans 2 Name: Not reported CAD044429835 TSDF EPA ID: Trans Name: Not reported TSDF Alt EPA ID: CAD044429835 TSDF Alt Name: Not reported

Waste Code Description: 221 - Waste oil and mixed oil

RCRA Code: F001

Meth Code: R01 - Recycler

Quantity Tons:0.95Waste Quantity:250Quantity Unit:G

Additional Code 1: Not reported Additional Code 2: Not reported Additional Code 3: Not reported Additional Code 4: Not reported Additional Code 5: Not reported Not reported

Additional Info:

Year: 1999

Gen EPA ID: CAL000009348

Shipment Date: 19990930

Creation Date: 11/18/1999 0:00:00

Receipt Date: 19990930 Manifest ID: 99126986 Trans EPA ID: CAD028277036 Trans Name: Not reported Trans 2 EPA ID: Not reported Trans 2 Name: Not reported TSDF EPA ID: CAT080025711 Not reported Trans Name: TSDF Alt EPA ID: Not reported TSDF Alt Name: Not reported

Waste Code Description: 134 - Aqueous solution with <10% total organic residues

Direction Distance

Elevation Site Database(s) **EPA ID Number**

DISCOUNT TIRE CENTERS #077 (Continued)

S113024832

EDR ID Number

RCRA Code: Not reported

H01 - Transfer Station Meth Code:

Quantity Tons: 0.462 Waste Quantity: 110 Quantity Unit:

Additional Code 1: Not reported Additional Code 2: Not reported Additional Code 3: Not reported Additional Code 4: Not reported Additional Code 5: Not reported

Additional Info:

2000 Year:

Gen EPA ID: CAL000009348

Shipment Date: 20000531

Creation Date: 7/12/2000 0:00:00 Receipt Date: 20000531 Manifest ID: 20093039 Trans EPA ID: CAD028277036 Trans Name: Not reported Trans 2 EPA ID: Not reported Trans 2 Name: Not reported CAT080025711 TSDF EPA ID: Trans Name: Not reported TSDF Alt EPA ID: Not reported

Not reported Waste Code Description: 134 - Aqueous solution with <10% total organic residues

RCRA Code: Not reported

H01 - Transfer Station Meth Code:

Quantity Tons: 0.21 Waste Quantity: 50 Quantity Unit: G

Additional Code 1: Not reported Additional Code 2: Not reported Not reported Additional Code 3: Additional Code 4: Not reported Additional Code 5: Not reported

Additional Info:

TSDF Alt Name:

2003 Year:

Gen EPA ID: CAL000009348

Shipment Date: 20030528 6/23/2004 9:59:25 Creation Date: Receipt Date: 20030528 Manifest ID: 22674963 Trans EPA ID: TXR000050930 Trans Name: Not reported Not reported Trans 2 EPA ID: Trans 2 Name: Not reported CAT000613927 TSDF EPA ID: Trans Name: Not reported

TSDF Alt EPA ID: CAT000613927 TSDF Alt Name: Not reported

Waste Code Description: 134 - Aqueous solution with <10% total organic residues

Direction Distance

Elevation Site Database(s) EPA ID Number

DISCOUNT TIRE CENTERS #077 (Continued)

S113024832

EDR ID Number

RCRA Code: D039

Meth Code: H01 - Transfer Station

Quantity Tons:0.0168Waste Quantity:4Quantity Unit:G

Additional Code 1:

Additional Code 2:

Additional Code 3:

Additional Code 4:

Additional Code 4:

Additional Code 5:

Not reported

Not reported

Not reported

Shipment Date: 20030528 6/23/2004 9:59:25 Creation Date: Receipt Date: 20030528 Manifest ID: 22674963 Trans EPA ID: TXR000050930 Trans Name: Not reported Trans 2 EPA ID: Not reported Trans 2 Name: Not reported TSDF EPA ID: CAT000613927 Trans Name: Not reported TSDF Alt EPA ID: CAT000613927 TSDF Alt Name: Not reported

Waste Code Description: 134 - Aqueous solution with <10% total organic residues

RCRA Code: Not reported
Meth Code: H01 - Transfer Station

Quantity Tons: 0.084
Waste Quantity: 20
Quantity Unit: G

Additional Code 1: Not reported Additional Code 2: Not reported Additional Code 3: Not reported Additional Code 4: Not reported Additional Code 5: Not reported Not reported

Shipment Date: 20030516

Creation Date: 6/23/2004 10:00:42

Receipt Date: 20030516 Manifest ID: 22465693 Trans EPA ID: CAD028277036 Trans Name: Not reported Trans 2 EPA ID: Not reported Trans 2 Name: Not reported TSDF EPA ID: CAT080013352 Not reported Trans Name: TSDF Alt EPA ID: CAT080013352 TSDF Alt Name: Not reported

Waste Code Description: 222 - Oil/water separation sludge

RCRA Code:

Meth Code:

Quantity Tons:

Waste Quantity:

Quantity Unit:

Additional Code 1:

Not reported

R01 - Recycler

5.6295

1350

Quantity Unit:

G

Additional Code 1: Not reported Additional Code 2: Not reported Additional Code 3: Not reported Additional Code 4: Not reported

Direction Distance

EDR ID Number Elevation Site Database(s) **EPA ID Number**

DISCOUNT TIRE CENTERS #077 (Continued)

S113024832

Additional Code 5: Not reported

20030410 Shipment Date:

Creation Date: 6/21/2003 18:30:56 Receipt Date: 20030410 Manifest ID: 22442625 Trans EPA ID: TXR000050930 Trans Name: Not reported Trans 2 EPA ID: Not reported Trans 2 Name: Not reported

TSDF EPA ID: CAT000613927 Trans Name: Not reported TSDF Alt EPA ID: CAT000613927 TSDF Alt Name: Not reported

134 - Aqueous solution with <10% total organic residues Waste Code Description:

RCRA Code: Not reported

Meth Code: H01 - Transfer Station

Quantity Tons: 0.063 Waste Quantity: 15 **Quantity Unit:** G

Additional Code 1: Not reported Additional Code 2: Not reported Additional Code 3: Not reported Additional Code 4: Not reported Additional Code 5: Not reported

Shipment Date: 20030210

Creation Date: 5/18/2003 14:28:17

Receipt Date: 20030210 Manifest ID: 22430028 Trans EPA ID: TXR000050930 Trans Name: Not reported Trans 2 EPA ID: Not reported Trans 2 Name: Not reported TSDF EPA ID: CAT000613927 Not reported Trans Name: TSDF Alt EPA ID: CAT000613927 TSDF Alt Name: Not reported

Waste Code Description: 134 - Aqueous solution with <10% total organic residues

RCRA Code: Not reported

Meth Code: H01 - Transfer Station

Quantity Tons: 0.063 Waste Quantity: 15 Quantity Unit: G

Additional Code 1: Not reported Additional Code 2: Not reported Additional Code 3: Not reported Additional Code 4: Not reported Additional Code 5: Not reported

Shipment Date: 20030210

Creation Date: 5/18/2003 14:28:17

Receipt Date: 20030210 Manifest ID: 22430028 Trans EPA ID: TXR000050930 Trans Name: Not reported Trans 2 EPA ID: Not reported

Direction Distance

Elevation Site Database(s) EPA ID Number

DISCOUNT TIRE CENTERS #077 (Continued)

S113024832

EDR ID Number

Trans 2 Name:
TSDF EPA ID:
CAT000613927
Trans Name:
Not reported
TSDF Alt EPA ID:
CAT000613927
TSDF Alt Name:
Not reported
Not reported

Waste Code Description: 134 - Aqueous solution with <10% total organic residues

RCRA Code: D039

Meth Code: H01 - Transfer Station

Quantity Tons: 0.0168
Waste Quantity: 4
Quantity Unit: G

Additional Code 1: Not reported Additional Code 2: Not reported Additional Code 3: Not reported Additional Code 4: Not reported Additional Code 5: Not reported

Additional Info:

Year: 2011

Gen EPA ID: CAL000009348

Shipment Date: 20110521

Creation Date: 7/25/2011 18:30:12

 Receipt Date:
 20110601

 Manifest ID:
 008034147JJK

 Trans EPA ID:
 CAD028277036

Trans Name: ASBURY ENVIRONMENTAL SERVICES

Trans 2 EPA ID:
Not reported
Trans 2 Name:
Not reported
TSDF EPA ID:
CAT080013352
Trans Name:
DEMENNO / KERDOON

TSDF Alt EPA ID: Not reported TSDF Alt Name: Not reported

Waste Code Description: 223 - Unspecified oil-containing waste

RCRA Code: Not reported

Meth Code: H039 - Other Recovery Of Reclamation For Reuse Including Acid

Regeneration, Organics Recovery Ect

Quantity Tons:0.22935Waste Quantity:55Quantity Unit:G

Additional Code 1:

Additional Code 2:

Additional Code 3:

Additional Code 4:

Additional Code 4:

Additional Code 5:

Not reported

Not reported

Not reported

Additional Info:

Year: 2010

Gen EPA ID: CAL000009348

 Shipment Date:
 20100114

 Creation Date:
 4/12/2010 18:31:35

 Receipt Date:
 20100127

 Manifest ID:
 006518313JJK

Trans EPA ID: CAD028277036

Trans Name: ASBURY ENVIRONMENTAL SERVICES

Direction Distance

Elevation Site Database(s) EPA ID Number

DISCOUNT TIRE CENTERS #077 (Continued)

S113024832

EDR ID Number

Trans 2 EPA ID:

Not reported

Not reported

Not reported

CAT080013352

Trans Name: DEMENNO / KERDOON

TSDF Alt EPA ID: Not reported TSDF Alt Name: Not reported

Waste Code Description: 223 - Unspecified oil-containing waste

RCRA Code: Not reported

Meth Code: H039 - Other Recovery Of Reclamation For Reuse Including Acid

Regeneration, Organics Recovery Ect

Quantity Tons:0.22935Waste Quantity:55Quantity Unit:G

Additional Code 1: Not reported Additional Code 2: Not reported Additional Code 3: Not reported Additional Code 4: Not reported Additional Code 5: Not reported

Additional Info:

Trans Name:

Year: 1996

Gen EPA ID: CAL000009348

Shipment Date: 19960916 Creation Date: 5/20/1997 0:00:00 Receipt Date: 19960916 Manifest ID: 96339863 Trans EPA ID: CAL000027724 Trans Name: Not reported Trans 2 EPA ID: Not reported Trans 2 Name: Not reported TSDF EPA ID: CAD981696420 Trans Name: Not reported

TSDF Alt EPA ID: Not reported TSDF Alt Name: Not reported

Waste Code Description:

RCRA Code:

Meth Code:

Meth Code:

222 - Oil/water separation sludge
Not reported
H01 - Transfer Station

Meth Code:H01 - TraQuantity Tons:5.9422Waste Quantity:1425

Quantity Unit:

Additional Code 1:

Additional Code 2:

Additional Code 3:

Not reported

Not reported

Additional Code 4: Not reported Additional Code 5: Not reported

Shipment Date: 19960711 Creation Date: 5/20/1997 0:00:00 Receipt Date: 19960711 Manifest ID: 96090784 Trans EPA ID: CAL000027724 Trans Name: Not reported Trans 2 EPA ID: Not reported Trans 2 Name: Not reported TSDF EPA ID: CAD981696420

Not reported

Direction Distance

EDR ID Number Elevation Site Database(s) **EPA ID Number**

DISCOUNT TIRE CENTERS #077 (Continued)

S113024832

TSDF Alt EPA ID: Not reported Not reported TSDF Alt Name:

Waste Code Description: 134 - Aqueous solution with <10% total organic residues

RCRA Code: Not reported

Meth Code: H01 - Transfer Station

Quantity Tons: 0.231 Waste Quantity: 55 Quantity Unit: G

Additional Code 1: Not reported Additional Code 2: Not reported Not reported Additional Code 3: Additional Code 4: Not reported Not reported Additional Code 5:

Additional Info:

2007 Year:

Gen EPA ID: CAL000009348

Shipment Date: 20070710

Creation Date: 11/5/2007 18:30:43

Receipt Date: 20070718 Manifest ID: 002533098JJK Trans EPA ID: CAD028277036

ASBURY ENVIRONMENTAL SERVICES Trans Name:

Trans 2 EPA ID: Not reported Trans 2 Name: Not reported TSDF EPA ID: CAT080013352

Trans Name: DEMENNO / KERDOON

TSDF Alt EPA ID: Not reported Not reported TSDF Alt Name:

Waste Code Description: 135 - Unspecified aqueous solution

RCRA Code: Not reported

H039 - Other Recovery Of Reclamation For Reuse Including Acid Meth Code:

Regeneration, Organics Recovery Ect

Quantity Tons: 0.21 50 Waste Quantity: Quantity Unit: G

Additional Code 1: Not reported Additional Code 2: Not reported Additional Code 3: Not reported Additional Code 4: Not reported Additional Code 5: Not reported

Additional Info:

Year: 2002

Gen EPA ID: CAL000009348

Shipment Date: 20021220 Creation Date: 4/2/2003 18:31:15 Receipt Date: 20021220 Manifest ID: 22197406 Trans EPA ID: SCR000075150 Trans Name: Not reported Trans 2 EPA ID: Not reported Trans 2 Name: Not reported TSDF EPA ID: CAT000613927

Direction Distance

Elevation Site Database(s) EPA ID Number

DISCOUNT TIRE CENTERS #077 (Continued)

S113024832

EDR ID Number

Trans Name: Not reported TSDF Alt EPA ID: Not reported TSDF Alt Name: Not reported

Waste Code Description: 134 - Aqueous solution with <10% total organic residues

RCRA Code: Not reported

Meth Code: H01 - Transfer Station

Quantity Tons: 0.063
Waste Quantity: 15
Quantity Unit: G

Additional Code 1: Not reported Additional Code 2: Not reported Additional Code 3: Not reported Additional Code 4: Not reported Additional Code 5: Not reported

Shipment Date: 20021023

Creation Date: 2/18/2003 18:31:24

Receipt Date: 20021023 Manifest ID: 21911590 SCR000075150 Trans EPA ID: Trans Name: Not reported Trans 2 EPA ID: Not reported Trans 2 Name: Not reported TSDF EPA ID: CAT000613927 Trans Name: Not reported TSDF Alt EPA ID: Not reported TSDF Alt Name: Not reported

Waste Code Description: 134 - Aqueous solution with <10% total organic residues

RCRA Code: Not reported

Meth Code: H01 - Transfer Station

Quantity Tons: 0.063
Waste Quantity: 15
Quantity Unit: G

Additional Code 1: Not reported
Additional Code 2: Not reported
Additional Code 3: Not reported
Additional Code 4: Not reported
Additional Code 5: Not reported

Shipment Date: 20021023

Creation Date: 2/18/2003 18:31:24

Receipt Date: 20021023 Manifest ID: 21911590 Trans EPA ID: SCR000075150 Trans Name: Not reported Trans 2 EPA ID: Not reported Trans 2 Name: Not reported TSDF EPA ID: CAT000613927 Trans Name: Not reported TSDF Alt EPA ID: Not reported TSDF Alt Name: Not reported

Waste Code Description: 134 - Aqueous solution with <10% total organic residues

RCRA Code: D039

Meth Code: H01 - Transfer Station

Quantity Tons:0.0168Waste Quantity:4Quantity Unit:G

Direction Distance

EDR ID Number Elevation Site Database(s) **EPA ID Number**

DISCOUNT TIRE CENTERS #077 (Continued)

S113024832

Additional Code 1: Not reported Additional Code 2: Not reported Additional Code 3: Not reported Additional Code 4: Not reported Additional Code 5: Not reported

20020701 Shipment Date: Creation Date: 2/7/2003 18:31:14 Receipt Date: 20020701 Manifest ID: 21735121 SCR000075150 Trans EPA ID: Trans Name: Not reported Trans 2 EPA ID: Not reported Trans 2 Name: Not reported CAT000613927 TSDF EPA ID: Trans Name: Not reported TSDF Alt EPA ID: Not reported TSDF Alt Name: Not reported

Waste Code Description: 134 - Aqueous solution with <10% total organic residues

RCRA Code: Not reported

Meth Code: H01 - Transfer Station

Quantity Tons: 0.063 Waste Quantity: 15 Quantity Unit:

Additional Code 1: Not reported Additional Code 2: Not reported Additional Code 3: Not reported Additional Code 4: Not reported Additional Code 5: Not reported

Additional Info:

Year: 2005

Gen EPA ID: CAL000009348

Shipment Date: 20050930

Creation Date: 3/12/2006 18:31:42

Receipt Date: 20051006 Manifest ID: 24892805 Trans EPA ID: CAD028277036

Trans Name: ASBURY ENVIRONMENTAL SERVICES

Trans 2 EPA ID: Not reported Trans 2 Name: Not reported TSDF EPA ID: CAT080013352

DEMENNO / KERDOON Trans Name:

TSDF Alt EPA ID: CAT080013352 TSDF Alt Name: Not reported Waste Code Description: - Not reported RCRA Code: Not reported R01 - Recycler Meth Code: **Quantity Tons:** Not reported Waste Quantity: Not reported Quantity Unit: Not reported Additional Code 1: Not reported Additional Code 2: Not reported Additional Code 3: Not reported Additional Code 4: Not reported Additional Code 5: Not reported

Direction Distance

Elevation Site Database(s) EPA ID Number

DISCOUNT TIRE CENTERS #077 (Continued)

S113024832

EDR ID Number

Shipment Date: 20050930

 Creation Date:
 3/12/2006 18:31:42

 Receipt Date:
 20051006

 Manifest ID:
 24892805

 Trans EPA ID:
 CAD028277036

Trans Name: ASBURY ENVIRONMENTAL SERVICES

Trans 2 EPA ID:
Not reported
Not reported
TSDF EPA ID:
CAT080013352
Trans Name:
DEMENNO / KERDOON

TSDF Alt EPA ID: CAT080013352
TSDF Alt Name: Not reported

Waste Code Description: 135 - Unspecified aqueous solution

RCRA Code:

Meth Code:

Quantity Tons:

Waste Quantity:

Quantity Unit:

Not reported

0.567

135

G

Additional Code 1: Not reported Additional Code 2: Not reported Additional Code 3: Not reported Additional Code 4: Not reported Additional Code 5: Not reported

Shipment Date: 20050106

Creation Date: 4/20/2006 18:32:04

 Receipt Date:
 20050113

 Manifest ID:
 24016461

 Trans EPA ID:
 CAD028277036

Trans Name: ASBURY ENVIRONMENTAL SERVICES

Trans 2 EPA ID: Not reported
Trans 2 Name: Not reported
TSDF EPA ID: CAT080013352

Trans Name: DEMENNO / KERDOON

TSDF Alt EPA ID: CAT080013352
TSDF Alt Name: Not reported

Waste Code Description: 343 - Unspecified organic liquid mixture

RCRA Code: D001

Meth Code: R01 - Recycler

Quantity Tons:0.051Waste Quantity:15Quantity Unit:G

Additional Code 1:

Additional Code 2:

Additional Code 3:

Additional Code 4:

Additional Code 4:

Additional Code 5:

Not reported

Not reported

Not reported

CERS:

Name: DISCOUNT TIRE CENTERS #077
Address: 23316 SUNNYMEAD BLVD
City,State,Zip: MORENO VALLEY, CA 92553

 Site ID:
 25399

 CERS ID:
 10319119

CERS Description: Chemical Storage Facilities

Violations:

Map ID MAP FINDINGS
Direction

Distance

Elevation Site Database(s) EPA ID Number

DISCOUNT TIRE CENTERS #077 (Continued)

S113024832

EDR ID Number

Site ID: 25399

Site Name: Discount Tire Centers #077

Violation Date: 07-10-2019

Citation: HSC 6.95 25508(a)(1) - California Health and Safety Code, Chapter

6.95, Section(s) 25508(a)(1)

Violation Description: Failure to complete and electronically submit hazardous material

inventory information for all reportable hazardous materials on site

at or above reportable quantities.

Violation Notes: Returned to compliance on 12/06/2019. OBSERVATION: The chemical

inventory description page contained a chemical inventory page for Nitrogen. No Nitrogen observed at facility. CORRECTIVE ACTION: Owner/operator shall remove the chemical inventory page for Nitrogen and submit to the statewide information management system at

http://cers.calepa.ca.gov.

Violation Division: Riverside County Department of Env Health

Violation Program: HMRRP Violation Source: CERS,

Site ID: 25399

Site Name: Discount Tire Centers #077

Violation Date: 06-08-2015

Citation: HSC 6.95 Multiple - California Health and Safety Code, Chapter 6.95,

Section(s) Multiple

Violation Description: Business Plan Program - Operations/Maintenance - General

Violation Notes: Returned to compliance on 06/08/2015.
Violation Division: Riverside County Department of Env Health

Violation Program: HMRRP Violation Source: CERS,

Site ID: 25399

Site Name: Discount Tire Centers #077

Violation Date: 07-10-2019
Citation: Un-Specified

Violation Description: Business Plan Program - Operations/Maintenance - General Local

Ordinance

Violation Notes: Returned to compliance on 12/06/2019. OBSERVATION: Required NFPA-704

signs were not posted on the oil tanks. Observed one posting on oil tank but posting was not fully legible. CORRECTIVE ACTION: Owner/operator shall research chemical safety data sheets and post proper NFPA-704 signs. Signs shall be posted on all oil tanks. Submit

photos to this department.

Violation Division: Riverside County Department of Env Health

Violation Program: HMRRP
Violation Source: CERS,

Site ID: 25399

Site Name: Discount Tire Centers #077

Violation Date: 07-10-2019

Citation: 40 CFR 1 265.31 - U.S. Code of Federal Regulations, Title 40, Chapter

1, Section(s) 265.31

Violation Description: Failure to maintain and operate the facility to minimize the

possibility of a fire, explosion, or any unplanned sudden or

non-sudden release of hazardous waste or hazardous waste constituents to air, soil, or surface water which could threaten human health or

the environment.

Violation Notes: Returned to compliance on 12/06/2019. OBSERVATION: Observed secondary

containment pallets in the waste storage area filled with liquid and

Map ID MAP FINDINGS
Direction

Distance

Elevation Site Database(s) EPA ID Number

DISCOUNT TIRE CENTERS #077 (Continued)

S113024832

EDR ID Number

debris. CORRECTIVE ACTION: Owner/operator shall clean out all secondary containment pallets and manage captured waste according to

Title 22 hazardous waste regulations. Submit a statement and supporting documentation (photos) explaining how this waste was managed to this department. Submit corrective photos to

kestrada@rivco.org for review.

Violation Division: Riverside County Department of Env Health

Violation Program: HW
Violation Source: CERS,

Site ID: 25399

Site Name: Discount Tire Centers #077

Violation Date: 07-10-2019

Citation: 22 CCR 11 66261.7 - California Code of Regulations, Title 22, Chapter

11, Section(s) 66261.7

Violation Description: Failure to manage empty containers greater than 5 gallons in capacity

that previously held a hazardous material/waste in accordance with 22 CCR 11 66261.7 including but not limited to the following: (e)(2)By reclaiming its scrap value onsite or shipping the container or inner

liner to a person who reclaims its scrap value; or (3) By

reconditioning or re manufacturing the container or inner liner onsite for subsequent reuse, or shipping the container or inner liner to a person who reconditions or re-manufactures the container or inner liner; or (4) By shipping the container or inner liner to a supplier or to another intermediate collection location for accumulation prior to managing the container or inner liner pursuant to subsections (e)(2) or (e)(3) of 22 CCR 11 66261.7; or (i) By shipping the container or inner liner back to the supplier for the purpose of being refilled. (f) A container or an inner liner removed from a container larger than five gallons in capacity which is managed pursuant to subsection (e) of 22 CCR 11 66261.7 shall be marked with the date it has been emptied and shall be managed within one year of being

emptied.

Violation Notes: Returned to compliance on 12/06/2019. OBSERVATION: Observed two 55

gallon black drums adjacent to the waste antifreeze which were empty and not labeled properly. CORRECTIVE ACTION: Owner/operator shall properly label all empty drums larger than 5 gallons with the dates they were emptied and manage them within a year. Label all empty drums

and submit corrective photos to kestrada@rivco.org for review.

Violation Division: Riverside County Department of Env Health

Violation Program: HW Violation Source: CERS,

Site ID: 25399

Site Name: Discount Tire Centers #077

Violation Date: 07-10-2019
Citation: Un-Specified

Violation Description: Business Plan Program - Administration/Documentation - General Local

Ordinance

Violation Notes: Returned to compliance on 07/10/2019. OBSERVATION: Required safety

data sheets for all chemicals at reportable quantities were not

readily available. CORRECTIVE ACTION: Owner/operator shall make SDS

available on site for all hazardous materials stored on site. All SDS

were provided at the time of inspection.

Violation Division: Riverside County Department of Env Health

Violation Program: HMRRP Violation Source: CERS,

Map ID MAP FINDINGS
Direction

Distance

Elevation Site Database(s) EPA ID Number

DISCOUNT TIRE CENTERS #077 (Continued)

S113024832

EDR ID Number

Site ID: 25399

Site Name: Discount Tire Centers #077

Violation Date: 07-10-2019

Citation: HSC 6.95 25505(a)(4) - California Health and Safety Code, Chapter

6.95, Section(s) 25505(a)(4)

Violation Description: Failure to provide initial and annual training to all employees in

safety procedures in the event of a release or threatened release of a hazardous material or failure to document and maintain training

records for a minimum of three years.

Violation Notes: Returned to compliance on 12/06/2019. OBSERVATION: No training records

observed/provided during inspection. CORRECTIVE ACTION: Owner/operator

shall provide training to all employees. Documentation shall be retained and be made available for inspection for a minimum period of 3 years from the date of the training. Submit most recent training to

kestrada@rivco.org.

Violation Division: Riverside County Department of Env Health

Violation Program: HMRRP Violation Source: CERS,

Site ID: 25399

Site Name: Discount Tire Centers #077

Violation Date: 07-10-2019
Citation: Un-Specified

Violation Description: Business Plan Program - Administration/Documentation - General Local

Ordinance

Violation Notes: Returned to compliance on 07/10/2019. OBSERVATION: No emergency

contact posting was observed. CORRECTIVE ACTION: Owner/operator shall post emergency contact information in a conspicuous location. Template

was given at the time of inspection.

Violation Division: Riverside County Department of Env Health

Violation Program: HMRRP Violation Source: CERS,

Site ID: 25399

Site Name: Discount Tire Centers #077

Violation Date: 07-10-2019

Citation: 40 CFR 1 265.173 - U.S. Code of Federal Regulations, Title 40, Chapter

1, Section(s) 265.173

Violation Description: Failure to meet the following container management requirements: (a) A

container holding hazardous waste must always be closed during storage, except when it is necessary to add or remove waste. (b) A container holding hazardous waste must not be opened, handled, or stored in a manner which may rupture the container or cause it to

leak.

Violation Notes: Returned to compliance on 07/10/2019. OBSERVATION: Observed two or

more 55 gallon drums in the hazardous waste area without bung caps in place. CORRECTIVE ACTION: Owner/operator shall maintain all hazardous waste containers closed when not adding/removing hazardous waste.

Corrected at the time of inspection.

Violation Division: Riverside County Department of Env Health

Violation Program: HW Violation Source: CERS,

Site ID: 25399

Site Name: Discount Tire Centers #077

Violation Date: 06-08-2015

Citation: 40 CFR 1 265.31 - U.S. Code of Federal Regulations, Title 40, Chapter

Direction Distance

EDR ID Number Elevation Site **EPA ID Number** Database(s)

DISCOUNT TIRE CENTERS #077 (Continued)

S113024832

1, Section(s) 265.31

Violation Description: Failure to maintain and operate the facility to minimize the

possibility of a fire, explosion, or any unplanned sudden or

non-sudden release of hazardous waste or hazardous waste constituents to the air, soil, or surface water which could threaten human health

or the environment..

Violation Notes: Returned to compliance on 06/08/2015. Violation Division: Riverside County Department of Env Health

Violation Program: HW Violation Source: CERS,

Site ID: 25399

Site Name: Discount Tire Centers #077

Violation Date: 07-10-2019

Citation: HSC 6.95 25505(c) - California Health and Safety Code, Chapter 6.95,

Section(s) 25505(c)

Violation Description: Failure to have a business plan readily available to personnel of the

business or the unified program facility with responsibilities for

emergency response or training.

Violation Notes: Returned to compliance on 07/10/2019. OBSERVATION: Facility personnel

were unable to access/locate a current copy of the business plan

during the inspection. CORRECTIVE ACTION: Owner/operator shall ensure

a current copy of the hazardous materials business plan is readily available on site at all times when the facility is staffed. HMBP was

printed at the time of inspection.

Violation Division: Riverside County Department of Env Health

Violation Program: **HMRRP** Violation Source: CERS.

25399 Site ID:

Discount Tire Centers #077 Site Name:

Violation Date: 07-10-2019

40 CFR 1 262.34(d)(5)(ii) - U.S. Code of Federal Regulations, Title Citation:

40, Chapter 1, Section(s) 262.34(d)(5)(ii)

Violation Description: Failure to post the following information next to the telephone: (A)

The name and telephone number of the emergency coordinator; (B) Location of fire extinguishers and spill control material, and, if present, fire alarm; and (C) The telephone number of the fire

department, unless the facility has a direct alarm.

Violation Notes: Returned to compliance on 07/10/2019. OBSERVATION: Observed

no/incomplete emergency response information postings. CORRECTIVE ACTION: Owner/operator shall post required information next to the phone. Emergency contact template provided at the time of inspection.

Corrected on site.

Violation Division: Riverside County Department of Env Health

Violation Program: HW Violation Source: CERS,

Evaluation:

Eval General Type: Compliance Evaluation Inspection

06-08-2015 Eval Date: Violations Found: Yes

Eval Type: Routine done by local agency

Eval Notes: Not reported

Eval Division: Riverside County Department of Env Health

Eval Program: HW **Eval Source:** CERS,

Direction Distance

EDR ID Number Elevation Site Database(s) **EPA ID Number**

DISCOUNT TIRE CENTERS #077 (Continued)

S113024832

Eval General Type: Compliance Evaluation Inspection

07-10-2019 Eval Date: Violations Found: Yes

Routine done by local agency Eval Type:

Eval Notes: Facility is a auto repair shop. They have oil, transmission fluid,

antifreeze, and lead-acid batteries.

Riverside County Department of Env Health **Eval Division:**

Eval Program: **HMRRP** Eval Source: CERS.

Eval General Type: Compliance Evaluation Inspection

06-08-2015 Eval Date: Violations Found: Yes

Eval Type: Routine done by local agency

Eval Notes: Not reported

Riverside County Department of Env Health **Eval Division:**

Eval Program: **HMRRP Eval Source:** CERS.

Eval General Type: Compliance Evaluation Inspection

Eval Date: 07-10-2019

Violations Found: Yes

Eval Type: Routine done by local agency

Eval Notes: Facility is an auto repair shop generating used oil, waste antifreeze,

used oil filters, contaminated absorbent, spent lead acid batteries.

Eval Division: Riverside County Department of Env Health

Eval Program: HW **Eval Source:** CERS.

Eval General Type: Other/Unknown Eval Date: 12-06-2019

Violations Found: No

Eval Type: Other, not routine, done by local agency

Eval Notes: Re inspection from 7/10/2019 inspection date. All previously noted

violation have been corrected.

Eval Division: Riverside County Department of Env Health

Eval Program: **HMRRP Eval Source:** CERS,

Eval General Type: Other/Unknown Eval Date: 12-06-2019

Violations Found:

Eval Type: Other, not routine, done by local agency

Eval Notes: Re Inspection from 7/10/2019 inspection date. All violation previously

noted have been corrected.

Eval Division: Riverside County Department of Env Health

Eval Program: HW Eval Source: CERS,

Enforcement Action:

Site ID: 25399

Site Name: Discount Tire Centers #077 Site Address: 23316 SUNNYMEAD BLVD Site City: MORENO VALLEY

Site Zip: 92553 Enf Action Date: 06-08-2015

Enf Action Type: Notice of Violation (Unified Program)

Direction Distance

EDR ID Number Elevation Site Database(s) **EPA ID Number**

DISCOUNT TIRE CENTERS #077 (Continued)

S113024832

Enf Action Description: Notice of Violation Issued by the Inspector at the Time of Inspection

Enf Action Notes: Not reported

Enf Action Division: Riverside County Department of Env Health

Enf Action Program: **HMRRP** Enf Action Source: CERS,

Site ID: 25399

Discount Tire Centers #077 Site Name: Site Address: 23316 SUNNYMEAD BLVD Site City: MORENO VALLEY

Site Zip: 92553 Enf Action Date: 06-08-2015

Enf Action Type: Notice of Violation (Unified Program)

Enf Action Description: Notice of Violation Issued by the Inspector at the Time of Inspection

Enf Action Notes: Not reported

Enf Action Division: Riverside County Department of Env Health

Enf Action Program: HW CERS. Enf Action Source:

Coordinates:

Site ID: 25399

Facility Name: Discount Tire Centers #077

Env Int Type Code: **HWG** Program ID: 10319119 Coord Name: Not reported Ref Point Type Desc: Unknown, 33.939312 Latitude: Longitude: -117.255264

Affiliation:

Affiliation Type Desc: **Document Preparer Entity Name:** Orlando Franco **Entity Title:** Not reported Affiliation Address: Not reported Affiliation City: Not reported Affiliation State: Not reported Affiliation Country: Not reported Affiliation Zip: Not reported

Affiliation Phone:

Affiliation Type Desc: **Facility Mailing Address** Entity Name: Mailing Address Entity Title: Not reported Affiliation Address: 1139 N. Patt Street

Affiliation City: Anaheim Affiliation State: CA

Affiliation Country: Not reported Affiliation Zip: 92801 Affiliation Phone:

Affiliation Type Desc: Legal Owner

Entity Name: Andonian Enterprices Inc.

Entity Title: Not reported 1139 N. Patt Street Affiliation Address:

Affiliation City: Anaheim Affiliation State: CA

Direction Distance

Elevation Site Database(s) EPA ID Number

DISCOUNT TIRE CENTERS #077 (Continued)

S113024832

EDR ID Number

Affiliation Country: United States
Affiliation Zip: 92801
Affiliation Phone: (714) 861-9024,

Affiliation Type Desc: Parent Corporation

Entity Name: Andonian Enterprises Inc. dba Discount Tire Centers

Entity Title: Not reported
Affiliation Address: Not reported
Affiliation City: Not reported
Affiliation State: Not reported
Affiliation Country: Not reported
Affiliation Zip: Not reported

Affiliation Phone: ,

Affiliation Type Desc: Identification Signer Entity Name: Orlando Franco

Entity Title: Operations and Procedures Auditor

Affiliation Address: Not reported Affiliation City: Not reported Affiliation State: Not reported Affiliation Country: Not reported Affiliation Zip: Not reported

Affiliation Phone:

Affiliation Type Desc: Operator Entity Name: Mario Portillo Entity Title: Not reported Affiliation Address: Not reported Affiliation City: Not reported Affiliation State: Not reported Affiliation Country: Not reported Affiliation Zip: Not reported Affiliation Phone: (951) 905-4610,

Affiliation Type Desc: CUPA District

Entity Name: Riverside Cnty Env Health

Entity Title: Not reported

Affiliation Address: 4065 County Circle Drive, Room 104

Affiliation City: Riverside
Affiliation State: CA
Affiliation Country: Not reported
Affiliation Zip: 92503

Affiliation Phone: (951) 358-5055,

Affiliation Type Desc: Environmental Contact Entity Name: Orlando Franco

Entity Title: Not reported
Affiliation Address: 1139 N. Patt Street

Affiliation City: Anaheim
Affiliation State: CA

Affiliation Country: Not reported Affiliation Zip: 92801
Affiliation Phone:

HWTS:

Name: ANDONIAN ENTERPRISES INC DBA DISCOUNT TIRE CENTERS #77

Direction Distance

EDR ID Number Elevation Site Database(s) **EPA ID Number**

DISCOUNT TIRE CENTERS #077 (Continued)

S113024832

Address: 23316 SUNNYMEAD BLVD

Address 2: Not reported

City,State,Zip: MORENO VALLEY, CA 92553

EPA ID: CAL000009348 Inactive Date: Not reported 11/14/1989 Create Date: Not reported Last Act Date: Mailing Name: Not reported

Mailing Address: 1139 N. PATT STREET

Mailing Address 2: Not reported Mailing City, State, Zip: ANAHEIM, CA 92801

Owner Name: ANDY ANDONIAN 1139 N. PATT STREET Owner Address:

Owner Address 2: Not reported

ANAHEIM, CA 928012502 Owner City, State, Zip: ORLANDO FRANCO Contact Name: Contact Address: 1139 N. PATT STREET

Contact Address 2: Not reported City, State, Zip: ANAHEIM, CA 92801

Facility Status: Active Facility Type: **PERMANENT** Category: STATE Latitude: 33.938991 Longitude: -117.255626

NAICS:

EPA ID: CAL000009348

Create Date: 2009-12-03 12:41:18.000

NAICS Code: 811111

NAICS Description: General Automotive Repair Issued EPA ID Date: 1989-11-14 00:00:00

Inactive Date: Not reported

Facility Name: ANDONIAN ENTERPRISES INC DBA DISCOUNT TIRE CENTERS #77

Facility Address: 23316 SUNNYMEAD BLVD

Facility Address 2: Not reported Facility City: MORENO VALLEY Facility County: Not reported Facility State: CA

Facility Zip: 925535227

ANDONIAN ENTERPRISES INC DBA DISCOUNT TIRE CENTERS RCRA NonGen / NLR D30 1024785901 CAL000009348 23316 SUNNYMEAD BLVD SE

< 1/8 **MORENO VALLEY, CA 92553**

0.123 mi.

647 ft. Site 2 of 4 in cluster D Relative: RCRA NonGen / NLR:

Date Form Received by Agency: Lower 19891114

ANDONIAN ENTERPRISES INC DBA DISCOUNT TIRE CENTERS #77 Handler Name: Actual:

Handler Address: 23316 SUNNYMEAD BLVD 1642 ft.

Handler City, State, Zip: MORENO VALLEY, CA 92553-5227

EPA ID: CAL000009348 Contact Name: ORLANDO FRANCO 1160 N. ANAHEIM BLVD. Contact Address: Contact City, State, Zip: ANAHEIM, CA 92801-2502

Contact Telephone: 714-861-9024 Contact Fax: Not reported

MAP FINDINGS Map ID Direction

Distance

EDR ID Number Elevation Site Database(s) **EPA ID Number**

ANDONIAN ENTERPRISES INC DBA DISCOUNT TIRE CENTERS #77 (Continued)

1024785901

Contact Email: RORTEGA@DISCOUNTTIRECENTERS.COM

Contact Title: Not reported

EPA Region: 09

Land Type: Not reported

Federal Waste Generator Description: Not a generator, verified

Non-Notifier: Not reported Biennial Report Cycle: Not reported Accessibility: Not reported Active Site Indicator: Handler Activities State District Owner: Not reported State District: Not reported

1160 N ANAHEIM BLVD Mailing Address: Mailing City, State, Zip: ANAHEIM, CA 92801-2502

Owner Name: ANDY ANDONIAN

Owner Type: Other

ORLANDO FRANCO Operator Name:

Operator Type: Other Short-Term Generator Activity: No Importer Activity: No Mixed Waste Generator: No Transporter Activity: No Transfer Facility Activity: No Recycler Activity with Storage: No Small Quantity On-Site Burner Exemption: No Smelting Melting and Refining Furnace Exemption: No **Underground Injection Control:** Nο Off-Site Waste Receipt: Nο Universal Waste Indicator: Yes Universal Waste Destination Facility: Yes Federal Universal Waste: No

Active Site Fed-Reg Treatment Storage and Disposal Facility: Not reported Active Site Converter Treatment storage and Disposal Facility: Not reported Active Site State-Reg Treatment Storage and Disposal Facility: Not reported

Active Site State-Reg Handler:

Federal Facility Indicator: Not reported

Hazardous Secondary Material Indicator:

Sub-Part K Indicator: Not reported

Commercial TSD Indicator: No

Treatment Storage and Disposal Type: Not reported 2018 GPRA Permit Baseline: Not on the Baseline 2018 GPRA Renewals Baseline: Not on the Baseline Permit Renewals Workload Universe: Not reported Permit Workload Universe: Not reported Permit Progress Universe: Not reported Post-Closure Workload Universe: Not reported

Closure Workload Universe: Not reported 202 GPRA Corrective Action Baseline: No Corrective Action Workload Universe: No Subject to Corrective Action Universe: No Non-TSDFs Where RCRA CA has Been Imposed Universe: Nο TSDFs Potentially Subject to CA Under 3004 (u)/(v) Universe: No

TSDFs Only Subject to CA under Discretionary Auth Universe: No

Corrective Action Priority Ranking: No NCAPS ranking **Environmental Control Indicator:** No Institutional Control Indicator: No

N/A Human Exposure Controls Indicator: Groundwater Controls Indicator: N/A

Direction Distance

EDR ID Number Elevation Site Database(s) **EPA ID Number**

ANDONIAN ENTERPRISES INC DBA DISCOUNT TIRE CENTERS #77 (Continued)

1024785901

Operating TSDF Universe: Not reported Full Enforcement Universe: Not reported

Significant Non-Complier Universe: No Unaddressed Significant Non-Complier Universe: No Addressed Significant Non-Complier Universe: No Significant Non-Complier With a Compliance Schedule Universe: No

Financial Assurance Required: Not reported 20180905 Handler Date of Last Change: Recognized Trader-Importer: No Recognized Trader-Exporter: No Importer of Spent Lead Acid Batteries: No Exporter of Spent Lead Acid Batteries: No Recycler Activity Without Storage: No Manifest Broker: No Sub-Part P Indicator: No

Handler - Owner Operator:

Owner/Operator Indicator: Operator

ORLANDO FRANCO Owner/Operator Name:

Legal Status: Other Date Became Current: Not reported Date Ended Current: Not reported

1160 N. ANAHEIM BLVD. Owner/Operator Address: ANAHEIM, CA 92801-2502 Owner/Operator City, State, Zip:

Owner/Operator Telephone: 714-861-9024 Owner/Operator Telephone Ext: Not reported Owner/Operator Fax: Not reported Owner/Operator Email: Not reported

Owner/Operator Indicator: Owner

Owner/Operator Name: ANDY ANDONIAN

Legal Status: Other Date Became Current: Not reported Date Ended Current: Not reported

1160 N ANAHEIM BLVD Owner/Operator Address: Owner/Operator City, State, Zip: ANAHEIM, CA 92801-2502

Owner/Operator Telephone: 714-861-9024 Owner/Operator Telephone Ext: Not reported Owner/Operator Fax: Not reported Owner/Operator Email: Not reported

Historic Generators:

Receive Date: 19891114

ANDONIAN ENTERPRISES INC DBA DISCOUNT TIRE CENTERS #77 Handler Name:

Federal Waste Generator Description: Not a generator, verified

State District Owner: Not reported

Large Quantity Handler of Universal Waste: No Recognized Trader Importer: No Recognized Trader Exporter: No Spent Lead Acid Battery Importer: No Spent Lead Acid Battery Exporter: No Current Record: Yes

Non Storage Recycler Activity: Not reported Electronic Manifest Broker: Not reported

Direction Distance

EDR ID Number Elevation Site Database(s) **EPA ID Number**

ANDONIAN ENTERPRISES INC DBA DISCOUNT TIRE CENTERS #77 (Continued)

1024785901

HIST CORTESE

List of NAICS Codes and Descriptions:

NAICS Code: 811111

NAICS Description: GENERAL AUTOMOTIVE REPAIR

Facility Has Received Notices of Violations:

Violations: No Violations Found

Evaluation Action Summary:

Evaluations: No Evaluations Found

E-Z SERVE #0089 LUST S101590329 31 ESE **SWEEPS UST** 12400 PERRIS BLVD N/A **CA FID UST**

8

1/8-1/4 **MORENO VALLEY, CA 92388**

0.127 mi. 671 ft.

Relative: LUST REG 8: Lower Name:

E-Z SERVE #0089 Address: 12400 PERRIS BLVD Actual: City: MORENO VALLEY 1652 ft.

Region:

County: Riverside

Santa Ana Region Regional Board: Facility Status: Case Closed Case Number: 083300085T 87661 Local Case Num: Soil only Case Type: Substance: Gasoline Qty Leaked: Not reported Abate Method: Vapor Extraction Cross Street: HWY 60 Not reported Enf Type: State Funds Funding: How Discovered: Tank Test How Stopped: Not reported Leak Cause: Corrosion Piping Leak Source:

Global ID: T0606500009 How Stopped Date: Not reported Enter Date: 5/21/1987 10/2/1987 Date Confirmation of Leak Began: 3/1/1989 Date Preliminary Assessment Began: Discover Date: 9/30/1987 **Enforcement Date:** Not reported Close Date: 12/9/1997 Date Prelim Assessment Workplan Submitted: 1/20/1988 Date Pollution Characterization Began: Not reported Date Remediation Plan Submitted: 4/8/1991 4/27/1992 Date Remedial Action Underway: Date Post Remedial Action Monitoring: Not reported Enter Date: 5/21/1987 **GW Qualifies:** Not reported Soil Qualifies: Not reported Operator: Not reported Facility Contact: Not reported

Direction
Distance

Distance Elevation Site EDR ID Number

Database(s) EPA ID Number

E-Z SERVE #0089 (Continued)

S101590329

Interim:

Oversite Program:

LUST

Latitude:

Longitude:

MTBE Date:

Max MTBE GW:

Not reported

Not reported

Not reported

Not reported

MTBE Concentration: 0

Max MTBE Soil: Not reported

MTBE Fuel:

MTBE Tested: Site NOT Tested for MTBE.Includes Unknown and Not Analyzed.

MTBE Class:

Staff: NOM
Staff Initials: UNK
Lead Agency: Local

Lead Agency: Local Agency
Local Agency: 33000L

Hydr Basin #: SAN JACINTO (8-5)
Beneficial: Not reported
Priority: Not reported
Cleanup Fund Id: Not reported
Work Suspended: Not reported

Summary: 3/20/95 VES START-UP. EFFECTIVE 4/22/97 RESTRUCTURE PETROLEUM MARKETING

SERVICES, INC. HAS ASSUMED ALL LIABILITIES FOR E-Z SERVE PETROLEUM MARKETING CO.

SWEEPS UST:

Name: PEP BOYS Address: 12400 GRAHAM City: MORENO VALLEY

Status: Active Comp Number: 49172 Number: 1

 Board Of Equalization:
 44-010401

 Referral Date:
 06-20-90

 Action Date:
 06-20-90

 Created Date:
 04-13-89

 Owner Tank Id:
 001442

SWRCB Tank Id: 33-000-049172-000001

Tank Status: A
Capacity: 550
Active Date: 06-20-90
Tank Use: OIL
STG: W

Content: WASTE OIL

Number Of Tanks: 1

CA FID UST:

Facility ID: 33007065
Regulated By: UTNKA
Regulated ID: Not reported
Cortese Code: Not reported
SIC Code: Not reported
Facility Phone: 7142474564
Mail To: Not reported

Mailing Address: 1124 W WASHINGTON BLVD

Mailing Address 2: Not reported

Mailing City, St, Zip: MORENO VALLEY 92388

Contact: Not reported

Direction Distance

EDR ID Number Elevation Site Database(s) **EPA ID Number**

E-Z SERVE #0089 (Continued) S101590329

Contact Phone: Not reported Not reported DUNs Number: NPDES Number: Not reported Not reported EPA ID: Comments: Not reported Status: Active

HIST CORTESE:

edr_fname: E-Z SERVE #0089

edr_fadd1: 12400

City, State, Zip: MORENO VALLEY, CA 92388

CORTESE Region: Facility County Code: 33 Reg By: **LTNKA** Reg Id: 083300085T

VISTA PAINT CORPORATION #16 C32 CERS HAZ WASTE S113156891 SW

23030 SUNNYMEAD BLVD **HAZNET** N/A **CERS** 1/8-1/4 **MORENO VALLEY, CA 92553**

0.132 mi.

699 ft. Site 9 of 15 in cluster C Relative: CERS HAZ WASTE:

Lower **VISTA PAINTS #16** Name: Address: 23030 SUNNYMEAD BLVD Actual: City,State,Zip: MORENO VALLEY, CA 92553 1648 ft.

Site ID: 169470 CERS ID: 10320097

CERS Description: Hazardous Waste Generator

HAZNET:

VISTA PAINT CORPORATION #16 Name:

23030 SUNNYMEAD BLVD Address:

Address 2: Not reported

City,State,Zip: MORENO VALLEY, CA 925535222

Contact: JOHN LONG 7146266604 Telephone: Mailing Name: Not reported

Mailing Address: 2020 EAST ORANGETHORPE AVENUE

Year: 2015

CAL000345783 Gepaid: TSD EPA ID: AZR000515924 CA Waste Code: 291 - Latex waste

Disposal Method: H141 - Storage, Bulking, And/Or Transfer Off Site--No

Treatment/Reovery (H010-H129) Or (H131-H135)

Tons: 0.1251

Year: 2015

Gepaid: CAL000345783 TSD EPA ID: AZR000515924

331 - Off-specification, aged or surplus organics CA Waste Code: Disposal Method: H141 - Storage, Bulking, And/Or Transfer Off Site--No

Treatment/Reovery (H010-H129) Or (H131-H135)

Tons: 0.0165

Year: 2011 **HWTS**

Direction Distance

EDR ID Number Elevation Site Database(s) **EPA ID Number**

VISTA PAINT CORPORATION #16 (Continued)

S113156891

Gepaid: CAL000345783 TSD EPA ID: CAD008364432

CA Waste Code: 331 - Off-specification, aged or surplus organics

Disposal Method: H061 - Fuel Blending Prior To Energy Recovery At Another Site

Tons: 0.0145

2011 Year:

Gepaid: CAL000345783 TSD EPA ID: CAD008364432 CA Waste Code: 291 - Latex waste

H141 - Storage, Bulking, And/Or Transfer Off Site--No Disposal Method:

Treatment/Reovery (H010-H129) Or (H131-H135)

Tons: 0.024

Additional Info:

Year: 2015

Gen EPA ID: CAL000345783

Shipment Date: 20150624

Creation Date: 1/19/2016 22:15:36

Receipt Date: 20150629 Manifest ID: 014563050JJK Trans EPA ID: CAR000175422

Trans Name: WORLDWIDE RECOVERY SYSTEMS

Trans 2 EPA ID: Not reported Not reported Trans 2 Name: TSDF EPA ID: AZR000515924 Trans Name: YUMA YES INC TSDF Alt EPA ID: Not reported TSDF Alt Name: Not reported Waste Code Description: 291 - Latex waste RCRA Code: Not reported

Meth Code: H141 - Storage, Bulking, And/Or Transfer Off Site--No

Treatment/Reovery (H010-H129) Or (H131-H135)

Quantity Tons: 0.1251 Waste Quantity: 30 **Quantity Unit:** G

Additional Code 1: Not reported Additional Code 2: Not reported Additional Code 3: Not reported Additional Code 4: Not reported Additional Code 5: Not reported

Shipment Date: 20150624

Creation Date: 1/19/2016 22:15:36

Receipt Date: 20150629 Manifest ID: 014563045JJK Trans EPA ID: CAR000175422

WORLDWIDE RECOVERY SYSTEMS Trans Name:

Trans 2 EPA ID: Not reported Trans 2 Name: Not reported TSDF EPA ID: AZR000515924 Trans Name: YUMA YES INC TSDF Alt EPA ID: Not reported TSDF Alt Name: Not reported

Waste Code Description: 331 - Off-specification, aged, or surplus organics

Direction Distance

Elevation Site Database(s) EPA ID Number

VISTA PAINT CORPORATION #16 (Continued)

S113156891

EDR ID Number

RCRA Code: Not reported

Meth Code: H141 - Storage, Bulking, And/Or Transfer Off Site--No

Treatment/Reovery (H010-H129) Or (H131-H135)

Quantity Tons:0.0165Waste Quantity:5Quantity Unit:G

Additional Code 1: Not reported
Additional Code 2: Not reported
Additional Code 3: Not reported
Additional Code 4: Not reported
Additional Code 5: Not reported

Additional Info:

Year: 2011

Gen EPA ID: CAL000345783

Shipment Date: 20111227

Creation Date: 3/16/2012 20:30:29

 Receipt Date:
 20111228

 Manifest ID:
 000132764MWI

 Trans EPA ID:
 CAD008364432

 Trans Name:
 RHO CHEM LLC

 Trans 2 EPA ID:
 CAD983649880

Trans 2 Name: PSC ENVIRONMENTAL SERVICES OF POMONA LP

TSDF EPA ID:
CAD008364432
Trans Name:
RHO CHEM LLC
TSDF Alt EPA ID:
Not reported
TSDF Alt Name:
Not reported
Waste Code Description:
RCRA Code:
Not reported

Meth Code: H141 - Storage, Bulking, And/Or Transfer Off Site--No

Treatment/Reovery (H010-H129) Or (H131-H135)

Quantity Tons:0.024Waste Quantity:48Quantity Unit:P

Additional Code 1: Not reported
Additional Code 2: Not reported
Additional Code 3: Not reported
Additional Code 4: Not reported
Additional Code 5: Not reported

Shipment Date: 20111227

Creation Date: 3/16/2012 20:30:29

 Receipt Date:
 20111228

 Manifest ID:
 000132764MWI

 Trans EPA ID:
 CAD008364432

 Trans Name:
 RHO CHEM LLC

 Trans 2 EPA ID:
 CAD983649880

Trans 2 Name: PSC ENVIRONMENTAL SERVICES OF POMONA LP

TSDF EPA ID: CAD008364432
Trans Name: RHO CHEM LLC
TSDF Alt EPA ID: Not reported
TSDF Alt Name: Not reported

Waste Code Description: 331 - Off-specification, aged, or surplus organics

RCRA Code: D001

Meth Code: H061 - Fuel Blending Prior To Energy Recovery At Another Site

Quantity Tons: 0.0145

Direction Distance Elevation

ance EDR ID Number ration Site Database(s) EPA ID Number

VISTA PAINT CORPORATION #16 (Continued)

S113156891

Waste Quantity: 29
Quantity Unit: P

Additional Code 1: Not reported Additional Code 2: Not reported Additional Code 3: Not reported Additional Code 4: Not reported Additional Code 5: Not reported

CERS:

Name: VISTA PAINTS #16
Address: 23030 SUNNYMEAD BLVD
City,State,Zip: MORENO VALLEY, CA 92553

Site ID: 169470 CERS ID: 10320097

CERS Description: Chemical Storage Facilities

Violations:

 Site ID:
 169470

 Site Name:
 Vista Paints #16

 Violation Date:
 02-08-2021

Citation: HSC 6.5 25123.3(h)(1) - California Health and Safety Code, Chapter

6.5, Section(s) 25123.3(h)(1)

Violation Description: Failure to send hazardous waste offsite for treatment, storage, or

disposal within 180 days (or 270 days if waste is transported over 200 miles) for a generator who generates less than 1000 kilogram per month

if all of the following conditions are met: (1) The quantity of

hazardous waste accumulated onsite never exceeds 6,000 kilograms. (2) The generator complies with the requirements of 40 Code of Federal Regulations section 262.34(d), (e) and (f). (3) The generator does not hold acutely hazardous waste or extremely hazardous waste in an amount

greater than one kilogram for more than 90 days.

Violation Notes: Returned to compliance on 02/08/2021. OBSERVATION: Observed a white

bucket with an approximate 2-3 gallon storage capacity storing

"Colorant Purge," per the hazardous waste label, with an accumulation start date of 6/30/16 inside the storage area. CORRECTIVE ACTION: Owner/operator shall ensure all hazardous wastes are transported off site within 180 days of the accumulation start date. Owner/operator shall have the hazardous waste bucket containing "Colorant Purge" properly hauled off site by a registered hazardous waste transporter. Send photographs of manifests or paperwork related to the proper

disposal of the waste to darios@rivco.org

Violation Division: Riverside County Department of Env Health

Violation Program: HW
Violation Source: CERS,

Evaluation:

Eval General Type: Compliance Evaluation Inspection

Eval Date: 02-17-2016

Violations Found: No

Eval Type: Routine done by local agency

Eval Notes: Not reported

Eval Division: Riverside County Department of Env Health

Eval Program: HMRRP Eval Source: CERS,

Eval General Type: Compliance Evaluation Inspection

Eval Date: 02-08-2021

Direction Distance

EDR ID Number Elevation Site Database(s) **EPA ID Number**

VISTA PAINT CORPORATION #16 (Continued)

S113156891

Violations Found: Yes

Eval Type: Routine done by local agency

Eval Notes: Due to COVID-19 safety precautions, inspection report signatures will

not be required and marked N/A.

Eval Division: Riverside County Department of Env Health

Eval Program: HW Eval Source: CERS,

Eval General Type: Compliance Evaluation Inspection

Eval Date: 06-16-2016

Violations Found: No

Eval Type: Routine done by local agency Eval Notes: New program inspection

Eval Division: Riverside County Department of Env Health

Eval Program: HW Eval Source: CERS,

Coordinates:

Site ID: 169470

Facility Name: Vista Paints #16

Env Int Type Code: **HWG** Program ID: 10320097 Coord Name: Not reported

Ref Point Type Desc: Center of a facility or station.,

Latitude: 33.939590 Longitude: -117.260640

Affiliation:

Affiliation Type Desc: Facility Mailing Address Entity Name: Mailing Address Entity Title: Not reported

Affiliation Address: 2020 E Orangethorpe Ave

Affiliation City: **Fullerton** Affiliation State: Affiliation Country: Not reported Affiliation Zip: 92831 Affiliation Phone:

Affiliation Type Desc: **Document Preparer**

Entity Name: Derek Marin Entity Title: Not reported Affiliation Address: Not reported Affiliation City: Not reported Affiliation State: Not reported Affiliation Country: Not reported Affiliation Zip: Not reported

Affiliation Phone:

Affiliation Type Desc: **Environmental Contact**

Entity Name: Derek Marin **Entity Title:** Not reported

Affiliation Address: 2020 E Orangethorpe Ave

Affiliation City: Fullerton Affiliation State: CA Affiliation Country: Not reported

Affiliation Zip: 92831

Direction Distance

Elevation Site Database(s) EPA ID Number

VISTA PAINT CORPORATION #16 (Continued)

S113156891

EDR ID Number

Affiliation Phone:

Affiliation Type Desc: Legal Owner

Entity Name: Vista Paint Corporation

Entity Title: Not reported

Affiliation Address: 2020 E Orangethorpe Ave

Affiliation City: Fullerton
Affiliation State: CA
Affiliation Country: Ligited St

Affiliation Country: United States
Affiliation Zip: 92831

Affiliation Phone: (714) 680-3800,

Affiliation Type Desc: CUPA District

Entity Name: Riverside Cnty Env Health

Entity Title: Not reported

Affiliation Address: 4065 County Circle Drive, Room 104

Affiliation City: Riverside
Affiliation State: CA

Affiliation Country: Not reported Affiliation Zip: 92503

Affiliation Phone: (951) 358-5055,

Affiliation Type Desc: Identification Signer

Entity Name: Derek Marin
Entity Title: Director EHS
Affiliation Address: Not reported
Affiliation City: Not reported
Affiliation State: Not reported
Affiliation Country: Not reported
Affiliation Zip: Not reported

Affiliation Phone:

Affiliation Type Desc: Operator

Entity Name: Vista Paint Corporation

Entity Title: Not reported
Affiliation Address: Not reported
Affiliation City: Not reported
Affiliation State: Not reported
Affiliation Country: Not reported
Affiliation Zip: Not reported
Affiliation Phone: (951) 924-2979,

Affiliation Type Desc: Parent Corporation **Entity Name:** Vista Paint Corp. Entity Title: Not reported Affiliation Address: Not reported Affiliation City: Not reported Affiliation State: Not reported Affiliation Country: Not reported Affiliation Zip: Not reported

Affiliation Phone: ,

HWTS:

Name: VISTA PAINT CORPORATION #16 Address: 23030 SUNNYMEAD BLVD

Address 2: Not reported

Direction Distance

EDR ID Number Elevation Site Database(s) **EPA ID Number**

VISTA PAINT CORPORATION #16 (Continued)

S113156891

City, State, Zip: MORENO VALLEY, CA 92553

EPA ID: CAL000345783 Inactive Date: Not reported Create Date: 08/17/2009 Last Act Date: Not reported Not reported Mailing Name:

Mailing Address: 2020 EAST ORANGETHORPE AVENUE

Mailing Address 2: Not reported

Mailing City, State, Zip: FULLERTON, CA 928315327 Owner Name: VISTA PAINT CORPORATION

2020 EAST ORANGETHORPE AVENUE Owner Address:

Owner Address 2: Not reported

Owner City, State, Zip: FULLERTON, CA 928315327

Contact Name: **DEREK MARIN**

2020 EAST ORANGETHORPE AVENUE Contact Address:

Contact Address 2: Not reported

City, State, Zip: FULLERTON, CA 92831

Facility Status: Active Facility Type: **PERMANENT** Category: STATE Latitude: 33.93965 Longitude: -117.260755

NAICS:

EPA ID: CAL000345783

Create Date: 2009-08-17 13:12:04.937

NAICS Code: 44419

NAICS Description: Other Building Material Dealers Issued EPA ID Date: 2009-08-17 13:12:04.93700

Inactive Date: Not reported

VISTA PAINT CORPORATION #16 Facility Name: Facility Address: 23030 SUNNYMEAD BLVD

Facility Address 2: Not reported Facility City: MORENO VALLEY Facility County: Not reported Facility State: CA

Facility Zip: 925535222

VISTA PAINT CORPORATION #16 RCRA NonGen / NLR 1024823935 CAL000345783

SW 23030 SUNNYMEAD BLVD **MORENO VALLEY, CA 92553** 1/8-1/4

0.132 mi.

C33

699 ft. Site 10 of 15 in cluster C Relative: RCRA NonGen / NLR:

Lower Date Form Received by Agency: 20090817

Handler Name: **VISTA PAINT CORPORATION #16** Actual:

Handler Address: 23030 SUNNYMEAD BLVD 1648 ft.

Handler City, State, Zip: MORENO VALLEY, CA 92553-5222

EPA ID: CAL000345783 Contact Name: JOHN LONG

Contact Address: 2020 EAST ORANGETHORPE AVENUE

Contact City, State, Zip: FULLERTON, CA 92831

Contact Telephone: 714-626-6604 Contact Fax: 714-509-0290

JLONG@VISTAPAINT.COM Contact Email:

Contact Title: Not reported

Distance EDR ID Number
Elevation Site EDR ID Number
Database(s) EPA ID Number

VISTA PAINT CORPORATION #16 (Continued)

Universal Waste Destination Facility:

Federal Universal Waste:

1024823935

EPA Region: 09

Land Type: Not reported

Federal Waste Generator Description: Not a generator, verified

Non-Notifier:

Biennial Report Cycle:

Accessibility:

Active Site Indicator:

State District Owner:

State District:

Not reported

Not reported

Not reported

Not reported

Not reported

Mailing Address: 2020 EAST ORANGETHORPE AVENUE

Yes

No

Mailing City,State,Zip: FULLERTON, CA 92831-5327
Owner Name: VISTA PAINT CORPORATION

Owner Type: Other Operator Name: JOHN LONG Operator Type: Other Short-Term Generator Activity: No Importer Activity: Nο Mixed Waste Generator: No Transporter Activity: No Transfer Facility Activity: No Recycler Activity with Storage: No Small Quantity On-Site Burner Exemption: No Smelting Melting and Refining Furnace Exemption: No **Underground Injection Control:** No Off-Site Waste Receipt: No Universal Waste Indicator: Yes

Active Site Fed-Reg Treatment Storage and Disposal Facility:
Active Site Converter Treatment storage and Disposal Facility:
Active Site State-Reg Treatment Storage and Disposal Facility:
Not reported
Not reported

Active Site State-Reg Handler:

Federal Facility Indicator: Not reported

Hazardous Secondary Material Indicator: N

Sub-Part K Indicator: Not reported

Commercial TSD Indicator: No
Treatment Storage and Disposal Type: Not reported

 2018 GPRA Permit Baseline:
 Not on the Baseline

 2018 GPRA Renewals Baseline:
 Not on the Baseline

 Permit Renewals Workload Universe:
 Not reported

 Permit Workload Universe:
 Not reported

 Permit Progress Universe:
 Not reported

 Post-Closure Workload Universe:
 Not reported

 Closure Workload Universe:
 Not reported

202 GPRA Corrective Action Baseline:

Corrective Action Workload Universe:

No Subject to Corrective Action Universe:

No Non-TSDFs Where RCRA CA has Been Imposed Universe:

No TSDFs Potentially Subject to CA Under 3004 (u)/(v) Universe:

No TSDFs Only Subject to CA under Discretionary Auth Universe:

No

Corrective Action Priority Ranking: No NCAPS ranking

Environmental Control Indicator:

No
Institutional Control Indicator:

No
Human Exposure Controls Indicator:

N/A
Groundwater Controls Indicator:

N/A

Operating TSDF Universe:

Not reported
Full Enforcement Universe:

Not reported

MAP FINDINGS Map ID Direction

Distance

EDR ID Number Elevation Site Database(s) **EPA ID Number**

VISTA PAINT CORPORATION #16 (Continued)

1024823935

Significant Non-Complier Universe: No Unaddressed Significant Non-Complier Universe: No Addressed Significant Non-Complier Universe: No Significant Non-Complier With a Compliance Schedule Universe: No

Financial Assurance Required: Not reported Handler Date of Last Change: 20180905

Recognized Trader-Importer: No Recognized Trader-Exporter: No Importer of Spent Lead Acid Batteries: No Exporter of Spent Lead Acid Batteries: No Recycler Activity Without Storage: Nο Manifest Broker: No Sub-Part P Indicator: No

Handler - Owner Operator:

Owner/Operator Indicator: Operator Owner/Operator Name: JOHN LONG Legal Status: Other Date Became Current: Not reported **Date Ended Current:** Not reported

2020 EAST ORANGETHORPE AVENUE Owner/Operator Address:

Owner/Operator City, State, Zip: FULLERTON, CA 92831

Owner/Operator Telephone: 714-626-6604 Owner/Operator Telephone Ext: Not reported Owner/Operator Fax: Not reported Owner/Operator Email: Not reported

Owner/Operator Indicator: Owner

VISTA PAINT CORPORATION Owner/Operator Name:

Legal Status: Other Date Became Current: Not reported Date Ended Current: Not reported

2020 EAST ORANGETHORPE AVENUE Owner/Operator Address:

Owner/Operator City, State, Zip: FULLERTON, CA 92831-5327

Owner/Operator Telephone: 714-626-6604 Owner/Operator Telephone Ext: Not reported Owner/Operator Fax: Not reported Owner/Operator Email: Not reported

Historic Generators:

Receive Date: 20090817 Handler Name: **VISTA PAINT CORPORATION #16**

Federal Waste Generator Description: Not a generator, verified

State District Owner: Not reported

Large Quantity Handler of Universal Waste: No Recognized Trader Importer: No Recognized Trader Exporter: No Spent Lead Acid Battery Importer: Nο Spent Lead Acid Battery Exporter: No Current Record: Yes

Non Storage Recycler Activity: Not reported Electronic Manifest Broker: Not reported

List of NAICS Codes and Descriptions:

NAICS Code: 44419

Direction Distance

Elevation Site Database(s) EPA ID Number

VISTA PAINT CORPORATION #16 (Continued)

1024823935

CAL000382707

EDR ID Number

NAICS Description: OTHER BUILDING MATERIAL DEALERS

Facility Has Received Notices of Violations:

Violations: No Violations Found

Evaluation Action Summary:

Evaluations: No Evaluations Found

E34 DUNN-EDWARDS PAINTS RCRA NonGen / NLR 1024837436

West 23050 HEMLOCK AVE 1/8-1/4 MORENO VALLEY, CA 92557

RCRA NonGen / NLR:

0.133 mi.

Relative:

702 ft. Site 1 of 8 in cluster E

Higher Date Form Received by Agency: 20130226

Actual: Handler Name: DUNN-EDWARDS PAINTS

1663 ft. Handler Address: 23050 HEMLOCK AVE Handler City, State, Zip: MORENO VALLEY, CA 92557

 EPA ID:
 CAL000382707

 Contact Name:
 VALARIE MARQUEZ

 Contact Address:
 4885 E 52ND PLACE

 Contact City, State, Zip:
 LOS ANGELES, CA 90058

 Contact Telephone:
 323-771-3330

 Contact Fax:
 323-773-1508

Contact Email: VALARIE.MARQUEZ@DUNNEDWARDS.COM

Contact Title: Not reported

EPA Region: 09 Land Type: No

Land Type: Not reported
Federal Waste Generator Description: Not a generator, verified

Non-Notifier:

Biennial Report Cycle:

Accessibility:

Active Site Indicator:

State District Owner:

State District:

Mot reported

Handler Activities

Not reported

Not reported

Not reported

Not reported

Not reported

4885 E 52ND PL

Mailing City, State, Zip:

LOS ANGELES, CA 90058-5508

Owner Name:

DUNN-EDWARDS CORPORATION

Owner Type: Other

Operator Name: VALARIE MARQUEZ

Operator Type: Other Short-Term Generator Activity: No Importer Activity: No Mixed Waste Generator: No Transporter Activity: No Transfer Facility Activity: No Recycler Activity with Storage: No Small Quantity On-Site Burner Exemption: No Smelting Melting and Refining Furnace Exemption: No **Underground Injection Control:** No Off-Site Waste Receipt: No Universal Waste Indicator: Yes Universal Waste Destination Facility: Yes Federal Universal Waste: No

Active Site Fed-Reg Treatment Storage and Disposal Facility: Not reported

MAP FINDINGS Map ID Direction

Distance Elevation

Site Database(s) **EPA ID Number**

DUNN-EDWARDS PAINTS (Continued)

1024837436

EDR ID Number

Active Site Converter Treatment storage and Disposal Facility: Not reported Active Site State-Reg Treatment Storage and Disposal Facility: Not reported Active Site State-Reg Handler:

Federal Facility Indicator: Not reported

Hazardous Secondary Material Indicator:

Sub-Part K Indicator: Not reported

Commercial TSD Indicator: No

Treatment Storage and Disposal Type: Not reported 2018 GPRA Permit Baseline: Not on the Baseline 2018 GPRA Renewals Baseline: Not on the Baseline Permit Renewals Workload Universe: Not reported Permit Workload Universe: Not reported Permit Progress Universe: Not reported Post-Closure Workload Universe: Not reported Closure Workload Universe: Not reported

202 GPRA Corrective Action Baseline: No Corrective Action Workload Universe: No Subject to Corrective Action Universe: No Non-TSDFs Where RCRA CA has Been Imposed Universe: No TSDFs Potentially Subject to CA Under 3004 (u)/(v) Universe: No TSDFs Only Subject to CA under Discretionary Auth Universe: No

Corrective Action Priority Ranking: No NCAPS ranking

Environmental Control Indicator: No Institutional Control Indicator: No Human Exposure Controls Indicator: N/A Groundwater Controls Indicator: N/A

Operating TSDF Universe: Not reported Full Enforcement Universe: Not reported

Significant Non-Complier Universe: No Unaddressed Significant Non-Complier Universe: No Addressed Significant Non-Complier Universe: No Significant Non-Complier With a Compliance Schedule Universe: No

Financial Assurance Required: Not reported Handler Date of Last Change: 20180906 Recognized Trader-Importer: No Recognized Trader-Exporter: No Importer of Spent Lead Acid Batteries: No Exporter of Spent Lead Acid Batteries: No Recycler Activity Without Storage: No Manifest Broker: No Sub-Part P Indicator: No

Handler - Owner Operator:

Owner/Operator Indicator: Owner

DUNN-EDWARDS CORPORATION Owner/Operator Name:

Legal Status: Other Date Became Current: Not reported Date Ended Current: Not reported Owner/Operator Address: 4885 E 52ND PL

Owner/Operator City, State, Zip: LOS ANGELES, CA 90058-5508

Owner/Operator Telephone: 323-771-3330 Owner/Operator Telephone Ext: Not reported Owner/Operator Fax: Not reported Owner/Operator Email: Not reported

Owner/Operator Indicator: Operator

Direction Distance

Elevation Site Database(s) EPA ID Number

DUNN-EDWARDS PAINTS (Continued)

1024837436

EDR ID Number

Owner/Operator Name: VALARIE MARQUEZ

Legal Status:OtherDate Became Current:Not reportedDate Ended Current:Not reported

Owner/Operator Address: 4885 E 52ND PLACE
Owner/Operator City, State, Zip: LOS ANGELES, CA 90058

Owner/Operator Telephone: 323-771-3330
Owner/Operator Telephone Ext: Not reported
Owner/Operator Fax: Not reported
Owner/Operator Email: Not reported

Historic Generators:

Receive Date: 20130226

Handler Name: DUNN-EDWARDS PAINTS

Federal Waste Generator Description: Not a generator, verified

State District Owner: Not reported

Large Quantity Handler of Universal Waste:

Recognized Trader Importer:

No
Recognized Trader Exporter:

No
Spent Lead Acid Battery Importer:

No
Spent Lead Acid Battery Exporter:

No
Current Record:

Yes

Non Storage Recycler Activity: Not reported Electronic Manifest Broker: Not reported

List of NAICS Codes and Descriptions:

NAICS Code: 44419

NAICS Description: OTHER BUILDING MATERIAL DEALERS

Facility Has Received Notices of Violations:

Violations: No Violations Found

Evaluation Action Summary:

Evaluations: No Evaluations Found

E35 DUNN-EDWARDS PAINTS #143 CERS HAZ WASTE S118232995
West 23050 HEMLOCK AVE HAZNET N/A
1/8-1/4 MORENO VALLEY, CA 92557 CERS

0.133 mi.

Relative:

702 ft. Site 2 of 8 in cluster E

CERS HAZ WASTE:

Higher Name: DUNN-EDWARDS PAINTS #143

Actual: Address: 23050 HEMLOCK AVE
1663 ft. City, State, Zip: MORENO VALLEY, CA 92557

Site ID: 112925 CERS ID: 10446394

CERS Description: Hazardous Waste Generator

HAZNET:

Name: DUNN-EDWARDS PAINTS Address: 23050 HEMLOCK AVE

Address 2: Not reported

City, State, Zip: MORENO VALLEY, CA 900585508

HWTS

Direction Distance

EDR ID Number Elevation Site Database(s) **EPA ID Number**

DUNN-EDWARDS PAINTS #143 (Continued)

S118232995

Contact: JOHN FAULKNER Telephone: 7143976860 Mailing Name: Not reported Mailing Address: 4885 E 52ND PL

Year: 2019

Gepaid: CAL000382707 TSD EPA ID: CAT080013352

CA Waste Code: 214 - Unspecified solvent mixture

Disposal Method: H061 - Fuel Blending Prior To Energy Recovery At Another Site

0.07200 Tons:

2014 Year:

Gepaid: CAL000382707 TSD EPA ID: CAT080013352

CA Waste Code: 214 - Unspecified solvent mixture

Disposal Method: H061 - Fuel Blending Prior To Energy Recovery At Another Site

Tons: 0.054

Additional Info:

Year: 2014

Gen EPA ID: CAL000382707

Shipment Date: 20141120

Creation Date: 2/13/2015 22:15:17 Receipt Date: 20141126 Manifest ID: 007720760FLE Trans EPA ID: CAR000075424 Trans Name: **ENVIRO-GUARD** Trans 2 EPA ID: Not reported Trans 2 Name: Not reported CAT080013352 TSDF EPA ID:

Trans Name: **DEMENNO/KERDOON** TSDF Alt EPA ID: Not reported TSDF Alt Name: Not reported

Waste Code Description: 214 - Unspecified solvent mixture

RCRA Code: F005

H061 - Fuel Blending Prior To Energy Recovery At Another Site Meth Code:

0.054 Quantity Tons: Waste Quantity: 15 Quantity Unit: G Additional Code 1: F003 Additional Code 2: D001 Additional Code 3: Not reported Additional Code 4: Not reported Additional Code 5: Not reported

CERS:

DUNN-EDWARDS PAINTS #143 Name:

Address: 23050 HEMLOCK AVE MORENO VALLEY, CA 92557 City,State,Zip:

Site ID: 112925 CERS ID: 10446394

CERS Description: Chemical Storage Facilities

Direction Distance

Elevation Site Database(s) EPA ID Number

DUNN-EDWARDS PAINTS #143 (Continued)

S118232995

EDR ID Number

Violations:

Site ID: 112925

Site Name: Dunn-Edwards Paints #143

Violation Date: 05-23-2016

Citation: HSC 6.95 25508(a)(1) - California Health and Safety Code, Chapter

6.95, Section(s) 25508(a)(1)

Violation Description: Failure to complete and electronically submit a site map with all

required content.

Violation Notes: Returned to compliance on 06/09/2016.

Violation Division: Riverside County Department of Env Health

Violation Program: HMRRP Violation Source: CERS,

Site ID: 112925

Site Name: Dunn-Edwards Paints #143

Violation Date: 04-11-2016

Citation: HSC 6.95 25508(d) - California Health and Safety Code, Chapter 6.95,

Section(s) 25508(d)

Violation Description: Failure to complete and/or electronically submit a business plan when

storing/handling a hazardous material at or above reportable

quantities.

Violation Notes: Returned to compliance on 06/09/2016.
Violation Division: Riverside County Department of Env Health

Violation Program: HMRRP Violation Source: CERS,

Site ID: 112925

Site Name: Dunn-Edwards Paints #143

Violation Date: 04-11-2016

Citation: HSC 6.95 25505(a)(4) - California Health and Safety Code, Chapter

6.95, Section(s) 25505(a)(4)

Violation Description: Failure to provide initial and annual training to all employees in

safety procedures in the event of a release or threatened release of a hazardous material or failure to document and maintain training

records for a minimum of three years. Returned to compliance on 05/23/2016.

Violation Division: Riverside County Department of Env Health Violation Program: HMRRP

Violation Source: CERS,

Violation Notes:

Site ID: 112925

Site Name: Dunn-Edwards Paints #143

Violation Date: 04-11-2016

Citation: HSC 6.95 25508(a)(1) - California Health and Safety Code, Chapter

6.95, Section(s) 25508(a)(1)

Violation Description: Failure to complete and electronically submit a site map with all

required content.

Violation Notes: Returned to compliance on 06/09/2016.
Violation Division: Riverside County Department of Env Health

Violation Program: HMRRP Violation Source: CERS,

Site ID: 112925

Site Name: Dunn-Edwards Paints #143

Violation Date: 05-23-2016

Citation: HSC 6.95 25508(d) - California Health and Safety Code, Chapter 6.95,

Section(s) 25508(d)

Direction Distance

Elevation Site Database(s) EPA ID Number

DUNN-EDWARDS PAINTS #143 (Continued)

S118232995

EDR ID Number

Violation Description: Failure to complete and/or electronically submit a business plan when

storing/handling a hazardous material at or above reportable

quantities.

Violation Notes: Returned to compliance on 06/09/2016.
Violation Division: Riverside County Department of Env Health

Violation Program: HMRRP Violation Source: CERS,

Site ID: 112925

Site Name: Dunn-Edwards Paints #143

Violation Date: 04-11-2016

Citation: HSC 6.95 Multiple - California Health and Safety Code, Chapter 6.95,

Section(s) Multiple

Violation Description: Business Plan Program - Administration/Documentation - General

Violation Notes: Returned to compliance on 05/23/2016. Owner/operator failed to post

NFPA-704 signs. CORRECTIVE ACTION: Owner operator shall research the

safety data sheets for chemicals stored onsite and post the

appropriate NFPA-704 signs where hazardous materials are stored and at

all entrances to the facility.

Violation Division: Riverside County Department of Env Health

Violation Program: HMRRP Violation Source: CERS,

Site ID: 112925

Site Name: Dunn-Edwards Paints #143

Violation Date: 04-07-2021

Citation: 22 CCR 12 66262.40(a) - California Code of Regulations, Title 22,

Chapter 12, Section(s) 66262.40(a)

Violation Description: Failure to keep a copy of each properly signed manifest for at least

three years from the date the waste was accepted by the initial transporter. The manifest signed at the time the waste was accepted for transport shall be kept until receiving a signed copy from the

designated facility which received the waste.

Violation Notes: Returned to compliance on 04/07/2021. OBSERVATION: Observed manifest

number 021599343, dated 9/14/20 with no matching TSDF-signed copy. CORRECTIVE ACTION: Owner/operator shall locate TSDF-signed copy of aforementioned manifest. CORRECTED ON SITE: Inspector provided copy of

missing manifest at the time of inspection.

Violation Division: Riverside County Department of Env Health

Violation Program: HW
Violation Source: CERS,

Evaluation:

Eval General Type: Other/Unknown
Eval Date: 05-23-2016
Violations Found: Yes

Eval Type: Other, not routine, done by local agency

Eval Notes: Closed open violations

Eval Division: Riverside County Department of Env Health

Eval Program: HMRRP Eval Source: CERS,

Eval General Type: Compliance Evaluation Inspection

Eval Date: 04-11-2016

Violations Found: No

Eval Type: Routine done by local agency

Eval Notes: Not reported

Direction Distance

Elevation Site Database(s) EPA ID Number

DUNN-EDWARDS PAINTS #143 (Continued)

S118232995

EDR ID Number

Eval Division: Riverside County Department of Env Health

Eval Program: HW Eval Source: CERS,

Eval General Type: Compliance Evaluation Inspection

Eval Date: 04-07-2021 Violations Found: No

Eval Type: Routine done by local agency

Eval Notes: Facility is a retail paint shop that sells paint-related products and

participates in the paint recycling program

Eval Division: Riverside County Department of Env Health

Eval Program: HMRRP Eval Source: CERS,

Eval General Type: Compliance Evaluation Inspection

Eval Date: 04-07-2021 Violations Found: Yes

Eval Type: Routine done by local agency

Eval Notes: Facility is a retail paint shop which participates in the paint

recycle program. Hazardous waste includes oil based paints.

Eval Division: Riverside County Department of Env Health

Eval Program: HW Eval Source: CERS,

Eval General Type: Compliance Evaluation Inspection

Eval Date: 04-11-2016

Violations Found: Yes

Eval Type: Routine done by local agency

Eval Notes: Not reported

Eval Division: Riverside County Department of Env Health

Eval Program: HMRRP Eval Source: CERS,

Coordinates:

Site ID: 112925

Facility Name: Dunn-Edwards Paints #143

Env Int Type Code: HWG
Program ID: 10446394
Coord Name: Not reported

Ref Point Type Desc: Center of a facility or station.,

Latitude: 33.942470 Longitude: -117.260780

Affiliation:

Affiliation Type Desc: **Document Preparer** Entity Name: Valarie Marquez **Entity Title:** Not reported Affiliation Address: Not reported Affiliation City: Not reported Affiliation State: Not reported Affiliation Country: Not reported Affiliation Zip: Not reported

Affiliation Phone: ,

Affiliation Type Desc: Environmental Contact Entity Name: VALARIE MARQUEZ

Direction Distance

Elevation Site Database(s) EPA ID Number

DUNN-EDWARDS PAINTS #143 (Continued)

S118232995

EDR ID Number

Entity Title: Not reported

Affiliation Address: 4885 E. 52nd Place

Affiliation City: Los Angeles

Affiliation City: Los Angeles Affiliation State: CA

Affiliation Country:

Affiliation Zip:

Affiliation Phone:

Not reported
90058

Affiliation Type Desc: Legal Owner

Entity Name: DUNN-EDWARDS CORPORATION

Entity Title: Not reported
Affiliation Address: 4885 E. 52nd Place
Affiliation City: Los Angeles

Affiliation State: CA

Affiliation Country: United States
Affiliation Zip: 90058

Affiliation Phone: (800) 537-4098,

Affiliation Type Desc: Facility Mailing Address

Entity Name: Mailing Address
Entity Title: Not reported
Affiliation Address: 4885 E. 52nd Place
Affiliation City: Los Angeles
Affiliation State: CA

Affiliation Country: Not reported Affiliation Zip: 90058
Affiliation Phone: ,

Affiliation Type Desc: Identification Signer
Entity Name: Valarie Marquez
Entity Title: Administrative Assistant

Affiliation Address: Not reported
Affiliation City: Not reported
Affiliation State: Not reported
Affiliation Country: Not reported
Affiliation Zip: Not reported

Affiliation Phone:

Affiliation Type Desc: CUPA District

Entity Name: Riverside Cnty Env Health

Entity Title: Not reported

Affiliation Address: 4065 County Circle Drive, Room 104

Affiliation City: Riverside
Affiliation State: CA

Affiliation Country: Not reported Affiliation Zip: 92503

Affiliation Phone: (951) 358-5055,

Affiliation Type Desc: Operator Entity Name: **Rick Meadows** Entity Title: Not reported Affiliation Address: Not reported Affiliation City: Not reported Affiliation State: Not reported Affiliation Country: Not reported Affiliation Zip: Not reported Affiliation Phone: (951) 255-6637,

Direction Distance

Elevation Site Database(s) EPA ID Number

DUNN-EDWARDS PAINTS #143 (Continued)

S118232995

EDR ID Number

Affiliation Type Desc: Parent Corporation

Entity Name: DUNN-EDWARDS CORPORATION

Entity Title: Not reported
Affiliation Address: Not reported
Affiliation City: Not reported
Affiliation State: Not reported
Affiliation Country: Not reported
Affiliation Zip: Not reported

Affiliation Phone: ,

HWTS:

Name: DUNN-EDWARDS PAINTS Address: 23050 HEMLOCK AVE

Address 2: Not reported

City, State, Zip: MORENO VALLEY, CA 92557

EPA ID: CAL000382707
Inactive Date: Not reported
Create Date: 02/26/2013
Last Act Date: Not reported
Mailing Name: Not reported
Mailing Address: 4885 E 52ND PL
Mailing Address 2: Not reported

Mailing City, State, Zip: LOS ANGELES, CA 900585508
Owner Name: DUNN-EDWARDS CORPORATION

Owner Address: 4885 E 52ND PL
Owner Address 2: Not reported

Owner City, State, Zip: LOS ANGELES, CA 900585508

Contact Name: JOHN FAULKNER
Contact Address: 4885 E. 52ND PLACE

Contact Address 2: Not reported

City, State, Zip: LOS ANGELES, CA 90058

Facility Status: Active
Facility Type: PERMANENT
Category: STATE
Latitude: 33.94262
Longitude: -117.26056

NAICS:

EPA ID: CAL000382707

Create Date: 2013-02-26 10:23:55.203

NAICS Code: 44419

NAICS Description: Other Building Material Dealers Issued EPA ID Date: 2013-02-26 10:23:55.18300

Inactive Date: Not reported

Facility Name: DUNN-EDWARDS PAINTS
Facility Address: 23050 HEMLOCK AVE
Facility Address 2: Not reported

Facility City: MORENO VALLEY Facility County: Not reported

Facility State: CA Facility Zip: 92557

Direction Distance

EDR ID Number Elevation Site **EPA ID Number** Database(s)

C36 7-ELEVEN STORE 23520 RCRA NonGen / NLR 1024783049 SW 23021 SUNNYMEAD CAD981464712

1/8-1/4 **MORENO VALLEY, CA 92553**

RCRA NonGen / NLR:

0.151 mi.

Relative:

798 ft. Site 11 of 15 in cluster C

Lower Date Form Received by Agency: 19870410

Handler Name: 7-ELEVEN STORE 23520 Actual:

Handler Address: 23021 SUNNYMEAD 1648 ft.

Handler City, State, Zip: MORENO VALLEY, CA 92553

EPA ID: CAD981464712 JOSE RIOS Contact Name:

Contact Address: 1722 ROUTH STREET Contact City, State, Zip: **DALLAS, TX 75201** Contact Telephone: 972-828-6592 Contact Fax: 972-828-1095

Contact Email: JOSE.RIOS@7-11.COM

Contact Title: Not reported EPA Region: 09

Land Type: Not reported

Federal Waste Generator Description: Not a generator, verified

Non-Notifier: Not reported Biennial Report Cycle: Not reported Accessibility: Not reported Active Site Indicator: Handler Activities State District Owner: Not reported State District: Not reported Mailing Address: **PO BOX 711**

Mailing City, State, Zip: **DALLAS, TX 75221** Owner Name: 7-ELEVEN INC. Owner Type: Other Operator Name: JOSE RIOS

Operator Type: Other Short-Term Generator Activity: No Importer Activity: No Mixed Waste Generator: No Transporter Activity: No Transfer Facility Activity: No Recycler Activity with Storage: No Small Quantity On-Site Burner Exemption: No Smelting Melting and Refining Furnace Exemption: No **Underground Injection Control:** No Off-Site Waste Receipt: No Universal Waste Indicator: Yes

Universal Waste Destination Facility: Federal Universal Waste: No Active Site Fed-Reg Treatment Storage and Disposal Facility: Not reported Active Site Converter Treatment storage and Disposal Facility: Not reported Not reported

Yes

Active Site State-Reg Treatment Storage and Disposal Facility: Active Site State-Reg Handler:

Federal Facility Indicator: Not reported

Hazardous Secondary Material Indicator: Ν Sub-Part K Indicator:

Not reported

Commercial TSD Indicator: No

Treatment Storage and Disposal Type: Not reported 2018 GPRA Permit Baseline: Not on the Baseline 2018 GPRA Renewals Baseline: Not on the Baseline Permit Renewals Workload Universe: Not reported

Distance
Elevation Site Database(s)

7-ELEVEN STORE 23520 (Continued)

1024783049

EDR ID Number

EPA ID Number

Permit Workload Universe:

Permit Progress Universe:

Post-Closure Workload Universe:

Closure Workload Universe:

Not reported
Not reported
Not reported

202 GPRA Corrective Action Baseline:

Corrective Action Workload Universe:

Subject to Corrective Action Universe:

No
Non-TSDFs Where RCRA CA has Been Imposed Universe:

TSDFs Potentially Subject to CA Under 3004 (u)/(v) Universe:

TSDFs Only Subject to CA under Discretionary Auth Universe:

No

Corrective Action Priority Ranking: No NCAPS ranking

Environmental Control Indicator:

Institutional Control Indicator:

Human Exposure Controls Indicator:

N/A

Groundwater Controls Indicator:

N/A

Operating TSDF Universe:

Full Enforcement Universe:

Not reported

Not reported

Significant Non-Complier Universe: No Unaddressed Significant Non-Complier Universe: No Addressed Significant Non-Complier Universe: No Significant Non-Complier With a Compliance Schedule Universe: No

Financial Assurance Required: Not reported Handler Date of Last Change: 20211214 Recognized Trader-Importer: No Recognized Trader-Exporter: No Importer of Spent Lead Acid Batteries: No Exporter of Spent Lead Acid Batteries: No Recycler Activity Without Storage: No Manifest Broker: No Sub-Part P Indicator: No

Handler - Owner Operator:

Owner/Operator Indicator:
Owner/Operator Name:
Legal Status:
Other
Date Became Current:
Not reported

Date Became Current: Not reported Date Ended Current: Not reported PO BOX 711 Owner/Operator Address: Owner/Operator City, State, Zip: DALLAS, TX 75221 714-771-5484 Owner/Operator Telephone: Owner/Operator Telephone Ext: Not reported Owner/Operator Fax: Not reported Owner/Operator Email: Not reported

Owner/Operator Indicator:
Owner/Operator Name:
Legal Status:
Date Became Current:
Date Ended Current:
Operator
Operator
Operator
Other
Not reported
Not reported

Owner/Operator Address: 1722 ROUTH STREET
Owner/Operator City, State, Zip: DALLAS, TX 75201
Owner/Operator Telephone: 972-828-6592
Owner/Operator Telephone Ext: Not reported
Owner/Operator Fax: Not reported
Owner/Operator Email: Not reported

Direction Distance

Distance Elevation Site EDR ID Number

EDR ID Number

EPA ID Number

7-ELEVEN STORE 23520 (Continued)

1024783049

Historic Generators:

Receive Date: 19870410

Handler Name: 7-ELEVEN STORE 23520

Federal Waste Generator Description: Not a generator, verified

State District Owner: Not reported

Large Quantity Handler of Universal Waste: No

Recognized Trader Importer:
Recognized Trader Exporter:
Not reported
Spent Lead Acid Battery Importer:
Not reported
Spent Lead Acid Battery Exporter:
Not reported
Current Record:
Yes

Non Storage Recycler Activity:

No Electronic Manifest Broker:

No

List of NAICS Codes and Descriptions:

NAICS Code: 44719

NAICS Description: OTHER GASOLINE STATIONS

Facility Has Received Notices of Violations:

Violations: No Violations Found

Evaluation Action Summary:

Evaluations: No Evaluations Found

C37 SOUTHLAND CORP. #23520 LUST S103643960 SW 23021 SUNNYMEAD BLVD N/A

1/8-1/4 MORENO VALLEY, CA 92553

0.151 mi.

798 ft. Site 12 of 15 in cluster C

Relative: LUST:

LowerName:SOUTHLAND CORP. #23520Actual:Address:23021 SUNNYMEAD BLVD1648 ft.City,State,Zip:MORENO VALLEY, CA 92553Lead Agency:RIVERSIDE COUNTY LOP

Case Type: LUST Cleanup Site

Geo Track: http://geotracker.waterboards.ca.gov/profile_report.asp?global_id=T0606500504

Global Id: T0606500504

Latitude: 33.9394154016964

Longitude: -117.260985466865

Status: Completed - Case Closed

 Status Date:
 09/28/1998

 Case Worker:
 SCB

 RB Case Number:
 083303057T

Local Agency: RIVERSIDE COUNTY LOP File Location: Local Agency Warehouse

Local Case Number: 970857
Potential Media Affect: Soil
Potential Contaminants of Concern: Gasoline
Site History: Not reported

LUST:

Global Id: T0606500504

Contact Type: Local Agency Caseworker
Contact Name: SHARON BOLTINGHOUSE

Direction Distance

Elevation Site Database(s) EPA ID Number

SOUTHLAND CORP. #23520 (Continued)

S103643960

EDR ID Number

Organization Name: RIVERSIDE COUNTY LOP Address: 3880 LEMON ST SUITE 200

City: RIVERSIDE
Email: sbolting@rivco.org
Phone Number: 9519558980

Global Id: T0606500504

Contact Type: Regional Board Caseworker
Contact Name: CARL BERNHARDT

Organization Name: SANTA ANA RWQCB (REGION 8)
Address: 3737 MAIN STREET, SUITE 500

City: RIVERSIDE

Email: carl.bernhardt@waterboards.ca.gov

Phone Number: 9517824495

LUST:

 Global Id:
 T0606500504

 Action Type:
 Other

 Date:
 08/15/1997

 Action:
 Leak Discovery

Global Id: T0606500504
Action Type: ENFORCEMENT
Date: 09/28/1998

Action: Closure/No Further Action Letter - #Riv Co Closure

Global Id: T0606500504
Action Type: ENFORCEMENT
Date: 09/27/1998

Action: Other Report - #UST Sample Analytical Report

Global Id: T0606500504
Action Type: Other
Date: 08/22/1997
Action: Leak Reported

Global Id: T0606500504
Action Type: ENFORCEMENT
Date: 09/27/1998

Action: File review - #RCDEH Upload Site File 11/4/2015

 Global Id:
 T0606500504

 Action Type:
 Other

 Date:
 09/28/1998

 Action:
 Leak Stopped

LUST:

Global Id: T0606500504

Status: Open - Case Begin Date

Status Date: 08/15/1997

Global Id: T0606500504

Status: Completed - Case Closed

Status Date: 09/28/1998

Direction Distance

Elevation Site Database(s) EPA ID Number

SOUTHLAND CORP. #23520 (Continued)

S103643960

EDR ID Number

RIVERSIDE CO. LUST:

Name: SOUTHLAND CORP #23520 Address: 23021 SUNNYMEAD BLVD City,State,Zip: MORENO VALLEY, CA

Region: RIVERSIDE Facility ID: 970857

Employee: Boltinghous-LOP

Site Closed: Yes
Case Type: Soil only

Facility Status: closed/action completed
Casetype Decode: Soil only is impacted
Fstatus Decode: Closed/Action completed

C38 7-ELEVEN INC #23520 UST U004353703 SW 23021 SUNNYMEAD BLVD N/A

1/8-1/4 MORENO VALLEY, CA 92553

0.151 mi.

798 ft. Site 13 of 15 in cluster C

 Relative:
 RIVERSIDE CO. UST:

 Lower
 Name:
 7-ELEVEN INC #23520

 Actual:
 Address:
 23021 SUNNYMEAD B

Actual: Address: 23021 SUNNYMEAD BLVD
1648 ft. City,State,Zip: MORENO VALLEY, CA 92553

Region: RIVERSIDE

Total Tanks: 3

UST:

 Name:
 7-ELEVEN INC #23520

 Address:
 23021 SUNNYMEAD BLVD

 City,State,Zip:
 MORENO VALLEY, CA 92553

Facility ID: FA0014646

Permitting Agency: Riverside County Department of Environmental Health

CERSID: 10165923 Latitude: 33.93925 Longitude: -117.26099

C39 SOUTHLAND CORP. #23520 LUST S101590017 SW 23021 SUNNYMEAD BLVD CERS HAZ WASTE N/A

SOUTHLAND CORP. #23520

1/8-1/4 MORENO VALLEY, CA 92553 0.151 mi.

798 ft. Site 14 of 15 in cluster C

Relative:

Actual: 1648 ft.

Relative: Lower

> LUST REG 8: Name:

Address: 23021 SUNNYMEAD BLVD City: MORENO VALLEY

Region: 8

County: Riverside

Regional Board: Santa Ana Region Facility Status: Leak being confirmed

Case Number: 083303057T

SWEEPS UST

CERS TANKS

HIST CORTESE

CA FID UST Cortese

CERS

HWTS

MAP FINDINGS Map ID

Direction Distance Elevation

Site Database(s) **EPA ID Number**

SOUTHLAND CORP. #23520 (Continued)

S101590017

EDR ID Number

Local Case Num: 970857 Case Type: Soil only Substance: Gasoline Qty Leaked: Not reported Abate Method: Not reported **FREDRICK** Cross Street: Not reported Enf Type: Funding: Not reported How Discovered: Tank Closure How Stopped: Not reported Not reported Leak Cause: Leak Source: Not reported T0606500504 Global ID: How Stopped Date: Not reported 9/19/1997 Enter Date: Date Confirmation of Leak Began: 1/1/1965 Date Preliminary Assessment Began: Not reported Discover Date: 8/15/1997 **Enforcement Date:** Not reported Close Date: Not reported Date Prelim Assessment Workplan Submitted: Not reported Date Pollution Characterization Began: Not reported Date Remediation Plan Submitted: Not reported Date Remedial Action Underway: Not reported Not reported Date Post Remedial Action Monitoring: Enter Date: 9/19/1997 **GW Qualifies:** Not reported Soil Qualifies: Not reported Operator: Not reported Facility Contact: Not reported Not reported Interim: Oversite Program: LUST Latitude: 33.9394689 Longitude: -117.2610257 MTBE Date: Not reported Max MTBE GW: Not reported

MTBE Concentration:

Max MTBE Soil: Not reported

MTBE Fuel:

MTBE Tested: Site NOT Tested for MTBE.Includes Unknown and Not Analyzed.

MTBE Class:

CAB Staff: Staff Initials: UNK

Lead Agency: Local Agency Local Agency: 33000L

Hydr Basin #: SAN JACINTO (8-5)

Beneficial: Not reported Priority: Not reported Cleanup Fund Id: Not reported Work Suspended: Not reported

Summary: **DIESEL ALSO**

CERS HAZ WASTE:

7-ELEVEN INC. #23520 Name: Address: 23021 SUNNYMEAD

City,State,Zip: MORENO VALLEY, CA 92553

Site ID: 1223

Direction Distance

Elevation Site Database(s) EPA ID Number

SOUTHLAND CORP. #23520 (Continued)

S101590017

EDR ID Number

CERS ID: 10165923

CERS Description: Hazardous Waste Generator

SWEEPS UST:

Name: 7-ELEVEN STORE #23520 (2111) Address: 23021 SUNNYMEAD BLVD

City: MORENO VALLEY

Status: Active Comp Number: 12381 Number: 1

 Board Of Equalization:
 44-002251

 Referral Date:
 11-18-92

 Action Date:
 11-18-92

 Created Date:
 02-29-88

 Owner Tank Id:
 000202

SWRCB Tank ld: 33-000-012381-000001

Tank Status: A
Capacity: 12000
Active Date: 11-18-92
Tank Use: M.V. FUEL

STG: P

Content: REG UNLEADED

Number Of Tanks: 4

Name: 7-ELEVEN STORE #23520 (2111) Address: 23021 SUNNYMEAD BLVD

City: MORENO VALLEY

Status: Active Comp Number: 12381 Number: 1

 Board Of Equalization:
 44-002251

 Referral Date:
 11-18-92

 Action Date:
 11-18-92

 Created Date:
 02-29-88

 Owner Tank Id:
 000202

SWRCB Tank Id: 33-000-012381-000002

Tank Status:

Capacity: 12000
Active Date: 11-18-92
Tank Use: M.V. FUEL
STG: P
Content: LEADED
Number Of Tanks: Not reported

Name: 7-ELEVEN STORE #23520 (2111) Address: 23021 SUNNYMEAD BLVD

City: MORENO VALLEY

Status: Active Comp Number: 12381 Number: 1

 Board Of Equalization:
 44-002251

 Referral Date:
 11-18-92

 Action Date:
 11-18-92

 Created Date:
 02-29-88

 Owner Tank Id:
 000202

SWRCB Tank ld: 33-000-012381-000003

Tank Status: A

Direction Distance

Elevation Site Database(s) EPA ID Number

SOUTHLAND CORP. #23520 (Continued)

S101590017

EDR ID Number

 Capacity:
 12000

 Active Date:
 11-18-92

 Tank Use:
 M.V. FUEL

 STG:
 P

 Content:
 GASHOL

 Number Of Tanks:
 Not reported

Name: 7-ELEVEN STORE #23520 (2111) Address: 23021 SUNNYMEAD BLVD

City: MORENO VALLEY

Status: Active
Comp Number: 12381
Number: 1

 Board Of Equalization:
 44-002251

 Referral Date:
 11-18-92

 Action Date:
 11-18-92

 Created Date:
 02-29-88

 Owner Tank Id:
 000202

SWRCB Tank Id: 33-000-012381-000004

Tank Status: A
Capacity: 12000
Active Date: 11-18-92
Tank Use: M.V. FUEL
STG: P
Content: DIESEL

Content: DIESEL

Number Of Tanks: Not reported

CERS TANKS:

 Name:
 7-ELEVEN INC. #23520

 Address:
 23021 SUNNYMEAD

City, State, Zip: MORENO VALLEY, CA 92553

Site ID: 1223 CERS ID: 10165923

CERS Description: Underground Storage Tank

CA FID UST:

Facility ID: 33002377
Regulated By: UTNKA
Regulated ID: 00012381
Cortese Code: Not reported
SIC Code: Not reported
Facility Phone: 7143591113
Mail To: Not reported

Mailing Address: 120 S STATE COLLEGE BLVD

Mailing Address 2: Not reported

Mailing City, St, Zip: MORENO VALLEY 92388

Contact: Not reported
Contact Phone: Not reported
DUNs Number: Not reported
NPDES Number: Not reported
EPA ID: Not reported
Comments: Not reported
Status: Active

CORTESE:

Name: SOUTHLAND CORP. #23520

Direction Distance

Elevation Site Database(s) EPA ID Number

SOUTHLAND CORP. #23520 (Continued)

S101590017

EDR ID Number

Address: 23021 SUNNYMEAD BLVD
City,State,Zip: MORENO VALLEY, CA 92553

Region: CORTESE
Envirostor Id: Not reported
Global ID: T0606500504

Site/Facility Type: LUST CLEANUP SITE

Cleanup Status: COMPLETED - CASE CLOSED

Status Date: Not reported Site Code: Not reported Latitude: Not reported Not reported Longitude: Not reported Owner: Not reported Enf Type: Swat R: Not reported Flag: active Order No: Not reported Waste Discharge System No: Not reported Effective Date: Not reported Region 2: Not reported WID Id: Not reported Solid Waste Id No: Not reported Waste Management Uit Name: Not reported File Name: Active Open

HIST CORTESE:

edr_fname: SOUTHLAND CORP. #23520

edr_fadd1: 23021

City, State, Zip: MORENO VALLEY, CA 92553

Region: CORTESE
Facility County Code: 33
Reg By: LTNKA
Reg Id: 083303057T

CERS:

Name:SOUTHLAND CORP. #23520Address:23021 SUNNYMEAD BLVDCity,State,Zip:MORENO VALLEY, CA 92553

Site ID: 233023 CERS ID: T0606500504

CERS Description: Leaking Underground Storage Tank Cleanup Site

Affiliation:

Affiliation Type Desc: Local Agency Caseworker

Entity Name: SHARON BOLTINGHOUSE - RIVERSIDE COUNTY LOP

Entity Title: Not reported

Affiliation Address: 3880 LEMON ST SUITE 200

Affiliation City: RIVERSIDE

Affiliation State: CA

Affiliation Country: Not reported Affiliation Zip: Not reported Affiliation Phone: 9519558980,

Affiliation Type Desc: Regional Board Caseworker

Entity Name: CARL BERNHARDT - SANTA ANA RWQCB (REGION 8)

Entity Title: Not reported

Affiliation Address: 3737 MAIN STREET, SUITE 500

Affiliation City: RIVERSIDE

Direction Distance

Elevation Site Database(s) EPA ID Number

SOUTHLAND CORP. #23520 (Continued)

S101590017

EDR ID Number

Affiliation State: CA

Affiliation Country: Not reported
Affiliation Zip: Not reported
Affiliation Phone: 9517824495,

 Name:
 7-ELEVEN INC. #23520

 Address:
 23021 SUNNYMEAD

 City,State,Zip:
 MORENO VALLEY, CA 92553

Site ID: 1223 CERS ID: 10165923

CERS Description: Chemical Storage Facilities

Violations:

Site ID: 1223

Site Name: 7-ELEVEN INC. #23520

Violation Date: 03-23-2017

Citation: 23 CCR 16 2631(g), 2632(c)(2)(A) & (B) - California Code of

Regulations, Title 23, Chapter 16, Section(s) 2631(g), 2632(c)(2)(A) &

(B)

Violation Description: Failure of the double-walled interstitial space of the tank to be

continuously monitored with an audible and visual alarm.

Violation Notes: Returned to compliance on 03/27/2017.
Violation Division: Riverside County Department of Env Health

Violation Program: UST Violation Source: CERS,

Site ID: 1223

Site Name: 7-ELEVEN INC. #23520

Violation Date: 10-09-2020 Citation: Un-Specified

Violation Description: Business Plan Program - Operations/Maintenance - General Local

Ordinance

Violation Notes: Returned to compliance on 04/13/2021.
Violation Division: Riverside County Department of Env Health

Violation Program: HMRRP Violation Source: CERS,

Site ID: 1223

Site Name: 7-ELEVEN INC. #23520

Violation Date: 03-23-2017

Citation: 23 CCR 16 2712 - California Code of Regulations, Title 23, Chapter 16,

Section(s) 2712

Violation Description: Failure to comply with any of the applicable requirements of the

permit issued for the operation of the UST system.

Violation Notes: Returned to compliance on 03/27/2017.
Violation Division: Riverside County Department of Env Health

Violation Program: UST Violation Source: CERS,

Site ID: 1223

Site Name: 7-ELEVEN INC. #23520

Violation Date: 03-23-2017

Citation: HSC 6.95 25508(a)(1) - California Health and Safety Code, Chapter

6.95, Section(s) 25508(a)(1)

Violation Description: Failure to complete and electronically submit a business plan when

storing/handling a hazardous material at or above reportable

quantities.

Direction Distance

Elevation Site Database(s) EPA ID Number

SOUTHLAND CORP. #23520 (Continued)

S101590017

EDR ID Number

Violation Notes: Returned to compliance on 10/10/2017.
Violation Division: Riverside County Department of Env Health

Violation Program: HMRRP Violation Source: CERS,

Site ID: 1223

Site Name: 7-ELEVEN INC. #23520

Violation Date: 03-23-2017

Citation: HSC 6.95 25508.1(a)-(f) - California Health and Safety Code, Chapter

6.95, Section(s) 25508.1(a)-(f)

Violation Description: Failure to electronically update business plan within 30 days of any

one of the following events: A 100 percent or more increase in the quantity of a previously disclosed material. Any handling of a previously undisclosed hazardous materials at or above reportable quantities. A change of business address, business ownership, or business name. A substantial change in the handler's operations that

requires modification to any portion of the business plan.

Violation Notes: Returned to compliance on 10/10/2017.
Violation Division: Riverside County Department of Env Health

Violation Program: HMRRP Violation Source: CERS,

Site ID: 1223

Site Name: 7-ELEVEN INC. #23520

Violation Date: 03-23-2017

Citation: 23 CCR 16 2632(d)(1)(C), 2641(h), 2711(a)(8) - California Code of

Regulations, Title 23, Chapter 16, Section(s) 2632(d)(1)(C), 2641(h),

2711(a)(8)

Violation Description: Failure to submit or update a plot plan.

Violation Notes: Returned to compliance on 10/10/2017.

Violation Division: Riverside County Department of Env Health

Violation Program: UST Violation Source: CERS,

Site ID: 1223

Site Name: 7-ELEVEN INC. #23520

Violation Date: 10-17-2019

Citation: HSC 6.7 25290.1(c)(3),25290.2(c)(3) - California Health and Safety

Code, Chapter 6.7, Section(s) 25290.1(c)(3),25290.2(c)(3)

Violation Description: Failure to keep water out of the secondary containment of UST systems

installed on or after July 1, 2003.

Violation Notes: Returned to compliance on 10/22/2019. OBSERVATION: Observed approximately (1/2 to 1) inch of water in the 87 STP sump and in the

Diesel fill sump. In addition, observed numerous DO reports

identifying liquid in all sumps on several reports, thus establishing a history of liquid intrusion. CORRECTIVE ACTION: Owner/operator shall

investigate the cause of the water intrusion into the (87, 91 and Diesel) fuel sumps and make the necessary repairs to eliminate the intrusion of water into the containment sumps. UST systems built after 7/1/03 shall prevent water intrusion into the secondary containment system. A consultation with the Hazmat Branch area plan checker may be necessary prior to repairs or installation of equipment as plans may be required. On-site technician removed the liquid from the 87 STP

sump and the Diesel fill sump.

Violation Division: Riverside County Department of Env Health

Violation Program: UST Violation Source: UST CERS,

Direction Distance

Elevation Site Database(s) EPA ID Number

SOUTHLAND CORP. #23520 (Continued)

S101590017

EDR ID Number

Site ID: 1223

Site Name: 7-ELEVEN INC. #23520

Violation Date: 03-23-2017

Citation: 23 CCR 16 2636(f)(2) - California Code of Regulations, Title 23,

Chapter 16, Section(s) 2636(f)(2)

Violation Description: Failure of the line leak detector (LLD) monitoring pressurized piping

to meet one or more of the following requirements:Monitor at least hourly.Be capable of detecting a release of 3.0 gallons per hour at 10 p.s.i.g. Restrict or shut off the flow of product through the piping

when a leak is detected.

Violation Notes: Returned to compliance on 03/27/2017.
Violation Division: Riverside County Department of Env Health

Violation Program: UST Violation Source: CERS,

Site ID: 1223

Site Name: 7-ELEVEN INC. #23520

Violation Date: 03-23-2017

Citation: HSC 6.7 25295(a)(1) - California Health and Safety Code, Chapter 6.7,

Section(s) 25295(a)(1)

Violation Description: Failure to notify and/or prepare a report to the CUPA upon discovery

of a reportable unauthorized release.

Violation Notes: Returned to compliance on 03/23/2017. Disp 9/10
Violation Division: Riverside County Department of Env Health

Violation Program: UST Violation Source: CERS,

Site ID: 1223

Site Name: 7-ELEVEN INC. #23520

Violation Date: 10-17-2019

Citation: HSC 6.7 25292.1(a) - California Health and Safety Code, Chapter 6.7,

Section(s) 25292.1(a)

Violation Description: Failure to operate the UST system to prevent unauthorized releases

including leaks, spills, and/or overfills.

Violation Notes: Returned to compliance on 10/22/2019. See comments on violation 40.

Violation Division: Riverside County Department of Env Health

Violation Program: UST Violation Source: CERS,

Site ID: 1223

Site Name: 7-ELEVEN INC. #23520

Violation Date: 03-23-2017

Citation: HSC 6.7 25294 - California Health and Safety Code, Chapter 6.7,

Section(s) 25294

Violation Description: Failure to record any unauthorized release from the primary

containment.

Violation Notes: Returned to compliance on 03/23/2017. Disp 9/10
Violation Division: Riverside County Department of Env Health

Violation Program: UST
Violation Source: CERS,
Site ID: 1223

Site Name: 7-ELEVEN INC. #23520

Violation Date: 03-23-2017

Citation: 23 CCR 16 2641(j) - California Code of Regulations, Title 23, Chapter

16, Section(s) 2641(j)

Violation Description: Failure of the leak detection equipment to be installed, calibrated,

Map ID MAP FINDINGS
Direction

Distance
Elevation Site Database(s)

SOUTHLAND CORP. #23520 (Continued)

S101590017

EDR ID Number

EPA ID Number

violation Notes: operated, and/or maintained properly.

Returned to compliance on 03/27/2017.

Violation Division: Riverside County Department of Env Health

Violation Program: UST Violation Source: CERS,

Site ID: 1223

Site Name: 7-ELEVEN INC. #23520

Violation Date: 03-23-2017

Citation: 23 CCR 16 2636(f)(5) - California Code of Regulations, Title 23,

Chapter 16, Section(s) 2636(f)(5)

Violation Description: "Failure to meet one or more of the following monitoring requirements

in lieu of the requirement to be tightness tested annually: The monitoring system maintains all product piping outside the dispenser to be fail-safe and shut down the pump when a leak is detected. The monitoring system shuts down the pump or stops flow when a leak is

detected in the under dispenser containment (UDC)."

Violation Notes: Returned to compliance on 03/27/2017.
Violation Division: Riverside County Department of Env Health

Violation Program: UST Violation Source: CERS,

Site ID: 1223

Site Name: 7-ELEVEN INC. #23520

Violation Date: 03-23-2017

Citation: HSC 6.95 25508(a)(1) - California Health and Safety Code, Chapter

6.95, Section(s) 25508(a)(1)

Violation Description: Failure to complete and electronically submit hazardous material

inventory information for all reportable hazardous materials on site

at or above reportable quantities.

Violation Notes: Returned to compliance on 10/10/2017.
Violation Division: Riverside County Department of Env Health

Violation Program: HMRRP Violation Source: CERS,

Site ID: 1223

Site Name: 7-ELEVEN INC. #23520

Violation Date: 03-23-2017

Citation: 23 CCR 16 2636(f)(1) - California Code of Regulations, Title 23,

Chapter 16, Section(s) 2636(f)(1)

Violation Description: Failure of the leak detection equipment to have an audible and visual

alarm as required.

Violation Notes: Returned to compliance on 03/27/2017.

Violation Division: Riverside County Department of Env Health

Violation Program: UST Violation Source: UST CERS,

Site ID: 1223

Site Name: 7-ELEVEN INC. #23520

Violation Date: 10-09-2020

Citation: 23 CCR 16 2636(f)(2) - California Code of Regulations, Title 23,

Chapter 16, Section(s) 2636(f)(2)

Violation Description: Failure of the functional line leak detector (LLD) monitoring

pressurized piping to meet one or more of the following requirements: Monitored at least hourly with the capability of detecting a release of 3.0 gallons per hour leak at 10 pounds per square inch and restrict or shut off the flow of product through the piping when a leak is

Distance

Elevation Site Database(s) EPA ID Number

SOUTHLAND CORP. #23520 (Continued)

S101590017

EDR ID Number

detected.

Violation Notes: Returned to compliance on 10/09/2020.
Violation Division: Riverside County Department of Env Health

Violation Program: UST Violation Source: CERS,

Site ID: 1223

Site Name: 7-ELEVEN INC. #23520

Violation Date: 03-30-2016

Citation: 23 CCR 16 2637 - California Code of Regulations, Title 23, Chapter 16,

Section(s) 2637

Violation Description: Failure to comply with one or more of the following: conduct secondary

containment testing, within six months of installation and every 36 months thereafter, conducted in accordance with proper practices,

protocols, or test methods.

Violation Notes: Returned to compliance on 10/10/2017.
Violation Division: Riverside County Department of Env Health

Violation Program: UST Violation Source: CERS,

Site ID: 1223

Site Name: 7-ELEVEN INC. #23520

Violation Date: 03-23-2017

Citation: 23 CCR 16 2641(h) - California Code of Regulations, Title 23, Chapter

16, Section(s) 2641(h)

Violation Description: Failure to have an approved UST Monitoring Plan.

Violation Notes: Returned to compliance on 10/10/2017.
Violation Division: Riverside County Department of Env Health

Violation Program: UST Violation Source: CERS,

Site ID: 1223

Site Name: 7-ELEVEN INC. #23520

Violation Date: 03-23-2017

Citation: 23 CCR 16 2636(f)(1) - California Code of Regulations, Title 23,

Chapter 16, Section(s) 2636(f)(1)

Violation Description: Failure of the double-walled pressurized piping to be continuously

monitored with a system that activates an audible and visual alarm or

stops flow at the dispenser when a leak is detected.

Violation Notes: Returned to compliance on 03/27/2017.
Violation Division: Riverside County Department of Env Health

Violation Program: UST Violation Source: CERS,

Site ID: 1223

Site Name: 7-ELEVEN INC. #23520

Violation Date: 03-23-2017

Citation: HSC 6.95 25508(a)(1) - California Health and Safety Code, Chapter

6.95, Section(s) 25508(a)(1)

Violation Description: Failure to complete and electronically submit a site map with all

required content.

Violation Notes: Returned to compliance on 10/10/2017.
Violation Division: Riverside County Department of Env Health

Violation Program: HMRRP Violation Source: CERS,

Site ID: 1223

Direction Distance

Elevation Site Database(s) EPA ID Number

SOUTHLAND CORP. #23520 (Continued)

S101590017

EDR ID Number

Site Name: 7-ELEVEN INC. #23520

Violation Date: 10-17-2019

Citation: 23 CCR 16 2712 - California Code of Regulations, Title 23, Chapter 16,

Section(s) 2712

Violation Description: Failure to comply with any of the applicable requirements of the

permit issued for the operation of the UST system.

Violation Notes: Returned to compliance on 12/11/2019. Owner Operator failed to comply

with all operating conditions, see specific violation comments #(6,

40, & 41).

Violation Division: Riverside County Department of Env Health

Violation Program: UST Violation Source: CERS,

Site ID: 1223

Site Name: 7-ELEVEN INC. #23520

Violation Date: 03-30-2016

Citation: 23 CCR 16 2636(f)(2) - California Code of Regulations, Title 23,

Chapter 16, Section(s) 2636(f)(2)

Violation Description: Failure of the pressurized piping to meet one or more of the following

requirements: monitored at least hourly with the capability of detecting a release of 3.0 gallons per hour, and will restrict the flow of product through the piping or trigger an alarm when a release

occurs

Violation Notes: Returned to compliance on 03/30/2016. 89 Line Leak Fail.

Violation Division: Riverside County Department of Env Health

Violation Program: UST Violation Source: CERS,

Site ID: 1223

Site Name: 7-ELEVEN INC. #23520

Violation Date: 03-23-2017

Citation: 23 CCR 16 2712(i) - California Code of Regulations, Title 23, Chapter

16, Section(s) 2712(i)

Violation Description: Failure to have a UST Monitoring Plan available on site.

Violation Notes: Returned to compliance on 10/10/2017.
Violation Division: Riverside County Department of Env Health

Violation Program: UST Violation Source: CERS,

Site ID: 1223

Site Name: 7-ELEVEN INC. #23520

Violation Date: 10-17-2019

Citation: 23 CCR 16 2712(i) - California Code of Regulations, Title 23, Chapter

16, Section(s) 2712(i)

Violation Description: Failure to have current UST Monitoring Plan available on site.

Violation Notes: Returned to compliance on 12/11/2019. OBSERVATION: Observed UST

Monitoring Plan on site to be outdated, inaccurate and/or missing information. Monitoring plan is not in the store binder. The Store Lead, logged onto the 7-11 HUB to access their electronic version of CERS. This document was dated 2015 and is now inaccurate, it does not

reflect the current Financial Responsibility, tank installation and

site plan. CORRECTIVE ACTION: Owner/operator shall maintain a current UST Monitoring Plan on site that has been accepted in CERS and make

available for review.

Violation Division: Riverside County Department of Env Health

Violation Program: UST Violation Source: CERS,

Direction Distance

Elevation Site Database(s) EPA ID Number

SOUTHLAND CORP. #23520 (Continued)

S101590017

EDR ID Number

Evaluation:

Eval General Type: Compliance Evaluation Inspection

Eval Date: 03-23-2017

Violations Found: No

Eval Type: Routine done by local agency

Eval Notes: Not reported

Eval Division: Riverside County Department of Env Health

Eval Program: HW Eval Source: CERS,

Eval General Type: Compliance Evaluation Inspection

Eval Date: 04-24-2014

Violations Found: No

Eval Type: Routine done by local agency

Eval Notes: Not reported

Eval Division: Riverside County Department of Env Health

Eval Program: HW Eval Source: CERS,

Eval General Type: Compliance Evaluation Inspection

Eval Date: 10-09-2020 Violations Found: Yes

Eval Type: Routine done by local agency

Eval Notes: Not reported

Eval Division: Riverside County Department of Env Health

Eval Program: UST Eval Source: CERS,

Eval General Type: Other/Unknown Eval Date: 10-10-2017

Violations Found: No

Eval Type: Other, not routine, done by local agency

Eval Notes: Not reported

Eval Division: Riverside County Department of Env Health

Eval Program: HMRRP Eval Source: CERS,

Eval General Type: Compliance Evaluation Inspection

Eval Date: 03-23-2017

Violations Found: No

Eval Type: Routine done by local agency

Eval Notes: Not reported

Eval Division: Riverside County Department of Env Health

Eval Program: UST Eval Source: CERS,

Eval General Type: Compliance Evaluation Inspection

Eval Date: 03-30-2016 Violations Found: Yes

Eval Type: Routine done by local agency

Eval Notes: Annual CMD

Eval Division: Riverside County Department of Env Health

Eval Program: UST Eval Source: CERS,

Eval General Type: Compliance Evaluation Inspection

Eval Date: 04-24-2014

Direction Distance

Elevation Site Database(s) EPA ID Number

SOUTHLAND CORP. #23520 (Continued)

S101590017

EDR ID Number

Violations Found: No

Eval Type: Routine done by local agency

Eval Notes: Not reported

Eval Division: Riverside County Department of Env Health

Eval Program: HMRRP Eval Source: CERS,

Eval General Type: Compliance Evaluation Inspection

Eval Date: 10-09-2020

Violations Found: No

Eval Type: Routine done by local agency

Eval Notes: Not reported

Eval Division: Riverside County Department of Env Health

Eval Program: HW Eval Source: CERS,

Eval General Type: Compliance Evaluation Inspection

Eval Date: 10-17-2019

Violations Found: Yes

Eval Type: Routine done by local agency

Eval Notes: Annual Monitoring Certification performed today Tankology on-site to

conduct testing

Eval Division: Riverside County Department of Env Health

Eval Program: UST Eval Source: CERS,

Eval General Type: Compliance Evaluation Inspection

Eval Date: 10-19-2021

Violations Found: No

Eval Type: Routine done by local agency

Eval Notes: Annual monitoring certification performed by Tanknology, Steven Lantz,

ICC Technician #8358929, expires 5-10-23 Routine UST inspection performed by Heidi Barrios, REHS NOTE: Vent box interstitual space is monitored with the Diesel Vent, S13. Observed slight liquid in the 87 Fill sump. Liquid was removed by the technician at the time of this

inspection.

Eval Division: Riverside County Department of Env Health

Eval Program: UST Eval Source: CERS,

Eval General Type: Compliance Evaluation Inspection

Eval Date: 10-30-2017 Violations Found: No

Eval Type: Routine done by local agency

Eval Notes: Not reported

Eval Division: Riverside County Department of Env Health

Eval Program: UST Eval Source: CERS,

Eval General Type: Compliance Evaluation Inspection

Eval Date: 03-23-2017 Violations Found: Yes

Eval Type: Routine done by local agency

Eval Notes: Not reported

Eval Division: Riverside County Department of Env Health

Eval Program: HMRRP
Eval Source: CERS,

MAP FINDINGS Map ID

Direction Distance

Elevation Site Database(s) **EPA ID Number**

SOUTHLAND CORP. #23520 (Continued)

S101590017

EDR ID Number

Eval General Type: Other/Unknown 03-23-2017 Eval Date: Violations Found:

Yes

Other, not routine, done by local agency Eval Type:

Eval Notes: Not reported

Eval Division: Riverside County Department of Env Health

Eval Program: UST Eval Source: CERS,

Eval General Type: Other/Unknown Eval Date: 04-13-2021

Violations Found: No

Eval Type: Other, not routine, done by local agency

Eval Notes: Reinspection following original inspection on 10/2020. Violation was

> observed to be corrected at the time of re inspection. Note: No signature captured due to COVID. Report reviewed with Fayyaz Khan

Franchise Owner.

Riverside County Department of Env Health **Eval Division:**

Eval Program: **HMRRP** Eval Source: CERS,

Eval General Type: Compliance Evaluation Inspection

Eval Date: 04-16-2015

Violations Found: No

Eval Type: Routine done by local agency

Not reported **Eval Notes:**

Eval Division: Riverside County Department of Env Health

Eval Program: UST **Eval Source:** CERS,

Compliance Evaluation Inspection Eval General Type:

Eval Date: 04-24-2014

Violations Found:

Eval Type: Routine done by local agency

Not reported Eval Notes:

Eval Division: Riverside County Department of Env Health

Eval Program: UST **Eval Source:** CERS,

Other/Unknown Eval General Type: Eval Date: 10-10-2017

Violations Found:

Eval Type: Other, not routine, done by local agency

Eval Notes: Not reported

Eval Division: Riverside County Department of Env Health

Eval Program: UST **Eval Source:** CERS,

Eval General Type: Other/Unknown Eval Date: 03-27-2017

Violations Found: No

Eval Type: Other, not routine, done by local agency

Eval Notes: Not reported

Eval Division: Riverside County Department of Env Health

Eval Program: UST **Eval Source:** CERS.

Direction Distance

Elevation Site Database(s) EPA ID Number

SOUTHLAND CORP. #23520 (Continued)

S101590017

EDR ID Number

Eval General Type: Compliance Evaluation Inspection

Eval Date: 10-09-2020

Violations Found: Yes

Eval Type: Routine done by local agency

Eval Notes: Not reported

Eval Division: Riverside County Department of Env Health

Eval Program: HMRRP Eval Source: CERS,

Eval General Type: Compliance Evaluation Inspection

Eval Date: 10-23-2018

Violations Found: No

Eval Type: Routine done by local agency

Eval Notes: Not reported

Eval Division: Riverside County Department of Env Health

Eval Program: UST Eval Source: CERS,

Enforcement Action:

Site ID: 1223

 Site Name:
 7-ELEVEN INC. #23520

 Site Address:
 23021 SUNNYMEAD

 Site City:
 MORENO VALLEY

 Site Zip:
 92553

 Enf Action Date:
 03-30-2016

Enf Action Type: Notice of Violation (Unified Program)

Enf Action Description: Notice of Violation Issued by the Inspector at the Time of Inspection

Enf Action Notes: Not reported

Enf Action Division: Riverside County Department of Env Health

Enf Action Program: UST Enf Action Source: CERS,

Affiliation:

Affiliation Type Desc: Facility Mailing Address
Entity Name: Mailing Address
Entity Title: Not reported

Affiliation Address: P.O. BOX 711 ATTN: ENVIRONMENTAL DEPARTMENT

Affiliation City:

Affiliation State:

Affiliation Country:

Affiliation Zio:

Affiliation Zip: 75221
Affiliation Phone: ,

Affiliation Type Desc: UST Tank Operator Entity Name: Ijaz A Khan Entity Title: Not reported

Affiliation Address: P.O. BOX 711 ATTN: GASOLINE COMPLIANCE, LOC 148

Affiliation City: DALLAS
Affiliation State: TX
Affiliation Country: United States
Affiliation Zip: 75221
Affiliation Phone: (951) 242-7474,

Affiliation Type Desc: CUPA District

Entity Name: Riverside Cnty Env Health

Entity Title: Not reported

Direction Distance

Elevation Site Database(s) EPA ID Number

SOUTHLAND CORP. #23520 (Continued)

S101590017

EDR ID Number

Affiliation Address: 4065 County Circle Drive, Room 104

Affiliation City: Riverside
Affiliation State: CA
Affiliation Country: Not reported
Affiliation Zip: 92503

Affiliation Phone: (951) 358-5055,

Affiliation Type Desc: Environmental Contact
Entity Name: JAMIL HERSHEWE
Entity Title: Not reported

Affiliation Address: P.O. BOX 711 ATTN: ENVIRONMENTAL DEPARTMENT

Affiliation City:

Affiliation State:

Affiliation Country:

Affiliation Zip:

Affiliation Phone:

Affiliation Phone:

DALLAS

TX

Not reported

75221

Affiliation Type Desc: Document Preparer

Entity Name: BELSHIRE ENVIRONMENTAL SERVICES, INC.

Entity Title: Not reported
Affiliation Address: Not reported
Affiliation City: Not reported
Affiliation State: Not reported
Affiliation Country: Not reported
Affiliation Zip: Not reported

Affiliation Phone:

Affiliation Type Desc: Parent Corporation 7-ELEVEN INC. **Entity Name:** Entity Title: Not reported Affiliation Address: Not reported Affiliation City: Not reported Affiliation State: Not reported Affiliation Country: Not reported Not reported Affiliation Zip:

Affiliation Phone: ,

Affiliation Type Desc: UST Permit Applicant Entity Name: STEPHEN BOYD

Entity Title: REGIONAL GASOLINE ENVIRONMENTAL COMPLIANCE MANAGER

Affiliation Address: Not reported
Affiliation City: Not reported
Affiliation State: Not reported
Affiliation Country: Not reported
Affiliation Zip: Not reported
Affiliation Phone: (714) 771-5484,

Affiliation Type Desc: UST Property Owner Name

Entity Name: 7-ELEVEN, INC. EMPLOYEES' TRUST

Entity Title: Not reported

Affiliation Address: 515 S FLOWER STREET SUITE 2700

Affiliation City: LOS ANGELES

Affiliation State: CA

Affiliation Country: United States
Affiliation Zip: 90071

Affiliation Phone: (800) 828-0711,

MAP FINDINGS Map ID

Direction Distance

EDR ID Number Elevation Site Database(s) **EPA ID Number**

SOUTHLAND CORP. #23520 (Continued)

S101590017

Affiliation Type Desc: **UST Tank Owner** 7-ELEVEN INC. **Entity Name:** Entity Title: Not reported

Affiliation Address: P.O. BOX 711 ATTN: GASOLINE COMPLIANCE, LOC 148

Affiliation City: **DALLAS** Affiliation State: TX

Affiliation Country: **United States** Affiliation Zip: 75221

Affiliation Phone: (800) 828-0711,

Affiliation Type Desc: Identification Signer Entity Name: STEPHEN BOYD

Entity Title: Regional Environmental Compliance Manager

Affiliation Address: Not reported Affiliation City: Not reported Not reported Affiliation State: Affiliation Country: Not reported Affiliation Zip: Not reported

Affiliation Phone:

Legal Owner Affiliation Type Desc: 7-ELEVEN, INC. Entity Name: **Entity Title:** Not reported

Affiliation Address: P.O. BOX 711 ATTN: ENVIRONMENTAL DEPARTMENT

Affiliation City: **DALLAS** Affiliation State: TX Affiliation Country: **United States** Affiliation Zip: 75221 Affiliation Phone: (800) 828-0711,

Affiliation Type Desc: Operator Entity Name: 7-ELEVEN, INC. **Entity Title:** Not reported Affiliation Address: Not reported Not reported Affiliation City: Affiliation State: Not reported

Affiliation Country: Not reported Affiliation Zip: Not reported (951) 242-7474, Affiliation Phone:

Affiliation Type Desc: Property Owner

Entity Name: 7-ELEVEN, INC. EMPLOYEES' TRUST

Entity Title: Not reported

Affiliation Address: 515 S FLOWER STREET, SUITE 2700

Affiliation City: LOS ANGELES

Affiliation State: CA

Affiliation Country: **United States** Affiliation Zip: 90071

(800) 828-0711, Affiliation Phone:

HWTS:

7-ELEVEN STORE 23520 Name: Address: 23021 SUNNYMEAD

Address 2: Not reported

City,State,Zip: MORENO VALLEY, CA 92553

CAD981464712 EPA ID:

MAP FINDINGS Map ID

Direction Distance

EDR ID Number Elevation Site Database(s) **EPA ID Number**

SOUTHLAND CORP. #23520 (Continued)

S101590017

Inactive Date: Not reported Create Date: 04/10/1987 Last Act Date: Not reported Mailing Name: Not reported Mailing Address: PO BOX 711 Mailing Address 2: Not reported Mailing City, State, Zip: **DALLAS, TX 75221** Owner Name: 7-ELEVEN INC. Owner Address: PO BOX 711 Owner Address 2: Not reported Owner City, State, Zip: **DALLAS, TX 75221** Contact Name: JENNIFER DART Contact Address: 1722 ROUTH STREET

Contact Address 2: Not reported City, State, Zip: **DALLAS, TX 75201**

Facility Status: Active Facility Type: PERMANENT Category: STATE Latitude: 33.93909 -117.22599 Longitude:

NAICS:

EPA ID: CAD981464712

Create Date: 2002-03-14 16:36:26.000

NAICS Code: 44719

NAICS Description: Other Gasoline Stations Issued EPA ID Date: 1987-04-10 00:00:00 Inactive Date: Not reported

Facility Name: 7-ELEVEN STORE 23520

Facility Address: 23021 SUNNYMEAD Facility Address 2: Not reported Facility City: SUNNYMEAD Facility County: Not reported

Facility State: CA

923880000 Facility Zip:

UST U004349748 **SEVEN ELEVEN #23520(2111)**

C40 SW 23021 SUNNYMEAD BLVD 1/8-1/4 **MORENO VALLEY, CA 92553**

0.151 mi.

798 ft. Site 15 of 15 in cluster C

UST: Relative: Lower

Name: SEVEN ELEVEN #23520(2111) Address: 23021 SUNNYMEAD BLVD Actual: City,State,Zip: MORENO VALLEY, CA 92553 1648 ft.

Facility ID: 677

Permitting Agency: RIVERSIDE COUNTY

CERSID: Not reported Latitude: 33.9404873 -117.2596324 Longitude:

N/A

Direction Distance

Distance EDR ID Number
Database(s) EPA ID Number

D41 O'REILLY AUTO PARTS STORE 4773 RCRA NonGen / NLR 1024847715
SE 23334 SUNNYMEAD BLVD STE 717D3 CAL000402838

SE 23334 SUNNYMEAD BLVD STE 717D3 1/8-1/4 MORENO VALLEY, CA 92553

0.171 mi.

905 ft. Site 3 of 4 in cluster D

Relative: RCRA NonGen / NLR:
Lower Date Form Received by Agency: 20141211

Actual: Handler Name: O'REILLY AUTO PARTS STORE 4773

1643 ft. Handler Address: 23334 SUNNYMEAD BLVD STE 717D3

Handler City, State, Zip: MORENO VALLEY, CA 92553-5227

EPA ID: CAL000402838
Contact Name: JOHN BOUNDS

Contact Address: 233 S. PATTERSON AVE. Contact City, State, Zip: SPRINGFIELD, MO 65802

 Contact Telephone:
 417-520-4589

 Contact Fax:
 417-874-7102

Contact Email: JBOUNDS2@OREILLYAUTO.COM

Contact Title: Not reported EPA Region: 09

Land Type: Not reported

Federal Waste Generator Description: Not a generator, verified

Non-Notifier:

Biennial Report Cycle:

Accessibility:

Active Site Indicator:

State District Owner:

State District:

Not reported

Handler Activities

Not reported

Not reported

Not reported

Mailing Address: 233 S PATTERSON

Mailing City, State, Zip: SPRINGFIELD, MO 65802-0000
Owner Name: O'REILLY AUTO PARTS

Owner Type: Other

Operator Name: JOHN BOUNDS

Operator Type: Other Short-Term Generator Activity: No Importer Activity: No Mixed Waste Generator: No Transporter Activity: No Transfer Facility Activity: No Recycler Activity with Storage: No Small Quantity On-Site Burner Exemption: No Smelting Melting and Refining Furnace Exemption: No **Underground Injection Control:** No Off-Site Waste Receipt: No Universal Waste Indicator: Yes Universal Waste Destination Facility: Yes Federal Universal Waste: No

Active Site Fed-Reg Treatment Storage and Disposal Facility:
Active Site Converter Treatment storage and Disposal Facility:
Active Site State-Reg Treatment Storage and Disposal Facility:
Not reported
Not reported

Active Site State-Reg Handler:

Federal Facility Indicator: Not reported

Hazardous Secondary Material Indicator: N

Sub-Part K Indicator: Not reported

Commercial TSD Indicator: No

Treatment Storage and Disposal Type:

2018 GPRA Permit Baseline:

2018 GPRA Renewals Baseline:

Not on the Baseline

Permit Renewals Workload Universe:

Not reported

Not reported

Distance EDR ID Number
Elevation Site EDR ID Number
Database(s) EPA ID Number

O'REILLY AUTO PARTS STORE 4773 (Continued)

1024847715

Permit Workload Universe:

Permit Progress Universe:

Post-Closure Workload Universe:

Closure Workload Universe:

Not reported
Not reported
Not reported

202 GPRA Corrective Action Baseline:

Corrective Action Workload Universe:

No Subject to Corrective Action Universe:

No Non-TSDFs Where RCRA CA has Been Imposed Universe:

TSDFs Potentially Subject to CA Under 3004 (u)/(v) Universe:

No TSDFs Only Subject to CA under Discretionary Auth Universe:

No

Corrective Action Priority Ranking: No NCAPS ranking

Environmental Control Indicator:

Institutional Control Indicator:

Human Exposure Controls Indicator:

Groundwater Controls Indicator:

N/A

Operating TCPE Universe

Operating TSDF Universe:

Full Enforcement Universe:

Not reported

Not reported

Significant Non-Complier Universe: No Unaddressed Significant Non-Complier Universe: No Addressed Significant Non-Complier Universe: No Significant Non-Complier With a Compliance Schedule Universe: No

Financial Assurance Required: Not reported Handler Date of Last Change: 20180906 Recognized Trader-Importer: No Recognized Trader-Exporter: No Importer of Spent Lead Acid Batteries: No Exporter of Spent Lead Acid Batteries: No Recycler Activity Without Storage: No Manifest Broker: No Sub-Part P Indicator: No

Handler - Owner Operator:

Owner/Operator Indicator: Owner

Owner/Operator Name: O'REILLY AUTO PARTS

Legal Status: Other

Date Became Current: Not reported

Date Ended Current: Not reported

Owner/Operator Address: 233 S PATTERSON

Owner/Operator City, State, Zip: SPRINGFIELD, MO 65802-0000

Owner/Operator Telephone: 417-862-3333
Owner/Operator Telephone Ext: Not reported
Owner/Operator Fax: Not reported
Owner/Operator Email: Not reported

Owner/Operator Indicator: Operator
Owner/Operator Name: JOHN BOUNDS

Legal Status:OtherDate Became Current:Not reportedDate Ended Current:Not reported

Owner/Operator Address: 233 S. PATTERSON AVE. Owner/Operator City, State, Zip: SPRINGFIELD, MO 65802

Owner/Operator Telephone: 417-520-4589
Owner/Operator Telephone Ext: Not reported
Owner/Operator Fax: Not reported
Owner/Operator Email: Not reported

MAP FINDINGS Map ID

Direction Distance

EDR ID Number Elevation Site Database(s) **EPA ID Number**

O'REILLY AUTO PARTS STORE 4773 (Continued)

1024847715

Historic Generators:

20141211 Receive Date: O'REILLY AUTO PARTS STORE 4773 Handler Name:

Federal Waste Generator Description: Not a generator, verified

State District Owner: Not reported

Large Quantity Handler of Universal Waste: No Recognized Trader Importer: No Recognized Trader Exporter: No Spent Lead Acid Battery Importer: No Spent Lead Acid Battery Exporter: No Current Record: Yes

Non Storage Recycler Activity: Not reported Electronic Manifest Broker: Not reported

List of NAICS Codes and Descriptions:

NAICS Code: 44131

NAICS Description: **AUTOMOTIVE PARTS AND ACCESSORIES STORES**

Facility Has Received Notices of Violations:

No Violations Found Violations:

Evaluation Action Summary:

Evaluations: No Evaluations Found

D42 O'REILLY AUTO PARTS #4773 CERS HAZ WASTE \$121019388 SE 23334 SUNNYMEAD BLVD **HAZNET** N/A 1/8-1/4 **MORENO VALLEY, CA 92553 CERS HWTS**

0.171 mi.

905 ft. Site 4 of 4 in cluster D **CERS HAZ WASTE:** Relative:

Lower O'REILLY AUTO PARTS #4773 Name: Address: 23334 SUNNYMEAD BLVD Actual: 1643 ft. City, State, Zip: MORENO VALLEY, CA 92553

> Site ID: 139146 CERS ID: 10471552

Hazardous Waste Generator **CERS** Description:

HAZNET:

O'REILLY AUTO PARTS STORE 4773 Name: Address: 23334 SUNNYMEAD BLVD STE 717D3

Address 2: Not reported City,State,Zip: MORENO VALLEY, CA 65802

Contact: JOHN BOUNDS Telephone: 4175204589 Mailing Name: Not reported

Mailing Address: 233 S PATTERSON

Year: 2019

Gepaid: CAL000402838 TSD EPA ID: NED981723513

CA Waste Code: 223 - Unspecified oil-containing waste

Disposal Method: H040 - Incineration--Thermal Destruction Other Than Use As A Fuel

Tons: 0.02500

Direction Distance

Elevation Site Database(s) EPA ID Number

O'REILLY AUTO PARTS #4773 (Continued)

S121019388

EDR ID Number

Year: 2019

 Gepaid:
 CAL000402838

 TSD EPA ID:
 UTD981552177

CA Waste Code: 343 - Unspecified organic liquid mixture

Disposal Method: H040 - Incineration--Thermal Destruction Other Than Use As A Fuel

Tons: 0.02500

Year: 2019

 Gepaid:
 CAL000402838

 TSD EPA ID:
 CAD044429835

CA Waste Code: 181 - Other inorganic solid waste

Disposal Method: H141 - Storage, Bulking, And/Or Transfer Off Site--No

Treatment/Reovery (H010-H129) Or (H131-H135)

Tons: 0.25000

Year: 2019

 Gepaid:
 CAL000402838

 TSD EPA ID:
 CAD008364432

CA Waste Code: 214 - Unspecified solvent mixture

Disposal Method: H141 - Storage, Bulking, And/Or Transfer Off Site--No

Treatment/Reovery (H010-H129) Or (H131-H135)

Tons: 0.00600

Year: 2019

Gepaid: CAL000402838
TSD EPA ID: AZR000003681

CA Waste Code: 223 - Unspecified oil-containing waste

Disposal Method: H039 - Other Recovery Of Reclamation For Reuse Including Acid

Regeneration, Organics Recovery Ect

Tons: 0.07500

Year: 2019

 Gepaid:
 CAL000402838

 TSD EPA ID:
 UTD981552177

CA Waste Code: 272 - Polymeric resin waste

Disposal Method: H040 - Incineration--Thermal Destruction Other Than Use As A Fuel

Tons: 0.01250

Year: 2019

 Gepaid:
 CAL000402838

 TSD EPA ID:
 CAD008364432

CA Waste Code: 791 - Liquids with pH <= 2

Disposal Method: H141 - Storage, Bulking, And/Or Transfer Off Site--No

Treatment/Reovery (H010-H129) Or (H131-H135)

Tons: 0.00500

Year: 2018

 Gepaid:
 CAL000402838

 TSD EPA ID:
 NED981723513

CA Waste Code: 223 - Unspecified oil-containing waste

Disposal Method: H040 - Incineration--Thermal Destruction Other Than Use As A Fuel

Tons: 0.07750

Year: 2018

Gepaid: CAL000402838 TSD EPA ID: UTD981552177

CA Waste Code: 343 - Unspecified organic liquid mixture

Direction Distance

Elevation Site Database(s) EPA ID Number

O'REILLY AUTO PARTS #4773 (Continued)

S121019388

EDR ID Number

Disposal Method: H040 - Incineration--Thermal Destruction Other Than Use As A Fuel

Tons: 0.01000

Year: 2018

 Gepaid:
 CAL000402838

 TSD EPA ID:
 UTD991301748

CA Waste Code: 181 - Other inorganic solid waste

Disposal Method: H132 - Landfill Or Surface Impoundment That Will Be Closed As

Landfill(To Include On-Site Treatment And/Or Stabilization)

Tons: 0.12500

<u>Click this hyperlink</u> while viewing on your computer to access 6 additional CA HAZNET: record(s) in the EDR Site Report.

Additional Info:

Year: 2017

Gen EPA ID: CAL000402838

Shipment Date: 20171109

Creation Date: 10/5/2018 18:30:14

 Receipt Date:
 20171120

 Manifest ID:
 006297375SKS

 Trans EPA ID:
 TXR000081205

Trans Name: SAFETY-KLEEN SYSTEMS INC

Trans 2 EPA ID: MAD039322250

Trans 2 Name: CLEAN HARBORS ENVIRONMENTAL SVC INC

TSDF EPA ID: UTD991301748

Trans Name: CLEAN HARBORS GRASSY MOUNTAIN

TSDF Alt EPA ID: Not reported TSDF Alt Name: Not reported

Waste Code Description: 181 - Other inorganic solid waste Organics

RCRA Code: Not reported

Meth Code: H132 - Landfill Or Surface Impoundment That Will Be Closed As

Landfill(To Include On-Site Treatment And/Or Stabilization)

Quantity Tons: 0.075
Waste Quantity: 150
Quantity Unit: P

Additional Code 1: Not reported Additional Code 2: Not reported Additional Code 3: Not reported Additional Code 4: Not reported Additional Code 5: Not reported

Shipment Date: 20170908

Creation Date: 10/9/2018 18:30:56

 Receipt Date:
 20170922

 Manifest ID:
 006246173SKS

 Trans EPA ID:
 TXR000081205

Trans Name: SAFETY-KLEEN SYSTEMS INC

Trans 2 EPA ID: MAD039322250

Trans 2 Name: CLEAN HARBORS ENVIRONMENTAL SVC INC

TSDF EPA ID: UTD981552177

Trans Name: CLEAN HARBORS ARAGONITE LLC

TSDF Alt EPA ID: Not reported TSDF Alt Name: Not reported

Waste Code Description: 343 - Unspecified organic liquid mixture

MAP FINDINGS Map ID

Direction Distance

EDR ID Number Elevation Site Database(s) **EPA ID Number**

O'REILLY AUTO PARTS #4773 (Continued)

S121019388

RCRA Code: D027

Meth Code: H040 - Incineration--Thermal Destruction Other Than Use As A Fuel

Quantity Tons: 0.005 Waste Quantity: 10 Quantity Unit: Р Additional Code 1: D018 Additional Code 2: D007 Additional Code 3: D005 Additional Code 4: D001 Additional Code 5: Not reported

Shipment Date: 20170804

Creation Date: 6/13/2018 18:31:35

Receipt Date: 20170822 Manifest ID: 006129039SKS TXR000081205 Trans EPA ID:

Trans Name: SAFETY-KLEEN SYSTEMS INC

Trans 2 EPA ID: MAD039322250

Trans 2 Name: CLEAN HARBORS ENVIRONMENTAL SVC INC

TSDF EPA ID: CAD980675276

Trans Name: **CLEAN HARBORS OF BUTTONWILLOW**

TSDF Alt EPA ID: Not reported TSDF Alt Name: Not reported

Waste Code Description: 181 - Other inorganic solid waste Organics

RCRA Code: Not reported

H132 - Landfill Or Surface Impoundment That Will Be Closed As Meth Code:

Landfill(To Include On-Site Treatment And/Or Stabilization)

Quantity Tons: 0.1 200 Waste Quantity: Quantity Unit:

Additional Code 1: Not reported Additional Code 2: Not reported Additional Code 3: Not reported Additional Code 4: Not reported Additional Code 5: Not reported

Shipment Date: 20170302

Creation Date: 5/11/2018 18:34:02 20170320

Receipt Date: Manifest ID: 005887953SKS Trans EPA ID: TXR000081205

Trans Name: SAFETY-KLEEN SYSTEMS INC

Trans 2 EPA ID: MAD039322250 Trans 2 Name: **CLEAN HARBORS** TSDF EPA ID: UTD981552177

CLEAN HARBORS ARAGONITE LLC Trans Name:

TSDF Alt EPA ID: Not reported TSDF Alt Name: Not reported

Waste Code Description: 343 - Unspecified organic liquid mixture

RCRA Code: D027

Meth Code: H040 - Incineration--Thermal Destruction Other Than Use As A Fuel

Quantity Tons: 0.0075 Waste Quantity: 15 Quantity Unit: Additional Code 1: D018 Additional Code 2: D007 Additional Code 3: D005

Direction Distance

Elevation Site Database(s) EPA ID Number

O'REILLY AUTO PARTS #4773 (Continued)

S121019388

EDR ID Number

Additional Code 4: D001
Additional Code 5: Not reported

Shipment Date: 20170302

 Creation Date:
 5/11/2018 18:34:02

 Receipt Date:
 20170328

 Manifest ID:
 005234392SKS

 Trans EPA ID:
 TXR000081205

Trans Name: SAFETY-KLEEN SYSTEMS INC

 Trans 2 EPA ID:
 MAD039322250

 Trans 2 Name:
 CLEAN HARBORS

 TSDF EPA ID:
 UTD991301748

Trans Name: CLEAN HARBORS GRASSY MOUNTAIN LLC

TSDF Alt EPA ID: Not reported TSDF Alt Name: Not reported

Waste Code Description: 352 - Other organic solids

RCRA Code: Not reported

Meth Code: H132 - Landfill Or Surface Impoundment That Will Be Closed As

Landfill(To Include On-Site Treatment And/Or Stabilization)

Quantity Tons:0.03Waste Quantity:60Quantity Unit:P

Additional Code 1:

Additional Code 2:

Additional Code 3:

Additional Code 4:

Additional Code 4:

Additional Code 5:

Not reported

Not reported

CERS:

Name: O'REILLY AUTO PARTS #4773
Address: 23334 SUNNYMEAD BLVD
City,State,Zip: MORENO VALLEY, CA 92553

Site ID: 139146 CERS ID: 10471552

CERS Description: Chemical Storage Facilities

Violations:

Site ID: 139146

Site Name: O'Reilly Auto Parts #4773

Violation Date: 06-24-2020 Citation: Un-Specified

Violation Description: Business Plan Program - Operations/Maintenance - General Local

Ordinance

Violation Notes: Returned to compliance on 07/16/2020. OBSERVATION: Observed all fire

extinguishers expired with a date of 5/10/2020. CORRECTIVE ACTION: Owner/operator shall properly maintain all emergency equipment.

Violation Division: Riverside County Department of Env Health

Violation Program: HMRRP Violation Source: CERS,

Site ID: 139146

Site Name: O'Reilly Auto Parts #4773

Violation Date: 06-24-2020

Citation: 40 CFR 1 265.33 - U.S. Code of Federal Regulations, Title 40, Chapter

1, Section(s) 265.33

Violation Description: Failure to test and maintain as necessary all facility communications

or alarm systems, fire protection equipment, spill control equipment,

Direction

Elevation Site Database(s) EPA ID Number

O'REILLY AUTO PARTS #4773 (Continued)

S121019388

EDR ID Number

and decontamination equipment to assure its proper operation in time

of emergency.

Violation Notes: Returned to compliance on 07/16/2020. OBSERVATION: Observed all fire

extinguisher not properly maintained. Fire extinguisher show date of 5/10/2019. CORRECTIVE ACTION: Owner/operator shall properly test and

maintain all emergency equipment.

Violation Division: Riverside County Department of Env Health

Violation Program: HW
Violation Source: CERS,

Evaluation:

Eval General Type: Compliance Evaluation Inspection

Eval Date: 04-28-2016

Violations Found: No

Eval Type: Routine done by local agency

Eval Notes: Not reported

Eval Division: Riverside County Department of Env Health

Eval Program: HMRRP Eval Source: CERS,

Eval General Type: Compliance Evaluation Inspection

Eval Date: 06-24-2020 Violations Found: Yes

Eval Type: Routine done by local agency
Eval Notes: Facility is a retail auto parts store.

Eval Division: Riverside County Department of Env Health

Eval Program: HMRRP Eval Source: CERS,

Eval General Type: Compliance Evaluation Inspection

Eval Date: 04-28-2016

Violations Found: No

Eval Type: Routine done by local agency

Eval Notes: Not reported

Eval Division: Riverside County Department of Env Health

Eval Program: HW Eval Source: CERS,

Eval General Type: Compliance Evaluation Inspection

Eval Date: 06-24-2020 Violations Found: Yes

Eval Type: Routine done by local agency

Eval Notes: Facility is an retail auto parts store. Hazardous waste on site: spent

lead acid batteries, various retail hazardous waste, contaminated absorbent material, used oil filters, waste antifreeze and waste oil.

Eval Division: Riverside County Department of Env Health

Eval Program: HW Eval Source: CERS,

Coordinates:

Site ID: 139146

Facility Name: O'Reilly Auto Parts #4773

Env Int Type Code: HWG
Program ID: 10471552
Coord Name: Not reported

Ref Point Type Desc: Center of a facility or station.,

Direction Distance

Elevation Site Database(s) EPA ID Number

O'REILLY AUTO PARTS #4773 (Continued)

S121019388

EDR ID Number

Latitude: 33.938900 Longitude: -117.252680

Affiliation:

Affiliation Type Desc: Identification Signer

Entity Name: Kristian Babick, Agent for O'Reilly Auto Enterprises, L.L.C.

Entity Title: Regulatory Compliance Coordinator, Verisk 3E

Affiliation Address: Not reported
Affiliation City: Not reported
Affiliation State: Not reported
Affiliation Country: Not reported
Affiliation Zip: Not reported

Affiliation Phone: ,

Affiliation Type Desc: Legal Owner

Entity Name: O'Reilly Auto Enterprises, L.L.C.

Entity Title: Not reported

Affiliation Address: 233 S Patterson Ave

Affiliation City: Springfield
Affiliation State: MO

Affiliation Country: United States
Affiliation Zip: 65802

Affiliation Phone: (417) 862-3333,

Affiliation Type Desc: Document Preparer

Entity Name: Kristian Babick, Agent for O'Reilly Auto Enterprises, L.L.C.

Entity Title: Not reported
Affiliation Address: Not reported
Affiliation City: Not reported
Affiliation State: Not reported
Affiliation Country: Not reported
Affiliation Zip: Not reported

Affiliation Phone:

Affiliation Type Desc: Facility Mailing Address
Entity Name: Mailing Address
Entity Title: Not reported

Affiliation Address: Verisk 3E, Reg Dept./O'Reilly Auto Parts, 3207 Grey Hawk Ct, Ste 200

Affiliation City: Carlsbad
Affiliation State: CA
Affiliation Country: Not reported
Affiliation Zip: 92010
Affiliation Phone:

Affiliation Type Desc: Operator

Entity Name: O'Reilly Auto Enterprises, L.L.C.

Entity Title: Not reported
Affiliation Address: Not reported
Affiliation City: Not reported
Affiliation State: Not reported
Affiliation Country: Not reported
Affiliation Zip: Not reported
Affiliation Phone: (417) 862-3333,

Affiliation Type Desc: CUPA District

Entity Name: Riverside Cnty Env Health

Entity Title: Not reported

Direction Distance

Elevation Site Database(s) EPA ID Number

O'REILLY AUTO PARTS #4773 (Continued)

S121019388

EDR ID Number

Affiliation Address: 4065 County Circle Drive, Room 104

Affiliation City: Riverside Affiliation State: CA

Affiliation Country: Not reported
Affiliation Zip: 92503
Affiliation Phone: (951) 358-5055,

Affiliation Type Desc: Environmental Contact

Entity Name: Verisk 3E, Regulatory Department/O'Reilly Auto Parts

Entity Title: Not reported

Affiliation Address: 3207 Grey Hawk Ct., Ste. 200

Affiliation City: Carlsbad
Affiliation State: CA
Affiliation Country: Not reported
Affiliation Zip: 92010

Affiliation Zip: 920 Affiliation Phone: ,

Parent Corporation Affiliation Type Desc: Entity Name: O'Reilly Auto Parts Entity Title: Not reported Affiliation Address: Not reported Affiliation City: Not reported Affiliation State: Not reported Affiliation Country: Not reported Not reported Affiliation Zip:

Affiliation Phone:

HWTS:

Name: O'REILLY AUTO PARTS STORE 4773 Address: 23334 SUNNYMEAD BLVD STE 717D3

Address 2: Not reported

City, State, Zip: MORENO VALLEY, CA 92553

EPA ID: CAL000402838
Inactive Date: Not reported
Create Date: 12/11/2014
Last Act Date: Not reported
Mailing Name: Not reported
Mailing Address: 233 S PATTERSON

Mailing Address 2: Not reported

Mailing City, State, Zip:SPRINGFIELD, MO 658020000Owner Name:O'REILLY AUTO PARTSOwner Address:233 S PATTERSON

Owner Address 2: Not reported

Owner City, State, Zip: SPRINGFIELD, MO 658020000

Contact Name: JOHN BOUNDS

Contact Address: 233 S. PATTERSON AVE.

Contact Address 2: Not reported

City, State, Zip: SPRINGFIELD, MO 65802

Facility Status: Active
Facility Type: PERMANENT
Category: STATE
Latitude: 33.93899833
Longitude: -117.2548771

NAICS:

EPA ID: CAL000402838

Direction Distance

Distance Elevation Site EDR ID Number

EDR ID Number

EPA ID Number

O'REILLY AUTO PARTS #4773 (Continued)

S121019388

Create Date: 2014-12-11 10:20:47.417

NAICS Code: 44131

NAICS Description: Automotive Parts and Accessories Stores

Issued EPA ID Date: 2014-12-11 10:20:47.39700

Inactive Date: Not reported

Facility Name: O'REILLY AUTO PARTS STORE 4773
Facility Address: 23334 SUNNYMEAD BLVD STE 717D3

Facility Address 2: Not reported
Facility City: MORENO VALLEY
Facility County: Not reported

Facility State: CA

Facility Zip: 925535227

E43 RAINFRESH CLEANERS DRYCLEANERS S121696502
WNW 12220 PIGEON PASS RD #C DRYCLEANERS N/A

1/8-1/4 MORENO VALLEY, CA 92557

0.178 mi.

939 ft. Site 3 of 8 in cluster E

Relative: DRYCLEAN SOUTH COAST:

 Higher
 Name:
 RAINFRESH CLEANERS

 Actual:
 Address:
 12220 PIGEON PASS RD #C

 1681 ft.
 City,State,Zip:
 MORENO VALLEY, CA 92557

Facility ID: 165235
Application Number: 514214
Permit Number: G10375
Status: A

Representative Name: ALFONZO PATINO Representative Telephone: 951 4548089 Permit Status: INACTIVE BCAT Number: 000603

BCAT Description: DRY CLEANING, DRY-TO-DRY NV, W/SIC, PERC

CCAT Number: Not reported **CCAT** Description: Not reported **UTM East:** 475.83999634 UTM North: 3755.6999512 Application Date: 08/19/2010 PO Issue Date: 10/14/2010 NAICS Code: 561790 SIC Code: 7216

Name: RAINFRESH CLEANERS
Address: 12220 PIGEON PASS RD #C
City,State,Zip: MORENO VALLEY, CA 92557

 Facility ID:
 165235

 Application Number:
 565005

 Permit Number:
 G31590

 Status:
 A

Representative Name: ALFONZO PATINO
Representative Telephone: 951 4548089
Permit Status: ACTIVE
BCAT Number: 000233

BCAT Description: DRY CLEANING EQUIP PETROLEUM SOLVENT

CCAT Number: Not reported
CCAT Description: Not reported
UTM East: 475.83999634
UTM North: 3755.6999512

Direction Distance

EDR ID Number Elevation Site Database(s) **EPA ID Number**

RAINFRESH CLEANERS (Continued) S121696502

Application Date: 06/06/2014 PO Issue Date: 06/18/2014 NAICS Code: 561790 SIC Code: 7216

E44 **RAINBOW CLEANERS, STEVE SONG, DBA** DRYCLEANERS \$121694591 WNW

12220 PIGEON PASS RD N/A

1/8-1/4 **MORENO VALLEY, CA 92557**

0.178 mi.

939 ft. Site 4 of 8 in cluster E

DRYCLEAN SOUTH COAST: Relative: Higher Name: RAINBOW CLEANERS, STEVE SONG, DBA

Address: 12220 PIGEON PASS RD Actual:

MORENO VALLEY, CA 92557 City,State,Zip: 1681 ft. Facility ID: 123293 **Application Number:** 369693 Permit Number: F32452

> Status: S STEVE SONG Representative Name: Representative Telephone: 951 2474336

Permit Status: **INACTIVE** BCAT Number: 000603

BCAT Description: DRY CLEANING, DRY-TO-DRY NV, W/SIC, PERC

CCAT Number: 04

VAPOR RECOVERY UNIT COMPRESS & CONDENSE CCAT Description:

UTM East: 475.84100342 UTM North: 3755.6970215 05/19/2000 Application Date: PO Issue Date: 07/14/2000 NAICS Code: Not reported SIC Code: 7216

RAIN FRESH CLEANERS E45 **CERS HAZ WASTE** S108541223 **DRYCLEANERS** WNW 12220 PIGEON PASS RD #C N/A

1/8-1/4 0.178 mi.

939 ft. Site 5 of 8 in cluster E

CERS HAZ WASTE: Relative: Higher

MORENO VALLEY, CA 92557

RAIN FRESH CLEANERS Name: Address: 12220 PIGEON PASS RD #C Actual: City,State,Zip: MORENO VALLEY, CA 92557 1681 ft.

Site ID: 59971 CERS ID: 10327969

CERS Description: Hazardous Waste Generator

DRYCLEANERS:

Name: RAIN FRESH CLEANERS Address: 12220 PIGEON PASS RD MORENO VALLEY, CA 925576903 City,State,Zip:

EPA Id: CAL000357842

NAICS Code: 81232

NAICS Description: Drycleaning and Laundry Services (except Coin-Operated)

SIC Code: 7211

SIC Description: Power Laundries, Family and Commercial **CERS**

HWTS

Direction Distance

Elevation Site Database(s) EPA ID Number

RAIN FRESH CLEANERS (Continued)

S108541223

EDR ID Number

Create Date: 10/07/2010
Facility Active: No
Inactive Date: 06/30/2020
Facility Addr2: Not reported
Owner Name: ALFONSO PATINO

Owner Address: 12220 PIGEON PASS RD STE C

Owner Address 2: Not reported
Owner Telephone: 9514548089
Contact Name: ALFONSO PATINO

Contact Address: 12220 PIGEON PASS RD STE C

Contact Address 2: Not reported Contact Telephone: 9514548089

Contact Fax: 0

Mailing Name: Not reported

Mailing Address 1: 12220 PIGEON PASS RD STE C

Mailing Address 2: Not reported
Mailing City: MORENO VALLEY

Mailing State: CA
Mailing Zip: 925576903

Owner Fax: 0 Region Code: 4

Latitude: 33.943281 Longitude: -117.261436

CERS:

Name: RAIN FRESH CLEANERS
Address: 12220 PIGEON PASS RD #C
City,State,Zip: MORENO VALLEY, CA 92557

Site ID: 59971 CERS ID: 10327969

CERS Description: Chemical Storage Facilities

Violations:

Site ID: 59971

Site Name: Rain Fresh Cleaners

Violation Date: 12-10-2019

Citation: HSC 6.95 25508(a)(1) - California Health and Safety Code, Chapter

6.95, Section(s) 25508(a)(1)

Violation Description: Failure to annually review and electronically certify that the

business plan is complete and accurate on or before the annual due

date.

Violation Notes: Returned to compliance on 12/13/2019.
Violation Division: Riverside County Department of Env Health

Violation Program: HMRRP Violation Source: CERS,

Site ID: 59971

Site Name: Rain Fresh Cleaners

Violation Date: 02-27-2019

Citation: HSC 6.95 25508(a)(1) - California Health and Safety Code, Chapter

6.95, Section(s) 25508(a)(1)

Violation Description: Failure to annually review and electronically certify that the

business plan is complete and accurate on or before the annual due

date.

Violation Notes: Returned to compliance on 12/13/2019.
Violation Division: Riverside County Department of Env Health

Violation Program: HMRRP

Distance EDR ID Number
Elevation Site EPA ID Number

RAIN FRESH CLEANERS (Continued)

S108541223

Violation Source: CERS,

Site ID: 59971

Site Name: Rain Fresh Cleaners

Violation Date: 07-18-2016

Citation: HSC 6.95 25507 - California Health and Safety Code, Chapter 6.95,

Section(s) 25507

Violation Description: Failure to adequately establish and implement a business plan when

storing/handling a hazardous material at or above reportable

quantities

Violation Notes: Returned to compliance on 09/22/2016.

Violation Division: Riverside County Department of Env Health

Violation Program: HMRRP Violation Source: CERS,

Site ID: 59971

Site Name: Rain Fresh Cleaners

Violation Date: 11-28-2017

Citation: HSC 6.95 25508(a)(1) - California Health and Safety Code, Chapter

6.95, Section(s) 25508(a)(1)

Violation Description: Failure to annually review and electronically certify that the

business plan is complete and accurate on or before the annual due

date.

Violation Notes: Returned to compliance on 12/11/2017.
Violation Division: Riverside County Department of Env Health

Violation Program: HMRRP Violation Source: CERS,

Site ID: 59971

Site Name: Rain Fresh Cleaners

Violation Date: 09-12-2019

Citation: HSC 6.95 25508(a)(1) - California Health and Safety Code, Chapter

6.95, Section(s) 25508(a)(1)

Violation Description: Failure to complete and electronically submit hazardous material

inventory information for all reportable hazardous materials on site

at or above reportable quantities.

Violation Notes: Returned to compliance on 12/13/2019. OBSERVATION: The chemical

inventory description page submitted for Hydrocarbons and Nitrogen contained incorrect information. The 24 new federal categories section is not filled out for Hydrocarbon and Nitrogen. Additionally, the storage temperature for Hydrocarbons is incorrectly listed as below

ambient. CORRECTIVE ACTION: Owner/operator shall update the chemical

inventory page for Hydrocarbons and Nitrogen and submit to the statewide information management system at http://cers.calepa.ca.gov. Uncheck the "OBSOLETE" old federal hazard category choices previously selected on the left side of page for Hydrocarbons and Nitrogen. Add a check mark for each new federal hazard category "PHYSICAL AND HEALTH"

located in the middle of page. For Hydrocarbons specifically, check "PHYSICAL: Flammable", "HEALTH: Skin Corrosion or Irritation",

"HEALTH: Specific Target Organ Toxicity", "HEALTH: Serious Eye Damage

or Eye Irritation", and "HEALTH: Respiratory or Skin Sensitization"

[Truncated]

Violation Division: Riverside County Department of Env Health

Violation Program: HMRRP Violation Source: CERS,

Site ID: 59971

Distance
Flavoring Site

Elevation Site Database(s) EPA ID Number

RAIN FRESH CLEANERS (Continued)

S108541223

EDR ID Number

Site Name: Rain Fresh Cleaners

Violation Date: 09-12-2019

Citation: HSC 6.95 25508(a)(1) - California Health and Safety Code, Chapter

6.95, Section(s) 25508(a)(1)

Violation Description: Failure to annually review and electronically certify that the

business plan is complete and accurate on or before the annual due

date.

Violation Notes: Returned to compliance on 12/13/2019. OBSERVATION: The annual business

plan certification submitted in the statewide information management

system was rejected. No resubmission was observed. CORRECTIVE ACTION: Owner/Operator shall submit an updated business plan in the statewide

information management system at http://cers.calepa.ca.gov in accordance with the letter(s) previously sent to this facility. The compliance deadline for this violation will be pursuant to the date specified in the letter mailed to you by this Department, rather than

30 days from the date of this report. Business plans shall be reviewed

and certified on at least an annual basis.

Violation Division: Riverside County Department of Env Health

Violation Program: HMRRP Violation Source: CERS,

Site ID: 59971

Site Name: Rain Fresh Cleaners

Violation Date: 04-25-2019

Citation: HSC 6.95 25508(a)(1) - California Health and Safety Code, Chapter

6.95, Section(s) 25508(a)(1)

Violation Description: Failure to annually review and electronically certify that the

business plan is complete and accurate on or before the annual due

date.

Violation Notes: Returned to compliance on 12/13/2019.
Violation Division: Riverside County Department of Env Health

Violation Program: HMRRP Violation Source: CERS,

Site ID: 59971

Site Name: Rain Fresh Cleaners

Violation Date: 07-18-2016

Citation: 22 CCR 12 66262.12 - California Code of Regulations, Title 22, Chapter

12, Section(s) 66262.12

Violation Description: Failure to obtain an Identification Number prior to treating, storing,

disposing of, transporting or offering for transportation any

hazardous waste.

Violation Notes: Returned to compliance on 09/22/2016.

Violation Division: Riverside County Department of Env Health

Violation Program: HW Violation Source: CERS,

Site ID: 59971

Site Name: Rain Fresh Cleaners

Violation Date: 09-12-2019

Citation: 22 CCR 12 66262.40(a) - California Code of Regulations, Title 22,

Chapter 12, Section(s) 66262.40(a)

Violation Description: Failure to keep a copy of each properly signed manifest for at least

three years from the date the waste was accepted by the initial transporter. The manifest signed at the time the waste was accepted for transport shall be kept until receiving a signed copy from the

designated facility which received the waste.

Distance EDR ID Number
Elevation Site EPA ID Number

RAIN FRESH CLEANERS (Continued)

S108541223

Violation Notes: Returned to compliance on 12/13/2019. OBSERVATION: No manifests

available during inspection. CORRECTIVE ACTION: Owner/operator shall obtain all manifests for hazardous waste shipments which occurred in the past 3 years. Manifests shall be made available for inspection.

Email photocopies of manifests for the last 3 years to

darios@rivco.org

Violation Division: Riverside County Department of Env Health

Violation Program: HW
Violation Source: CERS,

Site ID: 59971

Site Name: Rain Fresh Cleaners Violation Date: 09-12-2019

Violation Date: 09-12-2019
Citation: HSC 6.95 25508(a)(1) - California Health and Safety Code, Chapter

6.95, Section(s) 25508(a)(1)

Violation Description: Failure to complete and electronically submit the Business Activities

Page and/or Business Owner Operator Identification Page.

Violation Notes: Returned to compliance on 12/13/2019. OBSERVATION: The owner/operator

page submitted with the most recent hazardous materials business plan was incorrect. Specifically, the environmental contact email was not

entered. CORRECTIVE ACTION: Owner/operator shall complete and submit an updated owner/operator page in the statewide information management

system at http://cers.calepa.ca.gov. Specifically, add an

environmental contact email.

Violation Division: Riverside County Department of Env Health

Violation Program: HMRRP Violation Source: CERS,

Site ID: 59971

Site Name: Rain Fresh Cleaners

Violation Date: 09-12-2019

Citation: HSC 6.95 25508(a)(1) - California Health and Safety Code, Chapter

6.95, Section(s) 25508(a)(1)

Violation Description: Failure to complete and electronically submit a site map with all

required content.

Violation Notes: Returned to compliance on 12/13/2019. OBSERVATION: Site map submitted

in CERS was missing the location of the water shut off. CORRECTIVE ACTION: Owner/operator shall complete an annotated site map which includes all elements outlines in CA Health and Safety Code and submit

into the statewide information management system at

http://cers.calepa.ca.gov. Specifically, add the "WATER SHUT OFF" to

facility site map.

Violation Division: Riverside County Department of Env Health

Violation Program: HMRRP Violation Source: CERS,

Site ID: 59971

Site Name: Rain Fresh Cleaners

Violation Date: 07-05-2017

Citation: HSC 6.95 25508(a)(1) - California Health and Safety Code, Chapter

6.95, Section(s) 25508(a)(1)

Violation Description: Failure to annually review and electronically certify that the

business plan is complete and accurate on or before the annual due

date.

Violation Notes: Returned to compliance on 12/11/2017.
Violation Division: Riverside County Department of Env Health

Violation Program: HMRRP

Direction Distance Elevation

tion Site Database(s) EPA ID Number

RAIN FRESH CLEANERS (Continued)

S108541223

EDR ID Number

Violation Source: CERS,

Site ID: 59971

Site Name: Rain Fresh Cleaners

Violation Date: 07-18-2016

Citation: 22 CCR 12 66262.40(a) - California Code of Regulations, Title 22,

Chapter 12, Section(s) 66262.40(a)

Violation Description: Failure to keep a copy of each properly signed manifest for at least

three years from the date the waste was accepted by the initial transporter. The manifest signed at the time the waste was accepted for transport shall be kept until receiving a signed copy from the

designated facility which received the waste.

Violation Notes: Returned to compliance on 09/22/2016.
Violation Division: Riverside County Department of Env Health

Violation Program: HW Violation Source: CERS,

Site ID: 59971

Site Name: Rain Fresh Cleaners

Violation Date: 07-18-2016

Citation: HSC 6.95 25505(a)(4) - California Health and Safety Code, Chapter

6.95, Section(s) 25505(a)(4)

Violation Description: Failure to provide initial and annual training to all employees in

safety procedures in the event of a release or threatened release of a hazardous material or failure to document and maintain training

records for a minimum of three years.

Returned to compliance on 09/22/2016.

Riverside County Department of Env Health

Violation Program: HMRRP Violation Source: CERS,

Evaluation:

Violation Notes:

Violation Division:

Eval General Type: Compliance Evaluation Inspection

Eval Date: 08-13-2013

Violations Found: No

Eval Type: Routine done by local agency

Eval Notes: Not reported

Eval Division: Riverside County Department of Env Health

Eval Program: HMRRP Eval Source: CERS,

Eval General Type: Other/Unknown Eval Date: 09-22-2016

Violations Found: No

Eval Type: Other, not routine, done by local agency

Eval Notes: Not reported

Eval Division: Riverside County Department of Env Health

Eval Program: HW Eval Source: CERS,

Eval General Type: Other/Unknown
Eval Date: 02-27-2019
Violations Found: Yes

Eval Type: Other, not routine, done by local agency

Eval Notes: Not reported

Eval Division: Riverside County Department of Env Health

Eval Program: HMRRP

Direction Distance

Elevation Site Database(s) EPA ID Number

RAIN FRESH CLEANERS (Continued)

S108541223

EDR ID Number

Eval Source: CERS,

Eval General Type: Other/Unknown
Eval Date: 07-05-2017
Violations Found: Yes

Eval Type: Other, not routine, done by local agency

Eval Notes: Not reported

Eval Division: Riverside County Department of Env Health

Eval Program: HMRRP Eval Source: CERS,

Eval General Type: Compliance Evaluation Inspection

Eval Date: 07-18-2016 Violations Found: Yes

Eval Type: Routine done by local agency

Eval Notes: Not reported

Eval Division: Riverside County Department of Env Health

Eval Program: HW Eval Source: CERS,

Eval General Type: Compliance Evaluation Inspection

Eval Date: 09-12-2019

Violations Found: Yes

Eval Type: Routine done by local agency

Eval Notes: Facility is a dry cleaner that stores Hydrocarbon cleaning liquid and

Nitrogen on site.

Eval Division: Riverside County Department of Env Health

Eval Program: HMRRP Eval Source: CERS,

Eval General Type: Other/Unknown
Eval Date: 04-25-2019
Violations Found: Yes

Eval Type: Other, not routine, done by local agency

Eval Notes: Not reported

Eval Division: Riverside County Department of Env Health

Eval Program: HMRRP Eval Source: CERS,

Eval General Type: Compliance Evaluation Inspection

Eval Date: 08-13-2013

Violations Found: No

Eval Type: Routine done by local agency

Eval Notes: Not reported

Eval Division: Riverside County Department of Env Health

Eval Program: HW Eval Source: CERS,

Eval General Type: Compliance Evaluation Inspection

Eval Date: 09-12-2019

Violations Found: Yes

Eval Type: Routine done by local agency

Eval Notes: Facility is a dry cleaner that generates liquid waste hydrocarbons.

Eval Division: Riverside County Department of Env Health

Eval Program: HW
Eval Source: CERS.

Direction Distance

Elevation Site Database(s) EPA ID Number

RAIN FRESH CLEANERS (Continued)

S108541223

EDR ID Number

Eval General Type: Other/Unknown Eval Date: 09-22-2016

Violations Found: No

Eval Type: Other, not routine, done by local agency

Eval Notes: Not reported

Eval Division: Riverside County Department of Env Health

Eval Program: HMRRP Eval Source: CERS,

Eval General Type: Other/Unknown
Eval Date: 11-28-2017
Violations Found: Yes

Eval Type: Other, not routine, done by local agency

Eval Notes: Not reported

Eval Division: Riverside County Department of Env Health

Eval Program: HMRRP Eval Source: CERS,

Eval General Type: Other/Unknown
Eval Date: 12-10-2019

Violations Found: Yes

Eval Type: Other, not routine, done by local agency

Eval Notes: Not reported

Eval Division: Riverside County Department of Env Health

Eval Program: HMRRP Eval Source: CERS,

Eval General Type: Compliance Evaluation Inspection

Eval Date: 07-18-2016 Violations Found: Yes

Eval Type: Routine done by local agency

Eval Notes: Not reported

Eval Division: Riverside County Department of Env Health

Eval Program: HMRRP Eval Source: CERS,

Affiliation:

Affiliation Type Desc: Facility Mailing Address
Entity Name: Mailing Address
Entity Title: Not reported

Affiliation Address: 12220 Pigeon Pass Rd #C

Affiliation City: Moreno Valley

Affiliation State: CA

Affiliation Country: Not reported
Affiliation Zip: 92557
Affiliation Phone: ,

Affiliation Type Desc: Environmental Contact
Entity Name: Alfonso Patino
Entity Title: Not reported

Affiliation Address: 12220 Pigeon Pass Rd #C

Affiliation City: Moreno Valley

Affiliation State: CA

Affiliation Country: Not reported
Affiliation Zip: 92557
Affiliation Phone: ,

Direction Distance Elevation

on Site Database(s) EPA ID Number

RAIN FRESH CLEANERS (Continued)

S108541223

EDR ID Number

Affiliation Type Desc: Identification Signer Alfonso Patino **Entity Name:** Entity Title: Owner Affiliation Address: Not reported Affiliation City: Not reported Affiliation State: Not reported Affiliation Country: Not reported Affiliation Zip: Not reported

Affiliation Phone:

Affiliation Type Desc: Document Preparer

Entity Name: same
Entity Title: Not reported
Affiliation Address: Not reported
Affiliation City: Not reported
Affiliation State: Not reported
Affiliation Country: Not reported
Affiliation Zip: Not reported

Affiliation Phone:

Affiliation Type Desc: Operator Alfonso Patino Entity Name: **Entity Title:** Not reported Affiliation Address: Not reported Not reported Affiliation City: Affiliation State: Not reported Affiliation Country: Not reported Affiliation Zip: Not reported (951) 454-8099, Affiliation Phone:

Affiliation Type Desc: CUPA District

Entity Name: Riverside Cnty Env Health

Entity Title: Not reported

Affiliation Address: 4065 County Circle Drive, Room 104

Affiliation City: Riverside
Affiliation State: CA

Affiliation Country: Not reported Affiliation Zip: 92503

Affiliation Phone: (951) 358-5055,

Affiliation Type Desc:

Entity Name:

Entity Title:

Affiliation Address:

Affiliation City:

Legal Owner

Alfonso Patino

Not reported

15895 Ninya Ave

Moreno Valley

Affiliation State: CA

Affiliation Country: United States
Affiliation Zip: 92551

Affiliation Phone: (951) 454-8099,

Affiliation Type Desc: Parent Corporation
Entity Name: Rain Fresh Cleaners

Entity Title: Not reported
Affiliation Address: Not reported
Affiliation City: Not reported
Affiliation State: Not reported
Affiliation Country: Not reported

Direction Distance

EDR ID Number Elevation Site Database(s) **EPA ID Number**

RAIN FRESH CLEANERS (Continued)

S108541223

Affiliation Zip: Not reported

Affiliation Phone:

HWTS:

RAIN FRESH CLEANERS Name: 12220 PIGEON PASS RD Address:

Address 2: Not reported

City, State, Zip: MORENO VALLEY, CA 92557

EPA ID: CAL000357842 Inactive Date: 06/30/2020 Create Date: 10/07/2010 Last Act Date: Not reported Mailing Name: Not reported

Mailing Address: 12220 PIGEON PASS RD STE C

Mailing Address 2: Not reported

Mailing City, State, Zip: MORENO VALLEY, CA 925576903

Owner Name: **ALFONSO PATINO**

Owner Address: 12220 PIGEON PASS RD STE C

Owner Address 2: Not reported

Owner City, State, Zip: MORENO VALLEY, CA 925576903

Contact Name: **ALFONSO PATINO**

Contact Address: 12220 PIGEON PASS RD STE C

Contact Address 2: Not reported

City, State, Zip: MORENO VALLEY, CA 92557

Facility Status: Inactive PERMANENT Facility Type: Category: STATE Latitude: 33.943281 -117.261436 Longitude:

NAICS:

EPA ID: CAL000357842

Create Date: 2010-10-07 11:27:23.590

81232 NAICS Code:

NAICS Description: Drycleaning and Laundry Services (except Coin-Operated)

Issued EPA ID Date: 2010-10-07 11:27:23.57700 Inactive Date: 2020-06-30 00:00:00 Facility Name: RAIN FRESH CLEANERS Facility Address: 12220 PIGEON PASS RD

Facility Address 2: Not reported Facility City: MORENO VALLEY Facility County: Not reported

Facility State: CA

Facility Zip: 925576903

COREY K HOUMAND DDS RCRA NonGen / NLR 1024795396

WNW 12220 PIGEON PASS RD STE G 1/8-1/4 **MORENO VALLEY, CA 92557**

CAL000162734

0.178 mi.

E46

Site 6 of 8 in cluster E 939 ft.

Relative: RCRA NonGen / NLR:

Higher Date Form Received by Agency: 19950504 COREY K HOUMAND DDS

Handler Name: Actual:

12220 PIGEON PASS RD STE G Handler Address: 1681 ft.

Handler City, State, Zip: MORENO VALLEY, CA 92557-0000

Distance Elevation Site EDR ID Number

Database(s) EPA ID Number

COREY K HOUMAND DDS (Continued)

1024795396

 EPA ID:
 CAL000162734

 Contact Name:
 TCI MEDICAL WASTE

 Contact Address:
 241 W LAUREL ST

 Contact City, State, Zip:
 COLTON, CA 92324

 Contact Telephone:
 909-370-0730

 Contact Fax:
 909-370-0163

Contact Email: DMCANNADY1@MSN.COM

Contact Title: Not reported EPA Region: 09

Land Type: Not reported

Federal Waste Generator Description: Not a generator, verified

Non-Notifier:

Biennial Report Cycle:

Accessibility:

Active Site Indicator:

State District Owner:

State District:

Not reported

Handler Activities

Not reported

Not reported

Mailing Address: 12220 PIGEON PASS RD STE G
Mailing City, State, Zip: MORENO VALLEY, CA 92557-0000

Owner Name: COREY K HOUMAND DDS

Owner Type: Other

Operator Name: TCI MEDICAL WASTE

Operator Type: Other Short-Term Generator Activity: No Importer Activity: No Mixed Waste Generator: Nο Transporter Activity: Nο Transfer Facility Activity: No Recycler Activity with Storage: No Small Quantity On-Site Burner Exemption: No Smelting Melting and Refining Furnace Exemption: Nο **Underground Injection Control:** No Off-Site Waste Receipt: No Universal Waste Indicator: Yes Universal Waste Destination Facility: Yes Federal Universal Waste: No

Active Site Fed-Reg Treatment Storage and Disposal Facility:
Active Site Converter Treatment storage and Disposal Facility:
Active Site State-Reg Treatment Storage and Disposal Facility:
Not reported
Not reported

Active Site State-Reg Handler: -

Federal Facility Indicator: Not reported

Hazardous Secondary Material Indicator: N

Sub-Part K Indicator: Not reported

Commercial TSD Indicator: No

Treatment Storage and Disposal Type:

2018 GPRA Permit Baseline:

2018 GPRA Renewals Baseline:

Not on the Baseline

Not on the Baseline

Permit Renewals Workload Universe:

Permit Workload Universe:

Not reported
Permit Progress Universe:

Not reported
Post-Closure Workload Universe:

Not reported
Not reported
Not reported
Not reported

202 GPRA Corrective Action Baseline:

Corrective Action Workload Universe:

Subject to Corrective Action Universe:

No
Non-TSDFs Where RCRA CA has Been Imposed Universe:

TSDFs Potentially Subject to CA Under 3004 (u)/(v) Universe:

No

MAP FINDINGS Map ID Direction

Distance

EDR ID Number Elevation Site Database(s) **EPA ID Number**

COREY K HOUMAND DDS (Continued)

1024795396

TSDFs Only Subject to CA under Discretionary Auth Universe: No

No NCAPS ranking Corrective Action Priority Ranking:

Environmental Control Indicator: No Institutional Control Indicator: No Human Exposure Controls Indicator: N/A Groundwater Controls Indicator: N/A

Operating TSDF Universe: Not reported Full Enforcement Universe: Not reported

Significant Non-Complier Universe: No Unaddressed Significant Non-Complier Universe: No Addressed Significant Non-Complier Universe: No Significant Non-Complier With a Compliance Schedule Universe: No

Financial Assurance Required: Not reported Handler Date of Last Change: 20180905 Recognized Trader-Importer: No Recognized Trader-Exporter: No Importer of Spent Lead Acid Batteries: No Exporter of Spent Lead Acid Batteries: No Recycler Activity Without Storage: No Manifest Broker: No Sub-Part P Indicator: No

Handler - Owner Operator:

Owner/Operator Indicator: Owner

Owner/Operator Name: COREY K HOUMAND DDS

Legal Status: Other Date Became Current: Not reported Date Ended Current: Not reported

12220 PIGEON PASS RD STE G Owner/Operator Address: Owner/Operator City, State, Zip: MORENO VALLEY, CA 92557-0000

Owner/Operator Telephone: 951-247-1986 Owner/Operator Telephone Ext: Not reported Owner/Operator Fax: Not reported Owner/Operator Email: Not reported

Owner/Operator Indicator: Operator

Owner/Operator Name: TCI MEDICAL WASTE

Legal Status: Other Date Became Current: Not reported Date Ended Current: Not reported Owner/Operator Address: 241 W LAUREL ST Owner/Operator City, State, Zip: COLTON, CA 92324 909-370-0730 Owner/Operator Telephone: Owner/Operator Telephone Ext: Not reported Owner/Operator Fax: Not reported Owner/Operator Email: Not reported

Historic Generators:

Receive Date: 19950504

Handler Name: COREY K HOUMAND DDS

Federal Waste Generator Description: Not a generator, verified

State District Owner: Not reported

Large Quantity Handler of Universal Waste: No Recognized Trader Importer: No Recognized Trader Exporter: No

Direction Distance

EDR ID Number Elevation Site Database(s) **EPA ID Number**

COREY K HOUMAND DDS (Continued)

1024795396

Spent Lead Acid Battery Importer: No Spent Lead Acid Battery Exporter: No Current Record: Yes

Non Storage Recycler Activity: Not reported Electronic Manifest Broker: Not reported

List of NAICS Codes and Descriptions:

NAICS Code: 62121

NAICS Description: OFFICES OF DENTISTS

Facility Has Received Notices of Violations:

Violations: No Violations Found

Evaluation Action Summary:

No Evaluations Found **Evaluations:**

E47 **RAIN FRESH CLEANERS** RCRA NonGen / NLR 1025868253 WNW 12220 PIGEON PASS RD CAL000357842

1/8-1/4 **MORENO VALLEY, CA 92557**

0.178 mi.

939 ft. Site 7 of 8 in cluster E Relative: RCRA NonGen / NLR:

Higher Date Form Received by Agency: 20101007

RAIN FRESH CLEANERS Handler Name: Actual:

Handler Address: 12220 PIGEON PASS RD 1681 ft. MORENO VALLEY, CA 92557-6903 Handler City, State, Zip:

EPA ID: CAL000357842

Contact Name: **ALFONSO PATINO**

12220 PIGEON PASS RD STE C Contact Address: MORENO VALLEY, CA 92557 Contact City, State, Zip:

Contact Telephone: 951-454-8089 Contact Fax: 000-000-0000

Contact Email: RAINFRESHCLEANERS@YAHOO.COM

Contact Title: Not reported EPA Region: 09

Land Type: Not reported

Federal Waste Generator Description: Not a generator, verified

Non-Notifier: Not reported Biennial Report Cycle: Not reported Accessibility: Not reported Active Site Indicator: Not reported State District Owner: Not reported State District: Not reported

Mailing Address: 12220 PIGEON PASS RD STE C Mailing City, State, Zip: MORENO VALLEY, CA 92557-6903

Owner Name: **ALFONSO PATINO**

Owner Type: Other

Operator Name: **ALFONSO PATINO**

Operator Type: Other Short-Term Generator Activity: No Importer Activity: No Mixed Waste Generator: No Transporter Activity: No Transfer Facility Activity: Nο

Distance Elevation Site EDR ID Number

Database(s) EPA ID Number

RAIN FRESH CLEANERS (Continued)

1025868253

Recycler Activity with Storage: No Small Quantity On-Site Burner Exemption: No Smelting Melting and Refining Furnace Exemption: Nο **Underground Injection Control:** No Off-Site Waste Receipt: No Universal Waste Indicator: No Universal Waste Destination Facility: No Federal Universal Waste: Nο

Active Site Fed-Reg Treatment Storage and Disposal Facility:
Active Site Converter Treatment storage and Disposal Facility:
Active Site State-Reg Treatment Storage and Disposal Facility:
Not reported
Not reported

Active Site State-Reg Handler: -

Federal Facility Indicator: Not reported

Hazardous Secondary Material Indicator: N

Sub-Part K Indicator: Not reported

Commercial TSD Indicator: No

Treatment Storage and Disposal Type: Not reported 2018 GPRA Permit Baseline: Not on the Baseline 2018 GPRA Renewals Baseline: Not on the Baseline Permit Renewals Workload Universe: Not reported Permit Workload Universe: Not reported Permit Progress Universe: Not reported Post-Closure Workload Universe: Not reported Closure Workload Universe: Not reported

202 GPRA Corrective Action Baseline:

Corrective Action Workload Universe:

Subject to Corrective Action Universe:

No
Non-TSDFs Where RCRA CA has Been Imposed Universe:

TSDFs Potentially Subject to CA Under 3004 (u)/(v) Universe:

No
TSDFs Only Subject to CA under Discretionary Auth Universe:

No

Corrective Action Priority Ranking: No NCAPS ranking

Environmental Control Indicator:

Institutional Control Indicator:

Human Exposure Controls Indicator:

N/A

Groundwater Controls Indicator:

N/A

Operating TSDF Universe:

Full Enforcement Universe:

Not reported
Not reported

Significant Non-Complier Universe: No Unaddressed Significant Non-Complier Universe: No Addressed Significant Non-Complier Universe: No Significant Non-Complier With a Compliance Schedule Universe: No

Financial Assurance Required: Not reported Handler Date of Last Change: 20190927 Recognized Trader-Importer: No Recognized Trader-Exporter: No Importer of Spent Lead Acid Batteries: No Exporter of Spent Lead Acid Batteries: No Recycler Activity Without Storage: No Manifest Broker: No Sub-Part P Indicator: Nο

Handler - Owner Operator:

Owner/Operator Indicator: Operator

Owner/Operator Name: ALFONSO PATINO

Legal Status: Other
Date Became Current: Not reported

Direction Distance

EDR ID Number Elevation Site Database(s) **EPA ID Number**

RAIN FRESH CLEANERS (Continued)

1025868253

Date Ended Current: Not reported

12220 PIGEON PASS RD STE C Owner/Operator Address: Owner/Operator City, State, Zip: MORENO VALLEY, CA 92557

Owner/Operator Telephone: 951-454-8089 Owner/Operator Telephone Ext: Not reported Owner/Operator Fax: Not reported Owner/Operator Email: Not reported

Owner/Operator Indicator: Owner

Owner/Operator Name: **ALFONSO PATINO**

Legal Status: Other Date Became Current: Not reported Date Ended Current: Not reported

Owner/Operator Address: 12220 PIGEON PASS RD STE C Owner/Operator City, State, Zip: MORENO VALLEY, CA 92557-6903

Owner/Operator Telephone: 951-454-8089 Owner/Operator Telephone Ext: Not reported Owner/Operator Fax: Not reported Owner/Operator Email: Not reported

Historic Generators:

Receive Date: 20101007

Handler Name: **RAIN FRESH CLEANERS**

Not a generator, verified Federal Waste Generator Description:

State District Owner: Not reported

Large Quantity Handler of Universal Waste: No

Recognized Trader Importer: Not reported Recognized Trader Exporter: Not reported Spent Lead Acid Battery Importer: Not reported Not reported Spent Lead Acid Battery Exporter: Current Record: Yes

Non Storage Recycler Activity: Not reported Electronic Manifest Broker: Not reported

List of NAICS Codes and Descriptions:

NAICS Code: 81232

NAICS Description: DRYCLEANING AND LAUNDRY SERVICES (EXCEPT COIN-OPERATED)

Facility Has Received Notices of Violations:

Violations: No Violations Found

Evaluation Action Summary:

No Evaluations Found Evaluations:

E48 RAINFRESH CLEANERS. ERIC SONG DRYCLEANERS \$121695947

WNW 12220 PIGEON PASS RD #C 1/8-1/4

MORENO VALLEY, CA 92557

0.178 mi. 939 ft. Site 8 of 8 in cluster E

Relative: DRYCLEAN SOUTH COAST:

Higher Name: RAINFRESH CLEANERS, ERIC SONG

Address: 12220 PIGEON PASS RD #C Actual: MORENO VALLEY, CA 92557 City,State,Zip: 1681 ft.

Facility ID: 148707 N/A

Direction Distance

EDR ID Number Elevation Site Database(s) **EPA ID Number**

RAINFRESH CLEANERS, ERIC SONG (Continued)

S121695947

458839 Application Number: Permit Number: F84148 Status: S

Representative Name: **ERIC SONG** Representative Telephone: 951 2474336 Permit Status: **INACTIVE BCAT Number:** 000603

BCAT Description: DRY CLEANING, DRY-TO-DRY NV, W/SIC, PERC

CCAT Number: Not reported **CCAT Description:** Not reported 475.83999634 **UTM East:** UTM North: 3755.6999512 Application Date: 07/06/2006 PO Issue Date: 09/19/2006 NAICS Code: Not reported SIC Code: 7216

RAINFRESH CLEANERS, ERIC SONG Name:

Address: 12220 PIGEON PASS RD #C City,State,Zip: MORENO VALLEY, CA 92557

Facility ID: 148707 Application Number: 466045 Permit Number: F88436 Status:

Representative Name: **ERIC SONG** Representative Telephone: 951 2474336 Permit Status: **INACTIVE BCAT Number:** 000603

BCAT Description: DRY CLEANING, DRY-TO-DRY NV, W/SIC, PERC

CCAT Number: Not reported **CCAT Description:** Not reported UTM East: 475.83999634 UTM North: 3755.6999512 Application Date: 03/01/2007 PO Issue Date: 03/20/2007 NAICS Code: Not reported SIC Code: 7216

RAINFRESH CLEANERS, ERIC SONG Name:

12220 PIGEON PASS RD #C Address: City,State,Zip: MORENO VALLEY, CA 92557

Facility ID: 148707 Application Number: 513876 Permit Number: Not reported Status:

Representative Name: **ERIC SONG** Representative Telephone: 951 2474336 Permit Status: Not reported **BCAT Number:** 000603

BCAT Description: DRY CLEANING, DRY-TO-DRY NV, W/SIC, PERC

Not reported **CCAT Number: CCAT Description:** Not reported 475.83999634 **UTM East:** UTM North: 3755.6999512 Application Date: 08/19/2010 PO Issue Date: 12/31/9999 NAICS Code: Not reported

Direction Distance

EDR ID Number Elevation Site Database(s) **EPA ID Number**

RAINFRESH CLEANERS, ERIC SONG (Continued)

SIC Code: 7216

F49 JAMES KENNETH RCRA NonGen / NLR 1026823715 **ENE 12134 ZINNIA STREET** CAC003136725

1/8-1/4 **MORENO VALLEY, CA 92557**

0.185 mi.

Site 1 of 3 in cluster F 979 ft. Relative: RCRA NonGen / NLR:

Higher Date Form Received by Agency: 20210830

JAMES KENNETH Handler Name: Actual:

1665 ft. Handler Address: 12134 ZINNIA STREET Handler City, State, Zip: MORENO VALLEY, CA 92557

EPA ID: CAC003136725 Contact Name: JAMES KENNETH Contact Address: 12134 ZINNIA STREET Contact City, State, Zip: MORENO VALLEY, CA 92557

Contact Telephone: 951-807-1588 Contact Fax: Not reported

COACH_JAMES_143@YAHOO.COM Contact Email:

Contact Title: Not reported EPA Region:

Land Type: Not reported

Not a generator, verified Federal Waste Generator Description:

Non-Notifier: Not reported Biennial Report Cycle: Not reported Accessibility: Not reported Active Site Indicator: Not reported State District Owner: Not reported State District: Not reported

Mailing Address: 12134 ZINNIA STREET Mailing City, State, Zip: MORENO VALLEY, CA 92557

Owner Name: JAMES KENNETH

Owner Type: Other

Operator Name: JAMES KENNETH

Operator Type: Other Short-Term Generator Activity: No Importer Activity: No Mixed Waste Generator: No Transporter Activity: No Transfer Facility Activity: No Recycler Activity with Storage: No Small Quantity On-Site Burner Exemption: No Smelting Melting and Refining Furnace Exemption: Nο **Underground Injection Control:** No Off-Site Waste Receipt: No Universal Waste Indicator: No Universal Waste Destination Facility: No Federal Universal Waste: No

Active Site Fed-Reg Treatment Storage and Disposal Facility: Not reported Active Site Converter Treatment storage and Disposal Facility: Not reported Active Site State-Reg Treatment Storage and Disposal Facility: Not reported

Active Site State-Reg Handler:

Federal Facility Indicator: Not reported

Hazardous Secondary Material Indicator:

Sub-Part K Indicator: Not reported

Commercial TSD Indicator: No

Treatment Storage and Disposal Type: Not reported S121695947

Distance Elevation Site

Site Database(s) EPA ID Number

JAMES KENNETH (Continued)

1026823715

EDR ID Number

2018 GPRA Permit Baseline:

2018 GPRA Renewals Baseline:

Not on the Baseline
Permit Renewals Workload Universe:

Not reported
Permit Workload Universe:

Not reported
Permit Progress Universe:

Not reported
Post-Closure Workload Universe:

Not reported
Not reported
Not reported
Not reported
Not reported
Not reported

202 GPRA Corrective Action Baseline:

Corrective Action Workload Universe:

No Subject to Corrective Action Universe:

No Non-TSDFs Where RCRA CA has Been Imposed Universe:

TSDFs Potentially Subject to CA Under 3004 (u)/(v) Universe:

TSDFs Only Subject to CA under Discretionary Auth Universe:

No

Corrective Action Priority Ranking: No NCAPS ranking

Environmental Control Indicator:

Institutional Control Indicator:

Human Exposure Controls Indicator:

Groundwater Controls Indicator:

N/A

Operating TSDF Universe:

Full Enforcement Universe:

Not reported

Not reported

Significant Non-Complier Universe: No Unaddressed Significant Non-Complier Universe: No Addressed Significant Non-Complier Universe: No Significant Non-Complier With a Compliance Schedule Universe: No

Financial Assurance Required: Not reported 20210830 Handler Date of Last Change: Recognized Trader-Importer: No Recognized Trader-Exporter: No Importer of Spent Lead Acid Batteries: No Exporter of Spent Lead Acid Batteries: No Recycler Activity Without Storage: Nο Manifest Broker: No Sub-Part P Indicator: No

Handler - Owner Operator:

Owner/Operator Indicator: Operator

Owner/Operator Name: JAMES KENNETH

 Legal Status:
 Other

 Date Became Current:
 Not reported

 Date Ended Current:
 Not reported

Owner/Operator Address: 12134 ZINNIA STREET
Owner/Operator City, State, Zip: MORENO VALLEY, CA 92557

Owner/Operator Telephone: 951-807-1588
Owner/Operator Telephone Ext: Not reported
Owner/Operator Fax: Not reported
Owner/Operator Email: Not reported

Owner/Operator Indicator: Owner

Owner/Operator Name: JAMES KENNETH

 Legal Status:
 Other

 Date Became Current:
 Not reported

 Date Ended Current:
 Not reported

Owner/Operator Address: 12134 ZINNIA STREET
Owner/Operator City, State, Zip: MORENO VALLEY, CA 92557

Owner/Operator Telephone: 951-807-1588
Owner/Operator Telephone Ext: Not reported

Direction Distance

EDR ID Number Elevation Site Database(s) **EPA ID Number**

JAMES KENNETH (Continued) 1026823715

Owner/Operator Fax: Not reported Not reported Owner/Operator Email:

Historic Generators:

Receive Date: 20210830

Handler Name: JAMES KENNETH

Not a generator, verified Federal Waste Generator Description:

State District Owner: Not reported

Large Quantity Handler of Universal Waste: No Recognized Trader Importer: No Recognized Trader Exporter: No Spent Lead Acid Battery Importer: Nο Spent Lead Acid Battery Exporter: No Current Record: Yes Non Storage Recycler Activity: No Electronic Manifest Broker: No

List of NAICS Codes and Descriptions:

56299 NAICS Code:

NAICS Description: ALL OTHER WASTE MANAGEMENT SERVICES

Facility Has Received Notices of Violations:

Violations: No Violations Found

Evaluation Action Summary:

Evaluations: No Evaluations Found

G50 **EUNICESA THOMAS RCRA NonGen / NLR** 1026813653 SSE 12581 SOFTWIND DR CAC003126237

MORENO VALLEY, CA 92553 1/8-1/4

0.188 mi.

993 ft. Site 1 of 2 in cluster G Relative: RCRA NonGen / NLR:

Lower Date Form Received by Agency: 20210624

EUNICESA THOMAS Handler Name: Actual:

12581 SOFTWIND DR Handler Address: 1635 ft. Handler City, State, Zip:

MORENO VALLEY, CA 92553 EPA ID: CAC003126237 **EUNICESA THOMAS** Contact Name: Contact Address: 12581 SOFTWIND DR Contact City, State, Zip: MORENO VALLEY, CA 92553

Contact Telephone: 562-335-5723 Contact Fax: Not reported

SCHEDULING@PWSEI.COM Contact Email:

Contact Title: Not reported EPA Region: 09

Land Type: Not reported

Federal Waste Generator Description: Not a generator, verified

Non-Notifier: Not reported Biennial Report Cycle: Not reported Accessibility: Not reported Active Site Indicator: Not reported State District Owner: Not reported State District: Not reported

EDR ID Number Distance Elevation Site **EPA ID Number** Database(s)

EUNICESA THOMAS (Continued)

1026813653

Mailing Address: 12581 SOFTWIND DR MORENO VALLEY, CA 92553 Mailing City, State, Zip: **EUNICESA THOMAS**

Owner Name:

Owner Type: Other

Operator Name: **EUNICESA THOMAS**

Operator Type: Other Short-Term Generator Activity: No Importer Activity: No Mixed Waste Generator: No Transporter Activity: No Transfer Facility Activity: No Recycler Activity with Storage: No Small Quantity On-Site Burner Exemption: No Smelting Melting and Refining Furnace Exemption: No **Underground Injection Control:** No Off-Site Waste Receipt: No Universal Waste Indicator: Nο Universal Waste Destination Facility: No Federal Universal Waste: No

Active Site Fed-Reg Treatment Storage and Disposal Facility: Not reported Active Site Converter Treatment storage and Disposal Facility: Not reported Active Site State-Reg Treatment Storage and Disposal Facility: Not reported

Active Site State-Reg Handler:

Federal Facility Indicator: Not reported

Hazardous Secondary Material Indicator: Ν

Sub-Part K Indicator: Not reported

Commercial TSD Indicator: Nο

Treatment Storage and Disposal Type: Not reported 2018 GPRA Permit Baseline: Not on the Baseline 2018 GPRA Renewals Baseline: Not on the Baseline Permit Renewals Workload Universe: Not reported Permit Workload Universe: Not reported Permit Progress Universe: Not reported Post-Closure Workload Universe: Not reported Closure Workload Universe: Not reported

202 GPRA Corrective Action Baseline: No Corrective Action Workload Universe: No Subject to Corrective Action Universe: No Non-TSDFs Where RCRA CA has Been Imposed Universe: No TSDFs Potentially Subject to CA Under 3004 (u)/(v) Universe: No TSDFs Only Subject to CA under Discretionary Auth Universe: Nο

Corrective Action Priority Ranking: No NCAPS ranking

Environmental Control Indicator: No Institutional Control Indicator: No Human Exposure Controls Indicator: N/A Groundwater Controls Indicator: N/A

Operating TSDF Universe: Not reported Full Enforcement Universe: Not reported

Significant Non-Complier Universe: No Unaddressed Significant Non-Complier Universe: No Addressed Significant Non-Complier Universe: No Significant Non-Complier With a Compliance Schedule Universe: No

Financial Assurance Required: Not reported Handler Date of Last Change: 20210630 Recognized Trader-Importer: No

Recognized Trader-Exporter: No Importer of Spent Lead Acid Batteries: No

MAP FINDINGS Map ID Direction

EDR ID Number Distance Elevation Site Database(s) **EPA ID Number**

EUNICESA THOMAS (Continued) 1026813653

Exporter of Spent Lead Acid Batteries: No Recycler Activity Without Storage: No Manifest Broker: No Sub-Part P Indicator: No

Handler - Owner Operator:

Owner/Operator Indicator: Operator

Owner/Operator Name: **EUNICESA THOMAS**

Legal Status: Other

Date Became Current: Not reported **Date Ended Current:** Not reported

Owner/Operator Address: 12581 SOFTWIND DR

MORENO VALLEY, CA 92553 Owner/Operator City, State, Zip:

Owner/Operator Telephone: 562-335-5723 Owner/Operator Telephone Ext: Not reported Owner/Operator Fax: Not reported Owner/Operator Email: Not reported

Owner/Operator Indicator: Owner

Owner/Operator Name: **EUNICESA THOMAS**

Legal Status: Other **Date Became Current:** Not reported Date Ended Current: Not reported

12581 SOFTWIND DR Owner/Operator Address: Owner/Operator City, State, Zip: MORENO VALLEY, CA 92553

Owner/Operator Telephone: 562-335-5723 Owner/Operator Telephone Ext: Not reported Owner/Operator Fax: Not reported Owner/Operator Email: Not reported

Historic Generators:

Receive Date: 20210624

EUNICESA THOMAS Handler Name:

Federal Waste Generator Description: Not a generator, verified

Not reported State District Owner:

Large Quantity Handler of Universal Waste: No Recognized Trader Importer: No Recognized Trader Exporter: No Spent Lead Acid Battery Importer: No Spent Lead Acid Battery Exporter: No Current Record: Yes Non Storage Recycler Activity: No Electronic Manifest Broker: No

List of NAICS Codes and Descriptions:

56299 NAICS Code:

NAICS Description: ALL OTHER WASTE MANAGEMENT SERVICES

Facility Has Received Notices of Violations:

No Violations Found Violations:

Evaluation Action Summary:

Evaluations: No Evaluations Found

Direction Distance

Distance EDR ID Number Elevation Site EDR ID Number Database(s) EPA ID Number

G51 EUNICESA THOMAS RCRA NonGen / NLR 1026798882
SSE 12581 SOFT WIND DRIVE CAC003110682

1/8-1/4 MORENO VALLEY, CA 92553

0.188 mi.

993 ft. Site 2 of 2 in cluster G

Relative: RCRA NonGen / NLR:
Lower Date Form Received by Agency:

Lower Date Form Received by Agency: 20210318

Actual: Handler Name: EUNICESA THOMAS

1635 ft.Handler Address:12581 SOFT WIND DRIVEHandler City, State, Zip:MORENO VALLEY, CA 92553EPA ID:CAC003110682

EPA ID: CAC003110682
Contact Name: EUNICESA THOMAS
Contact Address: 12581 SOFT WIND DRIVE
Contact City, State, Zip: MORENO VALLEY, CA 92553
Contact Telephone: 562-335-5723

Contact Fax: Not reported

Contact Email: EUNICESAT@YAHOO.COM

Contact Title: Not reported EPA Region: 09

Land Type: Not reported

Federal Waste Generator Description: Not a generator, verified

Non-Notifier:

Biennial Report Cycle:

Accessibility:

Active Site Indicator:

State District Owner:

State District:

Not reported

Not reported

Not reported

Not reported

Not reported

Mailing Address: 12581 SOFT WIND DRIVE Mailing City, State, Zip: MORENO VALLEY, CA 92553

Owner Name: EUNICESA THOMAS

Owner Type: Other

Operator Name: EUNICESA THOMAS

Operator Type: Other Short-Term Generator Activity: No Importer Activity: No Mixed Waste Generator: No Transporter Activity: No Transfer Facility Activity: No Recycler Activity with Storage: No Small Quantity On-Site Burner Exemption: No Smelting Melting and Refining Furnace Exemption: No **Underground Injection Control:** No Off-Site Waste Receipt: No Universal Waste Indicator: No Universal Waste Destination Facility: No Federal Universal Waste: No

Active Site Fed-Reg Treatment Storage and Disposal Facility:
Active Site Converter Treatment storage and Disposal Facility:
Active Site State-Reg Treatment Storage and Disposal Facility:
Not reported
Not reported

Active Site State-Reg Handler:

Federal Facility Indicator:

Hazardous Secondary Material Indicator:

Not reported
N

Sub-Part K Indicator:

Commercial TSD Indicator:

No
No

Commercial TSD Indicator:

Treatment Storage and Disposal Type:

2018 GPRA Permit Baseline:

2018 GPRA Renewals Baseline:

Permit Renewals Workload Universe:

No Not reported

Not on the Baseline

Not reported

Distance Elevation Site EDR ID Number

Database(s) EPA ID Number

EUNICESA THOMAS (Continued)

1026798882

Permit Workload Universe:

Permit Progress Universe:

Post-Closure Workload Universe:

Closure Workload Universe:

Not reported
Not reported
Not reported

202 GPRA Corrective Action Baseline:

Corrective Action Workload Universe:

Subject to Corrective Action Universe:

No
Non-TSDFs Where RCRA CA has Been Imposed Universe:

TSDFs Potentially Subject to CA Under 3004 (u)/(v) Universe:

No
TSDFs Only Subject to CA under Discretionary Auth Universe:

No

Corrective Action Priority Ranking: No NCAPS ranking

Environmental Control Indicator:

Institutional Control Indicator:

Human Exposure Controls Indicator:

N/A

Groundwater Controls Indicator:

N/A

Operating TSDF Universe:

Full Enforcement Universe:

Not reported

Not reported

Significant Non-Complier Universe: No Unaddressed Significant Non-Complier Universe: No Addressed Significant Non-Complier Universe: No Significant Non-Complier With a Compliance Schedule Universe: No

Financial Assurance Required: Not reported Handler Date of Last Change: 20210322 Recognized Trader-Importer: No Recognized Trader-Exporter: No Importer of Spent Lead Acid Batteries: No Exporter of Spent Lead Acid Batteries: No Recycler Activity Without Storage: No Manifest Broker: No Sub-Part P Indicator: No

Handler - Owner Operator:

Owner/Operator Indicator: Owner

Owner/Operator Name: EUNICESA THOMAS

Legal Status: Other
Date Became Current: Not reported
Date Ended Current: Not reported

Owner/Operator Address: 12581 SOFT WIND DRIVE Owner/Operator City, State, Zip: MORENO VALLEY, CA 92553

Owner/Operator Telephone: 562-335-5723
Owner/Operator Telephone Ext: Not reported
Owner/Operator Fax: Not reported
Owner/Operator Email: Not reported

Owner/Operator Indicator: Operator

Owner/Operator Name: EUNICESA THOMAS

Legal Status:OtherDate Became Current:Not reportedDate Ended Current:Not reported

Owner/Operator Address: 12581 SOFT WIND DRIVE
Owner/Operator City, State, Zip: MORENO VALLEY, CA 92553

Owner/Operator Telephone: 562-335-5723
Owner/Operator Telephone Ext: Not reported
Owner/Operator Fax: Not reported
Owner/Operator Email: Not reported

Direction Distance

EDR ID Number Elevation Site Database(s) **EPA ID Number**

EUNICESA THOMAS (Continued)

1026798882

1026494431

CAR000315861

Historic Generators:

Receive Date: 20210318

Handler Name: **EUNICESA THOMAS**

Federal Waste Generator Description: Not a generator, verified

State District Owner: Not reported

Large Quantity Handler of Universal Waste: No Recognized Trader Importer: No Recognized Trader Exporter: No Spent Lead Acid Battery Importer: No Spent Lead Acid Battery Exporter: No Current Record: Yes Non Storage Recycler Activity: Nο Electronic Manifest Broker: No

List of NAICS Codes and Descriptions:

NAICS Code: 56299

NAICS Description: ALL OTHER WASTE MANAGEMENT SERVICES

Facility Has Received Notices of Violations:

Violations: No Violations Found

Evaluation Action Summary:

Evaluations: No Evaluations Found

H52 IEH AUTO PARTS, LLC DBA AUTO PLUS #724 RCRA-SQG

SE 23470 SUNNY MEAD BLVD 1/8-1/4 **MORENO VALLEY, CA 92553**

Site 1 of 3 in cluster H

0.195 mi. 1029 ft.

RCRA-SQG: Relative:

Lower Date Form Received by Agency: 20210225 IEH AUTO PARTS, LLC DBA AUTO PLUS #724 Handler Name: Actual:

1648 ft. Handler Address: 23470 SUNNY MEAD BLVD

Handler City, State, Zip: MORENO VALLEY, CA 92553

EPA ID: CAR000315861 Contact Name: ANGELA BANKS

Contact Address: WEST ALLEGHENY AVENUE Contact City, State, Zip: PHILADELPHIA, PA 19132

Contact Telephone: 215-430-9645 Contact Fax: Not reported

ANGELA BANKS@PEPBOYS.COM Contact Email:

Contact Title: DIRECTOR OF ENVIRONMENTAL COMPLIANCE

EPA Region: 09 Land Type: Private

Federal Waste Generator Description: **Small Quantity Generator**

Not reported Non-Notifier: Biennial Report Cycle: Not reported Accessibility: Not reported Active Site Indicator: Handler Activities State District Owner: Not reported State District: Not reported

WEST ALLEGHENY AVENUE Mailing Address: PHILADELPHIA, PA 19132 Mailing City, State, Zip:

Owner Name: **NEW VAS LLC**

Distance Elevation Site EDR ID Number

Database(s) EPA ID Number

IEH AUTO PARTS, LLC DBA AUTO PLUS #724 (Continued)

1026494431

Owner Type: Private

Operator Name: IEH AUTO PARTS, LLC

Operator Type: Private Short-Term Generator Activity: No Importer Activity: No Mixed Waste Generator: No Transporter Activity: No Transfer Facility Activity: Nο Recycler Activity with Storage: No Small Quantity On-Site Burner Exemption: No

Small Quantity On-Site Burner Exemption:

Smelting Melting and Refining Furnace Exemption:

Underground Injection Control:

No

Off-Site Waste Receipt:

Universal Waste Indicator:

Universal Waste Destination Facility:

Federal Universal Waste:

No

Active Site Fed-Reg Treatment Storage and Disposal Facility:
Active Site Converter Treatment storage and Disposal Facility:
Active Site State-Reg Treatment Storage and Disposal Facility:
Not reported
Not reported

Active Site State-Reg Handler: ---

Federal Facility Indicator: Not reported

Hazardous Secondary Material Indicator: N

Sub-Part K Indicator: Not reported Commercial TSD Indicator: No

Treatment Storage and Disposal Type: Not reported

2018 GPRA Permit Baseline:

2018 GPRA Renewals Baseline:

Permit Renewals Workload Universe:

Permit Workload Universe:

Not on the Baseline

Not reported

Not reported

Permit Workload Universe:

Permit Progress Universe:

Not reported

202 GPRA Corrective Action Baseline:

Corrective Action Workload Universe:

No Subject to Corrective Action Universe:

No Non-TSDFs Where RCRA CA has Been Imposed Universe:

No TSDFs Potentially Subject to CA Under 3004 (u)/(v) Universe:

No TSDFs Only Subject to CA under Discretionary Auth Universe:

No

Corrective Action Priority Ranking:

No NCAPS ranking

Environmental Control Indicator:

Institutional Control Indicator:

Human Exposure Controls Indicator:

No
Horoundwater Controls Indicator:

N/A

Operating TSDF Universe:

Full Enforcement Universe:

Not reported
Not reported

Significant Non-Complier Universe: No Unaddressed Significant Non-Complier Universe: No Addressed Significant Non-Complier Universe: No Significant Non-Complier With a Compliance Schedule Universe: No

Financial Assurance Required: Not reported Handler Date of Last Change: 20210303 Recognized Trader-Importer: No Recognized Trader-Exporter: No Importer of Spent Lead Acid Batteries: No Exporter of Spent Lead Acid Batteries: No Recycler Activity Without Storage: No Manifest Broker: No

Distance Elevation

on Site Database(s) EPA ID Number

No

IEH AUTO PARTS, LLC DBA AUTO PLUS #724 (Continued)

1026494431

EDR ID Number

Sub-Part P Indicator:

Hazardous Waste Summary:

Waste Code: D001

Waste Description: IGNITABLE WASTE

Handler - Owner Operator:

Owner/Operator Indicator: Operator

Owner/Operator Name: IEH AUTO PARTS, LLC

Legal Status: Private
Date Became Current: Not reported
Date Ended Current: Not reported

Owner/Operator Address: 3111 WEST ALLEGHENY AVENUE

Owner/Operator City, State, Zip: PHILADELPHIA, PA 19132

Owner/Operator Telephone:

Owner/Operator Telephone Ext:

Owner/Operator Fax:

Owner/Operator Email:

Not reported

Not reported

Not reported

Owner/Operator Indicator:
Owner/Operator Name:

Legal Status:
Date Became Current:
Date Ended Current:

Not reported
Not reported

Owner/Operator Address: 2100 NORTH OCEAN BLVD
Owner/Operator City, State, Zip: FORT LAUDERDALE, FL 33305

Owner/Operator Telephone: 718-353-3900
Owner/Operator Telephone Ext: Not reported
Owner/Operator Fax: Not reported
Owner/Operator Email: Not reported

Owner/Operator Indicator: Operator

Owner/Operator Name: IEH AUTO PARTS, LLC

Legal Status:PrivateDate Became Current:Not reportedDate Ended Current:Not reported

Owner/Operator Address: 3111 WEST ALLEGHENY AVENUE

Owner/Operator City,State,Zip: PHILADELPHIA, PA 19132

Owner/Operator Telephone:

Owner/Operator Telephone Ext:

Owner/Operator Fax:

Owner/Operator Email:

Not reported

Not reported

Not reported

Owner/Operator Indicator:
Owner/Operator Name:

Legal Status:
Date Became Current:
Date Ended Current:

Not reported
Not reported

Owner/Operator Address: 2100 NORTH OCEAN BLVD
Owner/Operator City, State, Zip: FORT LAUDERDALE, FL 33305

Owner/Operator Telephone: 718-353-3900
Owner/Operator Telephone Ext: Not reported
Owner/Operator Fax: Not reported
Owner/Operator Email: Not reported

Direction Distance

Distance Elevation Site EDR ID Number

Database(s) EPA ID Number

IEH AUTO PARTS, LLC DBA AUTO PLUS #724 (Continued)

1026494431

Historic Generators:

Receive Date: 20201202 Handler Name: IEH AUTO PARTS, LLC DBA AUTO PLUS #724

Federal Waste Generator Description: Large Quantity Generator

State District Owner: Not reported

Large Quantity Handler of Universal Waste: No Recognized Trader Importer: No Recognized Trader Exporter: No Spent Lead Acid Battery Importer: No Spent Lead Acid Battery Exporter: No Current Record: No Non Storage Recycler Activity: Nο Electronic Manifest Broker: No

Receive Date: 20210225
Handler Name: IEH AUTO PARTS, LLC DBA AUTO PLUS #724
Federal Waste Generator Description: Small Quantity Generator

State District Owner: Not reported

Large Quantity Handler of Universal Waste: No Recognized Trader Importer: No Recognized Trader Exporter: No Spent Lead Acid Battery Importer: No Spent Lead Acid Battery Exporter: No Current Record: Yes Non Storage Recycler Activity: No Electronic Manifest Broker: No

List of NAICS Codes and Descriptions:

NAICS Code: 441310

NAICS Description: AUTOMOTIVE PARTS AND ACCESSORIES STORES

Facility Has Received Notices of Violations:

Violations: No Violations Found

Evaluation Action Summary:

Evaluations: No Evaluations Found

H53 PEP BOYS MANNY, MOE & JACK #724 CERS HAZ WASTE

SE 23470 SUNNYMEAD BLVD 1/8-1/4 MORENO VALLEY, CA 92557

0.195 mi.

1029 ft. Site 2 of 3 in cluster H

Relative: CERS HAZ WASTE:

Lower Name: PEP BOYS MANNY, MOE & JACK #724

Actual: Address: 23470 SUNNYMEAD BLVD
1648 ft. City,State,Zip: MORENO VALLEY, CA 92557

Site ID: 399255 CERS ID: 10316158

CERS Description: Hazardous Waste Generator

CERS:

Name: PEP BOYS MANNY, MOE & JACK #724

Address: 23470 SUNNYMEAD BLVD

S123075578

N/A

CERS

Direction Distance

Elevation Site Database(s) EPA ID Number

PEP BOYS MANNY, MOE & JACK #724 (Continued)

City, State, Zip: MORENO VALLEY, CA 92557

Site ID: 399255 CERS ID: 10316158

CERS Description: Chemical Storage Facilities

Evaluation:

Eval General Type: Compliance Evaluation Inspection

Eval Date: 01-12-2015

Violations Found: No

Eval Type: Routine done by local agency

Eval Notes: Not reported

Eval Division: Riverside County Department of Env Health

Eval Program: HMRRP Eval Source: CERS,

Eval General Type: Compliance Evaluation Inspection

Eval Date: 01-12-2015

Violations Found: No

Eval Type: Routine done by local agency

Eval Notes: Not reported

Eval Division: Riverside County Department of Env Health

Eval Program: HW Eval Source: CERS,

Eval General Type: Compliance Evaluation Inspection

Eval Date: 03-25-2021

Violations Found: No

Eval Type: Routine done by local agency

Eval Notes: Facility is an auto retail parts shop and contains an auto service

center. Hazardous waste streams include, but not limited to the following; Used Oil, Spent Antifreeze, Used Filters, Brake Fluids, and

Universal Waste.

Eval Division: Riverside County Department of Env Health

Eval Program: HW Eval Source: CERS,

Eval General Type: Compliance Evaluation Inspection

Eval Date: 03-25-2021

Violations Found: No

Eval Type: Routine done by local agency

Eval Notes: Facility is an auto retail parts shop and contains an auto service

center. Facility handles motor oils for auto servicing.

Eval Division: Riverside County Department of Env Health

Eval Program: HMRRP Eval Source: CERS,

Eval General Type: Compliance Evaluation Inspection

Eval Date: 04-12-2018

Violations Found: No

Eval Type: Routine done by local agency

Eval Notes: Not reported

Eval Division: Riverside County Department of Env Health

Eval Program: HW Eval Source: CERS,

Affiliation:

Affiliation Type Desc: CUPA District

EDR ID Number

S123075578

Direction Distance

Elevation Site Database(s) EPA ID Number

PEP BOYS MANNY, MOE & JACK #724 (Continued)

S123075578

EDR ID Number

Entity Name: Riverside Cnty Env Health

Entity Title: Not reported

Affiliation Address: 4065 County Circle Drive, Room 104

Affiliation City: Riverside
Affiliation State: CA

Affiliation Country: Not reported Affiliation Zip: 92503

Affiliation Phone: (951) 358-5055,

Affiliation Type Desc: **Document Preparer Entity Name:** David Abraham Entity Title: Not reported Affiliation Address: Not reported Affiliation City: Not reported Affiliation State: Not reported Affiliation Country: Not reported Affiliation Zip: Not reported

Affiliation Phone: ,

Affiliation Type Desc: Identification Signer Entity Name: David Abraham

Entity Title: California EHS Manager

Affiliation Address: Not reported
Affiliation City: Not reported
Affiliation State: Not reported
Affiliation Country: Not reported
Affiliation Zip: Not reported

Affiliation Phone: ,

Affiliation Type Desc: Operator

Entity Name: Pep Boys - Manny, Moe & Jack

Entity Title: Not reported
Affiliation Address: Not reported
Affiliation City: Not reported
Affiliation State: Not reported
Affiliation Country: Not reported
Affiliation Zip: Not reported
Affiliation Phone: (215) 430-9226,

Affiliation Type Desc: Parent Corporation

Entity Name: Pep Boys- Manny, Moe & Jack

Entity Title: Not reported
Affiliation Address: Not reported
Affiliation City: Not reported
Affiliation State: Not reported
Affiliation Country: Not reported
Affiliation Zip: Not reported

Affiliation Phone:

Affiliation Type Desc: Environmental Contact Entity Name: David Abraham Entity Title: Not reported

Affiliation Address: 3111 W Allegheny Avenue, Attn: Environmental Department

Affiliation City: Philadelphia

Affiliation State: PA

Affiliation Country: Not reported Affiliation Zip: 19132

Direction Distance

EDR ID Number Elevation Site **EPA ID Number** Database(s)

PEP BOYS MANNY, MOE & JACK #724 (Continued)

S123075578

Affiliation Phone:

Facility Mailing Address Affiliation Type Desc: Entity Name: Mailing Address **Entity Title:** Not reported

Affiliation Address: 3111 W Allegheny Avenue, Attn: Environmental Department

Affiliation City: Philadelphia

Affiliation State:

Affiliation Country: Not reported Affiliation Zip: 19132 Affiliation Phone:

Affiliation Type Desc: Legal Owner

Entity Name: Pep Boys - Manny, Moe & Jack

Entity Title: Not reported

Affiliation Address: 3111 W Allegheny Avenue, Attn: Environmental Department

Affiliation City: Philadelphia

Affiliation State: PΑ

United States Affiliation Country: Affiliation Zip: 19132

Affiliation Phone: (215) 430-9095,

H54 PEP BOYS #724 RCRA-LQG 1000105155 SE 23470 SUNNY MEAD BLVD CAD982416059

1/8-1/4 **MORENO VALLEY, CA 92553**

0.195 mi.

1029 ft. Site 3 of 3 in cluster H

Relative: RCRA-LQG:

Date Form Received by Agency: Lower 20201210

Handler Name: PEP BOYS #724 Actual:

23470 SUNNY MEAD BLVD 1648 ft. Handler Address: Handler City, State, Zip: MORENO VALLEY, CA 92553

EPA ID: CAD982416059

Contact Name: ANGELA BANKS Contact Address: W ALLEGHENY AVE Contact City, State, Zip: PHILADELPHIA, PA 19132

Contact Telephone: 215-430-9645 Contact Fax: Not reported

Contact Email: ANGELA_BANKS@PEPBOYS.COM DIRECTOR OF ENVIRONMENTAL COMPLIANCE

Contact Title: EPA Region: 09 Private Land Type:

Federal Waste Generator Description: Large Quantity Generator

Non-Notifier: Not reported Biennial Report Cycle: Not reported Accessibility: Not reported Active Site Indicator: Handler Activities

State District Owner: CA State District:

W ALLEGHENY AVE Mailing Address: Mailing City, State, Zip: PHILADELPHIA, PA 19132

NEW VAS LLC Owner Name: Owner Type: Private

THE PEP BOYS - MANNY, MOE & JACK OF CALIFORNIA Operator Name:

Operator Type: Private Short-Term Generator Activity: No

Distance Elevation Site

EDR ID Number EPA ID Number Database(s)

PEP BOYS #724 (Continued)

1000105155

Importer Activity: No Mixed Waste Generator: No Transporter Activity: Nο Transfer Facility Activity: No Recycler Activity with Storage: Nο Small Quantity On-Site Burner Exemption: No Smelting Melting and Refining Furnace Exemption: No **Underground Injection Control:** Nο Off-Site Waste Receipt: No Universal Waste Indicator: No Universal Waste Destination Facility: No Federal Universal Waste: No

Active Site Fed-Reg Treatment Storage and Disposal Facility: Not reported Active Site Converter Treatment storage and Disposal Facility: Not reported Active Site State-Reg Treatment Storage and Disposal Facility: Not reported

Active Site State-Reg Handler:

Federal Facility Indicator: Not reported

Hazardous Secondary Material Indicator: Ν

Sub-Part K Indicator: Not reported

Commercial TSD Indicator: No

Treatment Storage and Disposal Type: Not reported

2018 GPRA Permit Baseline: Not on the Baseline 2018 GPRA Renewals Baseline: Not on the Baseline Permit Renewals Workload Universe: Not reported Permit Workload Universe: Not reported Permit Progress Universe: Not reported Post-Closure Workload Universe: Not reported Closure Workload Universe: Not reported

202 GPRA Corrective Action Baseline: No Corrective Action Workload Universe: No Subject to Corrective Action Universe: No Non-TSDFs Where RCRA CA has Been Imposed Universe: No TSDFs Potentially Subject to CA Under 3004 (u)/(v) Universe: No TSDFs Only Subject to CA under Discretionary Auth Universe:

Corrective Action Priority Ranking: No NCAPS ranking

Environmental Control Indicator: No Institutional Control Indicator: No Human Exposure Controls Indicator: N/A Groundwater Controls Indicator: N/A

Operating TSDF Universe: Not reported Full Enforcement Universe: Not reported

Significant Non-Complier Universe: No Unaddressed Significant Non-Complier Universe: No Addressed Significant Non-Complier Universe: No Significant Non-Complier With a Compliance Schedule Universe: No

Financial Assurance Required: Not reported Handler Date of Last Change: 20201215 Recognized Trader-Importer: No

Recognized Trader-Exporter: No Importer of Spent Lead Acid Batteries: Nο Exporter of Spent Lead Acid Batteries: No Recycler Activity Without Storage: No Manifest Broker: No Sub-Part P Indicator: No

Distance Elevation Site EDR ID Number

Database(s) EPA ID Number

PEP BOYS #724 (Continued) 1000105155

Hazardous Waste Summary:

Waste Code: D001

Waste Description: IGNITABLE WASTE

Handler - Owner Operator:
Owner/Operator Indicator:

Owner/Operator Name: THE PEP BOYS - MANNY, MOE & JACK OF CALIFORNIA

Operator

Legal Status: Private
Date Became Current: 19880114
Date Ended Current: Not reported

Owner/Operator Address: 3111 W ALLEGHENY AVE
Owner/Operator City, State, Zip: PHILADELPHIA, PA 19132

Owner/Operator Telephone: 215-430-9000
Owner/Operator Telephone Ext: Not reported
Owner/Operator Fax: Not reported

Owner/Operator Email: ANGELA_BANKS@PEPBOYS.COM

Owner/Operator Indicator: Owner

Owner/Operator Name: PEP BOYS OF CALIFORNIA

Legal Status: Private
Date Became Current: Not reported
Date Ended Current: Not reported
Owner/Operator Address: NOT REQUIRED

Owner/Operator City, State, Zip: NOT REQUIRED, ME 99999

Owner/Operator Telephone: 415-555-1212
Owner/Operator Telephone Ext: Not reported
Owner/Operator Fax: Not reported
Owner/Operator Email: Not reported

Owner/Operator Indicator:
Owner/Operator Name:

Legal Status:
Date Became Current:
Date Ended Current:

Not reported
Not reported

Owner/Operator Address: 2100 NORTH OCEAN BLVD
Owner/Operator City, State, Zip: FORT LAUDERDALE, FL 33305

Owner/Operator Telephone: 718-353-3900
Owner/Operator Telephone Ext: Not reported
Owner/Operator Fax: Not reported
Owner/Operator Email: Not reported

Historic Generators:

Receive Date: 19871201

Handler Name: PEP BOYS #124

Federal Waste Generator Description: Large Quantity Generator

State District Owner:

Large Quantity Handler of Universal Waste:

No
Recognized Trader Importer:

No
Recognized Trader Exporter:

No
Spent Lead Acid Battery Importer:

No
Spent Lead Acid Battery Exporter:

No
Current Record:

No

Non Storage Recycler Activity: Not reported Electronic Manifest Broker: Not reported

Receive Date: 20201210

Direction Distance

EDR ID Number Elevation Site Database(s) **EPA ID Number**

PEP BOYS #724 (Continued)

1000105155

Handler Name: PEP BOYS #724

Large Quantity Generator Federal Waste Generator Description:

State District Owner: CA Large Quantity Handler of Universal Waste: No Recognized Trader Importer: No Recognized Trader Exporter: No Spent Lead Acid Battery Importer: No Spent Lead Acid Battery Exporter: Nο Current Record: Yes Non Storage Recycler Activity: No Electronic Manifest Broker: No

List of NAICS Codes and Descriptions:

NAICS Code: 441310

NAICS Description: AUTOMOTIVE PARTS AND ACCESSORIES STORES

NAICS Code: 811111

NAICS Description: GENERAL AUTOMOTIVE REPAIR

Facility Has Received Notices of Violation:

Found Violation: No

Agency Which Determined Violation: Not reported Violation Short Description: Not reported Not reported Date Violation was Determined: Not reported Actual Return to Compliance Date: Return to Compliance Qualifier: Not reported Violation Responsible Agency: Not reported Scheduled Compliance Date: Not reported Enforcement Identifier: Not reported Date of Enforcement Action: Not reported Enforcement Responsible Agency: Not reported **Enforcement Docket Number:** Not reported **Enforcement Attorney:** Not reported Not reported Corrective Action Component: Not reported Appeal Initiated Date: Appeal Resolution Date: Not reported Disposition Status Date: Not reported **Disposition Status:** Not reported Disposition Status Description: Not reported

Consent/Final Order Sequence Number:Not reported

Consent/Final Order Respondent Name: Not reported Consent/Final Order Lead Agency: Not reported

Enforcement Type: Not reported

Enforcement Responsible Person: Not reported

Enforcement Responsible Sub-Organization: Not reported

SEP Sequence Number: Not reported

SEP Expenditure Amount: Not reported SEP Scheduled Completion Date: Not reported SEP Actual Date: Not reported SEP Defaulted Date: Not reported SEP Type: Not reported SEP Type Description: Not reported Proposed Amount: Not reported Final Monetary Amount: Not reported Paid Amount: Not reported Final Count: Not reported

Direction Distance

EDR ID Number Elevation Site Database(s) **EPA ID Number**

PEP BOYS #724 (Continued) 1000105155

Final Amount: Not reported

Evaluation Action Summary:

Evaluation Date: 19920628

Evaluation Responsible Agency: State Contractor/Grantee

Found Violation:

COMPLIANCE EVALUATION INSPECTION ON-SITE Evaluation Type Description:

Evaluation Responsible Person Identifier: R9

Evaluation Responsible Sub-Organization: Not reported Actual Return to Compliance Date: Not reported Scheduled Compliance Date: Not reported Date of Request: Not reported Date Response Received: Not reported Request Agency: Not reported Former Citation: Not reported

RCRA-SQG 1008879968 **HOME DEPOT 0616** 55 WNW 12255 PIGEON PASS RD **CERS HAZ WASTE** CAR000168328

1/8-1/4 **MORENO VALLEY, CA 92557 HAZNET** 0.202 mi. **CERS HWTS** 1067 ft.

Relative: RCRA-SQG:

Higher Date Form Received by Agency: 20210809

Handler Name: **HOME DEPOT 0616** Actual:

12255 PIGEON PASS RD Handler Address: 1683 ft. Handler City, State, Zip: MORENO VALLEY, CA 92557

EPA ID: CAR000168328 ASHLEY CAMPBELL Contact Name: Contact Address: CHEMICAL RD Contact City, State, Zip: PASADENA, TX 77507

Contact Telephone: 281-842-0809 Contact Fax: Not reported

Contact Email: ACAMPBELL@HARSCO.COM Contact Title: **COMPLIANCE & REGULATORY AFFAIRS SPECIALIST**

EPA Region: 09 Land Type: Private

Federal Waste Generator Description: Small Quantity Generator

Non-Notifier: Not reported Biennial Report Cycle: Not reported Accessibility: Not reported Active Site Indicator: Handler Activities State District Owner: Not reported State District: Not reported

Mailing Address: GREY HAWK CT, SUITE 200 Mailing City, State, Zip: CARLSBAD, CA 92010 Owner Name: HOME DEPOT USA

Owner Type: Private

Operator Name: HOME DEPOT USA

Operator Type: Private Short-Term Generator Activity: No Importer Activity: No Mixed Waste Generator: No Transporter Activity: No Transfer Facility Activity: No Recycler Activity with Storage: Nο

Distance
Elevation Site Database(s)

HOME DEPOT 0616 (Continued) 1008879968

 Small Quantity On-Site Burner Exemption:
 No

 Smelting Melting and Refining Furnace Exemption:
 No

 Underground Injection Control:
 No

 Off-Site Waste Receipt:
 No

 Universal Waste Indicator:
 No

 Universal Waste Destination Facility:
 No

 Federal Universal Waste:
 No

Active Site Fed-Reg Treatment Storage and Disposal Facility:
Active Site Converter Treatment storage and Disposal Facility:
Active Site State-Reg Treatment Storage and Disposal Facility:
Not reported
Not reported

Active Site State-Reg Handler: --

Federal Facility Indicator: Not reported

Hazardous Secondary Material Indicator: N

Sub-Part K Indicator: Not reported

Commercial TSD Indicator: No

Treatment Storage and Disposal Type: Not reported Not on the Baseline 2018 GPRA Permit Baseline: 2018 GPRA Renewals Baseline: Not on the Baseline Permit Renewals Workload Universe: Not reported Permit Workload Universe: Not reported Permit Progress Universe: Not reported Post-Closure Workload Universe: Not reported Closure Workload Universe: Not reported

202 GPRA Corrective Action Baseline:

Corrective Action Workload Universe:

No Subject to Corrective Action Universe:

No Non-TSDFs Where RCRA CA has Been Imposed Universe:

TSDFs Potentially Subject to CA Under 3004 (u)/(v) Universe:

No TSDFs Only Subject to CA under Discretionary Auth Universe:

No

Corrective Action Priority Ranking: No NCAPS ranking

Environmental Control Indicator:

Institutional Control Indicator:

No
Human Exposure Controls Indicator:

N/A
Groundwater Controls Indicator:

N/A

Operating TSDF Universe:

Full Enforcement Universe:

Not reported
Not reported

Significant Non-Complier Universe: No Unaddressed Significant Non-Complier Universe: No Addressed Significant Non-Complier Universe: No Significant Non-Complier With a Compliance Schedule Universe: No

Financial Assurance Required: Not reported Handler Date of Last Change: 20210812 Recognized Trader-Importer: No Recognized Trader-Exporter: No Importer of Spent Lead Acid Batteries: No Exporter of Spent Lead Acid Batteries: No Recycler Activity Without Storage: No Manifest Broker: No Sub-Part P Indicator: No

Hazardous Waste Summary:

Waste Code: D001

Waste Description: IGNITABLE WASTE

Waste Code: D002

Waste Description: CORROSIVE WASTE

EDR ID Number

EPA ID Number

Direction Distance

EDR ID Number Elevation **EPA ID Number** Site Database(s)

HOME DEPOT 0616 (Continued)

1008879968

Waste Code: D003

REACTIVE WASTE Waste Description:

D005 Waste Code: Waste Description: **BARIUM**

Waste Code: D006 Waste Description: **CADMIUM**

Waste Code: D007 Waste Description: **CHROMIUM**

Waste Code: D008 Waste Description: LEAD

Waste Code: D009 **MERCURY** Waste Description:

Waste Code: D010 Waste Description: **SELENIUM**

Waste Code: D011 Waste Description: SILVER

Waste Code: D016

Waste Description: 2,4-D (2,4-DICHLOROPHENOXYACETIC ACID)

Waste Code: D018 Waste Description: **BENZENE**

D035 Waste Code:

Waste Description: METHYL ETHYL KETONE

Waste Code:

THE FOLLOWING SPENT NONHALOGENATED SOLVENTS: XYLENE, ACETONE, ETHYL Waste Description:

ACETATE, ETHYL BENZENE, ETHYL ETHER, METHYL ISOBUTYL KETONE, N-BUTYL

ALCOHOL, CYCLOHEXANONE, AND METHANOL; ALL SPENT SOLVENT MIXTURES/BLENDS CONTAINING, BEFORE USE, ONLY THE ABOVE SPENT NONHALOGENATED SOLVENTS; AND ALL SPENT SOLVENT MIXTURES/BLENDS CONTAINING, BEFORE USE, ONE OR MORE OF THE ABOVE NONHALOGENATED SOLVENTS, AND A TOTAL OF TEN PERCENT OR MORE (BY VOLUME) OF ONE OR MORE OF THOSE SOLVENTS LISTED IN F001, F002, F004, AND F005; AND STILL BOTTOMS FROM THE RECOVERY OF THESE SPENT SOLVENTS AND SPENT SOLVENT

MIXTURES.

Waste Code: F005

Waste Description: THE FOLLOWING SPENT NONHALOGENATED SOLVENTS: TOLUENE, METHYL ETHYL

KETONE, CARBON DISULFIDE, ISOBUTANOL, PYRIDINE, BENZENE,

2-ETHOXYETHANOL, AND 2-NITROPROPANE; ALL SPENT SOLVENT MIXTURES/BLENDS CONTAINING, BEFORE USE, A TOTAL OF TEN PERCENT OR MORE (BY VOLUME) OF ONE OR MORE OF THE ABOVE NONHALOGENATED SOLVENTS OR THOSE SOLVENTS LISTED IN F001, F002, OR F004; AND STILL BOTTOMS FROM THE RECOVERY OF

THESE SPENT SOLVENTS AND SPENT SOLVENT MIXTURES.

Waste Code:

2-PROPANONE (I) (OR) ACETONE (I) Waste Description:

Distance EDR ID Number
Elevation Site EDR ID Number
Database(s) EPA ID Number

HOME DEPOT 0616 (Continued)

1008879968

Waste Code: U240

Waste Description: 2,4-D, SALTS & ESTERS (OR) ACETIC ACID, (2,4-DICHLOROPHENOXY)-, SALTS

& ESTERS (OR) DICHLOROPHENOXYACETIC ACID 2,4-D

Waste Code: U279 Waste Description: U279

Handler - Owner Operator:

Owner/Operator Indicator: Operator

Owner/Operator Name: HOME DEPOT USA

Legal Status: Private

Date Became Current: 19910605

Date Ended Current: Not reported

Owner/Operator Address: 2455 PACES FERRY RD Owner/Operator City, State, Zip: ATLANTA, GA 30339

Owner/Operator Telephone:

Owner/Operator Telephone Ext:

Owner/Operator Fax:

Owner/Operator Email:

Not reported

Not reported

Not reported

Owner/Operator Indicator: Owner

Owner/Operator Name: HOME DEPOT USA

Legal Status: Private
Date Became Current: 19910605
Date Ended Current: Not reported

Owner/Operator Address: 2455 PACES FERRY RD
Owner/Operator City, State, Zip: ATLANTA, GA 30339

Owner/Operator Telephone:

Owner/Operator Telephone Ext:

Owner/Operator Fax:

Owner/Operator Email:

Not reported

Not reported

Not reported

Not reported

Owner/Operator Indicator: Operator

Owner/Operator Name: HOME DEPOT USA

Legal Status: Private Date Became Current: 19910605 Not reported Date Ended Current: Owner/Operator Address: Not reported Owner/Operator City, State, Zip: Not reported Owner/Operator Telephone: Not reported Owner/Operator Telephone Ext: Not reported Owner/Operator Fax: Not reported Owner/Operator Email: Not reported

Owner/Operator Indicator: Owner

Owner/Operator Name: HOME DEPOT USA

Legal Status:PrivateDate Became Current:19910605Date Ended Current:Not reported

Owner/Operator Address: 2455 PACES FERRY RD Owner/Operator City, State, Zip: ATLANTA, GA 30339

Owner/Operator Telephone:

Owner/Operator Telephone Ext:

Owner/Operator Fax:

Owner/Operator Email:

Not reported

Not reported

Not reported

MAP FINDINGS Map ID Direction

Distance

Elevation Site Database(s) **EPA ID Number**

HOME DEPOT 0616 (Continued)

1008879968

EDR ID Number

Historic Generators:

20050615 Receive Date: HOME DEPOT USA INC HD 0616 Handler Name:

Federal Waste Generator Description: **Small Quantity Generator**

State District Owner: Not reported

Large Quantity Handler of Universal Waste: No Recognized Trader Importer: No Recognized Trader Exporter: No Spent Lead Acid Battery Importer: No Spent Lead Acid Battery Exporter: No Current Record: No

Non Storage Recycler Activity: Not reported Electronic Manifest Broker: Not reported

Receive Date: 20210809

HOME DEPOT 0616 Handler Name:

Federal Waste Generator Description: Small Quantity Generator

State District Owner: Not reported

Large Quantity Handler of Universal Waste: No Recognized Trader Importer: No Recognized Trader Exporter: No Spent Lead Acid Battery Importer: No Spent Lead Acid Battery Exporter: No Current Record: Yes Non Storage Recycler Activity: No Electronic Manifest Broker: No

List of NAICS Codes and Descriptions:

NAICS Code: 44411

NAICS Description: HOME CENTERS

Facility Has Received Notices of Violations:

Violations: No Violations Found

Evaluation Action Summary:

Evaluations: No Evaluations Found

CERS HAZ WASTE:

Name: THE HOME DEPOT STORE #0616

Address: 12255 PIGEON PASS RD City, State, Zip: MORENO VALLEY, CA 92557

Site ID: 403757 10140185 CERS ID:

CERS Description: Hazardous Waste Generator

HAZNET:

HOME DEPOT #0616 Name: Address: 12255 PIGEON PASS RD

Address 2: Not reported

MORENO VALLEY, CA 775070000 City, State, Zip:

ASHLEY CAMPBELL Contact:

Telephone: 7139855472 Mailing Name: Not reported

Direction Distance

EDR ID Number Elevation Site **EPA ID Number** Database(s)

HOME DEPOT 0616 (Continued)

1008879968

Mailing Address: 9950 CHEMICAL ROAD

2019 Year:

CAR000168328 Gepaid: TSD EPA ID: NVD980895338

CA Waste Code: 331 - Off-specification, aged or surplus organics Disposal Method: H141 - Storage, Bulking, And/Or Transfer Off Site--No Treatment/Reovery (H010-H129) Or (H131-H135)

Tons: 0.88450

Year: 2019

CAR000168328 Gepaid: TSD EPA ID: CAD008364432

CA Waste Code: 791 - Liquids with pH <= 2

Disposal Method: H141 - Storage, Bulking, And/Or Transfer Off Site--No

Treatment/Reovery (H010-H129) Or (H131-H135)

Tons: 0.14650

Year: 2019

CAR000168328 Gepaid: TSD EPA ID: CAD980884183

CA Waste Code: 331 - Off-specification, aged or surplus organics Disposal Method: H141 - Storage, Bulking, And/Or Transfer Off Site--No

Treatment/Reovery (H010-H129) Or (H131-H135)

Tons: 0.01200

Year: 2019

Gepaid: CAR000168328 TSD EPA ID: NVD980895338

CA Waste Code: 214 - Unspecified solvent mixture

H141 - Storage, Bulking, And/Or Transfer Off Site--No Disposal Method:

Treatment/Reovery (H010-H129) Or (H131-H135)

Tons: 1.22000

2019 Year:

CAR000168328 Gepaid: TSD EPA ID: NVD980895338

CA Waste Code: 141 - Off-specification, aged or surplus inorganics

Disposal Method: H070 -Tons: 0.00400

2019 Year:

Gepaid: CAR000168328 TSD EPA ID: NVD980895338

CA Waste Code: 213 - Hydrocarbon solvents (benzene, hexane, Stoddard, Etc.)

Disposal Method: H141 - Storage, Bulking, And/Or Transfer Off Site--No Treatment/Reovery (H010-H129) Or (H131-H135)

0.05150

Tons:

2019 Year: Gepaid:

CAR000168328 TSD EPA ID: AZR000515924

CA Waste Code: 331 - Off-specification, aged or surplus organics Disposal Method: H141 - Storage, Bulking, And/Or Transfer Off Site--No Treatment/Reovery (H010-H129) Or (H131-H135)

Tons: 0.04700

Direction Distance

EDR ID Number Elevation Site Database(s) **EPA ID Number**

HOME DEPOT 0616 (Continued)

1008879968

Year: 2019

CAR000168328 Gepaid: TSD EPA ID: CAD008364432

CA Waste Code: 122 - Alkaline solution without metals pH >= 12.5 Disposal Method: H141 - Storage, Bulking, And/Or Transfer Off Site--No

Treatment/Reovery (H010-H129) Or (H131-H135)

Tons: 0.43200

Year: 2019

Gepaid: CAR000168328 CAD008364432 TSD EPA ID:

213 - Hydrocarbon solvents (benzene, hexane, Stoddard, Etc.) CA Waste Code:

H141 - Storage, Bulking, And/Or Transfer Off Site--No Disposal Method:

Treatment/Reovery (H010-H129) Or (H131-H135)

Tons: 0.02500

2019 Year:

CAR000168328 Gepaid: TSD EPA ID: CAD008364432

CA Waste Code: 331 - Off-specification, aged or surplus organics Disposal Method: H141 - Storage, Bulking, And/Or Transfer Off Site--No

Treatment/Reovery (H010-H129) Or (H131-H135)

Tons: 0.72450

> Click this hyperlink while viewing on your computer to access 111 additional CA HAZNET: record(s) in the EDR Site Report.

Additional Info:

2017 Year:

Gen EPA ID: CAR000168328

Shipment Date: 20171219 Creation Date: Not reported Receipt Date: Not reported Manifest ID: 001723781PSC Trans EPA ID: MNS000110924

STERICYCLE SPECIALTY WASTE SOLUTIONS INC Trans Name:

Trans 2 EPA ID: CAR000217554

CRUZ CONTAINERS LOGISTICS INC Trans 2 Name:

TSDF EPA ID: CAD008364432 Trans Name: **RHO CHEM LLC** TSDF Alt EPA ID: Not reported TSDF Alt Name: Not reported

Waste Code Description: 181 - Other inorganic solid waste Organics

RCRA Code:

Meth Code: H141 - Storage, Bulking, And/Or Transfer Off Site--No

Treatment/Reovery (H010-H129) Or (H131-H135)

Quantity Tons: 0.01 Waste Quantity: 20 Quantity Unit:

Additional Code 1: Not reported Additional Code 2: Not reported Additional Code 3: Not reported Additional Code 4: Not reported Additional Code 5: Not reported

Direction Distance

EDR ID Number Elevation Site Database(s) **EPA ID Number**

HOME DEPOT 0616 (Continued)

1008879968

Shipment Date: 20171219

8/23/2018 18:30:16 Creation Date: Receipt Date: 20171222

Manifest ID: 001723781PSC Trans EPA ID: MNS000110924

STERICYCLE SPECIALTY WASTE SOLUTIONS INC Trans Name:

Trans 2 EPA ID: CAR000217554

Trans 2 Name: CRUZ CONTAINERS LOGISTICS INC

TSDF EPA ID: CAD008364432 Trans Name: RHO CHEM LLC TSDF Alt EPA ID: Not reported TSDF Alt Name: Not reported

352 - Other organic solids Waste Code Description:

RCRA Code: Not reported

Meth Code: H141 - Storage, Bulking, And/Or Transfer Off Site--No

Treatment/Reovery (H010-H129) Or (H131-H135)

Quantity Tons: 0.3355 Waste Quantity: 671 Quantity Unit:

Additional Code 1: Not reported Additional Code 2: Not reported Additional Code 3: Not reported Additional Code 4: Not reported Additional Code 5: Not reported

Shipment Date: 20171219 Creation Date: Not reported Receipt Date: Not reported Manifest ID: 001723781PSC Trans EPA ID: MNS000110924

STERICYCLE SPECIALTY WASTE SOLUTIONS INC Trans Name:

Trans 2 EPA ID: CAR000217554

Trans 2 Name: CRUZ CONTAINERS LOGISTICS INC

TSDF EPA ID: CAD008364432 RHO CHEM LLC Trans Name: TSDF Alt EPA ID: Not reported Not reported TSDF Alt Name:

Waste Code Description: 352 - Other organic solids

RCRA Code: Not reported

Meth Code: H141 - Storage, Bulking, And/Or Transfer Off Site--No

Treatment/Reovery (H010-H129) Or (H131-H135)

Quantity Tons: 0.083 Waste Quantity: 166 Quantity Unit:

Additional Code 1: Not reported Additional Code 2: Not reported Additional Code 3: Not reported Additional Code 4: Not reported Additional Code 5: Not reported

Shipment Date: 20171219

Creation Date: 8/23/2018 18:30:16 Receipt Date: 20171222 Manifest ID: 001723781PSC

Trans EPA ID: MNS000110924

STERICYCLE SPECIALTY WASTE SOLUTIONS INC Trans Name:

Trans 2 EPA ID: CAR000217554

Direction Distance

EDR ID Number Elevation Site Database(s) **EPA ID Number**

HOME DEPOT 0616 (Continued)

1008879968

Trans 2 Name: CRUZ CONTAINERS LOGISTICS INC

CAD008364432 TSDF EPA ID: **RHO CHEM LLC** Trans Name: TSDF Alt EPA ID: Not reported TSDF Alt Name: Not reported

122 - Alkaline solution without metals (pH > 12.5 Waste Code Description:

RCRA Code: D002

Meth Code: H141 - Storage, Bulking, And/Or Transfer Off Site--No

Treatment/Reovery (H010-H129) Or (H131-H135)

Quantity Tons: 0.0205 Waste Quantity: 41 Quantity Unit: Р

Additional Code 1: Not reported Additional Code 2: Not reported Additional Code 3: Not reported Additional Code 4: Not reported Additional Code 5: Not reported

Shipment Date: 20171219

Creation Date: 8/23/2018 18:30:16 Receipt Date: 20171222 Manifest ID: 001723781PSC

Trans EPA ID: MNS000110924

Trans Name: STERICYCLE SPECIALTY WASTE SOLUTIONS INC

Trans 2 EPA ID: CAR000217554

Trans 2 Name: CRUZ CONTAINERS LOGISTICS INC

TSDF EPA ID: CAD008364432 Trans Name: **RHO CHEM LLC** TSDF Alt EPA ID: Not reported TSDF Alt Name: Not reported

214 - Unspecified solvent mixture Waste Code Description:

RCRA Code: D035

Meth Code: H061 - Fuel Blending Prior To Energy Recovery At Another Site

Quantity Tons: 0.09 Waste Quantity: 180 Quantity Unit: Additional Code 1: D018 Additional Code 2: D001 Additional Code 3: Not reported Additional Code 4: Not reported Additional Code 5: Not reported

Shipment Date: 20171219

Creation Date: 8/23/2018 18:30:16 Receipt Date: 20171222 Manifest ID: 001723781PSC Trans EPA ID: MNS000110924

Trans Name: STERICYCLE SPECIALTY WASTE SOLUTIONS INC

Trans 2 EPA ID: CAR000217554

Trans 2 Name: CRUZ CONTAINERS LOGISTICS INC

TSDF EPA ID: CAD008364432 Trans Name: **RHO CHEM LLC** TSDF Alt EPA ID: Not reported TSDF Alt Name: Not reported

Waste Code Description: 331 - Off-specification, aged, or surplus organics

RCRA Code: D016

Meth Code: H141 - Storage, Bulking, And/Or Transfer Off Site--No

Direction Distance

Elevation Site Database(s) EPA ID Number

HOME DEPOT 0616 (Continued)

1008879968

EDR ID Number

Treatment/Reovery (H010-H129) Or (H131-H135)

Quantity Tons:0.047Waste Quantity:94Quantity Unit:PAdditional Code 1:D008Additional Code 2:D007Additional Code 3:D005Additional Code 4:D001Additional Code 5:Not reported

 Shipment Date:
 20171205

 Creation Date:
 Not reported

 Receipt Date:
 Not reported

 Manifest ID:
 001715142PSC

 Trans EPA ID:
 MNS000110924

Trans Name: STERICYCLE SPECIALTY WASTE SOLUTIONS INC

Trans 2 EPA ID: CAR000217554

Trans 2 Name: CRUZ CONTAINERS LOGISTICS INC

TSDF EPA ID: CAD008364432
Trans Name: RHO CHEM LLC
TSDF Alt EPA ID: Not reported
TSDF Alt Name: Not reported

Waste Code Description: 352 - Other organic solids

RCRA Code: Not reported

Meth Code: H141 - Storage, Bulking, And/Or Transfer Off Site--No Treatment/Reovery (H010-H129) Or (H131-H135)

Quantity Tons:0.113Waste Quantity:226Quantity Unit:P

Additional Code 1: Not reported Additional Code 2: Not reported Additional Code 3: Not reported Additional Code 4: Not reported Additional Code 5: Not reported

 Shipment Date:
 20171205

 Creation Date:
 Not reported

 Receipt Date:
 Not reported

 Manifest ID:
 001715142PSC

 Trans EPA ID:
 MNS000110924

Trans Name: STERICYCLE SPECIALTY WASTE SOLUTIONS INC

Trans 2 EPA ID: CAR000217554

Trans 2 Name: CRUZ CONTAINERS LOGISTICS INC

TSDF EPA ID: CAD008364432
Trans Name: RHO CHEM LLC
TSDF Alt EPA ID: Not reported
TSDF Alt Name: Not reported

Waste Code Description: 181 - Other inorganic solid waste Organics

RCRA Code: D016

Meth Code: H141 - Storage, Bulking, And/Or Transfer Off Site--No Treatment/Reovery (H010-H129) Or (H131-H135)

Quantity Tons:0.0175Waste Quantity:35Quantity Unit:P

Additional Code 1: Not reported Additional Code 2: Not reported Additional Code 3: Not reported

Direction Distance

EDR ID Number Elevation Site Database(s) **EPA ID Number**

HOME DEPOT 0616 (Continued)

1008879968

Additional Code 4: Not reported Additional Code 5: Not reported

Shipment Date: 20171205 Creation Date: Not reported Receipt Date: Not reported Manifest ID: 001715142PSC Trans EPA ID: MNS000110924

Trans Name: STERICYCLE SPECIALTY WASTE SOLUTIONS INC

Trans 2 EPA ID: CAR000217554

Trans 2 Name: CRUZ CONTAINERS LOGISTICS INC

TSDF EPA ID: CAD008364432 **RHO CHEM LLC** Trans Name: TSDF Alt EPA ID: Not reported TSDF Alt Name: Not reported

181 - Other inorganic solid waste Organics Waste Code Description:

RCRA Code: D016

H141 - Storage, Bulking, And/Or Transfer Off Site--No Meth Code:

Treatment/Reovery (H010-H129) Or (H131-H135)

Quantity Tons: 0.0005 Waste Quantity: Quantity Unit: Ρ

Additional Code 1: Not reported Additional Code 2: Not reported Additional Code 3: Not reported Additional Code 4: Not reported Additional Code 5: Not reported

Shipment Date: 20171205

Creation Date: 7/19/2018 18:30:11 Receipt Date: 20171213 Manifest ID: 001715142PSC Trans EPA ID: MNS000110924

Trans Name: STERICYCLE SPECIALTY WASTE SOLUTIONS INC

Trans 2 EPA ID: CAR000217554

CRUZ CONTAINERS LOGISTICS INC Trans 2 Name:

TSDF EPA ID: CAD008364432 Trans Name: **RHO CHEM LLC** TSDF Alt EPA ID: Not reported TSDF Alt Name: Not reported

Waste Code Description: 122 - Alkaline solution without metals (pH > 12.5

RCRA Code:

Meth Code: H141 - Storage, Bulking, And/Or Transfer Off Site--No

Treatment/Reovery (H010-H129) Or (H131-H135)

Quantity Tons: 0.0095 Waste Quantity: 19 Quantity Unit: Ρ

Additional Code 1: Not reported Additional Code 2: Not reported Additional Code 3: Not reported Additional Code 4: Not reported Additional Code 5: Not reported

Additional Info:

Year: 2012

Gen EPA ID: CAR000168328

Direction Distance

EDR ID Number Elevation Site Database(s) **EPA ID Number**

HOME DEPOT 0616 (Continued)

1008879968

Shipment Date: 20121226

Creation Date: 5/21/2013 22:15:06

Receipt Date: 20130111 Manifest ID: 000135178MWI Trans EPA ID: CAD008364432 Trans Name: RHO CHEM LLC Trans 2 EPA ID: CAD983649880

Trans 2 Name: PSC ENVIRONMENTAL SERVICES OF POMONA LP

TSDF EPA ID: WAD991281767

Trans Name: BURLINGTON ENVIRONMENTAL LLC KENT FACILITY

TSDF Alt EPA ID: NVD980895338

21ST CENTURY ENVIRONMENTAL MANAGEMENT OF NEVADA LLC TSDF Alt Name:

Waste Code Description: 141 - Off-specification, aged, or surplus inorganics

RCRA Code: D001

Meth Code: H141 - Storage, Bulking, And/Or Transfer Off Site--No

Treatment/Reovery (H010-H129) Or (H131-H135)

0.003 Quantity Tons: Waste Quantity: 6 Quantity Unit:

Additional Code 1: Not reported Additional Code 2: Not reported Additional Code 3: Not reported Additional Code 4: Not reported Additional Code 5: Not reported

20121226 Shipment Date: Creation Date: Not reported Receipt Date: Not reported Manifest ID: 000427701PSC Trans EPA ID: CAD008364432 **RHO CHEM LLC** Trans Name: Trans 2 EPA ID: CAD983649880

Trans 2 Name: PSC ENVIRONMENTAL SERVICES OF POMONA LP

TSDF EPA ID: CAD008364432 RHO CHEM LLC Trans Name: TSDF Alt EPA ID: Not reported TSDF Alt Name: Not reported

Waste Code Description: 221 - Waste oil and mixed oil

RCRA Code: Not reported

Meth Code: H141 - Storage, Bulking, And/Or Transfer Off Site--No

Treatment/Reovery (H010-H129) Or (H131-H135)

Quantity Tons: 0.209 Waste Quantity: 55 Quantity Unit: G

Additional Code 1: Not reported Additional Code 2: Not reported Additional Code 3: Not reported Additional Code 4: Not reported Additional Code 5: Not reported

Shipment Date: 20121226 Creation Date: Not reported Receipt Date: Not reported Manifest ID: 000427701PSC Trans EPA ID: CAD008364432 **RHO CHEM LLC** Trans Name: Trans 2 EPA ID: CAD983649880

MAP FINDINGS Map ID Direction

Distance

EDR ID Number Elevation Site Database(s) **EPA ID Number**

HOME DEPOT 0616 (Continued)

1008879968

Trans 2 Name: PSC ENVIRONMENTAL SERVICES OF POMONA LP

TSDF EPA ID: CAD008364432 **RHO CHEM LLC** Trans Name: TSDF Alt EPA ID: Not reported TSDF Alt Name: Not reported Waste Code Description: - Not reported RCRA Code: Not reported

Meth Code: H141 - Storage, Bulking, And/Or Transfer Off Site--No

Treatment/Reovery (H010-H129) Or (H131-H135)

Quantity Tons: 0.009 Waste Quantity: 18 Quantity Unit:

Additional Code 1: Not reported Additional Code 2: Not reported Additional Code 3: Not reported Not reported Additional Code 4: Additional Code 5: Not reported

Shipment Date: 20121226 Creation Date: Not reported Receipt Date: Not reported 000427701PSC Manifest ID: Trans EPA ID: CAD008364432 Trans Name: **RHO CHEM LLC** Trans 2 EPA ID: CAD983649880

PSC ENVIRONMENTAL SERVICES OF POMONA LP Trans 2 Name:

TSDF EPA ID: CAD008364432 Trans Name: **RHO CHEM LLC** TSDF Alt EPA ID: Not reported TSDF Alt Name: Not reported

181 - Other inorganic solid waste Organics Waste Code Description:

RCRA Code:

Meth Code: H141 - Storage, Bulking, And/Or Transfer Off Site--No

Treatment/Reovery (H010-H129) Or (H131-H135)

Quantity Tons: 0.007 Waste Quantity: 14 Quantity Unit:

Additional Code 1: Not reported Additional Code 2: Not reported Additional Code 3: Not reported Additional Code 4: Not reported Additional Code 5: Not reported

Shipment Date: 20121226 Creation Date: Not reported Receipt Date: Not reported Manifest ID: 000427701PSC Trans EPA ID: CAD008364432 Trans Name: **RHO CHEM LLC** Trans 2 EPA ID: CAD983649880

PSC ENVIRONMENTAL SERVICES OF POMONA LP Trans 2 Name:

TSDF EPA ID: CAD008364432 RHO CHEM LLC Trans Name: TSDF Alt EPA ID: Not reported TSDF Alt Name: Not reported Waste Code Description: 291 - Latex waste RCRA Code: Not reported

Direction Distance

EDR ID Number Elevation Site Database(s) **EPA ID Number**

HOME DEPOT 0616 (Continued)

1008879968

Meth Code: H141 - Storage, Bulking, And/Or Transfer Off Site--No

Treatment/Reovery (H010-H129) Or (H131-H135)

Quantity Tons: 0.5455 Waste Quantity: 1091 Quantity Unit:

Additional Code 1: Not reported Additional Code 2: Not reported Additional Code 3: Not reported Additional Code 4: Not reported Additional Code 5: Not reported

Shipment Date: 20121226 Creation Date: Not reported Receipt Date: Not reported 000427701PSC Manifest ID: CAD008364432 Trans EPA ID: Trans Name: **RHO CHEM LLC** Trans 2 EPA ID: CAD983649880

Trans 2 Name: PSC ENVIRONMENTAL SERVICES OF POMONA LP

TSDF EPA ID: CAD008364432 Trans Name: **RHO CHEM LLC** TSDF Alt EPA ID: Not reported TSDF Alt Name: Not reported

Waste Code Description: 213 - Hydrocarbon solvents (benzene, hexane, Stoddard, etc.

RCRA Code: D018

Meth Code: H141 - Storage, Bulking, And/Or Transfer Off Site--No

Treatment/Reovery (H010-H129) Or (H131-H135)

Quantity Tons: 0.02085 Waste Quantity: 5 Quantity Unit: G Additional Code 1: D001 Additional Code 2: Not reported Additional Code 3: Not reported Additional Code 4: Not reported Additional Code 5: Not reported

Shipment Date: 20121226

Creation Date: 3/21/2013 22:15:06 Receipt Date: 20130109 Manifest ID: 000427701PSC Trans EPA ID: CAD008364432 Trans Name: **RHO CHEM LLC**

Trans 2 EPA ID: CAD983649880

Trans 2 Name: PSC ENVIRONMENTAL SERVICES OF POMONA LP

TSDF EPA ID: CAD008364432 Trans Name: RHO CHEM LLC TSDF Alt EPA ID: Not reported TSDF Alt Name: Not reported

Waste Code Description: 122 - Alkaline solution without metals (pH > 12.5

RCRA Code: D002

H141 - Storage, Bulking, And/Or Transfer Off Site--No Meth Code:

Treatment/Reovery (H010-H129) Or (H131-H135)

Quantity Tons: 0.004 Waste Quantity: Quantity Unit:

Additional Code 1: Not reported Additional Code 2: Not reported

Direction Distance

Elevation Site Database(s) EPA ID Number

HOME DEPOT 0616 (Continued)

1008879968

EDR ID Number

Additional Code 3: Not reported Additional Code 4: Not reported Additional Code 5: Not reported

Shipment Date: 20121226

 Creation Date:
 3/21/2013 22:15:06

 Receipt Date:
 20130109

 Manifest ID:
 000427701PSC

 Trans EPA ID:
 CAD008364432

 Trans Name:
 RHO CHEM LLC

 Trans 2 EPA ID:
 CAD983649880

Trans 2 Name: PSC ENVIRONMENTAL SERVICES OF POMONA LP

TSDF EPA ID: CAD008364432
Trans Name: RHO CHEM LLC
TSDF Alt EPA ID: Not reported
TSDF Alt Name: Not reported

Waste Code Description: 791 - Liquids with pH < 2 792 Liquids with pH < 2 with metals

RCRA Code: D002

Meth Code: H141 - Storage, Bulking, And/Or Transfer Off Site--No

Treatment/Reovery (H010-H129) Or (H131-H135)

Quantity Tons:0.0055Waste Quantity:11Quantity Unit:P

Additional Code 1: Not reported Additional Code 2: Not reported Additional Code 3: Not reported Additional Code 4: Not reported Additional Code 5: Not reported

Shipment Date: 20121226

Creation Date: 3/21/2013 22:15:06

 Receipt Date:
 20130109

 Manifest ID:
 000427701PSC

 Trans EPA ID:
 CAD008364432

 Trans Name:
 RHO CHEM LLC

 Trans 2 EPA ID:
 CAD983649880

Trans 2 Name: PSC ENVIRONMENTAL SERVICES OF POMONA LP

TSDF EPA ID: CAD008364432
Trans Name: RHO CHEM LLC
TSDF Alt EPA ID: Not reported
TSDF Alt Name: Not reported

Waste Code Description: 331 - Off-specification, aged, or surplus organics

RCRA Code: D035

Meth Code: H141 - Storage, Bulking, And/Or Transfer Off Site--No

Treatment/Reovery (H010-H129) Or (H131-H135)

Quantity Tons:

Waste Quantity:

Quantity Unit:

Additional Code 1:

Additional Code 2:

D007

Additional Code 3: D005
Additional Code 4: D001
Additional Code 5: Not reported

Shipment Date: 20121226

Creation Date: 5/21/2013 22:15:06

Receipt Date: 20130111

Direction Distance

EDR ID Number Elevation Site Database(s) **EPA ID Number**

HOME DEPOT 0616 (Continued)

1008879968

Manifest ID: 000135178MWI Trans EPA ID: CAD008364432 Trans Name: **RHO CHEM LLC** Trans 2 EPA ID: CAD983649880

Trans 2 Name: PSC ENVIRONMENTAL SERVICES OF POMONA LP

TSDF EPA ID: WAD991281767

BURLINGTON ENVIRONMENTAL LLC KENT FACILITY Trans Name:

TSDF Alt EPA ID: NVD980895338

TSDF Alt Name: 21ST CENTURY ENVIRONMENTAL MANAGEMENT OF NEVADA LLC

Waste Code Description: 141 - Off-specification, aged, or surplus inorganics

RCRA Code: D001

H141 - Storage, Bulking, And/Or Transfer Off Site--No Meth Code:

Treatment/Reovery (H010-H129) Or (H131-H135)

Quantity Tons: Waste Quantity: Quantity Unit: Р

Additional Code 1: Not reported Additional Code 2: Not reported Additional Code 3: Not reported Additional Code 4: Not reported Additional Code 5: Not reported

Additional Info:

2009 Year:

Gen EPA ID: CAR000168328

Shipment Date: 20091210 Creation Date: 3/5/2010 18:31:15 Receipt Date: 20091215 Manifest ID: 000027486MWI Trans EPA ID: CAD008364432 Trans Name: **RHO CHEM LLC** Trans 2 EPA ID: Not reported Trans 2 Name: Not reported TSDF EPA ID: CAD008364432 RHO CHEM LLC Trans Name: Not reported TSDF Alt EPA ID: TSDF Alt Name: Not reported

331 - Off-specification, aged, or surplus organics Waste Code Description:

RCRA Code:

Meth Code: H141 - Storage, Bulking, And/Or Transfer Off Site--No

Treatment/Reovery (H010-H129) Or (H131-H135)

Quantity Tons: 0.056 Waste Quantity: 112 Quantity Unit: Additional Code 1: D008 Additional Code 2: D007 D005 Additional Code 3: Additional Code 4: D001 Additional Code 5: Not reported

Shipment Date: 20091210 Creation Date: 3/5/2010 18:31:15 Receipt Date: 20091215 Manifest ID: 000027486MWI Trans EPA ID: CAD008364432 Trans Name: **RHO CHEM LLC**

Direction Distance

EDR ID Number Elevation Site Database(s) **EPA ID Number**

HOME DEPOT 0616 (Continued)

1008879968

Trans 2 EPA ID: Not reported Not reported Trans 2 Name: TSDF EPA ID: CAD008364432 Trans Name: **RHO CHEM LLC** TSDF Alt EPA ID: Not reported TSDF Alt Name: Not reported

214 - Unspecified solvent mixture Waste Code Description:

RCRA Code: D035

Meth Code: H061 - Fuel Blending Prior To Energy Recovery At Another Site

Quantity Tons: 0.1015 Waste Quantity: 203 Quantity Unit: D001 Additional Code 1: Additional Code 2: Not reported Additional Code 3: Not reported Additional Code 4: Not reported Additional Code 5: Not reported

Shipment Date: 20091210 3/5/2010 18:31:15 Creation Date: Receipt Date: 20091215 Manifest ID: 000027486MWI Trans EPA ID: CAD008364432 Trans Name: RHO CHEM LLC Trans 2 EPA ID: Not reported Trans 2 Name: Not reported CAD008364432 TSDF EPA ID: Trans Name: **RHO CHEM LLC** TSDF Alt EPA ID: Not reported

331 - Off-specification, aged, or surplus organics Waste Code Description:

RCRA Code:

TSDF Alt Name:

Meth Code: H141 - Storage, Bulking, And/Or Transfer Off Site--No

Not reported

Treatment/Reovery (H010-H129) Or (H131-H135)

Quantity Tons: 0.023 Waste Quantity: 46 Quantity Unit:

Additional Code 1: Not reported Additional Code 2: Not reported Additional Code 3: Not reported Additional Code 4: Not reported Additional Code 5: Not reported

20091210 Shipment Date: Creation Date: Not reported Receipt Date: Not reported Manifest ID: 000027486MWI Trans EPA ID: CAD008364432 Trans Name: RHO CHEM LLC Trans 2 EPA ID: Not reported Not reported Trans 2 Name: TSDF EPA ID: CAD008364432 RHO CHEM LLC Trans Name: TSDF Alt EPA ID: Not reported TSDF Alt Name: Not reported Waste Code Description: 291 - Latex waste RCRA Code: Not reported

MAP FINDINGS Map ID Direction

Distance

EDR ID Number Elevation Site Database(s) **EPA ID Number**

HOME DEPOT 0616 (Continued)

1008879968

Meth Code: H141 - Storage, Bulking, And/Or Transfer Off Site--No Treatment/Reovery (H010-H129) Or (H131-H135)

Quantity Tons: 0.1185 Waste Quantity: 237 Quantity Unit:

Additional Code 1: Not reported Additional Code 2: Not reported Additional Code 3: Not reported Additional Code 4: Not reported Additional Code 5: Not reported

Shipment Date: 20091210 Creation Date: Not reported Receipt Date: Not reported 000027486MWI Manifest ID: Trans EPA ID: CAD008364432 Trans Name: **RHO CHEM LLC** Trans 2 EPA ID: Not reported Trans 2 Name: Not reported CAD008364432 TSDF EPA ID: Trans Name: **RHO CHEM LLC** TSDF Alt EPA ID: Not reported TSDF Alt Name: Not reported

Waste Code Description: 791 - Liquids with pH < 2 792 Liquids with pH < 2 with metals

RCRA Code: D002

Shipment Date:

Meth Code: - Not reported Quantity Tons: Not reported Waste Quantity: Not reported Quantity Unit: Not reported Additional Code 1: Not reported Additional Code 2: Not reported Additional Code 3: Not reported Additional Code 4: Not reported Additional Code 5: Not reported

Not reported Creation Date: Receipt Date: Not reported 000027486MWI Manifest ID: Trans EPA ID: CAD008364432 Trans Name: **RHO CHEM LLC** Trans 2 EPA ID: Not reported Trans 2 Name: Not reported CAD008364432 TSDF EPA ID: **RHO CHEM LLC** Trans Name: TSDF Alt EPA ID: Not reported TSDF Alt Name: Not reported

Waste Code Description: 181 - Other inorganic solid waste Organics

RCRA Code:

Meth Code: H141 - Storage, Bulking, And/Or Transfer Off Site--No Treatment/Reovery (H010-H129) Or (H131-H135)

20091210

Quantity Tons: 0.0105 Waste Quantity: 21 Quantity Unit:

Additional Code 1: Not reported Additional Code 2: Not reported Additional Code 3: Not reported

Distance Elevation

nce EDR ID Number ation Site Database(s) EPA ID Number

HOME DEPOT 0616 (Continued)

1008879968

Additional Code 4: Not reported Additional Code 5: Not reported

Shipment Date: 20091210 Creation Date: Not reported Receipt Date: Not reported Manifest ID: 000027486MWI CAD008364432 Trans EPA ID: Trans Name: **RHO CHEM LLC** Trans 2 EPA ID: Not reported Trans 2 Name: Not reported TSDF EPA ID: CAD008364432 **RHO CHEM LLC** Trans Name: TSDF Alt EPA ID: Not reported TSDF Alt Name: Not reported

Waste Code Description: 181 - Other inorganic solid waste Organics

RCRA Code: D009

Meth Code: H141 - Storage, Bulking, And/Or Transfer Off Site--No

Treatment/Reovery (H010-H129) Or (H131-H135)

Quantity Tons:0.0045Waste Quantity:9Quantity Unit:P

Additional Code 1: Not reported Additional Code 2: Not reported Additional Code 3: Not reported Additional Code 4: Not reported Additional Code 5: Not reported

Shipment Date: 20091210 Creation Date: Not reported Receipt Date: Not reported Manifest ID: 000027486MWI Trans EPA ID: CAD008364432 **RHO CHEM LLC** Trans Name: Trans 2 EPA ID: Not reported Not reported Trans 2 Name: TSDF EPA ID: CAD008364432 Trans Name: **RHO CHEM LLC** TSDF Alt EPA ID: Not reported Not reported TSDF Alt Name:

Waste Code Description: 122 - Alkaline solution without metals (pH > 12.5

RCRA Code: D002

Meth Code: H141 - Storage, Bulking, And/Or Transfer Off Site--No

Treatment/Reovery (H010-H129) Or (H131-H135)

Quantity Tons:0.0035Waste Quantity:7Quantity Unit:P

Additional Code 1:

Additional Code 2:

Additional Code 3:

Additional Code 4:

Additional Code 4:

Additional Code 5:

Not reported

Not reported

Not reported

Shipment Date: 20091210
Creation Date: Not reported
Receipt Date: Not reported
Manifest ID: 000027486MWI

Direction Distance

EDR ID Number Elevation Site Database(s) **EPA ID Number**

HOME DEPOT 0616 (Continued)

1008879968

Trans EPA ID: CAD008364432 RHO CHEM LLC Trans Name: Not reported Trans 2 EPA ID: Trans 2 Name: Not reported TSDF EPA ID: CAD008364432 RHO CHEM LLC Trans Name: TSDF Alt EPA ID: Not reported TSDF Alt Name: Not reported

Waste Code Description: 122 - Alkaline solution without metals (pH > 12.5

RCRA Code: D002

H141 - Storage, Bulking, And/Or Transfer Off Site--No Meth Code:

Treatment/Reovery (H010-H129) Or (H131-H135)

Quantity Tons: 0.0055 Waste Quantity: Quantity Unit:

Additional Code 1: Not reported Additional Code 2: Not reported Additional Code 3: Not reported Additional Code 4: Not reported Not reported Additional Code 5:

Shipment Date: 20091210 Creation Date: Not reported Receipt Date: Not reported 000027486MWI Manifest ID: Trans EPA ID: CAD008364432 Trans Name: **RHO CHEM LLC** Trans 2 EPA ID: Not reported Trans 2 Name: Not reported CAD008364432 TSDF EPA ID: RHO CHEM LLC Trans Name: TSDF Alt EPA ID: Not reported TSDF Alt Name: Not reported Waste Code Description: 291 - Latex waste RCRA Code: Not reported

Meth Code: H141 - Storage, Bulking, And/Or Transfer Off Site--No

Treatment/Reovery (H010-H129) Or (H131-H135)

Quantity Tons: 0.049 Waste Quantity: 98 Quantity Unit:

Additional Code 1: Not reported Additional Code 2: Not reported Additional Code 3: Not reported Additional Code 4: Not reported Additional Code 5: Not reported

Additional Info:

2013 Year:

Gen EPA ID: CAR000168328

Shipment Date: 20131223 Creation Date: 3/1/2014 22:15:07 Receipt Date: 20140103 Manifest ID: 000665082PSC Trans EPA ID: CAD008364432 Trans Name: **RHO CHEM LLC** CAD983649880 Trans 2 EPA ID:

Direction Distance

EDR ID Number Elevation Site Database(s) **EPA ID Number**

HOME DEPOT 0616 (Continued)

1008879968

Trans 2 Name: PSC ENVIRONMENTAL SERVICES OF POMONA LP

TSDF EPA ID: CAD008364432 **RHO CHEM LLC** Trans Name: TSDF Alt EPA ID: Not reported TSDF Alt Name: Not reported

331 - Off-specification, aged, or surplus organics Waste Code Description:

RCRA Code: D016

Meth Code: H141 - Storage, Bulking, And/Or Transfer Off Site--No

Treatment/Reovery (H010-H129) Or (H131-H135)

Quantity Tons: 0.0185 Waste Quantity: 37 Quantity Unit: Additional Code 1: D008 Additional Code 2: D007 Additional Code 3: D005 Additional Code 4: D001 Additional Code 5: Not reported

Shipment Date: 20131223

Creation Date: 3/1/2014 22:15:07 Receipt Date: 20140103 Manifest ID: 000665082PSC Trans EPA ID: CAD008364432 Trans Name: **RHO CHEM LLC** Trans 2 EPA ID: CAD983649880

Trans 2 Name: PSC ENVIRONMENTAL SERVICES OF POMONA LP

TSDF EPA ID: CAD008364432 Trans Name: **RHO CHEM LLC** TSDF Alt EPA ID: Not reported TSDF Alt Name: Not reported

214 - Unspecified solvent mixture Waste Code Description:

RCRA Code: D035

Meth Code: H061 - Fuel Blending Prior To Energy Recovery At Another Site

Quantity Tons: 0.024 Waste Quantity: 48 Quantity Unit: Р Additional Code 1: D018 Additional Code 2: D001 Additional Code 3: Not reported Additional Code 4: Not reported Additional Code 5: Not reported

Shipment Date: 20131223 Creation Date: Not reported Not reported Receipt Date: Manifest ID: 000665082PSC Trans EPA ID: CAD008364432 Trans Name: **RHO CHEM LLC** Trans 2 EPA ID: CAD983649880

Trans 2 Name: PSC ENVIRONMENTAL SERVICES OF POMONA LP

TSDF EPA ID: CAD008364432 Trans Name: **RHO CHEM LLC** TSDF Alt EPA ID: Not reported TSDF Alt Name: Not reported Waste Code Description: 291 - Latex waste RCRA Code: Not reported

Meth Code: H141 - Storage, Bulking, And/Or Transfer Off Site--No

Direction Distance

EDR ID Number Elevation Site Database(s) **EPA ID Number**

HOME DEPOT 0616 (Continued)

1008879968

Treatment/Reovery (H010-H129) Or (H131-H135)

Quantity Tons: 0.0845 Waste Quantity: 169 Quantity Unit:

Additional Code 1: Not reported Additional Code 2: Not reported Not reported Additional Code 3: Additional Code 4: Not reported Additional Code 5: Not reported

Shipment Date: 20131223 Creation Date: Not reported Receipt Date: Not reported Manifest ID: 000665082PSC Trans EPA ID: CAD008364432 Trans Name: **RHO CHEM LLC** Trans 2 EPA ID: CAD983649880

Trans 2 Name: PSC ENVIRONMENTAL SERVICES OF POMONA LP

TSDF EPA ID: CAD008364432 **RHO CHEM LLC** Trans Name: TSDF Alt EPA ID: Not reported TSDF Alt Name: Not reported

352 - Other organic solids Waste Code Description:

RCRA Code: Not reported

Meth Code: H141 - Storage, Bulking, And/Or Transfer Off Site--No Treatment/Reovery (H010-H129) Or (H131-H135)

Quantity Tons: 0.037 Waste Quantity: 74 Р Quantity Unit:

Additional Code 1: Not reported Additional Code 2: Not reported Additional Code 3: Not reported Additional Code 4: Not reported Additional Code 5: Not reported

20131223 Shipment Date: Not reported Creation Date: Receipt Date: Not reported 000665082PSC Manifest ID: Trans EPA ID: CAD008364432 Trans Name: **RHO CHEM LLC** Trans 2 EPA ID: CAD983649880

Trans 2 Name: PSC ENVIRONMENTAL SERVICES OF POMONA LP

TSDF EPA ID: CAD008364432 Trans Name: **RHO CHEM LLC** TSDF Alt EPA ID: Not reported TSDF Alt Name: Not reported Waste Code Description: - Not reported RCRA Code: Not reported

Meth Code: H141 - Storage, Bulking, And/Or Transfer Off Site--No Treatment/Reovery (H010-H129) Or (H131-H135)

Quantity Tons: 0.022 Waste Quantity: 44 Quantity Unit:

Additional Code 1: Not reported Additional Code 2: Not reported Additional Code 3: Not reported

Direction Distance

EDR ID Number Elevation Site Database(s) **EPA ID Number**

HOME DEPOT 0616 (Continued)

1008879968

Additional Code 4: Not reported Additional Code 5: Not reported

Shipment Date: 20131223 Creation Date: Not reported Receipt Date: Not reported Manifest ID: 000665082PSC CAD008364432 Trans EPA ID: Trans Name: **RHO CHEM LLC** Trans 2 EPA ID: CAD983649880

PSC ENVIRONMENTAL SERVICES OF POMONA LP Trans 2 Name:

TSDF EPA ID: CAD008364432 **RHO CHEM LLC** Trans Name: TSDF Alt EPA ID: Not reported TSDF Alt Name: Not reported Waste Code Description: - Not reported Not reported RCRA Code:

H141 - Storage, Bulking, And/Or Transfer Off Site--No Meth Code:

Treatment/Reovery (H010-H129) Or (H131-H135)

Quantity Tons: 0.002 Waste Quantity: 4 Quantity Unit: Ρ

Additional Code 1: Not reported Additional Code 2: Not reported Additional Code 3: Not reported Additional Code 4: Not reported Additional Code 5: Not reported

Shipment Date: 20131223 Creation Date: 3/1/2014 22:15:07 Receipt Date: 20140103 Manifest ID: 000665082PSC Trans EPA ID: CAD008364432 Trans Name: **RHO CHEM LLC** Trans 2 EPA ID: CAD983649880

PSC ENVIRONMENTAL SERVICES OF POMONA LP Trans 2 Name:

TSDF EPA ID: CAD008364432 Trans Name: **RHO CHEM LLC** TSDF Alt EPA ID: Not reported TSDF Alt Name: Not reported

Waste Code Description: 181 - Other inorganic solid waste Organics

RCRA Code:

Meth Code: H141 - Storage, Bulking, And/Or Transfer Off Site--No

Treatment/Reovery (H010-H129) Or (H131-H135)

0.013 Quantity Tons: Waste Quantity: 26 Quantity Unit: Ρ

Additional Code 1: Not reported Additional Code 2: Not reported Additional Code 3: Not reported Additional Code 4: Not reported Additional Code 5: Not reported

Shipment Date: 20131223 Creation Date: 3/1/2014 22:15:07 Receipt Date: 20140103 Manifest ID: 000665082PSC

Direction Distance

EDR ID Number Elevation Site Database(s) **EPA ID Number**

HOME DEPOT 0616 (Continued)

1008879968

Trans EPA ID: CAD008364432 Trans Name: **RHO CHEM LLC** CAD983649880 Trans 2 EPA ID:

Trans 2 Name: PSC ENVIRONMENTAL SERVICES OF POMONA LP

TSDF EPA ID: CAD008364432 **RHO CHEM LLC** Trans Name: TSDF Alt EPA ID: Not reported TSDF Alt Name: Not reported

Waste Code Description: 122 - Alkaline solution without metals (pH > 12.5

RCRA Code:

H141 - Storage, Bulking, And/Or Transfer Off Site--No Meth Code:

Treatment/Reovery (H010-H129) Or (H131-H135)

Quantity Tons: 0.0055 Waste Quantity: 11 Quantity Unit:

Additional Code 1: Not reported Additional Code 2: Not reported Additional Code 3: Not reported Additional Code 4: Not reported Additional Code 5: Not reported

Shipment Date: 20131212 Creation Date: Not reported Receipt Date: Not reported 000656815PSC Manifest ID: Trans EPA ID: CAD008364432 Trans Name: **RHO CHEM LLC** Trans 2 EPA ID: CAD983649880

PSC ENVIRONMENTAL SERVICES OF POMONA LP Trans 2 Name:

TSDF EPA ID: CAD008364432 **RHO CHEM LLC** Trans Name: TSDF Alt EPA ID: Not reported TSDF Alt Name: Not reported

Waste Code Description: 122 - Alkaline solution without metals (pH > 12.5

D002 RCRA Code:

Meth Code: H141 - Storage, Bulking, And/Or Transfer Off Site--No

Treatment/Reovery (H010-H129) Or (H131-H135)

Quantity Tons: 0.0195 Waste Quantity: 39 Quantity Unit:

Additional Code 1: Not reported Additional Code 2: Not reported Additional Code 3: Not reported Additional Code 4: Not reported Additional Code 5: Not reported

Shipment Date: 20131212 Creation Date: Not reported Receipt Date: Not reported Manifest ID: 000656815PSC CAD008364432 Trans EPA ID: Trans Name: **RHO CHEM LLC** Trans 2 EPA ID: CAD983649880

Trans 2 Name: PSC ENVIRONMENTAL SERVICES OF POMONA LP

TSDF EPA ID: CAD008364432 **RHO CHEM LLC** Trans Name: TSDF Alt EPA ID: Not reported

Direction Distance

EDR ID Number Elevation Site Database(s) **EPA ID Number**

HOME DEPOT 0616 (Continued)

1008879968

TSDF Alt Name: Not reported

213 - Hydrocarbon solvents (benzene, hexane, Stoddard, etc. Waste Code Description:

RCRA Code: D018

Meth Code: H061 - Fuel Blending Prior To Energy Recovery At Another Site

Quantity Tons: 0.009 Waste Quantity: 18 Р Quantity Unit: D001 Additional Code 1: Additional Code 2: Not reported Additional Code 3: Not reported Additional Code 4: Not reported Additional Code 5: Not reported

Additional Info:

2016 Year:

Gen EPA ID: CAR000168328

Shipment Date: 20151221 Creation Date: Not reported Receipt Date: Not reported Manifest ID: 001161153PSC Trans EPA ID: CAD008364432 Trans Name: **RHO CHEM LLC** Trans 2 EPA ID: CAD983649880

Trans 2 Name: PSC ENVIRONMENTAL SERVICES OF POMONA LP

TSDF EPA ID: CAD008364432 Trans Name: **RHO CHEM LLC** TSDF Alt EPA ID: Not reported TSDF Alt Name: Not reported

Waste Code Description: 352 - Other organic solids

RCRA Code: Not reported

Meth Code: H141 - Storage, Bulking, And/Or Transfer Off Site--No

Treatment/Reovery (H010-H129) Or (H131-H135)

Quantity Tons: 0.076 Waste Quantity: 152 Quantity Unit:

Additional Code 1: Not reported Additional Code 2: Not reported Additional Code 3: Not reported Additional Code 4: Not reported Additional Code 5: Not reported

Shipment Date: 20151221

Creation Date: 3/22/2016 22:15:44

Receipt Date: 20151223 001161153PSC Manifest ID: Trans EPA ID: CAD008364432 Trans Name: **RHO CHEM LLC** Trans 2 EPA ID: CAD983649880

Trans 2 Name: PSC ENVIRONMENTAL SERVICES OF POMONA LP

TSDF EPA ID: CAD008364432 Trans Name: **RHO CHEM LLC** TSDF Alt EPA ID: Not reported TSDF Alt Name: Not reported

214 - Unspecified solvent mixture Waste Code Description:

RCRA Code:

H061 - Fuel Blending Prior To Energy Recovery At Another Site Meth Code:

Direction Distance Elevation

ance EDR ID Number
vation Site Database(s) EPA ID Number

HOME DEPOT 0616 (Continued)

1008879968

Quantity Tons:0.0435Waste Quantity:87Quantity Unit:PAdditional Code 1:D018Additional Code 2:D001Additional Code 3:Not reportedAdditional Code 4:Not reportedAdditional Code 5:Not reported

Shipment Date: 20151221

Creation Date: 3/22/2016 22:15:44

 Receipt Date:
 20151223

 Manifest ID:
 001161153PSC

 Trans EPA ID:
 CAD008364432

 Trans Name:
 RHO CHEM LLC

 Trans 2 EPA ID:
 CAD983649880

Trans 2 Name: PSC ENVIRONMENTAL SERVICES OF POMONA LP

TSDF EPA ID: CAD008364432
Trans Name: RHO CHEM LLC
TSDF Alt EPA ID: Not reported
TSDF Alt Name: Not reported

Waste Code Description: 181 - Other inorganic solid waste Organics

RCRA Code: D016

Meth Code: H141 - Storage, Bulking, And/Or Transfer Off Site--No

Treatment/Reovery (H010-H129) Or (H131-H135)

Quantity Tons:0.009Waste Quantity:18Quantity Unit:P

Additional Code 1:

Additional Code 2:

Additional Code 3:

Additional Code 4:

Additional Code 4:

Additional Code 5:

Not reported

Not reported

Not reported

Shipment Date: 20151221

Creation Date: 3/22/2016 22:15:44

 Receipt Date:
 20151223

 Manifest ID:
 001161153PSC

 Trans EPA ID:
 CAD008364432

 Trans Name:
 RHO CHEM LLC

 Trans 2 EPA ID:
 CAD983649880

Trans 2 Name: PSC ENVIRONMENTAL SERVICES OF POMONA LP

TSDF EPA ID: CAD008364432
Trans Name: RHO CHEM LLC
TSDF Alt EPA ID: Not reported
TSDF Alt Name: Not reported

Waste Code Description: 352 - Other organic solids

RCRA Code: Not reported

Meth Code: H141 - Storage, Bulking, And/Or Transfer Off Site--No

Treatment/Reovery (H010-H129) Or (H131-H135)

Quantity Tons:0.0765Waste Quantity:153Quantity Unit:P

Additional Code 1: Not reported Additional Code 2: Not reported Additional Code 3: Not reported Additional Code 4: Not reported Not reported

Direction Distance

EDR ID Number Elevation Site Database(s) **EPA ID Number**

HOME DEPOT 0616 (Continued)

1008879968

Additional Code 5: Not reported

Shipment Date: 20151221

Creation Date: 3/22/2016 22:15:44 Receipt Date: 20151223 Manifest ID: 001161153PSC Trans EPA ID: CAD008364432 Trans Name: **RHO CHEM LLC** Trans 2 EPA ID: CAD983649880

PSC ENVIRONMENTAL SERVICES OF POMONA LP Trans 2 Name:

TSDF EPA ID: CAD008364432 Trans Name: **RHO CHEM LLC** TSDF Alt EPA ID: Not reported TSDF Alt Name: Not reported

Waste Code Description: 331 - Off-specification, aged, or surplus organics

RCRA Code: D016

Meth Code: H141 - Storage, Bulking, And/Or Transfer Off Site--No

Treatment/Reovery (H010-H129) Or (H131-H135)

Quantity Tons: 0.0235 Waste Quantity: 47 Quantity Unit: Additional Code 1: D008 Additional Code 2: D007 Additional Code 3: D005 Additional Code 4: D001 Additional Code 5: Not reported

Shipment Date: 20151211 Creation Date: 3/2/2016 22:15:14 Receipt Date: 20151217 Manifest ID: 001155771PSC Trans EPA ID: CAD008364432 Trans Name: **RHO CHEM LLC** Trans 2 EPA ID: CAD983649880

PSC ENVIRONMENTAL SERVICES OF POMONA LP Trans 2 Name:

TSDF EPA ID: CAD008364432 **RHO CHEM LLC** Trans Name: TSDF Alt EPA ID: Not reported TSDF Alt Name: Not reported

Waste Code Description: 213 - Hydrocarbon solvents (benzene, hexane, Stoddard, etc.

RCRA Code: D018

Meth Code: H061 - Fuel Blending Prior To Energy Recovery At Another Site

Quantity Tons: 0.06 120 Waste Quantity: Quantity Unit: Р D001 Additional Code 1:

Additional Code 2: Not reported Additional Code 3: Not reported Additional Code 4: Not reported Additional Code 5: Not reported

Shipment Date: 20151211 Creation Date: Not reported Receipt Date: Not reported Manifest ID: 001155771PSC Trans EPA ID: CAD008364432 Trans Name: RHO CHEM LLC

Direction Distance

Elevation Site Database(s) EPA ID Number

HOME DEPOT 0616 (Continued)

1008879968

EDR ID Number

Trans 2 EPA ID: CAD983649880

Trans 2 Name: PSC ENVIRONMENTAL SERVICES OF POMONA LP

TSDF EPA ID: CAD008364432
Trans Name: RHO CHEM LLC
TSDF Alt EPA ID: Not reported
TSDF Alt Name: Not reported

Waste Code Description: 221 - Waste oil and mixed oil

RCRA Code: Not reported

Meth Code: H141 - Storage, Bulking, And/Or Transfer Off Site--No

Treatment/Reovery (H010-H129) Or (H131-H135)

Quantity Tons:0.179Waste Quantity:358Quantity Unit:P

Additional Code 1: Not reported Additional Code 2: Not reported Additional Code 3: Not reported Additional Code 4: Not reported Additional Code 5: Not reported

 Shipment Date:
 20151211

 Creation Date:
 Not reported

 Receipt Date:
 Not reported

 Manifest ID:
 001155771PSC

 Trans EPA ID:
 CAD008364432

 Trans Name:
 RHO CHEM LLC

 Trans 2 EPA ID:
 CAD983649880

Trans 2 Name: PSC ENVIRONMENTAL SERVICES OF POMONA LP

TSDF EPA ID:
CAD008364432
Trans Name:
RHO CHEM LLC
TSDF Alt EPA ID:
Not reported
TSDF Alt Name:
Not reported
Waste Code Description:
RCRA Code:
Not reported

Meth Code: H061 - Fuel Blending Prior To Energy Recovery At Another Site

Not reported Quantity Tons: Not reported Waste Quantity: Quantity Unit: Not reported Additional Code 1: Not reported Additional Code 2: Not reported Additional Code 3: Not reported Additional Code 4: Not reported Additional Code 5: Not reported

 Shipment Date:
 20151211

 Creation Date:
 Not reported

 Receipt Date:
 Not reported

 Manifest ID:
 001155771PSC

 Trans EPA ID:
 CAD008364432

 Trans Name:
 RHO CHEM LLC

 Trans 2 EPA ID:
 CAD983649880

Trans 2 Name: PSC ENVIRONMENTAL SERVICES OF POMONA LP

TSDF EPA ID: CAD008364432
Trans Name: RHO CHEM LLC
TSDF Alt EPA ID: Not reported
TSDF Alt Name: Not reported

Waste Code Description: 352 - Other organic solids

RCRA Code: Not reported

Direction Distance Elevation

EDR ID Number Site Database(s) **EPA ID Number**

HOME DEPOT 0616 (Continued)

1008879968

Meth Code: H141 - Storage, Bulking, And/Or Transfer Off Site--No

Treatment/Reovery (H010-H129) Or (H131-H135)

Quantity Tons: 0.3105 Waste Quantity: 621 Quantity Unit:

Additional Code 1: Not reported Additional Code 2: Not reported Additional Code 3: Not reported Additional Code 4: Not reported Additional Code 5: Not reported

Shipment Date: 20151211 Creation Date: Not reported Receipt Date: Not reported 001155771PSC Manifest ID: Trans EPA ID: CAD008364432 Trans Name: **RHO CHEM LLC** Trans 2 EPA ID: CAD983649880

Trans 2 Name: PSC ENVIRONMENTAL SERVICES OF POMONA LP

TSDF EPA ID: CAD008364432 Trans Name: **RHO CHEM LLC** TSDF Alt EPA ID: Not reported TSDF Alt Name: Not reported

Waste Code Description: 352 - Other organic solids

RCRA Code: Not reported

Meth Code: H141 - Storage, Bulking, And/Or Transfer Off Site--No

Treatment/Reovery (H010-H129) Or (H131-H135)

Quantity Tons: 0.069 138 Waste Quantity: Quantity Unit:

Additional Code 1: Not reported Additional Code 2: Not reported Additional Code 3: Not reported Additional Code 4: Not reported Additional Code 5: Not reported

Additional Info:

Year: 2015

Gen EPA ID: CAR000168328

Shipment Date: 20151221

Creation Date: 3/22/2016 22:15:44

Receipt Date: 20151223 001161153PSC Manifest ID: Trans EPA ID: CAD008364432 Trans Name: **RHO CHEM LLC** Trans 2 EPA ID: CAD983649880

PSC ENVIRONMENTAL SERVICES OF POMONA LP Trans 2 Name:

CAD008364432 TSDF EPA ID: Trans Name: **RHO CHEM LLC** TSDF Alt EPA ID: Not reported TSDF Alt Name: Not reported

331 - Off-specification, aged, or surplus organics Waste Code Description:

RCRA Code:

Meth Code: H141 - Storage, Bulking, And/Or Transfer Off Site--No

Treatment/Reovery (H010-H129) Or (H131-H135)

Quantity Tons: 0.0235

Direction Distance

EDR ID Number Elevation Site Database(s) **EPA ID Number**

HOME DEPOT 0616 (Continued)

1008879968

Waste Quantity: 47 Quantity Unit: Additional Code 1: D008 Additional Code 2: D007 Additional Code 3: D005 Additional Code 4: D001 Additional Code 5: Not reported

Shipment Date: 20151221

Creation Date: 3/22/2016 22:15:44

Receipt Date: 20151223 Manifest ID: 001161153PSC CAD008364432 Trans EPA ID: Trans Name: **RHO CHEM LLC** Trans 2 EPA ID: CAD983649880

Trans 2 Name: PSC ENVIRONMENTAL SERVICES OF POMONA LP

TSDF EPA ID: CAD008364432 Trans Name: **RHO CHEM LLC** TSDF Alt EPA ID: Not reported TSDF Alt Name: Not reported

Waste Code Description: 214 - Unspecified solvent mixture

RCRA Code: D035

Meth Code: H061 - Fuel Blending Prior To Energy Recovery At Another Site

Quantity Tons: 0.0435 Waste Quantity: 87 Quantity Unit: Ρ Additional Code 1: D018 Additional Code 2: D001 Additional Code 3: Not reported Additional Code 4: Not reported Additional Code 5: Not reported

Shipment Date: 20151221

Creation Date: 3/22/2016 22:15:44

Receipt Date: 20151223 Manifest ID: 001161153PSC Trans EPA ID: CAD008364432 Trans Name: **RHO CHEM LLC** Trans 2 EPA ID: CAD983649880

PSC ENVIRONMENTAL SERVICES OF POMONA LP Trans 2 Name:

TSDF EPA ID: CAD008364432 Trans Name: **RHO CHEM LLC** TSDF Alt EPA ID: Not reported TSDF Alt Name: Not reported

181 - Other inorganic solid waste Organics Waste Code Description:

RCRA Code:

Meth Code: H141 - Storage, Bulking, And/Or Transfer Off Site--No

Treatment/Reovery (H010-H129) Or (H131-H135)

Quantity Tons: 0.009 Waste Quantity: 18 Quantity Unit:

Additional Code 1: Not reported Not reported Additional Code 2: Additional Code 3: Not reported Additional Code 4: Not reported Additional Code 5: Not reported

Direction Distance

Elevation Site Database(s) EPA ID Number

HOME DEPOT 0616 (Continued)

1008879968

EDR ID Number

 Shipment Date:
 20151221

 Creation Date:
 Not reported

 Receipt Date:
 Not reported

 Manifest ID:
 001161153PSC

 Trans EPA ID:
 CAD008364432

 Trans Name:
 RHO CHEM LLC

 Trans 2 EPA ID:
 CAD983649880

Trans 2 Name: PSC ENVIRONMENTAL SERVICES OF POMONA LP

TSDF EPA ID: CAD008364432
Trans Name: RHO CHEM LLC
TSDF Alt EPA ID: Not reported
TSDF Alt Name: Not reported

Waste Code Description: 352 - Other organic solids

RCRA Code: Not reported

Meth Code: H141 - Storage, Bulking, And/Or Transfer Off Site--No

Treatment/Reovery (H010-H129) Or (H131-H135)

Quantity Tons:0.076Waste Quantity:152Quantity Unit:P

Additional Code 1: Not reported
Additional Code 2: Not reported
Additional Code 3: Not reported
Additional Code 4: Not reported
Additional Code 5: Not reported

Shipment Date: 20151221

Creation Date: 3/22/2016 22:15:44

 Receipt Date:
 20151223

 Manifest ID:
 001161153PSC

 Trans EPA ID:
 CAD008364432

 Trans Name:
 RHO CHEM LLC

 Trans 2 EPA ID:
 CAD983649880

Trans 2 Name: PSC ENVIRONMENTAL SERVICES OF POMONA LP

TSDF EPA ID: CAD008364432
Trans Name: RHO CHEM LLC
TSDF Alt EPA ID: Not reported
TSDF Alt Name: Not reported

Waste Code Description: 352 - Other organic solids

RCRA Code: Not reported

Meth Code: H141 - Storage, Bulking, And/Or Transfer Off Site--No

Treatment/Reovery (H010-H129) Or (H131-H135)

Quantity Tons:0.0765Waste Quantity:153Quantity Unit:P

Additional Code 1: Not reported
Additional Code 2: Not reported
Additional Code 3: Not reported
Additional Code 4: Not reported
Additional Code 5: Not reported

 Shipment Date:
 20151211

 Creation Date:
 3/2/2016 22:15:14

 Receipt Date:
 20151217

 Manifest ID:
 001155771PSC

 Trans EPA ID:
 CAD008364432

 Trans Name:
 RHO CHEM LLC

 Trans 2 EPA ID:
 CAD983649880

Direction Distance

EDR ID Number Elevation Site Database(s) **EPA ID Number**

HOME DEPOT 0616 (Continued)

1008879968

Trans 2 Name: PSC ENVIRONMENTAL SERVICES OF POMONA LP

TSDF EPA ID: CAD008364432 **RHO CHEM LLC** Trans Name: TSDF Alt EPA ID: Not reported TSDF Alt Name: Not reported

122 - Alkaline solution without metals (pH > 12.5 Waste Code Description:

RCRA Code: D002

Meth Code: H141 - Storage, Bulking, And/Or Transfer Off Site--No

Treatment/Reovery (H010-H129) Or (H131-H135)

Quantity Tons: 0.069 Waste Quantity: 138 Quantity Unit:

Additional Code 1: Not reported Additional Code 2: Not reported Additional Code 3: Not reported Additional Code 4: Not reported Additional Code 5: Not reported

Shipment Date: 20151211

Creation Date: 3/2/2016 22:15:14 Receipt Date: 20151217 Manifest ID: 001155771PSC Trans EPA ID: CAD008364432 Trans Name: **RHO CHEM LLC** Trans 2 EPA ID: CAD983649880

Trans 2 Name: PSC ENVIRONMENTAL SERVICES OF POMONA LP

TSDF EPA ID: CAD008364432 Trans Name: **RHO CHEM LLC** TSDF Alt EPA ID: Not reported TSDF Alt Name: Not reported

Waste Code Description: 331 - Off-specification, aged, or surplus organics

RCRA Code:

Meth Code: H141 - Storage, Bulking, And/Or Transfer Off Site--No

Treatment/Reovery (H010-H129) Or (H131-H135)

Quantity Tons: 0.037 Waste Quantity: 74 Quantity Unit: Р Additional Code 1: D008 Additional Code 2: D007 Additional Code 3: D005 Additional Code 4: D001 Additional Code 5: Not reported

Shipment Date: 20151211

Creation Date: 3/2/2016 22:15:14 Receipt Date: 20151217 Manifest ID: 001155771PSC Trans EPA ID: CAD008364432 Trans Name: **RHO CHEM LLC** Trans 2 EPA ID: CAD983649880

Trans 2 Name: PSC ENVIRONMENTAL SERVICES OF POMONA LP

TSDF EPA ID: CAD008364432 RHO CHEM LLC Trans Name: TSDF Alt EPA ID: Not reported TSDF Alt Name: Not reported

Waste Code Description: 213 - Hydrocarbon solvents (benzene, hexane, Stoddard, etc.

RCRA Code: D018

Direction Distance

EDR ID Number Elevation Site Database(s) **EPA ID Number**

HOME DEPOT 0616 (Continued)

1008879968

Meth Code: H061 - Fuel Blending Prior To Energy Recovery At Another Site

Quantity Tons: 0.06 Waste Quantity: 120 Quantity Unit: D001 Additional Code 1: Additional Code 2: Not reported Additional Code 3: Not reported Additional Code 4: Not reported Additional Code 5: Not reported

Shipment Date: 20151211 Creation Date: Not reported Receipt Date: Not reported Manifest ID: 001155771PSC Trans EPA ID: CAD008364432 Trans Name: **RHO CHEM LLC** Trans 2 EPA ID: CAD983649880

Trans 2 Name: PSC ENVIRONMENTAL SERVICES OF POMONA LP

TSDF EPA ID: CAD008364432 **RHO CHEM LLC** Trans Name: TSDF Alt EPA ID: Not reported TSDF Alt Name: Not reported

352 - Other organic solids Waste Code Description:

RCRA Code: Not reported

Meth Code: H141 - Storage, Bulking, And/Or Transfer Off Site--No Treatment/Reovery (H010-H129) Or (H131-H135)

Quantity Tons: 0.069 Waste Quantity: 138 Quantity Unit: Ρ

Additional Code 1: Not reported Additional Code 2: Not reported Additional Code 3: Not reported Additional Code 4: Not reported Additional Code 5: Not reported

Shipment Date: 20151211 Not reported Creation Date: Receipt Date: Not reported Manifest ID: 001155771PSC Trans EPA ID: CAD008364432 Trans Name: **RHO CHEM LLC** Trans 2 EPA ID: CAD983649880

Trans 2 Name: PSC ENVIRONMENTAL SERVICES OF POMONA LP

TSDF EPA ID: CAD008364432 Trans Name: **RHO CHEM LLC** TSDF Alt EPA ID: Not reported TSDF Alt Name: Not reported

Waste Code Description: 352 - Other organic solids

RCRA Code: Not reported

Meth Code: H141 - Storage, Bulking, And/Or Transfer Off Site--No Treatment/Reovery (H010-H129) Or (H131-H135)

Quantity Tons: 0.3105 621 Waste Quantity: Quantity Unit:

Not reported Additional Code 1: Additional Code 2: Not reported Additional Code 3: Not reported

Direction Distance

EDR ID Number Elevation Site Database(s) **EPA ID Number**

HOME DEPOT 0616 (Continued)

1008879968

Additional Code 4: Not reported Additional Code 5: Not reported

Additional Info:

Year: 2011

Gen EPA ID: CAR000168328

Shipment Date: 20111214 Creation Date: Not reported Receipt Date: Not reported Manifest ID: 000122734MWI Trans EPA ID: CAD008364432 Trans Name: **RHO CHEM LLC** Trans 2 EPA ID: CAD983649880

Trans 2 Name: PSC ENVIRONMENTAL SERVICES OF POMONA LP

TSDF EPA ID: CAD008364432 **RHO CHEM LLC** Trans Name: TSDF Alt EPA ID: Not reported TSDF Alt Name: Not reported

Waste Code Description: 791 - Liquids with pH < 2 792 Liquids with pH < 2 with metals

RCRA Code: D002

H141 - Storage, Bulking, And/Or Transfer Off Site--No Meth Code:

Treatment/Reovery (H010-H129) Or (H131-H135)

Quantity Tons: 0.004 Waste Quantity: 8 Quantity Unit: Ρ

Additional Code 1: Not reported Additional Code 2: Not reported Not reported Additional Code 3: Additional Code 4: Not reported Additional Code 5: Not reported

Shipment Date: 20111214 Creation Date: Not reported Not reported Receipt Date: Manifest ID: 000122734MWI Trans EPA ID: CAD008364432 Trans Name: **RHO CHEM LLC** Trans 2 EPA ID: CAD983649880

Trans 2 Name: PSC ENVIRONMENTAL SERVICES OF POMONA LP

TSDF EPA ID: CAD008364432 Trans Name: **RHO CHEM LLC** TSDF Alt EPA ID: Not reported TSDF Alt Name: Not reported

Waste Code Description: 122 - Alkaline solution without metals (pH > 12.5

RCRA Code:

Meth Code: H141 - Storage, Bulking, And/Or Transfer Off Site--No

Treatment/Reovery (H010-H129) Or (H131-H135)

Quantity Tons: 0.016 Waste Quantity: 32 Quantity Unit:

Additional Code 1: Not reported Additional Code 2: Not reported Additional Code 3: Not reported Additional Code 4: Not reported Additional Code 5: Not reported

Direction Distance

EDR ID Number Elevation Site Database(s) **EPA ID Number**

HOME DEPOT 0616 (Continued)

1008879968

Shipment Date: 20111214

Creation Date: 7/19/2012 22:00:21 Receipt Date: 20111215 Manifest ID: 000122734MWI Trans EPA ID: CAD008364432 Trans Name: RHO CHEM LLC Trans 2 EPA ID: CAD983649880

PSC ENVIRONMENTAL SERVICES OF POMONA LP Trans 2 Name:

TSDF EPA ID: CAD008364432 Trans Name: RHO CHEM LLC TSDF Alt EPA ID: Not reported TSDF Alt Name: Not reported

214 - Unspecified solvent mixture Waste Code Description:

RCRA Code:

Meth Code: H061 - Fuel Blending Prior To Energy Recovery At Another Site

Quantity Tons: 0.046 Waste Quantity: 92 Quantity Unit: Ρ Additional Code 1: D001 Additional Code 2: Not reported Additional Code 3: Not reported Additional Code 4: Not reported Additional Code 5: Not reported

Shipment Date: 20111214

Creation Date: 7/19/2012 22:00:21 Receipt Date: 20111215 Manifest ID: 000122734MWI Trans EPA ID: CAD008364432 Trans Name: **RHO CHEM LLC** Trans 2 EPA ID: CAD983649880

Trans 2 Name: PSC ENVIRONMENTAL SERVICES OF POMONA LP

TSDF EPA ID: CAD008364432 Trans Name: **RHO CHEM LLC** TSDF Alt EPA ID: Not reported TSDF Alt Name: Not reported

Waste Code Description: 331 - Off-specification, aged, or surplus organics

RCRA Code:

H141 - Storage, Bulking, And/Or Transfer Off Site--No Meth Code:

Treatment/Reovery (H010-H129) Or (H131-H135)

Quantity Tons: 0.0395 Waste Quantity: 79 Quantity Unit: P Additional Code 1: D008 Additional Code 2: D007 D005 Additional Code 3: Additional Code 4: D001 Additional Code 5: Not reported

Shipment Date: 20111214 Creation Date: 7/19/2012 22:00:21

Receipt Date: 20111215 Manifest ID: 000122734MWI Trans EPA ID: CAD008364432 Trans Name: **RHO CHEM LLC** Trans 2 EPA ID: CAD983649880

Trans 2 Name: PSC ENVIRONMENTAL SERVICES OF POMONA LP

Distance

Elevation Site Database(s) EPA ID Number

HOME DEPOT 0616 (Continued)

1008879968

EDR ID Number

TSDF EPA ID:
CAD008364432
Trans Name:
RHO CHEM LLC
TSDF Alt EPA ID:
Not reported
TSDF Alt Name:
Waste Code Description:
RCRA Code:
Not reported
Not reported
Not reported

Meth Code: H141 - Storage, Bulking, And/Or Transfer Off Site--No

Treatment/Reovery (H010-H129) Or (H131-H135)

Quantity Tons:0.1485Waste Quantity:297Quantity Unit:P

Additional Code 1: Not reported Additional Code 2: Not reported Additional Code 3: Not reported Additional Code 4: Not reported Additional Code 5: Not reported

 Shipment Date:
 20111214

 Creation Date:
 Not reported

 Receipt Date:
 Not reported

 Manifest ID:
 000122734MWI

 Trans EPA ID:
 CAD008364432

 Trans Name:
 RHO CHEM LLC

 Trans 2 EPA ID:
 CAD983649880

Trans 2 Name: PSC ENVIRONMENTAL SERVICES OF POMONA LP

TSDF EPA ID: CAD008364432
Trans Name: RHO CHEM LLC
TSDF Alt EPA ID: Not reported
TSDF Alt Name: Not reported

Waste Code Description: 221 - Waste oil and mixed oil

RCRA Code: Not reported

Meth Code: H141 - Storage, Bulking, And/Or Transfer Off Site--No

Treatment/Reovery (H010-H129) Or (H131-H135)

Quantity Tons:0.145Waste Quantity:290Quantity Unit:P

Additional Code 1:

Additional Code 2:

Additional Code 3:

Additional Code 4:

Additional Code 4:

Additional Code 5:

Not reported

Not reported

Not reported

Not reported

 Shipment Date:
 20111214

 Creation Date:
 Not reported

 Receipt Date:
 Not reported

 Manifest ID:
 000122734MWI

 Trans EPA ID:
 CAD008364432

 Trans Name:
 RHO CHEM LLC

 Trans 2 EPA ID:
 CAD983649880

Trans 2 Name: PSC ENVIRONMENTAL SERVICES OF POMONA LP

TSDF EPA ID:
CAD008364432
Trans Name:
RHO CHEM LLC
TSDF Alt EPA ID:
Not reported
TSDF Alt Name:
Waste Code Description:
RCRA Code:
Not reported
Not reported
Not reported

Meth Code: H141 - Storage, Bulking, And/Or Transfer Off Site--No

Direction Distance Elevation

evation Site Database(s) EPA ID Number

HOME DEPOT 0616 (Continued)

1008879968

EDR ID Number

Treatment/Reovery (H010-H129) Or (H131-H135)

Quantity Tons:0.12Waste Quantity:240Quantity Unit:P

Additional Code 1: Not reported Additional Code 2: Not reported Additional Code 3: Not reported Additional Code 4: Not reported Additional Code 5: Not reported Not reported

 Shipment Date:
 20111214

 Creation Date:
 Not reported

 Receipt Date:
 Not reported

 Manifest ID:
 000122734MWI

 Trans EPA ID:
 CAD008364432

 Trans Name:
 RHO CHEM LLC

 Trans 2 EPA ID:
 CAD983649880

Trans 2 Name: PSC ENVIRONMENTAL SERVICES OF POMONA LP

TSDF EPA ID: CAD008364432
Trans Name: RHO CHEM LLC
TSDF Alt EPA ID: Not reported
TSDF Alt Name: Not reported

Waste Code Description: 213 - Hydrocarbon solvents (benzene, hexane, Stoddard, etc.

RCRA Code: D018

Meth Code: H061 - Fuel Blending Prior To Energy Recovery At Another Site

Quantity Tons: 0.007 Waste Quantity: 14 Quantity Unit: Ρ Additional Code 1: D001 Additional Code 2: Not reported Additional Code 3: Not reported Additional Code 4: Not reported Additional Code 5: Not reported

 Shipment Date:
 20111031

 Creation Date:
 Not reported

 Receipt Date:
 Not reported

 Manifest ID:
 000123193MWI

 Trans EPA ID:
 CAD008364432

 Trans Name:
 RHO CHEM LLC

 Trans 2 EPA ID:
 CAD983649880

Trans 2 Name: PSC ENVIRONMENTAL SERVICES OF POMONA LP

TSDF EPA ID: CAD008364432
Trans Name: RHO CHEM LLC
TSDF Alt EPA ID: Not reported
TSDF Alt Name: Not reported

Waste Code Description: 213 - Hydrocarbon solvents (benzene, hexane, Stoddard, etc.

RCRA Code: D018

Meth Code: H061 - Fuel Blending Prior To Energy Recovery At Another Site

Quantity Tons: 0.0065
Waste Quantity: 13
Quantity Unit: P
Additional Code 1: D001
Additional Code 2: Not reported
Additional Code 3: Not reported
Additional Code 4: Not reported
Additional Code 5: Not reported

Direction Distance

EDR ID Number Elevation Site Database(s) **EPA ID Number**

HOME DEPOT 0616 (Continued)

1008879968

Shipment Date: 20111031 Creation Date: Not reported Receipt Date: Not reported Manifest ID: 000123193MWI Trans EPA ID: CAD008364432 Trans Name: **RHO CHEM LLC** Trans 2 EPA ID: CAD983649880

PSC ENVIRONMENTAL SERVICES OF POMONA LP Trans 2 Name:

TSDF EPA ID: CAD008364432 Trans Name: RHO CHEM LLC TSDF Alt EPA ID: Not reported Not reported TSDF Alt Name:

Waste Code Description: 181 - Other inorganic solid waste Organics

RCRA Code:

Meth Code: H141 - Storage, Bulking, And/Or Transfer Off Site--No

Treatment/Reovery (H010-H129) Or (H131-H135)

Quantity Tons: 0.0205 Waste Quantity: 41 Quantity Unit:

Additional Code 1: Not reported Additional Code 2: Not reported Additional Code 3: Not reported Additional Code 4: Not reported Additional Code 5: Not reported

Additional Info:

2014 Year:

Gen EPA ID: CAR000168328

Shipment Date: 20141224

Creation Date: 6/25/2015 22:15:06 Receipt Date: 20150102 Manifest ID: 000914639PSC Trans EPA ID: CAD008364432 Trans Name: **RHO CHEM LLC** Trans 2 EPA ID: CAD983649880

Trans 2 Name: PSC ENVIRONMENTAL SERVICES OF POMONA LP

TSDF EPA ID: CAD008364432 **RHO CHEM LLC** Trans Name: TSDF Alt EPA ID: Not reported Not reported TSDF Alt Name:

Waste Code Description: 181 - Other inorganic solid waste Organics

RCRA Code:

Meth Code: H141 - Storage, Bulking, And/Or Transfer Off Site--No

Treatment/Reovery (H010-H129) Or (H131-H135)

0.0025 Quantity Tons: Waste Quantity: 5 Quantity Unit: Р

Additional Code 1: Not reported Additional Code 2: Not reported Additional Code 3: Not reported Additional Code 4: Not reported Additional Code 5: Not reported

Shipment Date: 20141224

Creation Date: 6/25/2015 22:15:06

20150102 Receipt Date:

Direction Distance

EDR ID Number Elevation Site Database(s) **EPA ID Number**

HOME DEPOT 0616 (Continued)

1008879968

Manifest ID: 000914639PSC CAD008364432 Trans EPA ID: Trans Name: **RHO CHEM LLC** Trans 2 EPA ID: CAD983649880

Trans 2 Name: PSC ENVIRONMENTAL SERVICES OF POMONA LP

TSDF EPA ID: CAD008364432 **RHO CHEM LLC** Trans Name: TSDF Alt EPA ID: Not reported TSDF Alt Name: Not reported

Waste Code Description: 214 - Unspecified solvent mixture

RCRA Code: D035

Meth Code: H061 - Fuel Blending Prior To Energy Recovery At Another Site

Quantity Tons: 0.079 Waste Quantity: 158 Quantity Unit: Additional Code 1: D018 Additional Code 2: D001 Additional Code 3: Not reported Additional Code 4: Not reported Additional Code 5: Not reported

Shipment Date: 20141224

Creation Date: 6/25/2015 22:15:06

Receipt Date: 20150102 Manifest ID: 000914639PSC Trans EPA ID: CAD008364432 Trans Name: **RHO CHEM LLC** Trans 2 EPA ID: CAD983649880

PSC ENVIRONMENTAL SERVICES OF POMONA LP Trans 2 Name:

TSDF EPA ID: CAD008364432 **RHO CHEM LLC** Trans Name: TSDF Alt EPA ID: Not reported TSDF Alt Name: Not reported

Waste Code Description: 331 - Off-specification, aged, or surplus organics

D016 RCRA Code:

Meth Code: H141 - Storage, Bulking, And/Or Transfer Off Site--No

Treatment/Reovery (H010-H129) Or (H131-H135)

Quantity Tons: 0.023 Waste Quantity: 46 Quantity Unit: Р Additional Code 1: D008 Additional Code 2: D007 Additional Code 3: D005 Additional Code 4: D001 Additional Code 5: Not reported

Shipment Date: 20141224

Creation Date: 6/25/2015 22:15:06

Receipt Date: 20150102 Manifest ID: 000914639PSC CAD008364432 Trans EPA ID: Trans Name: **RHO CHEM LLC** Trans 2 EPA ID: CAD983649880

Trans 2 Name: PSC ENVIRONMENTAL SERVICES OF POMONA LP

TSDF EPA ID: CAD008364432 **RHO CHEM LLC** Trans Name: TSDF Alt EPA ID: Not reported

MAP FINDINGS Map ID Direction

Distance

EDR ID Number Elevation Site Database(s) **EPA ID Number**

HOME DEPOT 0616 (Continued)

1008879968

TSDF Alt Name: Not reported

122 - Alkaline solution without metals (pH > 12.5 Waste Code Description:

RCRA Code: D002

Meth Code: H141 - Storage, Bulking, And/Or Transfer Off Site--No

Treatment/Reovery (H010-H129) Or (H131-H135)

0.011 **Quantity Tons:** Waste Quantity: 22 Р Quantity Unit:

Additional Code 1: Not reported Additional Code 2: Not reported Additional Code 3: Not reported Additional Code 4: Not reported Additional Code 5: Not reported

Shipment Date: 20141211 Creation Date: Not reported Receipt Date: Not reported 000905405PSC Manifest ID: Trans EPA ID: CAD008364432 Trans Name: **RHO CHEM LLC** Trans 2 EPA ID: CAD983649880

Trans 2 Name: PSC ENVIRONMENTAL SERVICES OF POMONA LP

TSDF EPA ID: CAD008364432 Trans Name: **RHO CHEM LLC** TSDF Alt EPA ID: Not reported TSDF Alt Name: Not reported Waste Code Description: - Not reported RCRA Code: Not reported

Meth Code: H141 - Storage, Bulking, And/Or Transfer Off Site--No

Treatment/Reovery (H010-H129) Or (H131-H135)

Quantity Tons: 0.007 Waste Quantity: 14 Quantity Unit:

Additional Code 1: Not reported Additional Code 2: Not reported Additional Code 3: Not reported Additional Code 4: Not reported Additional Code 5: Not reported

Shipment Date: 20141211 Creation Date: Not reported Receipt Date: Not reported Manifest ID: 000905405PSC Trans EPA ID: CAD008364432 Trans Name: **RHO CHEM LLC** Trans 2 EPA ID: CAD983649880

Trans 2 Name: PSC ENVIRONMENTAL SERVICES OF POMONA LP

TSDF EPA ID: CAD008364432 Trans Name: **RHO CHEM LLC** TSDF Alt EPA ID: Not reported TSDF Alt Name: Not reported

Waste Code Description: 181 - Other inorganic solid waste Organics

RCRA Code: D008

Meth Code: H141 - Storage, Bulking, And/Or Transfer Off Site--No

Treatment/Reovery (H010-H129) Or (H131-H135)

Quantity Tons: 0.0005 Waste Quantity:

Direction Distance

EDR ID Number Elevation Site Database(s) **EPA ID Number**

HOME DEPOT 0616 (Continued)

1008879968

Quantity Unit:

Additional Code 1: Not reported Additional Code 2: Not reported Additional Code 3: Not reported Additional Code 4: Not reported Additional Code 5: Not reported

Shipment Date: 20141211 Creation Date: Not reported Receipt Date: Not reported 000905405PSC Manifest ID: CAD008364432 Trans EPA ID: Trans Name: **RHO CHEM LLC** Trans 2 EPA ID: CAD983649880

Trans 2 Name: PSC ENVIRONMENTAL SERVICES OF POMONA LP

TSDF EPA ID: CAD008364432 **RHO CHEM LLC** Trans Name: TSDF Alt EPA ID: Not reported TSDF Alt Name: Not reported

214 - Unspecified solvent mixture Waste Code Description:

RCRA Code: D035

Meth Code: H061 - Fuel Blending Prior To Energy Recovery At Another Site

Quantity Tons: 0.0425 Waste Quantity: 85 Quantity Unit: P Additional Code 1: D018 Additional Code 2: D001 Additional Code 3: Not reported Additional Code 4: Not reported Additional Code 5: Not reported

Shipment Date: 20141211 Creation Date: Not reported Receipt Date: Not reported 000905405PSC Manifest ID: Trans EPA ID: CAD008364432 **RHO CHEM LLC** Trans Name: Trans 2 EPA ID: CAD983649880

PSC ENVIRONMENTAL SERVICES OF POMONA LP Trans 2 Name:

TSDF EPA ID: CAD008364432 Trans Name: **RHO CHEM LLC** TSDF Alt EPA ID: Not reported TSDF Alt Name: Not reported

Waste Code Description: 122 - Alkaline solution without metals (pH > 12.5

RCRA Code:

Meth Code: H141 - Storage, Bulking, And/Or Transfer Off Site--No

Treatment/Reovery (H010-H129) Or (H131-H135)

Quantity Tons: 0.0245 Waste Quantity: 49 Quantity Unit:

Additional Code 1: Not reported Additional Code 2: Not reported Additional Code 3: Not reported Additional Code 4: Not reported Additional Code 5: Not reported

Shipment Date: 20141211

Direction Distance

EDR ID Number Elevation Site Database(s) **EPA ID Number**

HOME DEPOT 0616 (Continued)

1008879968

Creation Date: Not reported Not reported Receipt Date: Manifest ID: 000905405PSC Trans EPA ID: CAD008364432 Trans Name: **RHO CHEM LLC** Trans 2 EPA ID: CAD983649880

Trans 2 Name: PSC ENVIRONMENTAL SERVICES OF POMONA LP

TSDF EPA ID: CAD008364432 Trans Name: **RHO CHEM LLC** TSDF Alt EPA ID: Not reported TSDF Alt Name: Not reported

Waste Code Description: 331 - Off-specification, aged, or surplus organics

RCRA Code:

Meth Code: H141 - Storage, Bulking, And/Or Transfer Off Site--No

Treatment/Reovery (H010-H129) Or (H131-H135)

Quantity Tons: 0.0225 Waste Quantity: 45 Quantity Unit:

Additional Code 1: Not reported Additional Code 2: Not reported Additional Code 3: Not reported Additional Code 4: Not reported Additional Code 5: Not reported

Shipment Date: 20141211

Creation Date: 2/24/2015 22:15:05 Receipt Date: 20141217 Manifest ID: 000905405PSC Trans EPA ID: CAD008364432 Trans Name: **RHO CHEM LLC**

Trans 2 EPA ID: CAD983649880 Trans 2 Name: PSC ENVIRONMENTAL SERVICES OF POMONA LP

TSDF EPA ID: CAD008364432 **RHO CHEM LLC** Trans Name: TSDF Alt EPA ID: Not reported TSDF Alt Name: Not reported

Waste Code Description: 331 - Off-specification, aged, or surplus organics

RCRA Code:

H141 - Storage, Bulking, And/Or Transfer Off Site--No Meth Code:

Treatment/Reovery (H010-H129) Or (H131-H135)

Quantity Tons: 0.0425 Waste Quantity: 85 Quantity Unit: Ρ Additional Code 1: D008 Additional Code 2: D007 D005 Additional Code 3: Additional Code 4: D001 Additional Code 5: Not reported

Additional Info:

Year: 2010

Gen EPA ID: CAR000168328

20101201 Shipment Date:

Creation Date: 2/8/2011 18:30:44 Receipt Date: 20101203 Manifest ID: 000075657MWI

Direction Distance

EDR ID Number Elevation Site Database(s) **EPA ID Number**

HOME DEPOT 0616 (Continued)

1008879968

Trans EPA ID: CAD008364432 Trans Name: **RHO CHEM LLC** CAD983649880 Trans 2 EPA ID:

Trans 2 Name: PSC ENVIRONMENTAL SERVICES OF POMONA LP

TSDF EPA ID: CAD008364432 **RHO CHEM LLC** Trans Name: TSDF Alt EPA ID: Not reported TSDF Alt Name: Not reported

Waste Code Description: 214 - Unspecified solvent mixture

RCRA Code: D035

Meth Code: H061 - Fuel Blending Prior To Energy Recovery At Another Site

Quantity Tons: 0.2025 Waste Quantity: 405 Quantity Unit: Additional Code 1: D001 Additional Code 2: Not reported Additional Code 3: Not reported Additional Code 4: Not reported Additional Code 5: Not reported

Shipment Date: 20101201 Creation Date: Not reported Receipt Date: Not reported Manifest ID: 000075657MWI CAD008364432 Trans EPA ID: Trans Name: **RHO CHEM LLC** Trans 2 EPA ID: CAD983649880

Trans 2 Name: PSC ENVIRONMENTAL SERVICES OF POMONA LP

TSDF EPA ID: CAD008364432 RHO CHEM LLC Trans Name: TSDF Alt EPA ID: Not reported TSDF Alt Name: Not reported

Waste Code Description: 181 - Other inorganic solid waste Organics

RCRA Code: D016

Meth Code: H141 - Storage, Bulking, And/Or Transfer Off Site--No

Treatment/Reovery (H010-H129) Or (H131-H135)

Quantity Tons: 0.002 Waste Quantity: Quantity Unit: Р

Additional Code 1: Not reported Additional Code 2: Not reported Additional Code 3: Not reported Additional Code 4: Not reported Additional Code 5: Not reported

20101201 Shipment Date: Creation Date: Not reported Receipt Date: Not reported Manifest ID: 000075657MWI Trans EPA ID: CAD008364432 Trans Name: **RHO CHEM LLC** Trans 2 EPA ID: CAD983649880

PSC ENVIRONMENTAL SERVICES OF POMONA LP Trans 2 Name:

TSDF EPA ID: CAD008364432 Trans Name: **RHO CHEM LLC** TSDF Alt EPA ID: Not reported TSDF Alt Name: Not reported

Direction Distance Elevation

stance EDR ID Number evation Site Database(s) EPA ID Number

HOME DEPOT 0616 (Continued)

1008879968

Waste Code Description: 181 - Other inorganic solid waste Organics

RCRA Code: D016

Meth Code: H141 - Storage, Bulking, And/Or Transfer Off Site--No

Treatment/Reovery (H010-H129) Or (H131-H135)

Quantity Tons:0.0465Waste Quantity:93Quantity Unit:P

Additional Code 1: Not reported Additional Code 2: Not reported Additional Code 3: Not reported Additional Code 4: Not reported Additional Code 5: Not reported

 Shipment Date:
 20101201

 Creation Date:
 Not reported

 Receipt Date:
 Not reported

 Manifest ID:
 000075657MWI

 Trans EPA ID:
 CAD008364432

 Trans Name:
 RHO CHEM LLC

 Trans 2 EPA ID:
 CAD983649880

Trans 2 Name: PSC ENVIRONMENTAL SERVICES OF POMONA LP

TSDF EPA ID: CAD008364432
Trans Name: RHO CHEM LLC
TSDF Alt EPA ID: Not reported
TSDF Alt Name: Not reported

Waste Code Description: 122 - Alkaline solution without metals (pH > 12.5

RCRA Code: D002

Meth Code: H141 - Storage, Bulking, And/Or Transfer Off Site--No

Treatment/Reovery (H010-H129) Or (H131-H135)

Quantity Tons: 0.105
Waste Quantity: 210
Quantity Unit: P

Additional Code 1: Not reported Additional Code 2: Not reported Additional Code 3: Not reported Additional Code 4: Not reported Additional Code 5: Not reported

 Shipment Date:
 20101201

 Creation Date:
 Not reported

 Receipt Date:
 Not reported

 Manifest ID:
 000075657MWI

 Trans EPA ID:
 CAD008364432

 Trans Name:
 RHO CHEM LLC

 Trans 2 EPA ID:
 CAD983649880

Trans 2 Name: PSC ENVIRONMENTAL SERVICES OF POMONA LP

TSDF EPA ID: CAD008364432
Trans Name: RHO CHEM LLC
TSDF Alt EPA ID: Not reported
TSDF Alt Name: Not reported

Waste Code Description: 181 - Other inorganic solid waste Organics

RCRA Code: D016

Meth Code: H141 - Storage, Bulking, And/Or Transfer Off Site--No

Treatment/Reovery (H010-H129) Or (H131-H135)

Quantity Tons:0.0085Waste Quantity:17Quantity Unit:P

Direction Distance

EDR ID Number Elevation Site Database(s) **EPA ID Number**

HOME DEPOT 0616 (Continued)

1008879968

Additional Code 1: Not reported Not reported Additional Code 2: Additional Code 3: Not reported Additional Code 4: Not reported Additional Code 5: Not reported

20101201 Shipment Date: Creation Date: Not reported Receipt Date: Not reported Manifest ID: 000075657MWI Trans EPA ID: CAD008364432 Trans Name: RHO CHEM LLC Trans 2 EPA ID: CAD983649880

Trans 2 Name: PSC ENVIRONMENTAL SERVICES OF POMONA LP

TSDF EPA ID: CAD008364432 Trans Name: **RHO CHEM LLC** TSDF Alt EPA ID: Not reported TSDF Alt Name: Not reported

Waste Code Description: 181 - Other inorganic solid waste Organics

RCRA Code: D009

Meth Code: H141 - Storage, Bulking, And/Or Transfer Off Site--No

Treatment/Reovery (H010-H129) Or (H131-H135)

Quantity Tons: 0.003 Waste Quantity: 6 Quantity Unit: Additional Code 1:

Not reported Additional Code 2: Not reported Additional Code 3: Not reported Additional Code 4: Not reported Additional Code 5: Not reported

Shipment Date: 20101201 Creation Date: Not reported Receipt Date: Not reported 000075657MWI Manifest ID: Trans EPA ID: CAD008364432 **RHO CHEM LLC** Trans Name: Trans 2 EPA ID: CAD983649880

PSC ENVIRONMENTAL SERVICES OF POMONA LP Trans 2 Name:

TSDF EPA ID: CAD008364432 Trans Name: **RHO CHEM LLC** TSDF Alt EPA ID: Not reported TSDF Alt Name: Not reported 291 - Latex waste Waste Code Description: RCRA Code: Not reported

Meth Code: H141 - Storage, Bulking, And/Or Transfer Off Site--No

Treatment/Reovery (H010-H129) Or (H131-H135)

Quantity Tons: 0.0825 Waste Quantity: 165 Quantity Unit:

Additional Code 1: Not reported Additional Code 2: Not reported Additional Code 3: Not reported Additional Code 4: Not reported Additional Code 5: Not reported

Shipment Date: 20101201

Direction Distance

Elevation Site Database(s) EPA ID Number

HOME DEPOT 0616 (Continued)

1008879968

EDR ID Number

 Creation Date:
 Not reported

 Receipt Date:
 Not reported

 Manifest ID:
 000075657MWI

 Trans EPA ID:
 CAD008364432

 Trans Name:
 RHO CHEM LLC

 Trans 2 EPA ID:
 CAD983649880

Trans 2 Name: PSC ENVIRONMENTAL SERVICES OF POMONA LP

TSDF EPA ID:

Trans Name:

RHO CHEM LLC
TSDF Alt EPA ID:

TSDF Alt Name:

Waste Code Description:

RCRA Code:

CAD008364432

RHO CHEM LLC

Not reported

Not reported

291 - Latex waste

Not reported

Meth Code: H141 - Storage, Bulking, And/Or Transfer Off Site--No

Treatment/Reovery (H010-H129) Or (H131-H135)

Quantity Tons:0.1125Waste Quantity:225Quantity Unit:P

Additional Code 1: Not reported
Additional Code 2: Not reported
Additional Code 3: Not reported
Additional Code 4: Not reported
Additional Code 5: Not reported

 Shipment Date:
 20101201

 Creation Date:
 Not reported

 Receipt Date:
 Not reported

 Manifest ID:
 000075657MWI

 Trans EPA ID:
 CAD008364432

 Trans Name:
 RHO CHEM LLC

 Trans 2 EPA ID:
 CAD983649880

Trans 2 Name: PSC ENVIRONMENTAL SERVICES OF POMONA LP

TSDF EPA ID: CAD008364432
Trans Name: RHO CHEM LLC
TSDF Alt EPA ID: Not reported
TSDF Alt Name: Not reported

Waste Code Description: 221 - Waste oil and mixed oil

RCRA Code: Not reported

Meth Code: H141 - Storage, Bulking, And/Or Transfer Off Site--No

Treatment/Reovery (H010-H129) Or (H131-H135)

Quantity Tons:0.133Waste Quantity:35Quantity Unit:G

Additional Code 1: Not reported
Additional Code 2: Not reported
Additional Code 3: Not reported
Additional Code 4: Not reported
Additional Code 5: Not reported

 Shipment Date:
 20101201

 Creation Date:
 Not reported

 Receipt Date:
 Not reported

 Manifest ID:
 000075657MWI

 Trans EPA ID:
 CAD008364432

 Trans Name:
 RHO CHEM LLC

 Trans 2 EPA ID:
 CAD983649880

Trans 2 Name: PSC ENVIRONMENTAL SERVICES OF POMONA LP

Direction Distance

EDR ID Number Elevation Site Database(s) **EPA ID Number**

HOME DEPOT 0616 (Continued)

1008879968

CAD008364432 TSDF EPA ID: RHO CHEM LLC Trans Name: TSDF Alt EPA ID: Not reported TSDF Alt Name: Not reported

Waste Code Description: 141 - Off-specification, aged, or surplus inorganics

RCRA Code:

Meth Code: H141 - Storage, Bulking, And/Or Transfer Off Site--No

Treatment/Reovery (H010-H129) Or (H131-H135)

Quantity Tons: 0.002 Waste Quantity: Quantity Unit: Р

Additional Code 1: Not reported Additional Code 2: Not reported Additional Code 3: Not reported Additional Code 4: Not reported Additional Code 5: Not reported

Additional Info:

Year: 2007

Gen EPA ID: CAR000168328

Shipment Date: 20071210 Creation Date: Not reported Receipt Date: Not reported Manifest ID: 002925493JJK Trans EPA ID: CAD008364432

RHO CHEM CORPORATION Trans Name:

Trans 2 EPA ID: Not reported Trans 2 Name: Not reported TSDF EPA ID: CAD008364432

Trans Name: **RHO CHEM CORPORATION**

TSDF Alt EPA ID: Not reported TSDF Alt Name: Not reported

Waste Code Description: 181 - Other inorganic solid waste Organics

RCRA Code: D009

Meth Code: H141 - Storage, Bulking, And/Or Transfer Off Site--No

Treatment/Reovery (H010-H129) Or (H131-H135)

Quantity Tons: 0.05 100 Waste Quantity: Quantity Unit:

Additional Code 1: Not reported Additional Code 2: Not reported Additional Code 3: Not reported Additional Code 4: Not reported Additional Code 5: Not reported

Shipment Date: 20071210 Creation Date: Not reported Receipt Date: Not reported Manifest ID: 002925493JJK Trans EPA ID: CAD008364432

RHO CHEM CORPORATION Trans Name:

Trans 2 EPA ID: Not reported Trans 2 Name: Not reported CAD008364432 TSDF EPA ID:

Trans Name: **RHO CHEM CORPORATION**

TSDF Alt EPA ID: Not reported

Direction Distance

EDR ID Number Elevation Site Database(s) **EPA ID Number**

HOME DEPOT 0616 (Continued)

1008879968

TSDF Alt Name: Not reported

331 - Off-specification, aged, or surplus organics Waste Code Description:

RCRA Code: D016

Meth Code: H141 - Storage, Bulking, And/Or Transfer Off Site--No

Treatment/Reovery (H010-H129) Or (H131-H135)

Quantity Tons: 0.002 Waste Quantity: 4 Ρ Quantity Unit: Additional Code 1: D011 Additional Code 2: Not reported Additional Code 3: Not reported Additional Code 4: Not reported Additional Code 5: Not reported

Shipment Date: 20071210 Creation Date: Not reported Receipt Date: Not reported 002925493JJK Manifest ID: Trans EPA ID: CAD008364432

RHO CHEM CORPORATION Trans Name:

Trans 2 EPA ID: Not reported Trans 2 Name: Not reported TSDF EPA ID: CAD008364432

Trans Name: **RHO CHEM CORPORATION**

TSDF Alt EPA ID: Not reported TSDF Alt Name: Not reported

Waste Code Description: 791 - Liquids with pH < 2 792 Liquids with pH < 2 with metals

RCRA Code:

Meth Code: H141 - Storage, Bulking, And/Or Transfer Off Site--No

Treatment/Reovery (H010-H129) Or (H131-H135)

Quantity Tons: 0.0175 Waste Quantity: 35 Quantity Unit:

Additional Code 1: Not reported Additional Code 2: Not reported Additional Code 3: Not reported Additional Code 4: Not reported Additional Code 5: Not reported

Shipment Date: 20071210 Creation Date: Not reported Receipt Date: Not reported Manifest ID: 002925493JJK CAD008364432 Trans EPA ID:

RHO CHEM CORPORATION Trans Name:

Trans 2 EPA ID: Not reported Trans 2 Name: Not reported CAD008364432 TSDF EPA ID:

Trans Name: **RHO CHEM CORPORATION**

TSDF Alt EPA ID: Not reported TSDF Alt Name: Not reported

Waste Code Description: 122 - Alkaline solution without metals (pH > 12.5

RCRA Code: D002

Meth Code: H141 - Storage, Bulking, And/Or Transfer Off Site--No

Treatment/Reovery (H010-H129) Or (H131-H135)

Quantity Tons: 0.0025 Waste Quantity: 5

Direction Distance

EDR ID Number Elevation Site Database(s) **EPA ID Number**

HOME DEPOT 0616 (Continued)

1008879968

Quantity Unit:

Additional Code 1: Not reported Additional Code 2: Not reported Additional Code 3: Not reported Additional Code 4: Not reported Additional Code 5: Not reported

Shipment Date: 20071210 Creation Date: 3/5/2008 18:30:27 Receipt Date: 20071210 Manifest ID: 002925493JJK CAD008364432 Trans EPA ID:

RHO CHEM CORPORATION Trans Name:

Trans 2 EPA ID: Not reported Trans 2 Name: Not reported CAD008364432 TSDF EPA ID:

RHO CHEM CORPORATION Trans Name:

TSDF Alt EPA ID: Not reported TSDF Alt Name: Not reported

213 - Hydrocarbon solvents (benzene, hexane, Stoddard, etc. Waste Code Description:

RCRA Code: D018

Meth Code: H061 - Fuel Blending Prior To Energy Recovery At Another Site

Quantity Tons: 0.005 Waste Quantity: 10 Quantity Unit: P Additional Code 1: D001 Additional Code 2: Not reported Additional Code 3: Not reported

Additional Code 4: Not reported Additional Code 5: Not reported Shipment Date: 20071210

Creation Date: Not reported Receipt Date: Not reported 002925493JJK Manifest ID: Trans EPA ID: CAD008364432

Trans Name: **RHO CHEM CORPORATION**

Trans 2 EPA ID: Not reported Trans 2 Name: Not reported CAD008364432 TSDF EPA ID:

Trans Name: **RHO CHEM CORPORATION**

TSDF Alt EPA ID: Not reported TSDF Alt Name: Not reported

221 - Waste oil and mixed oil Waste Code Description:

RCRA Code: Not reported Meth Code: - Not reported Quantity Tons: 0.0025 Waste Quantity: Quantity Unit:

Additional Code 1: Not reported Additional Code 2: Not reported Additional Code 3: Not reported Additional Code 4: Not reported Additional Code 5: Not reported

Shipment Date: 20071210 Creation Date: 3/4/2008 18:31:09

Direction Distance

Elevation Site Database(s) EPA ID Number

HOME DEPOT 0616 (Continued)

1008879968

EDR ID Number

 Receipt Date:
 20071210

 Manifest ID:
 002925487JJK

 Trans EPA ID:
 CAD008364432

Trans Name: RHO CHEM CORPORATION

Trans 2 EPA ID: Not reported
Trans 2 Name: Not reported
TSDF EPA ID: CAD008364432

Trans Name: RHO CHEM CORPORATION

TSDF Alt EPA ID: Not reported TSDF Alt Name: Not reported

Waste Code Description: 221 - Waste oil and mixed oil

RCRA Code: Not reported

Meth Code: H141 - Storage, Bulking, And/Or Transfer Off Site--No

Treatment/Reovery (H010-H129) Or (H131-H135)

Quantity Tons:0.23Waste Quantity:460Quantity Unit:P

Additional Code 1: Not reported Additional Code 2: Not reported Additional Code 3: Not reported Additional Code 4: Not reported Additional Code 5: Not reported

 Shipment Date:
 20071210

 Creation Date:
 3/5/2008 18:30:27

 Receipt Date:
 20071210

 Manifest ID:
 002925493JJK

 Trans EPA ID:
 CAD008364432

Trans Name: RHO CHEM CORPORATION

Trans 2 EPA ID: Not reported
Trans 2 Name: Not reported
TSDF EPA ID: CAD008364432

Trans Name: RHO CHEM CORPORATION

TSDF Alt EPA ID: Not reported TSDF Alt Name: Not reported

Waste Code Description: 331 - Off-specification, aged, or surplus organics

RCRA Code: D035

Meth Code: H141 - Storage, Bulking, And/Or Transfer Off Site--No

Treatment/Reovery (H010-H129) Or (H131-H135)

Quantity Tons:0.02Waste Quantity:40Quantity Unit:PAdditional Code 1:D001Additional Code 2:Not reportedAdditional Code 3:Not reportedAdditional Code 4:Not reportedAdditional Code 5:Not reported

 Shipment Date:
 20071210

 Creation Date:
 3/5/2008 18:30:27

 Receipt Date:
 20071210

 Manifest ID:
 002925493JJK

 Trans EPA ID:
 CAD008364432

Trans Name: RHO CHEM CORPORATION

Trans 2 EPA ID: Not reported
Trans 2 Name: Not reported
TSDF EPA ID: CAD008364432

Direction Distance

EDR ID Number Elevation Site Database(s) **EPA ID Number**

HOME DEPOT 0616 (Continued)

1008879968

Trans Name: **RHO CHEM CORPORATION**

TSDF Alt EPA ID: Not reported Not reported TSDF Alt Name:

Waste Code Description: 331 - Off-specification, aged, or surplus organics

RCRA Code: D035

H061 - Fuel Blending Prior To Energy Recovery At Another Site Meth Code:

Quantity Tons: 0.19 Waste Quantity: 380 Quantity Unit: Additional Code 1: D001 Additional Code 2: Not reported Additional Code 3: Not reported Additional Code 4: Not reported Additional Code 5: Not reported

Shipment Date: 20071210 Creation Date: Not reported Receipt Date: Not reported Manifest ID: 002925493JJK Trans EPA ID: CAD008364432

Trans Name: **RHO CHEM CORPORATION**

Trans 2 EPA ID: Not reported Trans 2 Name: Not reported TSDF EPA ID: CAD008364432

RHO CHEM CORPORATION Trans Name:

TSDF Alt EPA ID: Not reported TSDF Alt Name: Not reported Waste Code Description: 291 - Latex waste RCRA Code: Not reported

H141 - Storage, Bulking, And/Or Transfer Off Site--No Meth Code:

Treatment/Reovery (H010-H129) Or (H131-H135)

Quantity Tons: 0.115 Waste Quantity: 230 Quantity Unit:

Additional Code 1: Not reported Additional Code 2: Not reported Additional Code 3: Not reported Additional Code 4: Not reported Additional Code 5: Not reported

Additional Info:

Year: 2008

Gen EPA ID: CAR000168328

Shipment Date: 20081216 Creation Date: 2/4/2009 18:30:08 Receipt Date: 20081217 Manifest ID: 002935411JJK Trans EPA ID: CAD008364432 Trans Name: **RHO CHEM LLC** Trans 2 EPA ID: CAR000190355

Trans 2 Name: PHILIP WEST INDUSTRIAL SERVICES

TSDF EPA ID: CAD008364432 Trans Name: **RHO CHEM LLC** TSDF Alt EPA ID: Not reported TSDF Alt Name: Not reported

Waste Code Description: 331 - Off-specification, aged, or surplus organics

Direction Distance Elevation

stance EDR ID Number evation Site Database(s) EPA ID Number

HOME DEPOT 0616 (Continued)

1008879968

RCRA Code: D035

Meth Code: H141 - Storage, Bulking, And/Or Transfer Off Site--No

Treatment/Reovery (H010-H129) Or (H131-H135)

Quantity Tons:0.06Waste Quantity:120Quantity Unit:PAdditional Code 1:D008Additional Code 2:D007Additional Code 3:D005Additional Code 4:D001Additional Code 5:Not reported

 Shipment Date:
 20081216

 Creation Date:
 Not reported

 Receipt Date:
 Not reported

 Manifest ID:
 002935411JJK

 Trans EPA ID:
 CAD008364432

 Trans Name:
 RHO CHEM LLC

 Trans 2 EPA ID:
 CAR000190355

Trans 2 Name: PHILIP WEST INDUSTRIAL SERVICES

TSDF EPA ID: CAD008364432
Trans Name: RHO CHEM LLC
TSDF Alt EPA ID: Not reported
TSDF Alt Name: Not reported

Waste Code Description: 122 - Alkaline solution without metals (pH > 12.5

RCRA Code: D002

Meth Code: H141 - Storage, Bulking, And/Or Transfer Off Site--No

Treatment/Reovery (H010-H129) Or (H131-H135)

Quantity Tons:0.0275Waste Quantity:55Quantity Unit:P

Additional Code 1: Not reported Additional Code 2: Not reported Additional Code 3: Not reported Additional Code 4: Not reported Additional Code 5: Not reported

 Shipment Date:
 20081216

 Creation Date:
 Not reported

 Receipt Date:
 Not reported

 Manifest ID:
 002935411JJK

 Trans EPA ID:
 CAD008364432

 Trans Name:
 RHO CHEM LLC

 Trans 2 EPA ID:
 CAR000190355

Trans 2 Name: PHILIP WEST INDUSTRIAL SERVICES

TSDF EPA ID: CAD008364432
Trans Name: RHO CHEM LLC
TSDF Alt EPA ID: Not reported
TSDF Alt Name: Not reported

Waste Code Description: 791 - Liquids with pH < 2 792 Liquids with pH < 2 with metals

RCRA Code: D002

Meth Code: H141 - Storage, Bulking, And/Or Transfer Off Site--No

Treatment/Reovery (H010-H129) Or (H131-H135)

Quantity Tons:0.02Waste Quantity:40Quantity Unit:P

Additional Code 1: Not reported

Direction Distance

EDR ID Number Elevation Site Database(s) **EPA ID Number**

HOME DEPOT 0616 (Continued)

1008879968

Additional Code 2: Not reported Additional Code 3: Not reported Additional Code 4: Not reported Additional Code 5: Not reported

20081216 Shipment Date: Creation Date: 2/4/2009 18:30:08 Receipt Date: 20081217 Manifest ID: 002935411JJK Trans EPA ID: CAD008364432 Trans Name: **RHO CHEM LLC** Trans 2 EPA ID: CAR000190355

PHILIP WEST INDUSTRIAL SERVICES Trans 2 Name:

TSDF EPA ID: CAD008364432 **RHO CHEM LLC** Trans Name: TSDF Alt EPA ID: Not reported TSDF Alt Name: Not reported

Waste Code Description: 331 - Off-specification, aged, or surplus organics

RCRA Code: D016

H141 - Storage, Bulking, And/Or Transfer Off Site--No Meth Code:

Treatment/Reovery (H010-H129) Or (H131-H135)

Quantity Tons: 0.005 Waste Quantity: 10 Quantity Unit: D011 Additional Code 1: Additional Code 2: D008 Additional Code 3: D006 Additional Code 4: Not reported Additional Code 5: Not reported

Shipment Date: 20081216 Creation Date: 2/4/2009 18:30:08 Receipt Date: 20081217 Manifest ID: 002935411JJK Trans EPA ID: CAD008364432 Trans Name: RHO CHEM LLC Trans 2 EPA ID: CAR000190355

Trans 2 Name: PHILIP WEST INDUSTRIAL SERVICES

TSDF EPA ID: CAD008364432 Trans Name: **RHO CHEM LLC** TSDF Alt EPA ID: Not reported TSDF Alt Name: Not reported

Waste Code Description: 331 - Off-specification, aged, or surplus organics

RCRA Code: D035

Meth Code: H061 - Fuel Blending Prior To Energy Recovery At Another Site Quantity Tons: 0.105

Waste Quantity: 210 Quantity Unit: Additional Code 1: D001 Additional Code 2: Not reported Additional Code 3: Not reported Additional Code 4: Not reported Additional Code 5: Not reported

Shipment Date: 20081216 Creation Date: Not reported Receipt Date: Not reported

Direction Distance

EDR ID Number Elevation Site Database(s) **EPA ID Number**

HOME DEPOT 0616 (Continued)

1008879968

Manifest ID: 002935411JJK Trans EPA ID: CAD008364432 Trans Name: **RHO CHEM LLC** CAR000190355 Trans 2 EPA ID:

Trans 2 Name: PHILIP WEST INDUSTRIAL SERVICES

TSDF EPA ID: CAD008364432 Trans Name: **RHO CHEM LLC** TSDF Alt EPA ID: Not reported TSDF Alt Name: Not reported

Waste Code Description: 181 - Other inorganic solid waste Organics

RCRA Code: D009

H141 - Storage, Bulking, And/Or Transfer Off Site--No Meth Code:

Treatment/Reovery (H010-H129) Or (H131-H135)

Quantity Tons: Waste Quantity: 70 Quantity Unit:

Additional Code 1: Not reported Additional Code 2: Not reported Additional Code 3: Not reported Additional Code 4: Not reported Additional Code 5: Not reported

Shipment Date: 20081216 Creation Date: Not reported Receipt Date: Not reported Manifest ID: 002935411JJK Trans EPA ID: CAD008364432 Trans Name: **RHO CHEM LLC** Trans 2 EPA ID: CAR000190355

Trans 2 Name: PHILIP WEST INDUSTRIAL SERVICES

TSDF EPA ID: CAD008364432 Trans Name: **RHO CHEM LLC** TSDF Alt EPA ID: Not reported TSDF Alt Name: Not reported

181 - Other inorganic solid waste Organics Waste Code Description:

RCRA Code: D016

Meth Code: H141 - Storage, Bulking, And/Or Transfer Off Site--No

Treatment/Reovery (H010-H129) Or (H131-H135)

Quantity Tons: 0.0025 Waste Quantity: 5 Quantity Unit: Ρ

Additional Code 1: Not reported Additional Code 2: Not reported Additional Code 3: Not reported Additional Code 4: Not reported Additional Code 5: Not reported

Shipment Date: 20081216 Creation Date: Not reported Receipt Date: Not reported 002935411JJK Manifest ID: Trans EPA ID: CAD008364432 RHO CHEM LLC Trans Name: Trans 2 EPA ID: CAR000190355

Trans 2 Name: PHILIP WEST INDUSTRIAL SERVICES

TSDF EPA ID: CAD008364432 Trans Name: **RHO CHEM LLC**

Direction Distance

Elevation Site Database(s) EPA ID Number

HOME DEPOT 0616 (Continued)

1008879968

EDR ID Number

TSDF Alt EPA ID: Not reported
TSDF Alt Name: Not reported
Waste Code Description: 291 - Latex waste
RCRA Code: Not reported

Meth Code: H141 - Storage, Bulking, And/Or Transfer Off Site--No

Treatment/Reovery (H010-H129) Or (H131-H135)

Quantity Tons:0.075Waste Quantity:150Quantity Unit:P

Additional Code 1: Not reported Additional Code 2: Not reported Additional Code 3: Not reported Additional Code 4: Not reported Additional Code 5: Not reported Not reported

 Shipment Date:
 20081216

 Creation Date:
 Not reported

 Receipt Date:
 Not reported

 Manifest ID:
 002935411JJK

 Trans EPA ID:
 CAD008364432

 Trans Name:
 RHO CHEM LLC

 Trans 2 EPA ID:
 CAR000190355

Trans 2 Name: PHILIP WEST INDUSTRIAL SERVICES

TSDF EPA ID: CAD008364432
Trans Name: RHO CHEM LLC
TSDF Alt EPA ID: Not reported
TSDF Alt Name: Not reported

Waste Code Description: 122 - Alkaline solution without metals (pH > 12.5

RCRA Code: D002

Meth Code: H141 - Storage, Bulking, And/Or Transfer Off Site--No

Treatment/Reovery (H010-H129) Or (H131-H135)

Quantity Tons: 0.005
Waste Quantity: 10
Quantity Unit: P

Additional Code 1: Not reported Additional Code 2: Not reported Additional Code 3: Not reported Additional Code 4: Not reported Additional Code 5: Not reported Not reported

Shipment Date: 20081113 Creation Date: 2/4/2009 18:30:08 Receipt Date: 20081118 Manifest ID: 002946461JJK Trans EPA ID: CAD008364432 Trans Name: RHO CHEM LLC Trans 2 EPA ID: Not reported Trans 2 Name: Not reported TSDF EPA ID: CAD008364432 **RHO CHEM LLC** Trans Name: TSDF Alt EPA ID: Not reported TSDF Alt Name: Not reported

Waste Code Description: 213 - Hydrocarbon solvents (benzene, hexane, Stoddard, etc.

RCRA Code: D018

Meth Code: H061 - Fuel Blending Prior To Energy Recovery At Another Site

Quantity Tons: 0.0025
Waste Quantity: 5

Direction Distance

EDR ID Number Elevation Site Database(s) **EPA ID Number**

HOME DEPOT 0616 (Continued)

1008879968

Quantity Unit: D001 Additional Code 1: Additional Code 2: Not reported Additional Code 3: Not reported Additional Code 4: Not reported Additional Code 5: Not reported

CERS:

Name: THE HOME DEPOT STORE #0616

Address: 12255 PIGEON PASS RD City, State, Zip: MORENO VALLEY, CA 92557

403757 Site ID: 10140185 CERS ID:

CERS Description: Chemical Storage Facilities

Violations:

Site ID: 403757

The Home Depot Store #0616 Site Name:

Violation Date: 06-16-2021 Citation: **Un-Specified**

Violation Description: Business Plan Program - Operations/Maintenance - General Local

Ordinance

Violation Notes: Returned to compliance on 08/10/2021, OBSERVATION: Observed faded

> NFPA-704 signs located in the following areas: front of store entrance, back door near loading dock and on the back up diesel

generator. CORRECTIVE ACTION: Owner/operator shall replace all faded or otherwise unrecognizable NFPA-704 signs. Submit photos to this

department.

Violation Division: Riverside County Department of Env Health

HMRRP Violation Program: Violation Source: CERS,

Site ID: 403757

Site Name: The Home Depot Store #0616

Violation Date: 08-03-2021 Citation: **Un-Specified**

Violation Description: Business Plan Program - Operations/Maintenance - General Local

Violation Notes: Returned to compliance on 08/10/2021. Please refer to original

inspection for violation details. Missing backup Diesel generator NFPA

label.

Violation Division: Riverside County Department of Env Health

Violation Program: **HMRRP** Violation Source: CERS,

Site ID: 403757

Site Name: The Home Depot Store #0616

Violation Date: 08-03-2021 Citation: **Un-Specified**

Business Plan Program - Operations/Maintenance - General Local Violation Description:

Ordinance

Violation Notes: Returned to compliance on 08/10/2021. Please refer to original

inspection for violation details.

Violation Division: Riverside County Department of Env Health

Violation Program: **HMRRP** Violation Source: CERS.

Map ID MAP FINDINGS
Direction

Distance EDR ID Number
Elevation Site EPA ID Number

HOME DEPOT 0616 (Continued)

1008879968

Site ID: 403757

Site Name: The Home Depot Store #0616

Violation Date: 06-16-2021 Citation: Un-Specified

Violation Description: Business Plan Program - Administration/Documentation - General Local

Ordinance

Violation Notes: Returned to compliance on 08/03/2021. OBSERVATION: No emergency

contact posting was observed. CORRECTIVE ACTION: Owner/operator shall post emergency contact information in a conspicuous location and shall

include but not be limited to all of the following: 911; local

appropriate hospital name and phone number; primary facility emergency contact person s name and phone number; Riverside County Environmental Health Hazardous Materials Program name and phone number; California Office of Emergency Services name and phone number; National Response Center name and phone number; Poison Control Center name and phone number; and if applicable the name and phone number of a licensed

hazardous materials cleanup contractor and location of fire

extinguishers, spill control materials, and fire alarm.

Violation Division: Riverside County Department of Env Health

Violation Program: HMRRP Violation Source: CERS,

Site ID: 403757

Site Name: The Home Depot Store #0616

Violation Date: 06-16-2021

Citation: HSC 6.95 25508(a)(3) - California Health and Safety Code, Chapter

6.95, Section(s) 25508(a)(3)

Violation Description: Failure to complete and electronically submit hazardous material

inventory information for all reportable hazardous materials on site

at or above reportable quantities.

Violation Notes: Returned to compliance on 06/23/2021. OBSERVATION: The most recent

business plan submission in the statewide information management system (CERS) failed to contain a chemical inventory description page for Helium. CORRECTIVE ACTION: Owner/operator shall complete a chemical inventory page for all reportable hazardous materials on site and submit to the statewide information management system (e.g. CERS)

at http://cers.calepa.ca.gov.

Violation Division: Riverside County Department of Env Health

Violation Program: HMRRP Violation Source: CERS,

Site ID: 403757

Site Name: The Home Depot Store #0616

Violation Date: 06-16-2021 Citation: Un-Specified

Violation Description: Business Plan Program - Operations/Maintenance - General Local

Ordinance

Violation Notes: Returned to compliance on 08/10/2021. OBSERVATION: Observed the back

up diesel generator with faded product labels. CORRECTIVE ACTION: Owner/operator shall ensure all hazardous materials containers are labeled with a product name. Submit photos to this department.

Violation Division: Riverside County Department of Env Health

Violation Program: HMRRP Violation Source: CERS,

Evaluation:

Eval General Type: Compliance Evaluation Inspection

Direction Distance

Elevation Site Database(s) EPA ID Number

HOME DEPOT 0616 (Continued)

1008879968

EDR ID Number

Eval Date: 08-11-2014

Violations Found: No

Eval Type: Routine done by local agency

Eval Notes: Not reported

Eval Division: Riverside County Department of Env Health

Eval Program: HW Eval Source: CERS,

Eval General Type: Compliance Evaluation Inspection

Eval Date: 04-17-2018

Violations Found: No

Eval Type: Routine done by local agency

Eval Notes: Not reported

Eval Division: Riverside County Department of Env Health

Eval Program: HMRRP Eval Source: CERS,

Eval General Type: Compliance Evaluation Inspection

Eval Date: 04-17-2018

Violations Found: No

Eval Type: Routine done by local agency

Eval Notes: Not reported

Eval Division: Riverside County Department of Env Health

Eval Program: HW Eval Source: CERS,

Eval General Type: Compliance Evaluation Inspection

Eval Date: 06-16-2021

Violations Found: No

Eval Type: Routine done by local agency

Eval Notes: Facility is a home improvement retail store. Hazardous waste stored on

site: various retail hazardous waste, universal waste ,spent

fluorescent lights, and sweeping fertilizer waste.

Eval Division: Riverside County Department of Env Health

Eval Program: HW Eval Source: CERS,

Eval General Type: Other/Unknown
Eval Date: 08-03-2021
Violations Found: Yes

Eval Type: Other, not routine, done by local agency

Eval Notes: Reinspection following original inspection on 6/16/21

Eval Division: Riverside County Department of Env Health

Eval Program: HMRRP Eval Source: CERS,

Eval General Type: Compliance Evaluation Inspection

Eval Date: 06-16-2021

Violations Found: Yes

Eval Type: Routine done by local agency

Eval Notes: Facility is a home improvement retail store. Hazardous materials

stored on site: Diesel, lead acid batteries and helium.

Eval Division: Riverside County Department of Env Health

Eval Program: HMRRP Eval Source: CERS,

Eval General Type: Compliance Evaluation Inspection

Direction Distance

Elevation Site Database(s) EPA ID Number

HOME DEPOT 0616 (Continued)

1008879968

EDR ID Number

Eval Date: 08-11-2014

Violations Found: No

Eval Type: Routine done by local agency

Eval Notes: Not reported

Eval Division: Riverside County Department of Env Health

Eval Program: HMRRP Eval Source: CERS,

Coordinates:

Site ID: 403757

Facility Name: The Home Depot Store #0616

Env Int Type Code: HMBP
Program ID: 10140185
Coord Name: Not reported

Ref Point Type Desc: Center of a facility or station.,

Latitude: 33.942920 Longitude: -117.262630

Affiliation:

Affiliation Type Desc: CUPA District

Entity Name: Riverside Cnty Env Health

Entity Title: Not reported

Affiliation Address: 4065 County Circle Drive, Room 104

Affiliation City: Riverside
Affiliation State: CA
Affiliation Country: Not reported
Affiliation Zip: 92503
Affiliation Phone: (951) 358-5055,

Affiliation Type Desc:

Entity Name:

Entity Title:

Affiliation Address:

Affiliation City:

Affiliation State:

Document Preparer

ARCADIS U.S., Inc.

Not reported

Not reported

Not reported

Affiliation Country: Not reported Affiliation Zip: Not reported

Affiliation Phone: ,

Affiliation Type Desc: Identification Signer

Entity Name: John Falcetti, Agent for The Home Depot

Entity Title: Regulatory Compliance Specialist

Affiliation Address:

Affiliation City:

Affiliation State:

Affiliation Country:

Affiliation Country:

Affiliation Zip:

Affiliation Phone:

Not reported

Not reported

Animation Frione. ,

Affiliation Type Desc: Legal Owner

Entity Name: The Home Depot U.S.A., Inc.

Entity Title: Not reported

Affiliation Address: 2455 Paces Ferry Road, C-19

Affiliation City: Atlanta
Affiliation State: GA

Affiliation Country: United States

Direction Distance

EDR ID Number Elevation Site Database(s) **EPA ID Number**

HOME DEPOT 0616 (Continued)

1008879968

Affiliation Zip: 30339

Affiliation Phone: (770) 433-8211,

Affiliation Type Desc: Operator

The Home Depot U.S.A., Inc. **Entity Name:**

Entity Title: Not reported Affiliation Address: Not reported Affiliation City: Not reported Affiliation State: Not reported Affiliation Country: Not reported Affiliation Zip: Not reported Affiliation Phone: (770) 433-8211,

Affiliation Type Desc: Property Owner

THE HOME DEPOT U.S.A., INC. Entity Name:

Entity Title: Not reported

Affiliation Address: 2455 Paces Ferry Road, C-19

Affiliation City: Atlanta Affiliation State: GΑ

United States Affiliation Country: Affiliation Zip: 30339

Affiliation Phone: (770) 433-8211,

Facility Mailing Address Affiliation Type Desc: Mailing Address Entity Name: Entity Title: Not reported

Affiliation Address: 213 Court Street, Suite 700 c/o Compliance Dept.

Affiliation City: Middletown

Affiliation State: CT

Affiliation Country: Not reported Affiliation Zip: 06457 Affiliation Phone:

Affiliation Type Desc: Parent Corporation Entity Name: The Home Depot USA, Inc.

Entity Title: Not reported Affiliation Address: Not reported Affiliation City: Not reported Affiliation State: Not reported Affiliation Country: Not reported Affiliation Zip: Not reported

Affiliation Phone:

Environmental Contact Affiliation Type Desc: Entity Name: ARCADIS U.S., Inc.

Entity Title: Not reported

Affiliation Address: 213 Court Street, Suite 700 c/o Compliance Dept.

Affiliation City: Middletown Affiliation State: CT

Affiliation Country: Not reported Affiliation Zip: 06457 Affiliation Phone:

HWTS:

Name: HOME DEPOT #0616 12255 PIGEON PASS RD Address:

Direction Distance

EDR ID Number Elevation Site Database(s) **EPA ID Number**

HOME DEPOT 0616 (Continued)

1008879968

Address 2: Not reported

MORENO VALLEY, CA 92557 City,State,Zip:

CAR000168328 EPA ID: Inactive Date: Not reported Create Date: 01/05/2005 Not reported Last Act Date: Not reported Mailing Name:

Mailing Address: 9950 CHEMICAL ROAD

Mailing Address 2: Not reported

Mailing City, State, Zip: PASADENA, TX 775070000 Owner Name: HOME DEPOT USA Owner Address: 2455 PACES FERRY RD

Owner Address 2: Not reported

Owner City, State, Zip: ATLANTA, GA 30339 Contact Name: **ASHLEY CAMPBELL** Contact Address: 9950 CHEMICAL ROAD

Contact Address 2: Not reported

PASADENA, TX 77507 City, State, Zip:

Facility Status: Active **PERMANENT** Facility Type: Category: **FEDERAL** Latitude: 33.942934 Longitude: -117.261433

NAICS:

EPA ID: CAR000168328 2009-10-14 11:31:40.340 Create Date:

NAICS Code: 44413

NAICS Description: Hardware Stores Issued EPA ID Date: 2005-01-05 10:25:00

Inactive Date: Not reported

Facility Name: HOME DEPOT #0616 Facility Address: 12255 PIGEON PASS RD

Facility Address 2: Not reported Facility City: MORENO VALLEY Facility County: Not reported Facility State: CA

925570000 Facility Zip:

156 **DIAZ'S AUTO MECHANIC INC** RCRA NonGen / NLR 1026492873 **ESE** 23550 SUNNYMEAD BLVD STE 106 CAL000457671

1/8-1/4 **MORENO VALLEY, CA 92553** 0.208 mi.

Site 1 of 3 in cluster I 1099 ft. Relative: RCRA NonGen / NLR:

Lower Date Form Received by Agency: 20201023

Handler Name: DIAZ'S AUTO MECHANIC INC Actual:

23550 SUNNYMEAD BLVD STE 106 Handler Address: 1648 ft. Handler City, State, Zip: MORENO VALLEY, CA 92553

> EPA ID: CAL000457671 Contact Name: **CARMEN ROJAS** Contact Address: 13225 ALEXIS DR

Contact City.State.Zip: MORENO VALLEY, CA 92553

Contact Telephone: 562-307-3803 Contact Fax: Not reported

KARMENRJS9@GMAIL.COM Contact Email:

Distance EDR ID Number
Elevation Site EDR ID Number
Database(s) EPA ID Number

DIAZ'S AUTO MECHANIC INC (Continued)

1026492873

Contact Title: Not reported

EPA Region: 09

Land Type: Not reported

Federal Waste Generator Description: Not a generator, verified

Non-Notifier:

Not reported
Biennial Report Cycle:

Accessibility:

Not reported
Active Site Indicator:

Not reported
State District Owner:

Not reported
State District:

Not reported
Mailing Address:

Not reported
Not reported
Not reported

Mailing City, State, Zip: MORENO VALLEY, CA 92553

Owner Name: JESUS DIAZ
Owner Type: Other

Operator Name: CARMEN ROJAS

Operator Type: Other Short-Term Generator Activity: Nο Importer Activity: No Mixed Waste Generator: No Transporter Activity: No Transfer Facility Activity: No Recycler Activity with Storage: No Small Quantity On-Site Burner Exemption: No Smelting Melting and Refining Furnace Exemption: No **Underground Injection Control:** No Off-Site Waste Receipt: Nο Universal Waste Indicator: Nο Universal Waste Destination Facility: No Federal Universal Waste: No

Active Site Fed-Reg Treatment Storage and Disposal Facility:
Active Site Converter Treatment storage and Disposal Facility:
Active Site State-Reg Treatment Storage and Disposal Facility:
Not reported
Not reported

Active Site State-Reg Handler: -

Federal Facility Indicator: Not reported

Hazardous Secondary Material Indicator: N

Sub-Part K Indicator: Not reported Commercial TSD Indicator: No

Treatment Storage and Disposal Type:

2018 GPRA Permit Baseline:

Not reported

Not on the Baseline

Not on the Baseline

Permit Renewals Workload Universe:

Permit Workload Universe:

Permit Progress Universe:

Post-Closure Workload Universe:

Closure Workload Universe:

Not reported

Not reported

Not reported

Not reported

202 GPRA Corrective Action Baseline:

Corrective Action Workload Universe:

Subject to Corrective Action Universe:

No
Non-TSDFs Where RCRA CA has Been Imposed Universe:

TSDFs Potentially Subject to CA Under 3004 (u)/(v) Universe:

No
TSDFs Only Subject to CA under Discretionary Auth Universe:

No

Corrective Action Priority Ranking: No NCAPS ranking

Environmental Control Indicator:

Institutional Control Indicator:

Human Exposure Controls Indicator:

Groundwater Controls Indicator:

N/A

Operating TSDF Universe: Not reported

Distance EDR ID Number
Elevation Site EDR ID Number
Database(s) EPA ID Number

DIAZ'S AUTO MECHANIC INC (Continued)

1026492873

Full Enforcement Universe: Not reported

Significant Non-Complier Universe:

Unaddressed Significant Non-Complier Universe:

No Addressed Significant Non-Complier Universe:

No Significant Non-Complier With a Compliance Schedule Universe:

No

Financial Assurance Required:

Handler Date of Last Change:

Not reported
20201026

Recognized Trader-Importer:

Recognized Trader-Exporter:

No
Importer of Spent Lead Acid Batteries:

Exporter of Spent Lead Acid Batteries:

No
Recycler Activity Without Storage:

No
Manifest Broker:

No
Sub-Part P Indicator:

No

Handler - Owner Operator:

Owner/Operator Indicator: Operator

Owner/Operator Name: CARMEN ROJAS

Legal Status:OtherDate Became Current:Not reportedDate Ended Current:Not reportedOwner/Operator Address:13225 ALEXIS DR

Owner/Operator City, State, Zip: MORENO VALLEY, CA 92553

Owner/Operator Telephone: 562-307-3803
Owner/Operator Telephone Ext: Not reported
Owner/Operator Fax: Not reported
Owner/Operator Email: Not reported

Owner/Operator Indicator:
Owner/Operator Name:
Legal Status:
Date Became Current:
Date Ended Current:
Owner/Operator Address:
Owner/Operator Address:
Owner
Owner

Owner/Operator City, State, Zip: MORENO VALLEY, CA 92553

Owner/Operator Telephone: 562-212-4335
Owner/Operator Telephone Ext: Not reported
Owner/Operator Fax: Not reported
Owner/Operator Email: Not reported

Historic Generators:

Receive Date: 20201023

Handler Name: DIAZ'S AUTO MECHANIC INC

Federal Waste Generator Description: Not a generator, verified

State District Owner: Not reported

Large Quantity Handler of Universal Waste:

Recognized Trader Importer:

No
Recognized Trader Exporter:

No
Spent Lead Acid Battery Importer:

No
Spent Lead Acid Battery Exporter:

No
Current Record:

No

Non Storage Recycler Activity: Not reported Electronic Manifest Broker: Not reported

Direction Distance

EDR ID Number Elevation Site Database(s) **EPA ID Number**

DIAZ'S AUTO MECHANIC INC (Continued)

1026492873

CAL000309750

List of NAICS Codes and Descriptions:

NAICS Code: 811111

NAICS Description: GENERAL AUTOMOTIVE REPAIR

Facility Has Received Notices of Violations:

Violations: No Violations Found

Evaluation Action Summary:

Evaluations: No Evaluations Found

157 **AUTOZONE 5565** RCRA NonGen / NLR 1024814608

1/8-1/4 **MORENO VALLEY, CA 92553**

23510 SUNNYMEAD BLVD

0.225 mi.

SE

1186 ft. Site 2 of 3 in cluster I

Relative: RCRA NonGen / NLR:

Lower Date Form Received by Agency: 20060801

AUTOZONE 5565 Handler Name: Actual:

Handler Address: 23510 SUNNYMEAD BLVD 1647 ft.

Handler City, State, Zip: MORENO VALLEY, CA 92553-3049

EPA ID: CAL000309750 Contact Name: **BRYAN BLAIR**

Contact Address: DEPT 8190, 123 SOUTH FRONT STREET

Contact City, State, Zip: MEMPHIS, TN 38103 Contact Telephone: 901-495-7217 901-495-8399 Contact Fax:

Contact Email: BRYAN.BLAIR@AUTOZONE.COM

Contact Title: Not reported EPA Region: 09

Land Type: Not reported

Federal Waste Generator Description: Not a generator, verified

Non-Notifier: Not reported Biennial Report Cycle: Not reported Accessibility: Not reported Active Site Indicator: Handler Activities State District Owner: Not reported State District: Not reported

Mailing Address: **DEPT 8190, 123 S FRONT ST** Mailing City, State, Zip: MEMPHIS, TN 38103-3607 Owner Name: **AUTO ZONE CORPORTATION**

Owner Type: Other

Operator Name: **BRYAN BLAIR**

Operator Type: Other Short-Term Generator Activity: No Importer Activity: No Mixed Waste Generator: No Transporter Activity: No Transfer Facility Activity: No Recycler Activity with Storage: No Small Quantity On-Site Burner Exemption: No Smelting Melting and Refining Furnace Exemption: No **Underground Injection Control:** No Off-Site Waste Receipt: No Universal Waste Indicator: Yes

Distance Elevation Site

n Site Database(s) EPA ID Number

Not reported

AUTOZONE 5565 (Continued)

Closure Workload Universe:

1024814608

EDR ID Number

Universal Waste Destination Facility: Yes Federal Universal Waste: No

Active Site Fed-Reg Treatment Storage and Disposal Facility:
Active Site Converter Treatment storage and Disposal Facility:
Active Site State-Reg Treatment Storage and Disposal Facility:
Not reported
Not reported

Active Site State-Reg Handler: ---

Federal Facility Indicator: Not reported

Hazardous Secondary Material Indicator: N

Sub-Part K Indicator: Not reported Commercial TSD Indicator: No

Treatment Storage and Disposal Type:

2018 GPRA Permit Baseline:

2018 GPRA Renewals Baseline:

Not on the Baseline

Permit Renewals Workload Universe:

Permit Workload Universe:

Permit Progress Universe:

Post-Closure Workload Universe:

Not reported

Not reported

Not reported

Not reported

202 GPRA Corrective Action Baseline:

Corrective Action Workload Universe:

Subject to Corrective Action Universe:

No
Non-TSDFs Where RCRA CA has Been Imposed Universe:

TSDFs Potentially Subject to CA Under 3004 (u)/(v) Universe:

No
TSDFs Only Subject to CA under Discretionary Auth Universe:

No

Corrective Action Priority Ranking: No NCAPS ranking

Significant Non-Complier Universe:

Unaddressed Significant Non-Complier Universe:

No Addressed Significant Non-Complier Universe:

No Significant Non-Complier With a Compliance Schedule Universe:

No

Financial Assurance Required: Not reported Handler Date of Last Change: 20180905 Recognized Trader-Importer: No Recognized Trader-Exporter: No Importer of Spent Lead Acid Batteries: No Exporter of Spent Lead Acid Batteries: No Recycler Activity Without Storage: No Manifest Broker: No

Sub-Part P Indicator: No

Handler - Owner Operator:

Owner/Operator Indicator: Owner

Owner/Operator Name: AUTO ZONE CORPORTATION

 Legal Status:
 Other

 Date Became Current:
 Not reported

 Date Ended Current:
 Not reported

 Owner/Operator Address:
 123 S FRONT ST

Owner/Operator City, State, Zip: MEMPHIS, TN 38103-3607

Owner/Operator Telephone: 901-495-6500
Owner/Operator Telephone Ext: Not reported
Owner/Operator Fax: Not reported

Direction Distance

EDR ID Number Elevation Site Database(s) **EPA ID Number**

AUTOZONE 5565 (Continued) 1024814608

Owner/Operator Email: Not reported

Owner/Operator Indicator: Operator Owner/Operator Name: **BRYAN BLAIR** Legal Status: Other Date Became Current: Not reported Date Ended Current: Not reported

DEPT 8190, 123 SOUTH FRONT STREET Owner/Operator Address:

Owner/Operator City, State, Zip: MEMPHIS, TN 38103 Owner/Operator Telephone: 901-495-7217 Owner/Operator Telephone Ext: Not reported Owner/Operator Fax: Not reported Owner/Operator Email: Not reported

Historic Generators:

20060801 Receive Date:

AUTOZONE 5565 Handler Name:

Federal Waste Generator Description: Not a generator, verified

State District Owner: Not reported

Large Quantity Handler of Universal Waste: No Recognized Trader Importer: Nο Recognized Trader Exporter: No Spent Lead Acid Battery Importer: No Spent Lead Acid Battery Exporter: No Current Record: Yes

Non Storage Recycler Activity: Not reported Electronic Manifest Broker: Not reported

List of NAICS Codes and Descriptions:

NAICS Code: 45299

NAICS Description: ALL OTHER GENERAL MERCHANDISE STORES

Facility Has Received Notices of Violations:

Violations: No Violations Found

Evaluation Action Summary:

Evaluations: No Evaluations Found

CERS HAZ WASTE S113143776 158 **AUTOZONE 5565** SE 23510 SUNNYMEAD BLVD **HAZNET** N/A

1/8-1/4 **MORENO VALLEY, CA 92553** 0.225 mi.

CERS HAZ WASTE:

1186 ft. Site 3 of 3 in cluster I

Relative:

AUTOZONE #5565 Lower Name: Address: 23510 SUNNYMEAD BLVD Actual: City,State,Zip: MORENO VALLEY, CA 92553 1647 ft.

> Site ID: 387213 CERS ID: 10139811

CERS Description: Hazardous Waste Onsite Treatment

AUTOZONE #5565 Name:

23510 SUNNYMEAD BLVD Address: City,State,Zip: MORENO VALLEY, CA 92553 **CERS**

HWTS

Direction Distance

Elevation Site Database(s) EPA ID Number

AUTOZONE 5565 (Continued)

S113143776

EDR ID Number

Site ID: 387213 CERS ID: 10139811

CERS Description: Hazardous Waste Generator

HAZNET:

Name: AUTOZONE 5565 Address: 23510 SUNNYMEAD BLVD

Address 2: Not reported

City, State, Zip: MORENO VALLEY, CA 381033607

Contact: BRYAN BLAIR
Telephone: 9014957217
Mailing Name: Not reported

Mailing Address: DEPT 8190 123 S FRONT ST

Year: 2019

 Gepaid:
 CAL000309750

 TSD EPA ID:
 NED981723513

CA Waste Code: 214 - Unspecified solvent mixture

Disposal Method: H040 - Incineration--Thermal Destruction Other Than Use As A Fuel

Tons: 0.02500

Year: 2019

 Gepaid:
 CAL000309750

 TSD EPA ID:
 NVD980895338

CA Waste Code: 214 - Unspecified solvent mixture

Disposal Method: H141 - Storage, Bulking, And/Or Transfer Off Site--No

Treatment/Reovery (H010-H129) Or (H131-H135)

Tons: 0.00600

Year: 2019

 Gepaid:
 CAL000309750

 TSD EPA ID:
 CAD044429835

CA Waste Code: 352 - Other organic solids

Disposal Method: H141 - Storage, Bulking, And/Or Transfer Off Site--No

Treatment/Reovery (H010-H129) Or (H131-H135)

Tons: 0.15000

Year: 2019

 Gepaid:
 CAL000309750

 TSD EPA ID:
 CAD008364432

CA Waste Code: 331 - Off-specification, aged or surplus organics
Disposal Method: H141 - Storage, Bulking, And/Or Transfer Off Site--No

Treatment/Reovery (H010-H129) Or (H131-H135)

Tons: 0.00100

Year: 2019

 Gepaid:
 CAL000309750

 TSD EPA ID:
 CAD008364432

CA Waste Code: 214 - Unspecified solvent mixture

Disposal Method: H141 - Storage, Bulking, And/Or Transfer Off Site--No

Treatment/Reovery (H010-H129) Or (H131-H135)

Tons: 0.01000

Year: 2019

 Gepaid:
 CAL000309750

 TSD EPA ID:
 NED981723513

CA Waste Code: 223 - Unspecified oil-containing waste

MAP FINDINGS Map ID Direction

Distance

EDR ID Number Elevation Site Database(s) **EPA ID Number**

AUTOZONE 5565 (Continued)

S113143776

Disposal Method: H040 - Incineration--Thermal Destruction Other Than Use As A Fuel

0.05000 Tons:

Year: 2019

Gepaid: CAL000309750 TSD EPA ID: CAD059494310

CA Waste Code: 223 - Unspecified oil-containing waste

Disposal Method: H141 - Storage, Bulking, And/Or Transfer Off Site--No

Treatment/Reovery (H010-H129) Or (H131-H135)

Tons: 0.05000

Year: 2019

CAL000309750 Gepaid: TSD EPA ID: CAD008364432

CA Waste Code: 181 - Other inorganic solid waste

H141 - Storage, Bulking, And/Or Transfer Off Site--No Disposal Method:

Treatment/Reovery (H010-H129) Or (H131-H135)

Tons: 0.00500

2018 Year:

Gepaid: CAL000309750 TSD EPA ID: NVD980895338

CA Waste Code: 331 - Off-specification, aged or surplus organics Disposal Method: H141 - Storage, Bulking, And/Or Transfer Off Site--No

Treatment/Reovery (H010-H129) Or (H131-H135)

Tons: 0.00300

Year: 2018

CAL000309750 Gepaid: TSD EPA ID: CAD044429835

CA Waste Code: 223 - Unspecified oil-containing waste

Disposal Method: H141 - Storage, Bulking, And/Or Transfer Off Site--No

Treatment/Reovery (H010-H129) Or (H131-H135)

Tons: 0.05000

> Click this hyperlink while viewing on your computer to access 66 additional CA HAZNET: record(s) in the EDR Site Report.

Additional Info:

Year: 2007

Gen EPA ID: CAL000309750

Shipment Date: 20071009 Creation Date: 8/16/2012 22:15:19 Receipt Date: Not reported Manifest ID: 000568983SKS Trans EPA ID: TXR000050930

Trans Name: SAFETY-KLEEN SYSTEMS INC

Trans 2 EPA ID: OKD981588791 Trans 2 Name: TRIAD TRANSPORT TSDF EPA ID: TXD077603371

Trans Name: SAFETY-KLEEN SYSTEMS INC

TSDF Alt EPA ID: Not reported TSDF Alt Name: Not reported

Waste Code Description: 352 - Other organic solids

RCRA Code: Not reported

Direction Distance

EDR ID Number Elevation Site Database(s) **EPA ID Number**

AUTOZONE 5565 (Continued)

S113143776

Meth Code: - Not reported

Quantity Tons: 0.05 Waste Quantity: 100 Quantity Unit:

Additional Code 1: Not reported Additional Code 2: Not reported Not reported Additional Code 3: Additional Code 4: Not reported Additional Code 5: Not reported

Shipment Date: 20070302 Creation Date: 6/4/2008 18:30:08 Receipt Date: 20070312 Manifest ID: 000158664SKS Trans EPA ID: TXR000050930

Trans Name: SAFETY-KLEEN SYSTEMS INC

Trans 2 EPA ID: OKD981588791

Trans 2 Name: TRIAD TRANSPORT INC

TSDF EPA ID: TXD077603371

SAFETY-KLEEN SYSTEMS INC Trans Name:

TSDF Alt EPA ID: Not reported TSDF Alt Name: Not reported

Waste Code Description: 352 - Other organic solids

RCRA Code: Not reported

Meth Code: H141 - Storage, Bulking, And/Or Transfer Off Site--No Treatment/Reovery (H010-H129) Or (H131-H135)

Quantity Tons: 0.1 Waste Quantity: 200 Quantity Unit:

Additional Code 1: Not reported Additional Code 2: Not reported Additional Code 3: Not reported Additional Code 4: Not reported Additional Code 5: Not reported

Additional Info:

Year: 2013

CAL000309750 Gen EPA ID:

Shipment Date: 20131205

Creation Date: 3/18/2014 22:15:05

Receipt Date: 20131216 Manifest ID: 003939421SKS Trans EPA ID: TXR000081205

Trans Name: SAFETY-KLEEN SYSTEMS INC

Trans 2 EPA ID: Not reported Trans 2 Name: Not reported CAD044429835 TSDF EPA ID:

CLEAN HARBORS WILMINGTON LLC Trans Name:

TSDF Alt EPA ID: Not reported TSDF Alt Name: Not reported

352 - Other organic solids Waste Code Description:

RCRA Code: Not reported

Meth Code: H141 - Storage, Bulking, And/Or Transfer Off Site--No

Treatment/Reovery (H010-H129) Or (H131-H135)

Quantity Tons: 0.05 Waste Quantity: 100

Direction Distance Elevation

evation Site Database(s) EPA ID Number

AUTOZONE 5565 (Continued)

S113143776

EDR ID Number

Quantity Unit:

Additional Code 1:

Additional Code 2:

Additional Code 3:

Additional Code 4:

Additional Code 4:

Additional Code 5:

Not reported

Not reported

Shipment Date: 20131205

Creation Date: 3/18/2014 22:15:05

 Receipt Date:
 20131216

 Manifest ID:
 003939421SKS

 Trans EPA ID:
 TXR000081205

Trans Name: SAFETY-KLEEN SYSTEMS INC

Trans 2 EPA ID: Not reported
Trans 2 Name: Not reported
TSDF EPA ID: CAD044429835

Trans Name: CLEAN HARBORS WILMINGTON LLC

TSDF Alt EPA ID: Not reported TSDF Alt Name: Not reported

Waste Code Description: 181 - Other inorganic solid waste Organics

RCRA Code: D008

Meth Code: H141 - Storage, Bulking, And/Or Transfer Off Site--No

Treatment/Reovery (H010-H129) Or (H131-H135)

Quantity Tons:0.005Waste Quantity:10Quantity Unit:P

Additional Code 1: Not reported Additional Code 2: Not reported Additional Code 3: Not reported Additional Code 4: Not reported Additional Code 5: Not reported

Shipment Date: 20131030

Creation Date: 2/16/2014 22:15:06

 Receipt Date:
 20131108

 Manifest ID:
 003938904SKS

 Trans EPA ID:
 TXR000081205

Trans Name: SAFETY-KLEEN SYSTEMS INC

Trans 2 EPA ID: Not reported
Trans 2 Name: Not reported
TSDF EPA ID: CAD044429835

Trans Name: CLEAN HARBORS WILMINGTON LLC

TSDF Alt EPA ID: Not reported TSDF Alt Name: Not reported

Waste Code Description: 352 - Other organic solids

RCRA Code: Not reported

Meth Code: H141 - Storage, Bulking, And/Or Transfer Off Site--No

Treatment/Reovery (H010-H129) Or (H131-H135)

Quantity Tons:0.075Waste Quantity:150Quantity Unit:P

Additional Code 1: Not reported Additional Code 2: Not reported Additional Code 3: Not reported Additional Code 4: Not reported Additional Code 5: Not reported

Direction Distance

EDR ID Number Elevation Site Database(s) **EPA ID Number**

AUTOZONE 5565 (Continued)

S113143776

Shipment Date: 20131030 2/16/2014 22:15:06 Creation Date:

Receipt Date: 20131108 Manifest ID: 003938904SKS Trans EPA ID: TXR000081205

SAFETY-KLEEN SYSTEMS INC Trans Name:

Trans 2 EPA ID: Not reported Trans 2 Name: Not reported TSDF EPA ID: CAD044429835

Trans Name: CLEAN HARBORS WILMINGTON LLC

TSDF Alt EPA ID: Not reported TSDF Alt Name: Not reported

Waste Code Description: 181 - Other inorganic solid waste Organics

RCRA Code:

Meth Code: H141 - Storage, Bulking, And/Or Transfer Off Site--No

Treatment/Reovery (H010-H129) Or (H131-H135)

Quantity Tons: 0.0025 Waste Quantity: 5 Quantity Unit:

Additional Code 1: Not reported Additional Code 2: Not reported Additional Code 3: Not reported Additional Code 4: Not reported Additional Code 5: Not reported

Shipment Date: 20131014

Creation Date: 12/10/2013 22:15:06

Receipt Date: 20131028 Manifest ID: 000619376PSC Trans EPA ID: CAD008364432 **RHO CHEM LLC** Trans Name: Trans 2 EPA ID: CAD983649880

Trans 2 Name: PSC ENVIRONMENTAL SERVICES OF POMONA LP

TSDF EPA ID: CAD008364432 RHO CHEM LLC Trans Name: TSDF Alt EPA ID: Not reported TSDF Alt Name: Not reported

Waste Code Description: 214 - Unspecified solvent mixture

RCRA Code: D035

Meth Code: H141 - Storage, Bulking, And/Or Transfer Off Site--No

Treatment/Reovery (H010-H129) Or (H131-H135)

Quantity Tons: 0.016 Waste Quantity: 32 Р Quantity Unit: Additional Code 1: D007 D005 Additional Code 2: Additional Code 3: D001

Additional Code 4: Not reported Additional Code 5: Not reported

Shipment Date: 20131014

Creation Date: 12/10/2013 22:15:06

Receipt Date: 20131028 Manifest ID: 000619376PSC Trans EPA ID: CAD008364432 **RHO CHEM LLC** Trans Name: Trans 2 EPA ID: CAD983649880

Direction Distance

Elevation Site Database(s) EPA ID Number

AUTOZONE 5565 (Continued)

S113143776

EDR ID Number

Trans 2 Name: PSC ENVIRONMENTAL SERVICES OF POMONA LP

TSDF EPA ID: CAD008364432
Trans Name: RHO CHEM LLC
TSDF Alt EPA ID: Not reported
TSDF Alt Name: Not reported

Waste Code Description: 223 - Unspecified oil-containing waste

RCRA Code: Not reported

Meth Code: H141 - Storage, Bulking, And/Or Transfer Off Site--No

Treatment/Reovery (H010-H129) Or (H131-H135)

Quantity Tons:0.008Waste Quantity:16Quantity Unit:P

Additional Code 1:

Additional Code 2:

Additional Code 3:

Additional Code 4:

Additional Code 5:

Not reported

Not reported

Not reported

Not reported

Shipment Date: 20131014

Creation Date: 12/10/2013 22:15:06

 Receipt Date:
 20131028

 Manifest ID:
 000619376PSC

 Trans EPA ID:
 CAD008364432

 Trans Name:
 RHO CHEM LLC

 Trans 2 EPA ID:
 CAD983649880

Trans 2 Name: PSC ENVIRONMENTAL SERVICES OF POMONA LP

TSDF EPA ID: CAD008364432
Trans Name: RHO CHEM LLC
TSDF Alt EPA ID: Not reported
TSDF Alt Name: Not reported

Waste Code Description: 791 - Liquids with pH < 2 792 Liquids with pH < 2 with metals

RCRA Code: D002

Meth Code: H141 - Storage, Bulking, And/Or Transfer Off Site--No

Treatment/Reovery (H010-H129) Or (H131-H135)

Quantity Tons:0.006Waste Quantity:12Quantity Unit:P

Additional Code 1:

Additional Code 2:

Additional Code 3:

Additional Code 4:

Additional Code 4:

Additional Code 5:

Not reported

Not reported

Not reported

Shipment Date: 20130727

 Creation Date:
 10/17/2013 22:15:26

 Receipt Date:
 20130814

 Manifest ID:
 003850191SKS

 Trans EPA ID:
 TXR000081205

Trans Name: SAFETY-KLEEN SYSTEMS INC

Trans 2 EPA ID: Not reported
Trans 2 Name: Not reported
TSDF EPA ID: CAD980675276

Trans Name: CLEAN HARBORS BUTTONWILLOW LLC

TSDF Alt EPA ID: Not reported TSDF Alt Name: Not reported

Waste Code Description: 352 - Other organic solids

RCRA Code: Not reported

Distance

Elevation Site Database(s) EPA ID Number

AUTOZONE 5565 (Continued)

S113143776

EDR ID Number

Meth Code: H132 - Landfill Or Surface Impoundment That Will Be Closed As

Landfill(To Include On-Site Treatment And/Or Stabilization)

Quantity Tons:0.05Waste Quantity:100Quantity Unit:P

Additional Code 1: Not reported Additional Code 2: Not reported Additional Code 3: Not reported Additional Code 4: Not reported Additional Code 5: Not reported

Shipment Date: 20130727

Creation Date: 10/17/2013 22:15:26

 Receipt Date:
 20130814

 Manifest ID:
 003850191SKS

 Trans EPA ID:
 TXR000081205

Trans Name: SAFETY-KLEEN SYSTEMS INC

Trans 2 EPA ID: Not reported
Trans 2 Name: Not reported
TSDF EPA ID: CAD980675276

Trans Name: CLEAN HARBORS BUTTONWILLOW LLC

TSDF Alt EPA ID: Not reported TSDF Alt Name: Not reported

Waste Code Description: 181 - Other inorganic solid waste Organics

RCRA Code: D008

Meth Code: H132 - Landfill Or Surface Impoundment That Will Be Closed As

Landfill(To Include On-Site Treatment And/Or Stabilization)

Quantity Tons:0.01Waste Quantity:20Quantity Unit:P

Additional Code 1: Not reported Additional Code 2: Not reported Additional Code 3: Not reported Additional Code 4: Not reported Additional Code 5: Not reported Not reported

 Shipment Date:
 20130416

 Creation Date:
 6/18/2013 22:15:07

 Receipt Date:
 20130419

 Manifest ID:
 000502571PSC

 Trans EPA ID:
 CAD008364432

 Trans Name:
 RHO CHEM LLC

 Trans 2 EPA ID:
 CAD983649880

Trans 2 Name: PSC ENVIRONMENTAL SERVICES OF POMONA LP

TSDF EPA ID: CAD008364432
Trans Name: RHO CHEM LLC
TSDF Alt EPA ID: Not reported
TSDF Alt Name: Not reported

Waste Code Description: 343 - Unspecified organic liquid mixture

RCRA Code: Not reported

Meth Code: H141 - Storage, Bulking, And/Or Transfer Off Site--No Treatment/Reovery (H010-H129) Or (H131-H135)

Quantity Tons:0.005Waste Quantity:10Quantity Unit:P

Additional Code 1: Not reported Additional Code 2: Not reported

Direction Distance

EDR ID Number Elevation Site Database(s) **EPA ID Number**

AUTOZONE 5565 (Continued)

S113143776

Additional Code 3: Not reported Additional Code 4: Not reported Additional Code 5: Not reported

Additional Info:

2008 Year:

Gen EPA ID: CAL000309750

Shipment Date: 20081106 Creation Date: 4/3/2009 18:30:27 Receipt Date: 20081114

Manifest ID: 001559030SKS Trans EPA ID: TXR000050930

Trans Name: SAFETY-KLEEN SYSTEMS INC

Trans 2 EPA ID: OKD981588791 TRIAD TRANSPORT Trans 2 Name: TSDF EPA ID: NVT330010000

Trans Name: **US ECOLOGY NEVADA**

TSDF Alt EPA ID: Not reported TSDF Alt Name: Not reported

352 - Other organic solids Waste Code Description:

RCRA Code: Not reported

Meth Code: H132 - Landfill Or Surface Impoundment That Will Be Closed As

Landfill(To Include On-Site Treatment And/Or Stabilization)

Quantity Tons: 0.035 Waste Quantity: 70 Quantity Unit:

Additional Code 1: Not reported Additional Code 2: Not reported Additional Code 3: Not reported Additional Code 4: Not reported Additional Code 5: Not reported

Shipment Date: 20080820

Creation Date: 3/10/2009 14:22:05

Receipt Date: 20080829 Manifest ID: 001273434SKS Trans EPA ID: TXR000050930

Trans Name: SAFETY-KLEEN SYSTEMS INC

Trans 2 EPA ID: OKD981588791

Trans 2 Name: TRIAD TRANSPORT INC

TSDF EPA ID: NVT330010000

Trans Name: **US ECOLOGY NEVADA**

TSDF Alt EPA ID: Not reported TSDF Alt Name: Not reported

352 - Other organic solids Waste Code Description:

RCRA Code: Not reported

H132 - Landfill Or Surface Impoundment That Will Be Closed As Meth Code:

Landfill(To Include On-Site Treatment And/Or Stabilization)

Quantity Tons: 0.05 Waste Quantity: 100 Quantity Unit:

Additional Code 1: Not reported Additional Code 2: Not reported Additional Code 3: Not reported Additional Code 4: Not reported Additional Code 5: Not reported

Direction Distance Elevation

Elevation Site Database(s) EPA ID Number

AUTOZONE 5565 (Continued)

S113143776

EDR ID Number

Shipment Date: 20080516

 Creation Date:
 10/1/2008 18:30:07

 Receipt Date:
 20080527

 Manifest ID:
 001037735SKS

 Trans EPA ID:
 TXR000050930

Trans Name: SAFETY-KLEEN SYSTEMS INC

 Trans 2 EPA ID:
 OKD981588791

 Trans 2 Name:
 TRIAD TRANSPORT

 TSDF EPA ID:
 TXD077603371

Trans Name: SAFETY-KLEEN SYSTEMS INC

TSDF Alt EPA ID: Not reported TSDF Alt Name: Not reported

Waste Code Description: 352 - Other organic solids

RCRA Code: Not reported

Meth Code: H141 - Storage, Bulking, And/Or Transfer Off Site--No

Treatment/Reovery (H010-H129) Or (H131-H135)

Quantity Tons:0.1Waste Quantity:200Quantity Unit:P

Additional Code 1: Not reported
Additional Code 2: Not reported
Additional Code 3: Not reported
Additional Code 4: Not reported
Additional Code 5: Not reported

Shipment Date: 20080206

Creation Date: 7/22/2008 18:30:23

 Receipt Date:
 20080218

 Manifest ID:
 000640912SKS

 Trans EPA ID:
 TXR000050930

Trans Name: SAFETY-KLEEN SYSTEMS INC

Trans 2 EPA ID: OKD981588791

Trans 2 Name: TRIAD TRANSPORT INC

TSDF EPA ID: TXD077603371

Trans Name: SAFETY-KLEEN SYSTEMS INC

TSDF Alt EPA ID: Not reported TSDF Alt Name: Not reported

Waste Code Description: 352 - Other organic solids

RCRA Code: Not reported

Meth Code: H141 - Storage, Bulking, And/Or Transfer Off Site--No

Treatment/Reovery (H010-H129) Or (H131-H135)

Quantity Tons:0.075Waste Quantity:150Quantity Unit:P

Additional Code 1: Not reported Additional Code 2: Not reported Additional Code 3: Not reported Additional Code 4: Not reported Additional Code 5: Not reported Not reported

Additional Info:

Year: 2010

Gen EPA ID: CAL000309750

Shipment Date: 20101027

Creation Date: 4/22/2011 18:30:20

Receipt Date: 20101109

Direction Distance

Elevation Site Database(s) EPA ID Number

AUTOZONE 5565 (Continued)

S113143776

EDR ID Number

 Manifest ID:
 003726485FLE

 Trans EPA ID:
 TXR000050930

Trans Name: SAFETY-KLEEN SYSTEMS INC

Trans 2 EPA ID: OKD981588791

Trans 2 Name: TRIAD TRANSPORT INC

TSDF EPA ID: NVT330010000

Trans Name: US ECOLOGY NEVADA

TSDF Alt EPA ID: Not reported TSDF Alt Name: Not reported

Waste Code Description: 352 - Other organic solids

RCRA Code: Not reported

Meth Code: H132 - Landfill Or Surface Impoundment That Will Be Closed As

Landfill(To Include On-Site Treatment And/Or Stabilization)

Quantity Tons:0.09Waste Quantity:180Quantity Unit:P

Additional Code 1: Not reported
Additional Code 2: Not reported
Additional Code 3: Not reported
Additional Code 4: Not reported
Additional Code 5: Not reported

Shipment Date: 20101027

Creation Date: 4/22/2011 18:30:20

 Receipt Date:
 20101109

 Manifest ID:
 003726485FLE

 Trans EPA ID:
 TXR000050930

Trans Name: SAFETY-KLEEN SYSTEMS INC

Trans 2 EPA ID: OKD981588791

Trans 2 Name: TRIAD TRANSPORT INC

TSDF EPA ID: NVT330010000

Trans Name: US ECOLOGY NEVADA

TSDF Alt EPA ID: Not reported TSDF Alt Name: Not reported

Waste Code Description: 181 - Other inorganic solid waste Organics

RCRA Code: Not reported

Meth Code: H132 - Landfill Or Surface Impoundment That Will Be Closed As

Landfill(To Include On-Site Treatment And/Or Stabilization)

Quantity Tons:0.0125Waste Quantity:25Quantity Unit:P

Additional Code 1: Not reported Additional Code 2: Not reported Additional Code 3: Not reported Additional Code 4: Not reported Additional Code 5: Not reported Not reported

Shipment Date: 20100806

 Creation Date:
 1/26/2011 18:30:31

 Receipt Date:
 20100819

 Manifest ID:
 003322488FLE

 Trans EPA ID:
 TXR000050930

Trans Name: SAFETY-KLEEN SYSTEMS INC

Trans 2 EPA ID: OKD981588791

Trans 2 Name: TRIAD TRANSPORT INC

TSDF EPA ID: NVT330010000

Trans Name: US ECOLOGY NEVADA

Direction Distance

EDR ID Number Elevation Site Database(s) **EPA ID Number**

AUTOZONE 5565 (Continued)

S113143776

TSDF Alt EPA ID: Not reported Not reported TSDF Alt Name:

352 - Other organic solids Waste Code Description:

RCRA Code: Not reported

Meth Code: H132 - Landfill Or Surface Impoundment That Will Be Closed As

Landfill(To Include On-Site Treatment And/Or Stabilization)

Quantity Tons: 0.075 Waste Quantity: 150 Quantity Unit:

Additional Code 1: Not reported Additional Code 2: Not reported Additional Code 3: Not reported Additional Code 4: Not reported Additional Code 5: Not reported

20100602 Shipment Date:

Creation Date: 1/19/2011 18:30:07 Receipt Date: 20100615 Manifest ID: 002470117SKS Trans EPA ID: TXR000050930

Trans Name: SAFETY-KLEEN SYSTEMS INC

Trans 2 EPA ID: OKD981588791 Trans 2 Name: TRIAD TRANSPORT TSDF EPA ID: NVT330010000 Trans Name: US ECOLOGY NEVADA

TSDF Alt EPA ID: Not reported TSDF Alt Name: Not reported

Waste Code Description: 352 - Other organic solids

RCRA Code: Not reported

H132 - Landfill Or Surface Impoundment That Will Be Closed As Meth Code:

Landfill(To Include On-Site Treatment And/Or Stabilization)

Quantity Tons: 0.06 Waste Quantity: 120 **Quantity Unit:**

Additional Code 1: Not reported Additional Code 2: Not reported Additional Code 3: Not reported Additional Code 4: Not reported Additional Code 5: Not reported

Shipment Date: 20100521

Creation Date: 1/14/2011 18:30:17 Receipt Date: 20100607 Manifest ID: 003322983FLE Trans EPA ID: TXR000050930

Trans Name: SAFETY-KLEEN SYSTEMS INC

Trans 2 EPA ID: OKD981588791 Trans 2 Name: TRIAD TRANSPORT INC TSDF EPA ID: NVT330010000

US ECOLOGY NEVADA Trans Name:

TSDF Alt EPA ID: Not reported TSDF Alt Name: Not reported

181 - Other inorganic solid waste Organics Waste Code Description:

RCRA Code:

Meth Code: H132 - Landfill Or Surface Impoundment That Will Be Closed As

Landfill(To Include On-Site Treatment And/Or Stabilization)

Quantity Tons: 0.01

Direction Distance

EDR ID Number Elevation Site Database(s) **EPA ID Number**

AUTOZONE 5565 (Continued)

S113143776

Waste Quantity: 20 **Quantity Unit:**

Additional Code 1: Not reported Additional Code 2: Not reported Additional Code 3: Not reported Additional Code 4: Not reported Additional Code 5: Not reported

Shipment Date: 20100521

Creation Date: 1/14/2011 18:30:17

Receipt Date: 20100607 Manifest ID: 003322983FLE Trans EPA ID: TXR000050930

Trans Name: SAFETY-KLEEN SYSTEMS INC

Trans 2 EPA ID: OKD981588791

TRIAD TRANSPORT INC Trans 2 Name:

NVT330010000 TSDF EPA ID:

Trans Name: **US ECOLOGY NEVADA**

TSDF Alt EPA ID: Not reported TSDF Alt Name: Not reported

Waste Code Description: 352 - Other organic solids

RCRA Code: Not reported

Meth Code: H132 - Landfill Or Surface Impoundment That Will Be Closed As

Landfill(To Include On-Site Treatment And/Or Stabilization)

Quantity Tons: 0.075 Waste Quantity: 150 Quantity Unit:

Additional Code 1: Not reported Additional Code 2: Not reported Additional Code 3: Not reported Additional Code 4: Not reported Additional Code 5: Not reported

Shipment Date: 20100316

12/3/2010 18:30:29 Creation Date:

20100406 Receipt Date: Manifest ID: 002369961SKS Trans EPA ID: TXR000050930

SAFETY-KLEEN SYSTEMS INC Trans Name:

Trans 2 EPA ID: OKD981588791

Trans 2 Name: TRIAD TRANSPORT INC

TSDF EPA ID: NVT330010000

Trans Name: **US ECOLOGY NEVADA**

TSDF Alt EPA ID: Not reported TSDF Alt Name: Not reported

352 - Other organic solids Waste Code Description:

RCRA Code: Not reported

H132 - Landfill Or Surface Impoundment That Will Be Closed As Meth Code:

Landfill(To Include On-Site Treatment And/Or Stabilization)

Quantity Tons: 0.035 Waste Quantity: 70 Quantity Unit:

Additional Code 1: Not reported Additional Code 2: Not reported Additional Code 3: Not reported Additional Code 4: Not reported Additional Code 5: Not reported

Direction Distance

EDR ID Number Elevation Site Database(s) **EPA ID Number**

AUTOZONE 5565 (Continued)

S113143776

Additional Info:

Year: 2015

Gen EPA ID: CAL000309750

Shipment Date: 20151121

2/11/2016 22:15:11 Creation Date: Receipt Date: 20151202 005104488SKS Manifest ID: Trans EPA ID: TXR000081205

Trans Name: SAFETY-KLEEN SYSTEMS INC

Trans 2 EPA ID: Not reported Trans 2 Name: Not reported TSDF EPA ID: CAD044429835

CLEAN HARBORS WILMINGTON LLC Trans Name:

TSDF Alt EPA ID: Not reported TSDF Alt Name: Not reported

352 - Other organic solids Waste Code Description:

RCRA Code: Not reported

Meth Code: H141 - Storage, Bulking, And/Or Transfer Off Site--No

Treatment/Reovery (H010-H129) Or (H131-H135)

Quantity Tons: 0.05 Waste Quantity: 100 Quantity Unit:

Additional Code 1: Not reported Additional Code 2: Not reported Additional Code 3: Not reported Additional Code 4: Not reported Additional Code 5: Not reported

Shipment Date: 20151023

Creation Date: 12/22/2015 22:15:31

Receipt Date: 20151030 Manifest ID: 001139061PSC Trans EPA ID: CAD008364432 Trans Name: RHO CHEM LLC Trans 2 EPA ID: CAD983649880

Trans 2 Name: PSC ENVIRONMENTAL SERVICES OF POMONA LP

TSDF EPA ID: CAD008364432 **RHO CHEM LLC** Trans Name: Not reported TSDF Alt EPA ID: TSDF Alt Name: Not reported

Waste Code Description: 331 - Off-specification, aged, or surplus organics

RCRA Code:

Meth Code: H061 - Fuel Blending Prior To Energy Recovery At Another Site

Quantity Tons: 0.0215 Waste Quantity: 43 Quantity Unit: Р Additional Code 1: D001 Additional Code 2: Not reported Additional Code 3: Not reported Additional Code 4: Not reported Additional Code 5: Not reported

20151023 Shipment Date:

Creation Date: 12/22/2015 22:15:31

Receipt Date: 20151030 Manifest ID: 001139061PSC

Direction Distance

Elevation Site Database(s) EPA ID Number

AUTOZONE 5565 (Continued)

S113143776

EDR ID Number

 Trans EPA ID:
 CAD008364432

 Trans Name:
 RHO CHEM LLC

 Trans 2 EPA ID:
 CAD983649880

Trans 2 Name: PSC ENVIRONMENTAL SERVICES OF POMONA LP

TSDF EPA ID: CAD008364432
Trans Name: RHO CHEM LLC
TSDF Alt EPA ID: Not reported
TSDF Alt Name: Not reported

Waste Code Description: 214 - Unspecified solvent mixture

RCRA Code: D035

Meth Code: H141 - Storage, Bulking, And/Or Transfer Off Site--No

Treatment/Reovery (H010-H129) Or (H131-H135)

Quantity Tons:0.0195Waste Quantity:39Quantity Unit:PAdditional Code 1:D007Additional Code 2:D005Additional Code 3:D001Additional Code 4:Not reportedAdditional Code 5:Not reported

Shipment Date: 20150821

Creation Date: 11/5/2015 22:15:33

 Receipt Date:
 20150903

 Manifest ID:
 005004358SKS

 Trans EPA ID:
 TXR000081205

Trans Name: SAFETY-KLEEN SYSTEMS INC

Trans 2 EPA ID: Not reported
Trans 2 Name: Not reported
TSDF EPA ID: CAD044429835

Trans Name: CLEAN HARBORS WILMINGTON LLC

TSDF Alt EPA ID: Not reported TSDF Alt Name: Not reported

Waste Code Description: 352 - Other organic solids

RCRA Code: Not reported

Meth Code: H141 - Storage, Bulking, And/Or Transfer Off Site--No

Treatment/Reovery (H010-H129) Or (H131-H135)

Quantity Tons:0.05Waste Quantity:100Quantity Unit:P

Additional Code 1: Not reported
Additional Code 2: Not reported
Additional Code 3: Not reported
Additional Code 4: Not reported
Additional Code 5: Not reported

Shipment Date: 20150618

Creation Date: 9/22/2015 22:15:49

 Receipt Date:
 20150622

 Manifest ID:
 001033829PSC

 Trans EPA ID:
 CAD008364432

 Trans Name:
 RHO CHEM LLC

 Trans 2 EPA ID:
 CAD983649880

Trans 2 Name: PSC ENVIRONMENTAL SERVICES OF POMONA LP

TSDF EPA ID: CAD008364432
Trans Name: RHO CHEM LLC
TSDF Alt EPA ID: Not reported

Direction Distance

EDR ID Number Elevation Site Database(s) **EPA ID Number**

AUTOZONE 5565 (Continued)

S113143776

TSDF Alt Name: Not reported

214 - Unspecified solvent mixture Waste Code Description:

D035 RCRA Code:

Meth Code: H141 - Storage, Bulking, And/Or Transfer Off Site--No

Treatment/Reovery (H010-H129) Or (H131-H135)

Quantity Tons: 0.0085 Waste Quantity: 17 Р Quantity Unit: Additional Code 1: D007 Additional Code 2: D005 D001 Additional Code 3: Additional Code 4: Not reported Additional Code 5: Not reported

Shipment Date: 20150618

Creation Date: 9/22/2015 22:15:49

Receipt Date: 20150622 Manifest ID: 001033829PSC Trans EPA ID: CAD008364432 Trans Name: **RHO CHEM LLC** Trans 2 EPA ID: CAD983649880

Trans 2 Name: PSC ENVIRONMENTAL SERVICES OF POMONA LP

TSDF EPA ID: CAD008364432 Trans Name: **RHO CHEM LLC** TSDF Alt EPA ID: Not reported TSDF Alt Name: Not reported

Waste Code Description: 331 - Off-specification, aged, or surplus organics

RCRA Code:

H061 - Fuel Blending Prior To Energy Recovery At Another Site Meth Code:

Quantity Tons: 0.0035 Waste Quantity: Quantity Unit: Р Additional Code 1: D001 Additional Code 2: Not reported Additional Code 3: Not reported Additional Code 4: Not reported Additional Code 5: Not reported

Shipment Date: 20150618 Creation Date: 9/22/2015 22:15:49 Receipt Date: 20150622

Manifest ID: 001033829PSC Trans EPA ID: CAD008364432 Trans Name: **RHO CHEM LLC** Trans 2 EPA ID: CAD983649880

PSC ENVIRONMENTAL SERVICES OF POMONA LP Trans 2 Name:

TSDF EPA ID: CAD008364432 Trans Name: RHO CHEM LLC TSDF Alt EPA ID: Not reported TSDF Alt Name: Not reported

Waste Code Description: 122 - Alkaline solution without metals (pH > 12.5

RCRA Code:

H141 - Storage, Bulking, And/Or Transfer Off Site--No Meth Code:

Treatment/Reovery (H010-H129) Or (H131-H135)

Quantity Tons: 0.0065 13 Waste Quantity: Quantity Unit: Ρ

Direction Distance

EDR ID Number Elevation Site Database(s) **EPA ID Number**

AUTOZONE 5565 (Continued)

S113143776

Additional Code 1: Not reported Not reported Additional Code 2: Additional Code 3: Not reported Additional Code 4: Not reported Additional Code 5: Not reported

Shipment Date: 20150618

Creation Date: 9/11/2015 22:15:40

Receipt Date: 20150702 Manifest ID: 004836886SKS Trans EPA ID: TXR000081205

Trans Name: SAFETY-KLEEN SYSTEMS INC

Trans 2 EPA ID: Not reported Trans 2 Name: Not reported TSDF EPA ID: CAD044429835

Trans Name: CLEAN HARBORS WILMINGTON LLC

TSDF Alt EPA ID: Not reported TSDF Alt Name: Not reported

Waste Code Description: 352 - Other organic solids

RCRA Code: Not reported

Meth Code: H141 - Storage, Bulking, And/Or Transfer Off Site--No

Treatment/Reovery (H010-H129) Or (H131-H135)

Quantity Tons: 0.05 Waste Quantity: 100 Quantity Unit:

Additional Code 1: Not reported Additional Code 2: Not reported Additional Code 3: Not reported Additional Code 4: Not reported Additional Code 5: Not reported

Shipment Date: 20150422 Creation Date: 7/8/2015 22:15:46 Receipt Date: 20150511 Manifest ID: 004771749SKS Trans EPA ID: TXR000081205

Trans Name: SAFETY-KLEEN SYSTEMS INC

Trans 2 EPA ID: Not reported Trans 2 Name: Not reported CAD044429835 TSDF EPA ID:

CLEAN HARBORS WILMINGTON LLC Trans Name:

TSDF Alt EPA ID: Not reported TSDF Alt Name: Not reported

352 - Other organic solids Waste Code Description:

RCRA Code: Not reported

H141 - Storage, Bulking, And/Or Transfer Off Site--No Meth Code:

Treatment/Reovery (H010-H129) Or (H131-H135)

Quantity Tons: 0.075 Waste Quantity: 150 Quantity Unit:

Additional Code 1: Not reported Additional Code 2: Not reported Additional Code 3: Not reported Additional Code 4: Not reported Additional Code 5: Not reported

Shipment Date: 20150422

Direction Distance

Elevation Site Database(s) EPA ID Number

AUTOZONE 5565 (Continued)

S113143776

EDR ID Number

 Creation Date:
 7/8/2015 22:15:46

 Receipt Date:
 20150511

 Manifest ID:
 004771749SKS

 Trans EPA ID:
 TXR000081205

Trans Name: SAFETY-KLEEN SYSTEMS INC

Trans 2 EPA ID: Not reported
Trans 2 Name: Not reported
TSDF EPA ID: CAD044429835

Trans Name: CLEAN HARBORS WILMINGTON LLC

TSDF Alt EPA ID: Not reported TSDF Alt Name: Not reported

Waste Code Description: 181 - Other inorganic solid waste Organics

RCRA Code: D008

Meth Code: H141 - Storage, Bulking, And/Or Transfer Off Site--No

Treatment/Reovery (H010-H129) Or (H131-H135)

Quantity Tons:0.01Waste Quantity:20Quantity Unit:P

Additional Code 1: Not reported Additional Code 2: Not reported Additional Code 3: Not reported Additional Code 4: Not reported Additional Code 5: Not reported

Additional Info:

Year: 2017

Gen EPA ID: CAL000309750

Shipment Date: 20171206

 Creation Date:
 6/13/2018 18:31:31

 Receipt Date:
 20171214

 Manifest ID:
 011323936FLE

 Trans EPA ID:
 MNS000110924

Trans Name: STERICYCLE SPECIALTY WASTE SOLUTIONS INC

Trans 2 EPA ID: CAR000217554

Trans 2 Name: CRUZ CONTAINERS LOGISTICS INC

TSDF EPA ID: CAD008364432
Trans Name: RHO CHEM LLC
TSDF Alt EPA ID: Not reported
TSDF Alt Name: Not reported

Waste Code Description: 181 - Other inorganic solid waste Organics

RCRA Code: D008

Meth Code: H141 - Storage, Bulking, And/Or Transfer Off Site--No

Treatment/Reovery (H010-H129) Or (H131-H135)

Quantity Tons:0.0005Waste Quantity:1Quantity Unit:P

Additional Code 1: Not reported
Additional Code 2: Not reported
Additional Code 3: Not reported
Additional Code 4: Not reported
Additional Code 5: Not reported

Shipment Date: 20171206

Creation Date: 6/13/2018 18:31:31

 Receipt Date:
 20171214

 Manifest ID:
 011323936FLE

Direction Distance

EDR ID Number Elevation Site Database(s) **EPA ID Number**

AUTOZONE 5565 (Continued)

S113143776

Trans EPA ID: MNS000110924

STERICYCLE SPECIALTY WASTE SOLUTIONS INC Trans Name:

Trans 2 EPA ID: CAR000217554

Trans 2 Name: CRUZ CONTAINERS LOGISTICS INC

TSDF EPA ID: CAD008364432 **RHO CHEM LLC** Trans Name: TSDF Alt EPA ID: Not reported TSDF Alt Name: Not reported

Waste Code Description: 214 - Unspecified solvent mixture

RCRA Code: D035

H141 - Storage, Bulking, And/Or Transfer Off Site--No Meth Code:

Treatment/Reovery (H010-H129) Or (H131-H135)

Quantity Tons: 0.0025 Waste Quantity: Quantity Unit: Additional Code 1: D007 Additional Code 2: D005 D001 Additional Code 3: Additional Code 4: Not reported Additional Code 5: Not reported

Shipment Date: 20171206

Creation Date: 6/13/2018 18:31:31

Receipt Date: 20171214 Manifest ID: 011323936FLE Trans EPA ID: MNS000110924

Trans Name: STERICYCLE SPECIALTY WASTE SOLUTIONS INC

Trans 2 EPA ID: CAR000217554

CRUZ CONTAINERS LOGISTICS INC Trans 2 Name:

TSDF EPA ID: CAD008364432 RHO CHEM LLC Trans Name: TSDF Alt EPA ID: Not reported TSDF Alt Name: Not reported

Waste Code Description: 331 - Off-specification, aged, or surplus organics

RCRA Code: Not reported

Meth Code: H141 - Storage, Bulking, And/Or Transfer Off Site--No

Treatment/Reovery (H010-H129) Or (H131-H135)

Quantity Tons: 0.01 Waste Quantity: 20 Quantity Unit:

Additional Code 1: Not reported Additional Code 2: Not reported Additional Code 3: Not reported Additional Code 4: Not reported Additional Code 5: Not reported

Shipment Date: 20170929 Creation Date: 8/3/2018 18:30:33 Receipt Date: 20171019 Manifest ID: 005948106SKS Trans EPA ID: TXR000081205

Trans Name: SAFETY-KLEEN SYSTEMS INC

Trans 2 EPA ID: MAD039322250 Trans 2 Name: **CLEAN HARBORS** TSDF EPA ID: UTD9913017

CLEAN HARBORS GRASSY MOUNTAIN Trans Name:

TSDF Alt EPA ID: Not reported

Direction Distance

EDR ID Number Elevation Site Database(s) **EPA ID Number**

AUTOZONE 5565 (Continued)

S113143776

TSDF Alt Name: Not reported

352 - Other organic solids Waste Code Description:

RCRA Code: Not reported

Meth Code: H132 - Landfill Or Surface Impoundment That Will Be Closed As

Landfill(To Include On-Site Treatment And/Or Stabilization)

Quantity Tons: 0.075 Waste Quantity: 150 Quantity Unit:

Additional Code 1: Not reported Additional Code 2: Not reported Additional Code 3: Not reported Additional Code 4: Not reported Additional Code 5: Not reported

Shipment Date: 20170929 Creation Date: 8/3/2018 18:30:33 Receipt Date: 20171020 Manifest ID: 005887956SKS Trans EPA ID: TXR000081205

SAFETY-KLEEN SYSTEMS INC Trans Name:

Trans 2 EPA ID: MAD039322250 Trans 2 Name: **CLEAN HARBORS** TSDF EPA ID: NED981723513

Trans Name: CLEAN HARBORS ENVIRONMENTAL SERVICES IN

TSDF Alt EPA ID: Not reported TSDF Alt Name: Not reported

Waste Code Description: 223 - Unspecified oil-containing waste

RCRA Code:

Meth Code: H040 - Incineration--Thermal Destruction Other Than Use As A Fuel

Quantity Tons: 0.05 100 Waste Quantity: Quantity Unit: Additional Code 1: F003 Additional Code 2: F002 Additional Code 3: F001 Additional Code 4: D001 Additional Code 5: Not reported

Shipment Date: 20170623 Creation Date: 5/17/2018 18:31:47 Receipt Date: 20170707 Manifest ID: 010204737FLE Trans EPA ID: MNS000110924

Trans Name: STERICYCLE SPECIALTY WASTE SOLUTIONS INC

Trans 2 EPA ID: CAR000217554

CRUZ CONTAINERS LOGISTICS INC Trans 2 Name:

TSDF EPA ID: CAD008364432 Trans Name: RHO CHEM LLC TSDF Alt EPA ID: Not reported TSDF Alt Name: Not reported

Waste Code Description: 122 - Alkaline solution without metals (pH > 12.5

RCRA Code:

Meth Code: H141 - Storage, Bulking, And/Or Transfer Off Site--No

Treatment/Reovery (H010-H129) Or (H131-H135)

Quantity Tons: 0.022 Waste Quantity: 44 Quantity Unit: Ρ

Direction Distance

EDR ID Number Elevation Site Database(s) **EPA ID Number**

AUTOZONE 5565 (Continued)

S113143776

Additional Code 1: Not reported Not reported Additional Code 2: Additional Code 3: Not reported Additional Code 4: Not reported Additional Code 5: Not reported

Shipment Date: 20170623 Creation Date: 5/17/2018 18:31:47

Receipt Date: 20170707 Manifest ID: 010204737FLE Trans EPA ID: MNS000110924

Trans Name: STERICYCLE SPECIALTY WASTE SOLUTIONS INC

Trans 2 EPA ID: CAR000217554

Trans 2 Name: CRUZ CONTAINERS LOGISTICS INC

TSDF EPA ID: CAD008364432 Trans Name: RHO CHEM LLC TSDF Alt EPA ID: Not reported TSDF Alt Name: Not reported

Waste Code Description: 331 - Off-specification, aged, or surplus organics

RCRA Code: D035

Meth Code: H141 - Storage, Bulking, And/Or Transfer Off Site--No

Treatment/Reovery (H010-H129) Or (H131-H135)

Quantity Tons: 0.0055 Waste Quantity: 11 Quantity Unit: P Additional Code 1: D001

Additional Code 2: Not reported Additional Code 3: Not reported Additional Code 4: Not reported Additional Code 5: Not reported

Shipment Date: 20170623

Creation Date: 5/17/2018 18:31:47

Receipt Date: 20170707 Manifest ID: 010204737FLE Trans EPA ID: MNS000110924

STERICYCLE SPECIALTY WASTE SOLUTIONS INC Trans Name:

Trans 2 EPA ID: CAR000217554

CRUZ CONTAINERS LOGISTICS INC Trans 2 Name:

TSDF EPA ID: CAD008364432 Trans Name: **RHO CHEM LLC** TSDF Alt EPA ID: Not reported TSDF Alt Name: Not reported

214 - Unspecified solvent mixture Waste Code Description:

RCRA Code:

Meth Code: H141 - Storage, Bulking, And/Or Transfer Off Site--No

Treatment/Reovery (H010-H129) Or (H131-H135)

Quantity Tons: 0.0105 Waste Quantity: 21 Quantity Unit: Additional Code 1: D007 Additional Code 2: D005 Additional Code 3: D001

Additional Code 4: Not reported Additional Code 5: Not reported

Shipment Date: 20170623

Direction Distance

EDR ID Number Elevation Site Database(s) **EPA ID Number**

AUTOZONE 5565 (Continued)

S113143776

Creation Date: 5/17/2018 18:31:47 Receipt Date: 20170707 Manifest ID: 010204737FLE Trans EPA ID: MNS000110924

Trans Name: STERICYCLE SPECIALTY WASTE SOLUTIONS INC

Trans 2 EPA ID: CAR000217554

Trans 2 Name: CRUZ CONTAINERS LOGISTICS INC

TSDF EPA ID: CAD008364432 Trans Name: **RHO CHEM LLC** TSDF Alt EPA ID: Not reported TSDF Alt Name: Not reported

181 - Other inorganic solid waste Organics Waste Code Description:

RCRA Code:

Meth Code: H141 - Storage, Bulking, And/Or Transfer Off Site--No

Treatment/Reovery (H010-H129) Or (H131-H135)

Quantity Tons: 0.002 Waste Quantity: Quantity Unit:

Additional Code 1: Not reported Additional Code 2: Not reported Additional Code 3: Not reported Additional Code 4: Not reported Additional Code 5: Not reported

Shipment Date: 20170601

Creation Date: 10/9/2018 18:30:56 Receipt Date: 20170620 Manifest ID: 006018277SKS

Trans Name: SAFETY-KLEEN SYSTEMS INC

Trans 2 EPA ID: MAD039322250 Trans 2 Name: **CLEAN HARBORS** TSDF EPA ID: UTD991301748

Trans Name: **CLEAN HARBORS GRASSY MOUNTAIN**

TSDF Alt EPA ID: Not reported TSDF Alt Name: Not reported

Waste Code Description: 352 - Other organic solids

RCRA Code:

H132 - Landfill Or Surface Impoundment That Will Be Closed As Meth Code:

TXR000081205

Landfill(To Include On-Site Treatment And/Or Stabilization)

Quantity Tons: 0.075 Waste Quantity: 150 Quantity Unit:

Additional Code 1: Not reported Additional Code 2: Not reported Additional Code 3: Not reported Additional Code 4: Not reported Additional Code 5: Not reported

Additional Info:

Trans EPA ID:

Year: 2009

Gen EPA ID: CAL000309750

20091202 Shipment Date:

Creation Date: 6/30/2010 18:30:18 Receipt Date: 20091217 Manifest ID: 002006937SKS

Direction Distance

Elevation Site Database(s) EPA ID Number

AUTOZONE 5565 (Continued)

S113143776

EDR ID Number

Trans EPA ID: TXR000050930

Trans Name: SAFETY-KLEEN SYSTEMS INC

Trans 2 EPA ID: OKD981588791

Trans 2 Name: TRIAD TRANSPORT INC

TSDF EPA ID: NVT330010000

Trans Name: US ECOLOGY NEVADA

TSDF Alt EPA ID: Not reported TSDF Alt Name: Not reported

Waste Code Description: 352 - Other organic solids

RCRA Code: Not reported

Meth Code: H132 - Landfill Or Surface Impoundment That Will Be Closed As

Landfill(To Include On-Site Treatment And/Or Stabilization)

Quantity Tons:0.06Waste Quantity:120Quantity Unit:P

Additional Code 1: Not reported
Additional Code 2: Not reported
Additional Code 3: Not reported
Additional Code 4: Not reported
Additional Code 5: Not reported

Shipment Date: 20090903

 Creation Date:
 3/5/2010 18:31:00

 Receipt Date:
 20090917

 Manifest ID:
 000602115SKS

 Trans EPA ID:
 TXR000050930

Trans Name: SAFETY-KLEEN SYSTEMS INC

Trans 2 EPA ID: OKD981588791

Trans 2 Name: TRIAD TRANSPORT INC

TSDF EPA ID: NVT330010000

Trans Name: US ECOLOGY NEVADA

TSDF Alt EPA ID: Not reported TSDF Alt Name: Not reported

Waste Code Description: 352 - Other organic solids

RCRA Code: Not reported

Meth Code: H132 - Landfill Or Surface Impoundment That Will Be Closed As

Landfill(To Include On-Site Treatment And/Or Stabilization)

Quantity Tons:0.05Waste Quantity:100Quantity Unit:P

Additional Code 1: Not reported
Additional Code 2: Not reported
Additional Code 3: Not reported
Additional Code 4: Not reported
Additional Code 5: Not reported

Shipment Date: 20090608

Creation Date: 10/13/2009 18:30:10

 Receipt Date:
 20090616

 Manifest ID:
 001960009SKS

 Trans EPA ID:
 TXR000050930

Trans Name: SAFETY-KLEEN SYSTEMS INC

Trans 2 EPA ID: OKD981588791

Trans 2 Name: TRIAD TRANSPORT INC

TSDF EPA ID: NVT330010000

Trans Name: US ECOLOGY NEVADA

TSDF Alt EPA ID: Not reported

Direction Distance

EDR ID Number Elevation Site Database(s) **EPA ID Number**

AUTOZONE 5565 (Continued)

S113143776

TSDF Alt Name: Not reported

352 - Other organic solids Waste Code Description:

RCRA Code: Not reported

Meth Code: H132 - Landfill Or Surface Impoundment That Will Be Closed As

Landfill(To Include On-Site Treatment And/Or Stabilization)

Quantity Tons: 200 Waste Quantity: Quantity Unit:

Additional Code 1: Not reported Additional Code 2: Not reported Additional Code 3: Not reported Additional Code 4: Not reported Additional Code 5: Not reported

Shipment Date: 20090519 Creation Date: 7/2/2009 18:30:08 Receipt Date: 20090522 Manifest ID: 000278622JJK Trans EPA ID: CAD082699562

NRC ENVIRONMENTAL SERVICES INC Trans Name:

Trans 2 EPA ID: Not reported Trans 2 Name: Not reported TSDF EPA ID: CAD028409019

Trans Name: **CROSBY & OVERTON INC**

TSDF Alt EPA ID: Not reported TSDF Alt Name: Not reported

Waste Code Description: 223 - Unspecified oil-containing waste

RCRA Code: Not reported

H141 - Storage, Bulking, And/Or Transfer Off Site--No Meth Code:

Treatment/Reovery (H010-H129) Or (H131-H135)

Quantity Tons: 0.14 Waste Quantity: 280 Quantity Unit:

Additional Code 1: Not reported Additional Code 2: Not reported Additional Code 3: Not reported Additional Code 4: Not reported Additional Code 5: Not reported

Shipment Date: 20090507 Creation Date: 9/9/2009 18:30:22 Receipt Date: 20090519 Manifest ID: 001747240SKS Trans EPA ID: TXR000050930

SAFETY-KLEEN SYSTEMS INC Trans Name:

Trans 2 EPA ID: OKD981588791 Trans 2 Name: TRIAD TRANSPORT TSDF EPA ID: NVT330010000 Trans Name: US ECOLOGY NEVADA

TSDF Alt EPA ID: Not reported TSDF Alt Name: Not reported

Waste Code Description: 352 - Other organic solids

RCRA Code: Not reported

Meth Code: H132 - Landfill Or Surface Impoundment That Will Be Closed As

Landfill(To Include On-Site Treatment And/Or Stabilization)

Quantity Tons: 0.1 Waste Quantity: 200

Direction Distance

EDR ID Number Elevation Site Database(s) **EPA ID Number**

AUTOZONE 5565 (Continued)

S113143776

Quantity Unit:

Additional Code 1: Not reported Additional Code 2: Not reported Additional Code 3: Not reported Additional Code 4: Not reported Additional Code 5: Not reported

Shipment Date: 20090314

Creation Date: 7/20/2009 18:30:18

Receipt Date: 20090326 Manifest ID: 001681465SKS Trans EPA ID: TXR000050930

Trans Name: SAFETY-KLEEN SYSTEMS INC

Trans 2 EPA ID: OKD981588791 Trans 2 Name: TRIAD TRANSPORT TSDF EPA ID: NVT330010000 US ECOLOGY NEVADA Trans Name:

TSDF Alt EPA ID: Not reported TSDF Alt Name: Not reported

352 - Other organic solids Waste Code Description:

RCRA Code: Not reported

Meth Code: H132 - Landfill Or Surface Impoundment That Will Be Closed As

Landfill(To Include On-Site Treatment And/Or Stabilization)

Quantity Tons: Waste Quantity: 200 Quantity Unit: Ρ

Additional Code 1: Not reported Additional Code 2: Not reported Additional Code 3: Not reported Additional Code 4: Not reported Additional Code 5: Not reported

Shipment Date: 20090115

Creation Date: 5/26/2009 18:30:08

Receipt Date: 20090127 Manifest ID: 001537184SKS Trans EPA ID: TXR000050930

Trans Name: SAFETY-KLEEN SYSTEMS INC

Trans 2 EPA ID: OKD981588791

Trans 2 Name: TRIAD TRANSPORT INC

TSDF EPA ID: NVT330010000

Trans Name: US ECOLOGY NEVADA

TSDF Alt EPA ID: Not reported TSDF Alt Name: Not reported

352 - Other organic solids Waste Code Description:

RCRA Code: Not reported

Meth Code: H132 - Landfill Or Surface Impoundment That Will Be Closed As

Landfill(To Include On-Site Treatment And/Or Stabilization)

Quantity Tons: 0.1 Waste Quantity: 200 Quantity Unit:

Additional Code 1: Not reported Not reported Additional Code 2: Additional Code 3: Not reported Additional Code 4: Not reported Additional Code 5: Not reported

Direction Distance

EDR ID Number Elevation Site Database(s) **EPA ID Number**

AUTOZONE 5565 (Continued)

S113143776

Additional Info:

Year: 2016

Gen EPA ID: CAL000309750

Shipment Date: 20151121

2/11/2016 22:15:11 Creation Date: Receipt Date: 20151202 005104488SKS Manifest ID: Trans EPA ID: TXR000081205

Trans Name: SAFETY-KLEEN SYSTEMS INC

Trans 2 EPA ID: Not reported Trans 2 Name: Not reported TSDF EPA ID: CAD044429835

CLEAN HARBORS WILMINGTON LLC Trans Name:

TSDF Alt EPA ID: Not reported TSDF Alt Name: Not reported

352 - Other organic solids Waste Code Description:

RCRA Code: Not reported

Meth Code: H141 - Storage, Bulking, And/Or Transfer Off Site--No

Treatment/Reovery (H010-H129) Or (H131-H135)

Quantity Tons: 0.05 Waste Quantity: 100 Quantity Unit:

Additional Code 1: Not reported Additional Code 2: Not reported Additional Code 3: Not reported Additional Code 4: Not reported Additional Code 5: Not reported

Shipment Date: 20151023

Creation Date: 12/22/2015 22:15:31

Receipt Date: 20151030 Manifest ID: 001139061PSC Trans EPA ID: CAD008364432 Trans Name: RHO CHEM LLC Trans 2 EPA ID: CAD983649880

Trans 2 Name: PSC ENVIRONMENTAL SERVICES OF POMONA LP

CAD008364432 TSDF EPA ID: **RHO CHEM LLC** Trans Name: TSDF Alt EPA ID: Not reported TSDF Alt Name: Not reported

Waste Code Description: 214 - Unspecified solvent mixture

RCRA Code: D035

Meth Code: H141 - Storage, Bulking, And/Or Transfer Off Site--No

Treatment/Reovery (H010-H129) Or (H131-H135)

0.0195 Quantity Tons: Waste Quantity: 39 Quantity Unit: Р Additional Code 1: D007 Additional Code 2: D005 Additional Code 3: D001 Additional Code 4: Not reported Additional Code 5: Not reported

Shipment Date: 20151023

Creation Date: 12/22/2015 22:15:31

Receipt Date: 20151030

Direction Distance

EDR ID Number Elevation Site Database(s) **EPA ID Number**

AUTOZONE 5565 (Continued)

S113143776

Manifest ID: 001139061PSC Trans EPA ID: CAD008364432 Trans Name: **RHO CHEM LLC** Trans 2 EPA ID: CAD983649880

Trans 2 Name: PSC ENVIRONMENTAL SERVICES OF POMONA LP

TSDF EPA ID: CAD008364432 **RHO CHEM LLC** Trans Name: TSDF Alt EPA ID: Not reported TSDF Alt Name: Not reported

Waste Code Description: 331 - Off-specification, aged, or surplus organics

RCRA Code: D035

Meth Code: H061 - Fuel Blending Prior To Energy Recovery At Another Site

Quantity Tons: 0.0215 Waste Quantity: 43 Quantity Unit: Additional Code 1: D001 Additional Code 2: Not reported Additional Code 3: Not reported Additional Code 4: Not reported Additional Code 5: Not reported

Shipment Date: 20150821

Creation Date: 11/5/2015 22:15:33

Receipt Date: 20150903 Manifest ID: 005004358SKS Trans EPA ID: TXR000081205

Trans Name: SAFETY-KLEEN SYSTEMS INC

Trans 2 EPA ID: Not reported Trans 2 Name: Not reported TSDF EPA ID: CAD044429835

CLEAN HARBORS WILMINGTON LLC Trans Name:

TSDF Alt EPA ID: Not reported TSDF Alt Name: Not reported

Waste Code Description: 352 - Other organic solids

RCRA Code: Not reported

H141 - Storage, Bulking, And/Or Transfer Off Site--No Meth Code:

Treatment/Reovery (H010-H129) Or (H131-H135)

Quantity Tons: 0.05 Waste Quantity: 100 Quantity Unit:

Additional Code 1: Not reported Additional Code 2: Not reported Additional Code 3: Not reported Additional Code 4: Not reported Additional Code 5: Not reported

Shipment Date: 20150618

Creation Date: 9/22/2015 22:15:49

Receipt Date: 20150622 Manifest ID: 001033829PSC CAD008364432 Trans EPA ID: Trans Name: **RHO CHEM LLC** Trans 2 EPA ID: CAD983649880

Trans 2 Name: PSC ENVIRONMENTAL SERVICES OF POMONA LP

TSDF EPA ID: CAD008364432 **RHO CHEM LLC** Trans Name: TSDF Alt EPA ID: Not reported

Direction Distance

EDR ID Number Elevation Site Database(s) **EPA ID Number**

AUTOZONE 5565 (Continued)

S113143776

TSDF Alt Name: Not reported

214 - Unspecified solvent mixture Waste Code Description:

D035 RCRA Code:

Meth Code: H141 - Storage, Bulking, And/Or Transfer Off Site--No

Treatment/Reovery (H010-H129) Or (H131-H135)

Quantity Tons: 0.0085 Waste Quantity: 17 Р Quantity Unit: Additional Code 1: D007 Additional Code 2: D005 D001 Additional Code 3: Additional Code 4: Not reported Additional Code 5: Not reported

Shipment Date: 20150618 Creation Date: 9/11/2015 22:15:40 Receipt Date: 20150702 Manifest ID: 004836886SKS

Trans EPA ID: TXR000081205

SAFETY-KLEEN SYSTEMS INC Trans Name:

Trans 2 EPA ID: Not reported Trans 2 Name: Not reported TSDF EPA ID: CAD044429835

Trans Name: CLEAN HARBORS WILMINGTON LLC

TSDF Alt EPA ID: Not reported TSDF Alt Name: Not reported

Waste Code Description: 352 - Other organic solids

RCRA Code: Not reported

Meth Code: H141 - Storage, Bulking, And/Or Transfer Off Site--No

Treatment/Reovery (H010-H129) Or (H131-H135)

Quantity Tons: 0.05 Waste Quantity: 100 Quantity Unit:

Additional Code 1: Not reported Additional Code 2: Not reported Additional Code 3: Not reported Additional Code 4: Not reported Additional Code 5: Not reported

Shipment Date: 20150618

Creation Date: 9/22/2015 22:15:49

Receipt Date: 20150622 Manifest ID: 001033829PSC Trans EPA ID: CAD008364432 Trans Name: **RHO CHEM LLC** Trans 2 EPA ID: CAD983649880

Trans 2 Name: PSC ENVIRONMENTAL SERVICES OF POMONA LP

TSDF EPA ID: CAD008364432 Trans Name: **RHO CHEM LLC** TSDF Alt EPA ID: Not reported TSDF Alt Name: Not reported

Waste Code Description: 331 - Off-specification, aged, or surplus organics

RCRA Code:

Meth Code: H061 - Fuel Blending Prior To Energy Recovery At Another Site

Quantity Tons: 0.0035 Waste Quantity: 7 Quantity Unit: Ρ

Direction Distance Elevation

tance EDR ID Number vation Site Database(s) EPA ID Number

AUTOZONE 5565 (Continued)

S113143776

Additional Code 1: D001
Additional Code 2: Not reported
Additional Code 3: Not reported
Additional Code 4: Not reported
Additional Code 5: Not reported

Shipment Date: 20150618

Creation Date: 9/22/2015 22:15:49

 Receipt Date:
 20150622

 Manifest ID:
 001033829PSC

 Trans EPA ID:
 CAD008364432

 Trans Name:
 RHO CHEM LLC

 Trans 2 EPA ID:
 CAD983649880

Trans 2 Name: PSC ENVIRONMENTAL SERVICES OF POMONA LP

TSDF EPA ID: CAD008364432
Trans Name: RHO CHEM LLC
TSDF Alt EPA ID: Not reported
TSDF Alt Name: Not reported

Waste Code Description: 122 - Alkaline solution without metals (pH > 12.5

RCRA Code: D002

Meth Code: H141 - Storage, Bulking, And/Or Transfer Off Site--No

Treatment/Reovery (H010-H129) Or (H131-H135)

Quantity Tons:0.0065Waste Quantity:13Quantity Unit:PAdditional Code 1:Not reported

Additional Code 2: Not reported Additional Code 3: Not reported Additional Code 4: Not reported Additional Code 5: Not reported Not reported

 Shipment Date:
 20150422

 Creation Date:
 7/8/2015 22:15:46

 Receipt Date:
 20150511

 Manifest ID:
 004771749SKS

 Trans EPA ID:
 TXR000081205

Trans Name: SAFETY-KLEEN SYSTEMS INC

Trans 2 EPA ID: Not reported
Trans 2 Name: Not reported
TSDF EPA ID: CAD044429835

Trans Name: CLEAN HARBORS WILMINGTON LLC

TSDF Alt EPA ID: Not reported TSDF Alt Name: Not reported

Waste Code Description: 352 - Other organic solids

RCRA Code: Not reported

Meth Code: H141 - Storage, Bulking, And/Or Transfer Off Site--No Treatment/Reovery (H010-H129) Or (H131-H135)

Quantity Tons: 0.075
Waste Quantity: 150
Quantity Unit: P

Additional Code 1: Not reported Additional Code 2: Not reported Additional Code 3: Not reported Additional Code 4: Not reported Additional Code 5: Not reported Not reported

Shipment Date: 20150422

Direction Distance

EDR ID Number Elevation Site Database(s) **EPA ID Number**

AUTOZONE 5565 (Continued)

S113143776

Creation Date: 7/8/2015 22:15:46 Receipt Date: 20150511 Manifest ID: 004771749SKS Trans EPA ID: TXR000081205

Trans Name: SAFETY-KLEEN SYSTEMS INC

Trans 2 EPA ID: Not reported Trans 2 Name: Not reported TSDF EPA ID: CAD044429835

Trans Name: CLEAN HARBORS WILMINGTON LLC

TSDF Alt EPA ID: Not reported TSDF Alt Name: Not reported

Waste Code Description: 181 - Other inorganic solid waste Organics

RCRA Code: D008

Meth Code: H141 - Storage, Bulking, And/Or Transfer Off Site--No

Treatment/Reovery (H010-H129) Or (H131-H135)

Quantity Tons: 0.01 Waste Quantity: 20 Quantity Unit:

Additional Code 1: Not reported Not reported Additional Code 2: Additional Code 3: Not reported Additional Code 4: Not reported Additional Code 5: Not reported

Additional Info:

Year. 2014

Gen EPA ID: CAL000309750

Shipment Date: 20140923

Creation Date: 12/29/2014 22:15:00

Receipt Date: 20141006 Manifest ID: 004547923SKS Trans EPA ID: TXR000081205

Trans Name: SAFETY-KLEEN SYSTEMS INC

Trans 2 EPA ID: Not reported Trans 2 Name: Not reported TSDF EPA ID: CAD044429835

Trans Name: CLEAN HARBORS WILMINGTON LLC

TSDF Alt EPA ID: Not reported Not reported TSDF Alt Name:

352 - Other organic solids Waste Code Description:

RCRA Code: Not reported

Meth Code: H141 - Storage, Bulking, And/Or Transfer Off Site--No

Treatment/Reovery (H010-H129) Or (H131-H135)

Quantity Tons: 0.05 Waste Quantity: 100 Quantity Unit:

Additional Code 1: Not reported Additional Code 2: Not reported Additional Code 3: Not reported Additional Code 4: Not reported Additional Code 5: Not reported

20140825 Shipment Date:

Creation Date: 11/8/2014 22:15:22 Receipt Date: 20140902 Manifest ID: 000834818PSC

Direction Distance

EDR ID Number Elevation Site Database(s) **EPA ID Number**

AUTOZONE 5565 (Continued)

S113143776

Trans EPA ID: CAD008364432 Trans Name: **RHO CHEM LLC** CAD983649880 Trans 2 EPA ID:

Trans 2 Name: PSC ENVIRONMENTAL SERVICES OF POMONA LP

TSDF EPA ID: CAD008364432 **RHO CHEM LLC** Trans Name: TSDF Alt EPA ID: Not reported TSDF Alt Name: Not reported

Waste Code Description: 331 - Off-specification, aged, or surplus organics

RCRA Code: D035

H061 - Fuel Blending Prior To Energy Recovery At Another Site Meth Code:

Quantity Tons: 0.003 Waste Quantity: 6 Quantity Unit: Ρ Additional Code 1: D001 Additional Code 2: Not reported Additional Code 3: Not reported Additional Code 4: Not reported Additional Code 5: Not reported

Shipment Date: 20140825

Creation Date: 11/8/2014 22:15:22

Receipt Date: 20140902 Manifest ID: 000834818PSC Trans EPA ID: CAD008364432 Trans Name: **RHO CHEM LLC** Trans 2 EPA ID: CAD983649880

Trans 2 Name: PSC ENVIRONMENTAL SERVICES OF POMONA LP

TSDF EPA ID: CAD008364432 RHO CHEM LLC Trans Name: TSDF Alt EPA ID: Not reported TSDF Alt Name: Not reported

Waste Code Description: 331 - Off-specification, aged, or surplus organics

RCRA Code: Not reported

Meth Code: H141 - Storage, Bulking, And/Or Transfer Off Site--No

Treatment/Reovery (H010-H129) Or (H131-H135)

Quantity Tons: 0.006 Waste Quantity: 12 Quantity Unit: Р

Additional Code 1: Not reported Additional Code 2: Not reported Additional Code 3: Not reported Additional Code 4: Not reported Additional Code 5: Not reported

20140825 Shipment Date:

Creation Date: 11/8/2014 22:15:22

Receipt Date: 20140902

Manifest ID: 000834818PSC Trans EPA ID: CAD008364432 Trans Name: **RHO CHEM LLC** Trans 2 EPA ID: CAD983649880

PSC ENVIRONMENTAL SERVICES OF POMONA LP Trans 2 Name:

TSDF EPA ID: CAD008364432 Trans Name: **RHO CHEM LLC** TSDF Alt EPA ID: Not reported TSDF Alt Name: Not reported

Direction Distance

EDR ID Number Elevation Site Database(s) **EPA ID Number**

AUTOZONE 5565 (Continued)

S113143776

Waste Code Description: 214 - Unspecified solvent mixture

RCRA Code: D035

Meth Code: H141 - Storage, Bulking, And/Or Transfer Off Site--No

Treatment/Reovery (H010-H129) Or (H131-H135)

Quantity Tons: 0.004 Waste Quantity: 8 Quantity Unit: Р Additional Code 1: D007 Additional Code 2: D005 Additional Code 3: D001 Additional Code 4: Not reported Additional Code 5: Not reported

Shipment Date: 20140710 Creation Date: 9/22/2014 22:15:10 Receipt Date: 20140723 Manifest ID: 004375713SKS Trans EPA ID: TXR000081205

Trans Name: SAFETY-KLEEN SYSTEMS INC

Trans 2 EPA ID: Not reported Trans 2 Name: Not reported TSDF EPA ID: CAD044429835

CLEAN HARBORS WILMINGTON LLC Trans Name:

TSDF Alt EPA ID: Not reported Not reported TSDF Alt Name:

Waste Code Description: 352 - Other organic solids

RCRA Code: Not reported

Meth Code: H141 - Storage, Bulking, And/Or Transfer Off Site--No

Treatment/Reovery (H010-H129) Or (H131-H135)

Quantity Tons: 0.05 Waste Quantity: 100 Quantity Unit:

Additional Code 1: Not reported Additional Code 2: Not reported Additional Code 3: Not reported Additional Code 4: Not reported Additional Code 5: Not reported

Shipment Date: 20140710 Creation Date: 9/22/2014 22:15:10 Receipt Date: 20140723 Manifest ID: 004375713SKS Trans EPA ID: TXR000081205

Trans Name: SAFETY-KLEEN SYSTEMS INC

Trans 2 EPA ID: Not reported Trans 2 Name: Not reported TSDF EPA ID: CAD044429835

CLEAN HARBORS WILMINGTON LLC Trans Name:

TSDF Alt EPA ID: Not reported TSDF Alt Name: Not reported

Waste Code Description: 181 - Other inorganic solid waste Organics

RCRA Code:

Meth Code: H141 - Storage, Bulking, And/Or Transfer Off Site--No

Treatment/Reovery (H010-H129) Or (H131-H135)

Quantity Tons: 0.01 20 Waste Quantity: Quantity Unit: Ρ

MAP FINDINGS Map ID Direction

Distance

EDR ID Number Elevation Site Database(s) **EPA ID Number**

AUTOZONE 5565 (Continued)

S113143776

Additional Code 1: Not reported Additional Code 2: Not reported Additional Code 3: Not reported Additional Code 4: Not reported Additional Code 5: Not reported

20140506 Shipment Date: Creation Date: 7/11/2014 22:15:07 Receipt Date: 20140530 Manifest ID: 004264919SKS Trans EPA ID: TXR000081205

Trans Name: SAFETY-KLEEN SYSTEMS INC

Trans 2 EPA ID: Not reported Trans 2 Name: Not reported TSDF EPA ID: CAD044429835

Trans Name: CLEAN HARBORS WILMINGTON LLC

TSDF Alt EPA ID: Not reported TSDF Alt Name: Not reported

Waste Code Description: 352 - Other organic solids

RCRA Code: Not reported Meth Code: - Not reported

Quantity Tons: 0.05 Waste Quantity: 100 Quantity Unit:

Additional Code 1: Not reported Additional Code 2: Not reported Additional Code 3: Not reported Additional Code 4: Not reported Additional Code 5: Not reported

Shipment Date: 20140506 Creation Date: 7/11/2014 22:15:07 Receipt Date: 20140530 Manifest ID: 004264919SKS Trans EPA ID: TXR000081205

SAFETY-KLEEN SYSTEMS INC Trans Name:

Trans 2 EPA ID: Not reported Trans 2 Name: Not reported CAD044429835 TSDF EPA ID:

CLEAN HARBORS WILMINGTON LLC Trans Name:

TSDF Alt EPA ID: Not reported TSDF Alt Name: Not reported

Waste Code Description: 181 - Other inorganic solid waste Organics

RCRA Code: D008

H141 - Storage, Bulking, And/Or Transfer Off Site--No Meth Code:

Treatment/Reovery (H010-H129) Or (H131-H135)

Quantity Tons: 0.01 Waste Quantity: 20 Quantity Unit:

Additional Code 1: Not reported Additional Code 2: Not reported Additional Code 3: Not reported Additional Code 4: Not reported Additional Code 5: Not reported

Shipment Date: 20140320 Creation Date: 6/6/2014 22:15:06

Direction Distance

Elevation Site Database(s) EPA ID Number

AUTOZONE 5565 (Continued)

S113143776

EDR ID Number

 Receipt Date:
 20140402

 Manifest ID:
 000719564PSC

 Trans EPA ID:
 CAD008364432

 Trans Name:
 RHO CHEM LLC

 Trans 2 EPA ID:
 CAD983649880

Trans 2 Name: PSC ENVIRONMENTAL SERVICES OF POMONA LP

TSDF EPA ID: CAD008364432
Trans Name: RHO CHEM LLC
TSDF Alt EPA ID: Not reported
TSDF Alt Name: Not reported

Waste Code Description: 223 - Unspecified oil-containing waste

RCRA Code: Not reported

Meth Code: H141 - Storage, Bulking, And/Or Transfer Off Site--No

Treatment/Reovery (H010-H129) Or (H131-H135)

Quantity Tons:0.0145Waste Quantity:29Quantity Unit:P

Additional Code 1: Not reported Additional Code 2: Not reported Additional Code 3: Not reported Additional Code 4: Not reported Additional Code 5: Not reported

Shipment Date: 20140111

Creation Date: 4/30/2014 22:15:09

 Receipt Date:
 20140123

 Manifest ID:
 003982731SKS

 Trans EPA ID:
 TXR000081205

Trans Name: SAFETY-KLEEN SYSTEMS INC

Trans 2 EPA ID:
Not reported
Trans 2 Name:
Not reported
TSDF EPA ID:
CAD044429835

Trans Name: CLEAN HARBORS WILMINGTON LLC

TSDF Alt EPA ID: Not reported TSDF Alt Name: Not reported

Waste Code Description: 181 - Other inorganic solid waste Organics

RCRA Code: D008

Meth Code: H141 - Storage, Bulking, And/Or Transfer Off Site--No

Treatment/Reovery (H010-H129) Or (H131-H135)

Quantity Tons:0.005Waste Quantity:10Quantity Unit:P

Additional Code 1: Not reported Additional Code 2: Not reported Additional Code 3: Not reported Additional Code 4: Not reported Additional Code 5: Not reported Not reported

Additional Info:

Year: 2011

Gen EPA ID: CAL000309750

Shipment Date: 20111201

 Creation Date:
 6/15/2012 20:30:07

 Receipt Date:
 20111212

 Manifest ID:
 002989985SKS

 Trans EPA ID:
 TXR000050930

Direction Distance

EDR ID Number Elevation Site Database(s) **EPA ID Number**

AUTOZONE 5565 (Continued)

S113143776

Trans Name: SAFETY-KLEEN SYSTEMS INC

Trans 2 EPA ID: OKD981588791

Trans 2 Name: TRIAD TRANSPORT INC

TSDF EPA ID: NVT330010000

Trans Name: **US ECOLOGY NEVADA**

TSDF Alt EPA ID: Not reported TSDF Alt Name: Not reported

352 - Other organic solids Waste Code Description:

RCRA Code: Not reported

Meth Code: H132 - Landfill Or Surface Impoundment That Will Be Closed As

Landfill(To Include On-Site Treatment And/Or Stabilization)

Quantity Tons: 0.05 Waste Quantity: 100 Quantity Unit:

Additional Code 1: Not reported Additional Code 2: Not reported Additional Code 3: Not reported Additional Code 4: Not reported Additional Code 5: Not reported

Shipment Date: 20111201

Creation Date: 6/15/2012 20:30:07

Receipt Date: 20111212 Manifest ID: 002989985SKS Trans EPA ID: TXR000050930

SAFETY-KLEEN SYSTEMS INC Trans Name:

Trans 2 EPA ID: OKD981588791

Trans 2 Name: TRIAD TRANSPORT INC

TSDF EPA ID: NVT330010000

Trans Name: **US ECOLOGY NEVADA**

TSDF Alt EPA ID: Not reported TSDF Alt Name: Not reported

Waste Code Description: 181 - Other inorganic solid waste Organics

RCRA Code: D008

Meth Code: H132 - Landfill Or Surface Impoundment That Will Be Closed As

Landfill(To Include On-Site Treatment And/Or Stabilization)

Quantity Tons: 0.01 Waste Quantity: 20 Quantity Unit: Р

Additional Code 1: Not reported Additional Code 2: Not reported Additional Code 3: Not reported Additional Code 4: Not reported Additional Code 5: Not reported

Shipment Date: 20111116

Creation Date: 1/27/2012 20:30:11

Receipt Date: 20111117

Manifest ID: 000125580MWI Trans EPA ID: CAD008364432 Trans Name: **RHO CHEM LLC** Trans 2 EPA ID: CAD983649880

PSC ENVIRONMENTAL SERVICES OF POMONA LP Trans 2 Name:

TSDF EPA ID: CAD008364432 Trans Name: **RHO CHEM LLC** TSDF Alt EPA ID: Not reported TSDF Alt Name: Not reported

Direction Distance

EDR ID Number Elevation Site Database(s) **EPA ID Number**

AUTOZONE 5565 (Continued)

S113143776

Waste Code Description: 331 - Off-specification, aged, or surplus organics

RCRA Code: D035

Meth Code: H061 - Fuel Blending Prior To Energy Recovery At Another Site

Quantity Tons: 0.0035 Waste Quantity: 7 Р Quantity Unit: Additional Code 1: D001 Additional Code 2: Not reported Additional Code 3: Not reported Additional Code 4: Not reported Additional Code 5: Not reported

Shipment Date: 20111116

Creation Date: 1/27/2012 20:30:11

Receipt Date: 20111117 Manifest ID: 000125580MWI Trans EPA ID: CAD008364432 Trans Name: **RHO CHEM LLC** Trans 2 EPA ID: CAD983649880

PSC ENVIRONMENTAL SERVICES OF POMONA LP Trans 2 Name:

TSDF EPA ID: CAD008364432 Trans Name: **RHO CHEM LLC** TSDF Alt EPA ID: Not reported TSDF Alt Name: Not reported

214 - Unspecified solvent mixture Waste Code Description:

RCRA Code: D035

Meth Code: H141 - Storage, Bulking, And/Or Transfer Off Site--No

Treatment/Reovery (H010-H129) Or (H131-H135)

Quantity Tons: 0.019 Waste Quantity: 38 Quantity Unit: Additional Code 1: D007 Additional Code 2: D005 Additional Code 3: D001 Additional Code 4: Not reported Additional Code 5: Not reported

Shipment Date: 20110712

Creation Date: 12/20/2011 18:30:15

Receipt Date: 20110726 Manifest ID: 002822594SKS Trans EPA ID: TXR000050930

Trans Name: SAFETY-KLEEN SYSTEMS INC

Trans 2 EPA ID: OKD981588791 Trans 2 Name: TRIAD TRANSPORT TSDF EPA ID: NVT330010000

Trans Name: US ECOLOGY NEVADA

TSDF Alt EPA ID: Not reported TSDF Alt Name: Not reported

181 - Other inorganic solid waste Organics Waste Code Description:

RCRA Code:

Meth Code: H132 - Landfill Or Surface Impoundment That Will Be Closed As

Landfill(To Include On-Site Treatment And/Or Stabilization)

Quantity Tons: 0.01 Waste Quantity: 20 Quantity Unit:

Additional Code 1: Not reported

Direction Distance

EDR ID Number Elevation Site Database(s) **EPA ID Number**

AUTOZONE 5565 (Continued)

Meth Code:

Additional Code 5:

S113143776

Additional Code 2: Not reported Not reported Additional Code 3: Additional Code 4: Not reported Additional Code 5: Not reported

Shipment Date: 20110712

Creation Date: 12/20/2011 18:30:15

Receipt Date: 20110726 Manifest ID: 002822594SKS Trans EPA ID: TXR000050930

Trans Name: SAFETY-KLEEN SYSTEMS INC

Trans 2 EPA ID: OKD981588791 Trans 2 Name: TRIAD TRANSPORT TSDF EPA ID: NVT330010000 Trans Name: **US ECOLOGY NEVADA**

TSDF Alt EPA ID: Not reported TSDF Alt Name: Not reported

181 - Other inorganic solid waste Organics Waste Code Description:

- Not reported

Not reported

RCRA Code: D008

Quantity Tons: Not reported Waste Quantity: Not reported Quantity Unit: Additional Code 1: Not reported Additional Code 2: Not reported Additional Code 3: Not reported Additional Code 4: Not reported

Shipment Date: 20110712

Creation Date: 12/20/2011 18:30:15

Receipt Date: 20110726 Manifest ID: 002822594SKS Trans EPA ID: TXR000050930

SAFETY-KLEEN SYSTEMS INC Trans Name:

Trans 2 EPA ID: OKD981588791 Trans 2 Name: TRIAD TRANSPORT TSDF EPA ID: NVT330010000 **US ECOLOGY NEVADA** Trans Name:

TSDF Alt EPA ID: Not reported TSDF Alt Name: Not reported

Waste Code Description: 352 - Other organic solids

RCRA Code: Not reported - Not reported Meth Code: Quantity Tons: Not reported Not reported Waste Quantity:

Quantity Unit:

Additional Code 1: Not reported Additional Code 2: Not reported Additional Code 3: Not reported Additional Code 4: Not reported Additional Code 5: Not reported

Shipment Date: 20110619

Creation Date: 11/30/2011 18:30:22

Receipt Date: 20110623 Manifest ID: 002839618SKS

Direction Distance

EDR ID Number Elevation Site Database(s) **EPA ID Number**

AUTOZONE 5565 (Continued)

S113143776

Trans EPA ID: TXR000050930

SAFETY-KLEEN SYSTEMS INC Trans Name:

Trans 2 EPA ID: OKD981588791 Trans 2 Name: TRIAD TRANSPORT TSDF EPA ID: NVT330010000 Trans Name: US ECOLOGY NEVADA

TSDF Alt EPA ID: Not reported

TSDF Alt Name: Not reported Waste Code Description: 352 - Other organic solids

RCRA Code: Not reported

Meth Code: H132 - Landfill Or Surface Impoundment That Will Be Closed As

Landfill(To Include On-Site Treatment And/Or Stabilization)

Quantity Tons: 0.05 Waste Quantity: 100 Quantity Unit:

Additional Code 1: Not reported Additional Code 2: Not reported Additional Code 3: Not reported Additional Code 4: Not reported Additional Code 5: Not reported

Shipment Date: 20110616 Creation Date: Not reported Receipt Date: Not reported 000128902MWI Manifest ID: Trans EPA ID: CAD008364432 Trans Name: **RHO CHEM LLC** Trans 2 EPA ID: CAD983649880

PSC ENVIRONMENTAL SERVICES OF POMONA LP Trans 2 Name:

TSDF EPA ID: CAD008364432 **RHO CHEM LLC** Trans Name: TSDF Alt EPA ID: Not reported TSDF Alt Name: Not reported

Waste Code Description: 123 - Unspecified alkaline solution

RCRA Code: D002

Meth Code: H141 - Storage, Bulking, And/Or Transfer Off Site--No

Treatment/Reovery (H010-H129) Or (H131-H135)

Quantity Tons: 0.0025 Waste Quantity: 5 Quantity Unit: Р

Additional Code 1: Not reported Additional Code 2: Not reported Additional Code 3: Not reported Additional Code 4: Not reported Additional Code 5: Not reported

Shipment Date: 20110616

Creation Date: 6/24/2012 20:30:07

Receipt Date: 20110620 Manifest ID: 000128902MWI Trans EPA ID: CAD008364432 Trans Name: **RHO CHEM LLC** Trans 2 EPA ID: CAD983649880

Trans 2 Name: PSC ENVIRONMENTAL SERVICES OF POMONA LP

TSDF EPA ID: CAD008364432 **RHO CHEM LLC** Trans Name: TSDF Alt EPA ID: Not reported

Direction Distance

EDR ID Number Elevation Site Database(s) **EPA ID Number**

AUTOZONE 5565 (Continued)

S113143776

TSDF Alt Name: Not reported

331 - Off-specification, aged, or surplus organics Waste Code Description:

RCRA Code: D035

Meth Code: H061 - Fuel Blending Prior To Energy Recovery At Another Site

Quantity Tons: 0.0055 Waste Quantity: 11 Quantity Unit: Р D001 Additional Code 1: Additional Code 2: Not reported Additional Code 3: Not reported Additional Code 4: Not reported Additional Code 5: Not reported

Additional Info:

2012 Year:

Gen EPA ID: CAL000309750

Shipment Date: 20121130

Creation Date: 4/15/2013 22:15:20

Receipt Date: 20121211 Manifest ID: 002940282SKS Trans EPA ID: TXR000081205

Trans Name: SAFETY-KLEEN SYSTEMS INC

Trans 2 EPA ID: OKD981588791 Trans 2 Name: TRIAD TRANSPORT TSDF EPA ID: NVT330010000 US ECOLOGY NEVADA Trans Name:

TSDF Alt EPA ID: Not reported TSDF Alt Name: Not reported

Waste Code Description: 181 - Other inorganic solid waste Organics

RCRA Code:

Meth Code: H132 - Landfill Or Surface Impoundment That Will Be Closed As

Landfill(To Include On-Site Treatment And/Or Stabilization)

Quantity Tons: 0.005 Waste Quantity: 10 Р Quantity Unit:

Additional Code 1: Not reported Additional Code 2: Not reported Additional Code 3: Not reported Additional Code 4: Not reported Additional Code 5: Not reported

Shipment Date: 20121130

Creation Date: 4/15/2013 22:15:20

Receipt Date: 20121211 Manifest ID: 002940282SKS Trans EPA ID: TXR000081205

SAFETY-KLEEN SYSTEMS INC Trans Name:

Trans 2 EPA ID: OKD981588791 Trans 2 Name: TRIAD TRANSPORT TSDF EPA ID: NVT330010000 Trans Name: **US ECOLOGY NEVADA**

TSDF Alt EPA ID: Not reported TSDF Alt Name: Not reported

352 - Other organic solids Waste Code Description:

RCRA Code:

H132 - Landfill Or Surface Impoundment That Will Be Closed As Meth Code:

Direction Distance

EDR ID Number Elevation Site Database(s) **EPA ID Number**

AUTOZONE 5565 (Continued)

S113143776

Landfill(To Include On-Site Treatment And/Or Stabilization)

Quantity Tons: 0.075 Waste Quantity: 150 Quantity Unit:

Additional Code 1: Not reported Additional Code 2: Not reported Not reported Additional Code 3: Additional Code 4: Not reported Additional Code 5: Not reported

Shipment Date: 20121008

Creation Date: 8/18/2013 22:15:07 Receipt Date: 20121015 Manifest ID: 000387358PSC Trans EPA ID: CAD008364432 Trans Name: **RHO CHEM LLC** Trans 2 EPA ID: CAD983649880

Trans 2 Name: PSC ENVIRONMENTAL SERVICES OF POMONA LP

TSDF EPA ID: CAD008364432 **RHO CHEM LLC** Trans Name: TSDF Alt EPA ID: Not reported TSDF Alt Name: Not reported

122 - Alkaline solution without metals (pH > 12.5 Waste Code Description:

RCRA Code: D002

Meth Code: H141 - Storage, Bulking, And/Or Transfer Off Site--No

Treatment/Reovery (H010-H129) Or (H131-H135)

Quantity Tons: 0.0015 Waste Quantity: 3 Ρ Quantity Unit:

Additional Code 1: Not reported Additional Code 2: Not reported Additional Code 3: Not reported Additional Code 4: Not reported Additional Code 5: Not reported

Shipment Date: 20121008

8/18/2013 22:15:07 Creation Date: Receipt Date: 20121015 000387358PSC Manifest ID: Trans EPA ID: CAD008364432

Trans Name: **RHO CHEM LLC** Trans 2 EPA ID: CAD983649880

Trans 2 Name: PSC ENVIRONMENTAL SERVICES OF POMONA LP

TSDF EPA ID: CAD008364432 Trans Name: **RHO CHEM LLC** TSDF Alt EPA ID: Not reported TSDF Alt Name: Not reported

Waste Code Description: 343 - Unspecified organic liquid mixture

RCRA Code: Not reported

Meth Code: H141 - Storage, Bulking, And/Or Transfer Off Site--No Treatment/Reovery (H010-H129) Or (H131-H135)

Quantity Tons: 0.0095 Waste Quantity: 19 Quantity Unit:

Additional Code 1: Not reported Additional Code 2: Not reported Additional Code 3: Not reported

Direction Distance

EDR ID Number Elevation Site Database(s) **EPA ID Number**

AUTOZONE 5565 (Continued)

S113143776

Additional Code 4: Not reported Additional Code 5: Not reported

Shipment Date: 20121008

Creation Date: 8/18/2013 22:15:07 Receipt Date: 20121015 Manifest ID: 000387358PSC Trans EPA ID: CAD008364432 Trans Name: **RHO CHEM LLC** Trans 2 EPA ID: CAD983649880

PSC ENVIRONMENTAL SERVICES OF POMONA LP Trans 2 Name:

TSDF EPA ID: CAD008364432 **RHO CHEM LLC** Trans Name: TSDF Alt EPA ID: Not reported TSDF Alt Name: Not reported

331 - Off-specification, aged, or surplus organics Waste Code Description:

D035 RCRA Code:

Meth Code: H061 - Fuel Blending Prior To Energy Recovery At Another Site

Quantity Tons: 0.0065 Waste Quantity: 13 Quantity Unit: P D001 Additional Code 1: Additional Code 2: Not reported Additional Code 3: Not reported Additional Code 4: Not reported Additional Code 5: Not reported

Shipment Date: 20121008

Creation Date: 8/18/2013 22:15:07 Receipt Date: 20121015 Manifest ID: 000387358PSC Trans EPA ID: CAD008364432 Trans Name: **RHO CHEM LLC** Trans 2 EPA ID: CAD983649880

PSC ENVIRONMENTAL SERVICES OF POMONA LP Trans 2 Name:

TSDF EPA ID: CAD008364432 **RHO CHEM LLC** Trans Name: TSDF Alt EPA ID: Not reported TSDF Alt Name: Not reported

Waste Code Description: 791 - Liquids with pH < 2 792 Liquids with pH < 2 with metals

RCRA Code: D002

Meth Code: H141 - Storage, Bulking, And/Or Transfer Off Site--No

Treatment/Reovery (H010-H129) Or (H131-H135)

0.0035 Quantity Tons: Waste Quantity: 7 Quantity Unit:

Additional Code 1: Not reported Additional Code 2: Not reported Additional Code 3: Not reported Additional Code 4: Not reported Additional Code 5: Not reported

Shipment Date: 20120420

Creation Date: 5/30/2012 20:30:23 Receipt Date: 20120424 000284589PSC Manifest ID: Trans EPA ID: CAD008364432

Direction Distance

EDR ID Number Elevation Site Database(s) **EPA ID Number**

AUTOZONE 5565 (Continued)

S113143776

Trans Name: **RHO CHEM LLC** Trans 2 EPA ID: CAD983649880

Trans 2 Name: PSC ENVIRONMENTAL SERVICES OF POMONA LP

TSDF EPA ID: CAD008364432 Trans Name: **RHO CHEM LLC** TSDF Alt EPA ID: Not reported TSDF Alt Name: Not reported

331 - Off-specification, aged, or surplus organics Waste Code Description:

RCRA Code:

Meth Code: H061 - Fuel Blending Prior To Energy Recovery At Another Site

Quantity Tons: 0.0055 Waste Quantity: 11 Quantity Unit: Additional Code 1: D001 Additional Code 2: Not reported Additional Code 3: Not reported Additional Code 4: Not reported Additional Code 5: Not reported

Shipment Date: 20120420

Creation Date: 5/30/2012 20:30:23

Receipt Date: 20120424 Manifest ID: 000284589PSC Trans EPA ID: CAD008364432 Trans Name: **RHO CHEM LLC** Trans 2 EPA ID: CAD983649880

Trans 2 Name: PSC ENVIRONMENTAL SERVICES OF POMONA LP

TSDF EPA ID: CAD008364432 **RHO CHEM LLC** Trans Name: TSDF Alt EPA ID: Not reported TSDF Alt Name: Not reported

Waste Code Description: 214 - Unspecified solvent mixture

RCRA Code:

Meth Code: H141 - Storage, Bulking, And/Or Transfer Off Site--No

Treatment/Reovery (H010-H129) Or (H131-H135)

Quantity Tons: 0.0075 Waste Quantity: 15 Quantity Unit: Р Additional Code 1: D007 D005 Additional Code 2: Additional Code 3: D001 Additional Code 4: Not reported Additional Code 5: Not reported

Shipment Date: 20120307

Creation Date: 8/22/2012 22:15:18 Receipt Date: 20120319 Manifest ID: 002989938SKS Trans EPA ID: TXR000050930

Trans Name: SAFETY-KLEEN SYSTEMS INC

Trans 2 EPA ID: OKD981588791 Trans 2 Name: TRIAD TRANSPORT NVT330010000 TSDF EPA ID: Trans Name: **US ECOLOGY NEVADA**

TSDF Alt EPA ID: Not reported TSDF Alt Name: Not reported

Waste Code Description: 352 - Other organic solids

Direction Distance Elevation

stance EDR ID Number evation Site Database(s) EPA ID Number

AUTOZONE 5565 (Continued)

S113143776

RCRA Code: Not reported

Meth Code: H132 - Landfill Or Surface Impoundment That Will Be Closed As

Landfill(To Include On-Site Treatment And/Or Stabilization)

Quantity Tons: 0.05
Waste Quantity: 100
Quantity Unit: P

Additional Code 1: Not reported Additional Code 2: Not reported Additional Code 3: Not reported Additional Code 4: Not reported Additional Code 5: Not reported

Shipment Date: 20120307

 Creation Date:
 8/22/2012 22:15:18

 Receipt Date:
 20120319

 Manifest ID:
 002989938SKS

 Trans EPA ID:
 TXR000050930

Trans Name: SAFETY-KLEEN SYSTEMS INC

Trans 2 EPA ID: OKD981588791
Trans 2 Name: TRIAD TRANSPORT
TSDF EPA ID: NVT330010000

Trans Name: US ECOLOGY NEVADA

TSDF Alt EPA ID: Not reported TSDF Alt Name: Not reported

Waste Code Description: 181 - Other inorganic solid waste Organics

RCRA Code: D008

Meth Code: H132 - Landfill Or Surface Impoundment That Will Be Closed As

Landfill(To Include On-Site Treatment And/Or Stabilization)

Quantity Tons:0.005Waste Quantity:10Quantity Unit:P

Additional Code 1: Not reported Additional Code 2: Not reported Additional Code 3: Not reported Additional Code 4: Not reported Additional Code 5: Not reported

CERS:

 Name:
 AUTOZONE #5565

 Address:
 23510 SUNNYMEAD BLVD

 City,State,Zip:
 MORENO VALLEY, CA 92553

 Site ID:
 387213

 CERS ID:
 10139811

CERS Description: Chemical Storage Facilities

Violations:

 Site ID:
 387213

 Site Name:
 AutoZone #5565

 Violation Date:
 02-01-2016

Citation: HSC 6.95 Multiple - California Health and Safety Code, Chapter 6.95,

Section(s) Multiple

Violation Description: Business Plan Program - Administration/Documentation - General

Violation Notes: Returned to compliance on 01/04/2017. [LOCAL ORDINANCE VIOLATION 101C]

Approved HMBP accessible on site and available for review.

Violation Division: Riverside County Department of Env Health

Violation Program: HMRRP
Violation Source: CERS,

Direction Distance

Elevation Site Database(s) EPA ID Number

AUTOZONE 5565 (Continued)

S113143776

EDR ID Number

 Site ID:
 387213

 Site Name:
 AutoZone #5565

Violation Date: Add25/16 #3505

Citation: HSC 6.5 25201.5(d)(6) - California Health and Safety Code, Chapter

6.5, Section(s) 25201.5(d)(6)

Violation Description: Failure of the generator to prepare and maintain onsite, for a period

of three years, the following: (1) adequate records to demonstrate compliance with all applicable pretreatment standards and discharge requirements issued by the agency operating the POTW; (2) records of the dates, concentrations, amounts, and types of waste treated; and

(3) written operating instructions.

Violation Notes: Returned to compliance on 01/04/2017.
Violation Division: Riverside County Department of Env Health

Violation Program: CE Violation Source: CERS,

Site ID: 387213

Site Name: AutoZone #5565 Violation Date: 02-01-2016

Citation: HSC 6.95 Multiple - California Health and Safety Code, Chapter 6.95,

Section(s) Multiple

Violation Description: Business Plan Program - Administration/Documentation - General

Violation Notes: Returned to compliance on 01/04/2017. [LOCAL ORDINANCE VIOLATION 100]

Facility has a current Environmental Health permit and is posted

appropriately.

Violation Division: Riverside County Department of Env Health

Violation Program: HMRRP Violation Source: CERS,

Evaluation:

Eval General Type: Other/Unknown Eval Date: 01-04-2017

Violations Found: No

Eval Type: Other, not routine, done by local agency

Eval Notes: Not reported

Eval Division: Riverside County Department of Env Health

Eval Program: HMRRP Eval Source: CERS,

Eval General Type: Compliance Evaluation Inspection

Eval Date: 02-01-2016 Violations Found: Yes

Eval Type: Routine done by local agency

Eval Notes: Not reported

Eval Division: Riverside County Department of Env Health

Eval Program: HMRRP Eval Source: CERS,

Eval General Type: Compliance Evaluation Inspection

Eval Date: 01-04-2017 Violations Found: Yes

Eval Type: Routine done by local agency

Eval Notes: Not reported

Eval Division: Riverside County Department of Env Health

Eval Program: CE Eval Source: CERS,

Direction Distance

EDR ID Number Elevation Site Database(s) **EPA ID Number**

AUTOZONE 5565 (Continued)

S113143776

Eval General Type: Compliance Evaluation Inspection

01-16-2020 Eval Date:

Violations Found: No

Routine done by local agency Eval Type:

Eval Notes: Facility is a retail auto shop. Hazardous waste stored on site:

> various retail hazardous waste, orphan waste, waste oil and filters, used lead acid batteries, waste absorbent and waste antifreeze.

Eval Division: Riverside County Department of Env Health

Eval Program: HW Eval Source: CERS,

Eval General Type: Compliance Evaluation Inspection

01-16-2020 Eval Date:

Violations Found: No

Eval Type: Routine done by local agency

Eval Notes: Facility is a retail auto shop. Hazardous materials stored onsite:

motor oil. lead acid batteries and soda ash

Eval Division: Riverside County Department of Env Health

Eval Program: **HMRRP** Eval Source: CERS,

Eval General Type: Compliance Evaluation Inspection

Eval Date: 01-16-2020

Violations Found: No

Eval Type: Routine done by local agency

Eval Notes: Routine Inspection

Eval Division: Riverside County Department of Env Health

Eval Program: CE **Eval Source:** CERS,

Compliance Evaluation Inspection Eval General Type:

Eval Date: 02-01-2016

Violations Found:

Eval Type: Routine done by local agency

Eval Notes: Not reported

Riverside County Department of Env Health **Eval Division:**

Eval Program: HW **Eval Source:** CERS,

Enforcement Action:

Site ID: 387213

Site Name: AutoZone #5565

23510 SUNNYMEAD BLVD Site Address:

MORENO VALLEY Site City:

92553 Site Zip: Enf Action Date: 02-01-2016

Enf Action Type: Notice of Violation (Unified Program)

Enf Action Description: Notice of Violation Issued by the Inspector at the Time of Inspection

Enf Action Notes: Not reported

Enf Action Division: Riverside County Department of Env Health

Enf Action Program: **HMRRP** Enf Action Source: CERS,

Coordinates:

387213 Site ID:

Facility Name: AutoZone #5565

MAP FINDINGS Map ID Direction

Distance

Elevation Site Database(s) **EPA ID Number**

AUTOZONE 5565 (Continued)

S113143776

EDR ID Number

Env Int Type Code: **HMBP** Program ID: 10139811 Coord Name: Not reported

Ref Point Type Desc: Center of a facility or station.,

Latitude: 33.939540 -117.252360 Longitude:

Affiliation:

Affiliation Type Desc: Identification Signer Entity Name: Deborah Williams Entity Title: **Environmental Coordinator**

Affiliation Address: Not reported Affiliation City: Not reported Affiliation State: Not reported Not reported Affiliation Country: Affiliation Zip: Not reported

Affiliation Phone:

Affiliation Type Desc: **Environmental Contact Entity Name:** Andrew Beaven Entity Title: Not reported

Affiliation Address: Dept 8190, 123 South Front Street

Affiliation City: Memphis Affiliation State: Affiliation Country: Not reported Affiliation Zip: 38103 Affiliation Phone:

Affiliation Type Desc: Legal Owner Entity Name: AutoZone Stores Inc Entity Title: Not reported

Affiliation Address: 123 South Front Street

Affiliation City: Memphis Affiliation State: TN Affiliation Country: **United States** Affiliation Zip: 38103 (901) 495-6500. Affiliation Phone:

Affiliation Type Desc: Onsite Treatment Unit Owner Operator

Entity Name: Bryan Blair

Entity Title: **Environmental Specialist**

Affiliation Address: Not reported Affiliation City: Not reported Not reported Affiliation State: Affiliation Country: Not reported Affiliation Zip: Not reported

Affiliation Phone:

Affiliation Type Desc: Parent Corporation

Entity Name: Auto Zone **Entity Title:** Not reported Affiliation Address: Not reported Affiliation City: Not reported Not reported Affiliation State: Affiliation Country: Not reported Affiliation Zip: Not reported

Affiliation Phone:

Direction Distance

Elevation Site Database(s) EPA ID Number

AUTOZONE 5565 (Continued)

S113143776

EDR ID Number

Affiliation Type Desc: Property Owner

Entity Name: AUTOZONE WEST INC

Entity Title: Not reported

Affiliation Address: DEPT 8700, P.O. Box 2198

Affiliation City: MEMPHIS
Affiliation State: TN

Affiliation Country: United States
Affiliation Zip: 38101

Affiliation Phone: (901) 495-6500,

Affiliation Type Desc: CUPA District

Entity Name: Riverside Cnty Env Health

Entity Title: Not reported

Affiliation Address: 4065 County Circle Drive, Room 104

Affiliation City: Riverside
Affiliation State: CA
Affiliation Country: Not reported

Affiliation Zip: 92503

Affiliation Phone: (951) 358-5055,

Affiliation Type Desc: Operator Entity Name: Autozone Not reported **Entity Title:** Affiliation Address: Not reported Not reported Affiliation City: Not reported Affiliation State: Affiliation Country: Not reported Affiliation Zip: Not reported Affiliation Phone: (760) 471-0463,

Affiliation Type Desc: Document Preparer **Entity Name:** Deborah Williams Entity Title: Not reported Affiliation Address: Not reported Not reported Affiliation City: Affiliation State: Not reported Affiliation Country: Not reported Affiliation Zip: Not reported

Affiliation Phone: ,

Affiliation Type Desc: Facility Mailing Address

Entity Name: Mailing Address
Entity Title: Not reported

Affiliation Address: Dept 8190, 123 South Front Street

Affiliation City: Memphis
Affiliation State: TN

Affiliation Country: Not reported
Affiliation Zip: 38103
Affiliation Phone: ,

HWTS:

Name: AUTOZONE 5565

Address: 23510 SUNNYMEAD BLVD

Address 2: Not reported

City, State, Zip: MORENO VALLEY, CA 92553

EPA ID: CAL000309750

Direction Distance

EDR ID Number Elevation Site Database(s) **EPA ID Number**

AUTOZONE 5565 (Continued)

S113143776

Inactive Date: Not reported 08/01/2006 Create Date: Not reported Last Act Date: Mailing Name: Not reported

DEPT 8190, 123 SOUTH FRONT STREET Mailing Address:

Mailing Address 2: Not reported Mailing City, State, Zip: MEMPHIS, TN 38103 Owner Name: AUTOZONE INC Owner Address: 123 SOUTH FRONT ST

Owner Address 2: Not reported

MEMPHIS, TN 381033607 Owner City, State, Zip:

Contact Name: **BRYAN BLAIR**

Contact Address: DEPT 8190, 123 SOUTH FRONT STREET Contact Address 2: Not reported

MEMPHIS, TN 38103 City, State, Zip: Facility Status: Active Facility Type: PERMANENT

Category: STATE Latitude: 33.938929 -117.252488 Longitude:

NAICS:

EPA ID: CAL000309750

Create Date: 2009-12-03 12:41:18.000

45299 NAICS Code:

NAICS Description: All Other General Merchandise Stores

Issued EPA ID Date: 2006-08-01 08:58:19.59700

Inactive Date: Not reported Facility Name: **AUTOZONE 5565**

Facility Address: 23510 SUNNYMEAD BLVD

Not reported Facility Address 2: Facility City: MORENO VALLEY Facility County: Not reported

Facility State: CA

Facility Zip: 925533049

ARTURO MONTES RCRA NonGen / NLR 1027068650 12093 BAYLESS ST CAC003139983

1/8-1/4 **MORENO VALLEY, CA 92557**

0.227 mi.

F59

ENE

1197 ft. Site 2 of 3 in cluster F Relative: RCRA NonGen / NLR:

Higher Date Form Received by Agency: 20210921

Handler Name: **ARTURO MONTES** Actual:

Handler Address: 12093 BAYLESS ST 1668 ft.

> Handler City, State, Zip: MORENO VALLEY, CA 92557 EPA ID: CAC003139983

> Contact Name: **ARTURO MONTES** Contact Address: 12093 BAYLESS ST MORENO VALLEY, CA 92557 Contact City, State, Zip:

Contact Telephone: 626-391-2295 Contact Fax: Not reported

Contact Email: SCHEDULING@PWSEI.COM

Contact Title: Not reported EPA Region: 09

Land Type: Not reported

MAP FINDINGS Map ID Direction

Distance

EDR ID Number Elevation Site **EPA ID Number** Database(s)

ARTURO MONTES (Continued)

1027068650

Federal Waste Generator Description: Not a generator, verified

Non-Notifier: Not reported Not reported Biennial Report Cycle: Not reported Accessibility: Active Site Indicator: Not reported State District Owner: Not reported Not reported State District: Mailing Address: 12093 BAYLESS ST

Mailing City, State, Zip: MORENO VALLEY, CA 92557

Owner Name: ARTURO MONTES

Owner Type: Other

Operator Name: **ARTURO MONTES**

Operator Type: Other Short-Term Generator Activity: No Importer Activity: No Mixed Waste Generator: No Transporter Activity: Nο Transfer Facility Activity: No Recycler Activity with Storage: No Small Quantity On-Site Burner Exemption: No Smelting Melting and Refining Furnace Exemption: No **Underground Injection Control:** No Off-Site Waste Receipt: No Universal Waste Indicator: No Universal Waste Destination Facility: No Federal Universal Waste: Nο

Active Site Fed-Reg Treatment Storage and Disposal Facility: Not reported Active Site Converter Treatment storage and Disposal Facility: Not reported Active Site State-Reg Treatment Storage and Disposal Facility: Not reported

Active Site State-Reg Handler:

Federal Facility Indicator: Not reported

Hazardous Secondary Material Indicator: Ν

Sub-Part K Indicator: Not reported

Commercial TSD Indicator: No

Treatment Storage and Disposal Type: Not reported 2018 GPRA Permit Baseline: Not on the Baseline 2018 GPRA Renewals Baseline: Not on the Baseline Permit Renewals Workload Universe: Not reported Permit Workload Universe: Not reported Permit Progress Universe: Not reported Not reported Post-Closure Workload Universe: Closure Workload Universe: Not reported

202 GPRA Corrective Action Baseline: No Corrective Action Workload Universe: No Subject to Corrective Action Universe: No Non-TSDFs Where RCRA CA has Been Imposed Universe: No TSDFs Potentially Subject to CA Under 3004 (u)/(v) Universe: No TSDFs Only Subject to CA under Discretionary Auth Universe:

Corrective Action Priority Ranking: No NCAPS ranking

Environmental Control Indicator: Nο Institutional Control Indicator: No Human Exposure Controls Indicator: N/A Groundwater Controls Indicator: N/A

Operating TSDF Universe: Not reported Full Enforcement Universe: Not reported

Significant Non-Complier Universe: No Unaddressed Significant Non-Complier Universe: No

Direction Distance Elevation

ce EDR ID Number ion Site Database(s) EPA ID Number

ARTURO MONTES (Continued)

1027068650

Addressed Significant Non-Complier Universe: No Significant Non-Complier With a Compliance Schedule Universe: No

Financial Assurance Required:
Handler Date of Last Change:

20210921

 Recognized Trader-Importer:
 No

 Recognized Trader-Exporter:
 No

 Importer of Spent Lead Acid Batteries:
 No

 Exporter of Spent Lead Acid Batteries:
 No

 Recycler Activity Without Storage:
 No

 Manifest Broker:
 No

 Sub-Part P Indicator:
 No

Handler - Owner Operator:

Owner/Operator Indicator: Operator

Owner/Operator Name: ARTURO MONTES

 Legal Status:
 Other

 Date Became Current:
 Not reported

 Date Ended Current:
 Not reported

Owner/Operator Address: 12093 BAYLESS ST

Owner/Operator City, State, Zip: MORENO VALLEY, CA 92557

Owner/Operator Telephone: 626-391-2295
Owner/Operator Telephone Ext: Not reported
Owner/Operator Fax: Not reported
Owner/Operator Email: Not reported

Owner/Operator Indicator: Owner

Owner/Operator Name: ARTURO MONTES

Legal Status: Other
Date Became Current: Not reported
Date Ended Current: Not reported
Owner/Operator Address: 12093 BAYLES

Owner/Operator Address: 12093 BAYLESS ST

Owner/Operator City,State,Zip: MORENO VALLEY, CA 92557

Owner/Operator Telephone: 626-391-2295
Owner/Operator Telephone Ext: Not reported
Owner/Operator Fax: Not reported
Owner/Operator Email: Not reported

Historic Generators:

Receive Date: 20210921

Handler Name: ARTURO MONTES

Federal Waste Generator Description: Not a generator, verified

State District Owner: Not reported

Large Quantity Handler of Universal Waste: No Recognized Trader Importer: No Recognized Trader Exporter: No Spent Lead Acid Battery Importer: No Spent Lead Acid Battery Exporter: No Current Record: Yes Non Storage Recycler Activity: No Electronic Manifest Broker: No

List of NAICS Codes and Descriptions:

NAICS Code: 56299

NAICS Description: ALL OTHER WASTE MANAGEMENT SERVICES

Direction Distance

EDR ID Number Elevation Site Database(s) **EPA ID Number**

ARTURO MONTES (Continued) 1027068650

Facility Has Received Notices of Violations:

Violations: No Violations Found

Evaluation Action Summary:

Evaluations: No Evaluations Found

F60 LARRY HOLMES RCRA NonGen / NLR 1026472493 **12110 BAYLESS** CAC003078135 **ENE**

1/8-1/4 **MORENO VALLEY, CA 92557**

0.234 mi.

1234 ft. Site 3 of 3 in cluster F Relative: RCRA NonGen / NLR:

Higher Date Form Received by Agency: 20200806

LARRY HOLMES Handler Name: Actual:

Handler Address: 12110 BAYLESS 1665 ft. Handler City, State, Zip: MORENO VALLEY, CA 92557

> EPA ID: CAC003078135 Contact Name: LARRY HOLMES Contact Address: 12110 BAYLESS

Contact City, State, Zip: MORENO VALLEY, CA 92557

Contact Telephone: 562-818-6946 Contact Fax: Not reported

GMORENO@VIKINGENVIRO.COM Contact Email:

Contact Title: Not reported EPA Region: 09

Land Type: Not reported

Federal Waste Generator Description: Not a generator, verified

Non-Notifier: Not reported Biennial Report Cycle: Not reported Accessibility: Not reported Active Site Indicator: Not reported State District Owner: Not reported State District: Not reported Mailing Address: 12110 BAYLESS

MORENO VALLEY, CA 92557 Mailing City, State, Zip:

Owner Name: LARRY HOLMES

Owner Type: Other

Operator Name: LARRY HOLMES

Operator Type: Other Short-Term Generator Activity: No Importer Activity: Nο Mixed Waste Generator: No Transporter Activity: No Transfer Facility Activity: No Recycler Activity with Storage: No Small Quantity On-Site Burner Exemption: No Smelting Melting and Refining Furnace Exemption: No **Underground Injection Control:** No Off-Site Waste Receipt: No Universal Waste Indicator: No Universal Waste Destination Facility: No Federal Universal Waste: No

Active Site Fed-Reg Treatment Storage and Disposal Facility: Not reported Active Site Converter Treatment storage and Disposal Facility: Not reported Active Site State-Reg Treatment Storage and Disposal Facility: Not reported

Distance
Elevation Site Database(s)

LARRY HOLMES (Continued)

1026472493

EDR ID Number

EPA ID Number

Active Site State-Reg Handler: -

Federal Facility Indicator:

Hazardous Secondary Material Indicator:

Sub-Part K Indicator:

Commercial TSD Indicator:

Not reported

No

Treatment Storage and Disposal Type: Not reported 2018 GPRA Permit Baseline: Not on the Baseline 2018 GPRA Renewals Baseline: Not on the Baseline Permit Renewals Workload Universe: Not reported Permit Workload Universe: Not reported Permit Progress Universe: Not reported Post-Closure Workload Universe: Not reported Closure Workload Universe: Not reported

202 GPRA Corrective Action Baseline:

Corrective Action Workload Universe:

Subject to Corrective Action Universe:

No
Non-TSDFs Where RCRA CA has Been Imposed Universe:

TSDFs Potentially Subject to CA Under 3004 (u)/(v) Universe:

No
TSDFs Only Subject to CA under Discretionary Auth Universe:

No

Corrective Action Priority Ranking: No NCAPS ranking

Environmental Control Indicator:

Institutional Control Indicator:

Human Exposure Controls Indicator:

No
Groundwater Controls Indicator:

N/A

Operating TSDF Universe: Not reported Full Enforcement Universe: Not reported

Significant Non-Complier Universe: No Unaddressed Significant Non-Complier Universe: No Addressed Significant Non-Complier Universe: No Significant Non-Complier With a Compliance Schedule Universe: No

Financial Assurance Required:
Handler Date of Last Change:
Recognized Trader-Importer:
No
Not reported
20200814
No

Recognized Trader-Importer:

Recognized Trader-Exporter:

No
Importer of Spent Lead Acid Batteries:

No
Exporter of Spent Lead Acid Batteries:

No
Recycler Activity Without Storage:

No
Manifest Broker:

No
Sub-Part P Indicator:

No

Handler - Owner Operator:

Owner/Operator Indicator: Operator

Owner/Operator Name: LARRY HOLMES

Legal Status:OtherDate Became Current:Not reportedDate Ended Current:Not reportedOwner/Operator Address:12110 BAYLESS

Owner/Operator City, State, Zip: MORENO VALLEY, CA 92557

Owner/Operator Telephone: 562-818-6946
Owner/Operator Telephone Ext: Not reported
Owner/Operator Fax: Not reported
Owner/Operator Email: Not reported

Owner/Operator Indicator: Owner

Owner/Operator Name: LARRY HOLMES

Legal Status: Other

Direction Distance

EDR ID Number Elevation Site Database(s) **EPA ID Number**

LARRY HOLMES (Continued) 1026472493

Date Became Current: Not reported Not reported Date Ended Current: Owner/Operator Address: 12110 BAYLESS

Owner/Operator City, State, Zip: MORENO VALLEY, CA 92557

Owner/Operator Telephone: 562-818-6946 Owner/Operator Telephone Ext: Not reported Owner/Operator Fax: Not reported Owner/Operator Email: Not reported

Historic Generators:

Receive Date: 20200806

Handler Name: LARRY HOLMES

Federal Waste Generator Description: Not a generator, verified

State District Owner: Not reported

Large Quantity Handler of Universal Waste: No Recognized Trader Importer: No Recognized Trader Exporter: No Spent Lead Acid Battery Importer: No Spent Lead Acid Battery Exporter: No Current Record: Yes

Non Storage Recycler Activity: Not reported Electronic Manifest Broker: Not reported

List of NAICS Codes and Descriptions:

NAICS Code: 56299

NAICS Description: ALL OTHER WASTE MANAGEMENT SERVICES

Facility Has Received Notices of Violations:

Violations: No Violations Found

Evaluation Action Summary:

Evaluations: No Evaluations Found

ROSS DRESS FOR LESS #0177 S108404242 **J61** LUST SW 12625 FREDERICK ST STE C5 **CPS-SLIC** N/A 1/8-1/4 **MORENO VALLEY, CA 92553 CERS HAZ WASTE**

0.236 mi. **CHMIRS** Site 1 of 21 in cluster J Notify 65

1245 ft.

Relative:

Lower LUST:

MOBIL STATION 18-GOY Name: Actual: Address: 12625 FREDERICK ST 1623 ft.

City,State,Zip: MORENO VALLEY, CA 92553 RIVERSIDE COUNTY LOP Lead Agency: Case Type: **LUST Cleanup Site**

Geo Track: http://geotracker.waterboards.ca.gov/profile_report.asp?global_id=T0606599292

Global Id: T0606599292 33.937275 Latitude: Longitude: -117.264249

Status: Completed - Case Closed

Status Date: 12/11/2002 Case Worker: SCB RB Case Number: 083303816T

Local Agency: RIVERSIDE COUNTY LOP **CERS**

Direction Distance

Elevation Site Database(s) EPA ID Number

ROSS DRESS FOR LESS #0177 (Continued)

S108404242

EDR ID Number

File Location: Local Agency Warehouse

Local Case Number: 200117290

Potential Media Affect: Soil

Potential Contaminants of Concern: Gasoline
Site History: Not reported

LUST:

Global Id: T0606599292

Contact Type: Local Agency Caseworker
Contact Name: SHARON BOLTINGHOUSE
Organization Name: RIVERSIDE COUNTY LOP
Address: 3880 LEMON ST SUITE 200

City: RIVERSIDE
Email: sbolting@rivco.org
Phone Number: 9519558980

Global Id: T0606599292

Contact Type: Regional Board Caseworker

Contact Name: ROSE SCOTT

Organization Name: SANTA ANA RWQCB (REGION 8)
Address: 3737 MAIN STREET, SUITE 500

City: RIVERSIDE

Email: rose.scott@waterboards.ca.gov

Phone Number: 9513206375

LUST:

 Global Id:
 T0606599292

 Action Type:
 Other

 Date:
 04/03/2001

 Action:
 Leak Discovery

Global Id: T0606599292
Action Type: ENFORCEMENT
Date: 12/11/2002

Action: Closure/No Further Action Letter - #Riv Co Closure

 Global Id:
 T0606599292

 Action Type:
 Other

 Date:
 04/03/2001

 Action:
 Leak Reported

 Global Id:
 T0606599292

 Action Type:
 ENFORCEMENT

 Date:
 12/10/2002

Action: File review - #RCDEH Upload Site File 7/8/2010

 Global Id:
 T0606599292

 Action Type:
 Other

 Date:
 03/29/2001

 Action:
 Leak Stopped

LUST:

Global Id: T0606599292

Status: Open - Case Begin Date

Status Date: 03/29/2001

Global Id: T0606599292

Direction Distance

Elevation Site Database(s) EPA ID Number

ROSS DRESS FOR LESS #0177 (Continued)

S108404242

EDR ID Number

Status: Open - Site Assessment

Status Date: 04/03/2001

Global Id: T0606599292

Status: Completed - Case Closed

Status Date: 12/11/2002

RIVERSIDE CO. LUST:

Name: MOBIL #18-GOY
Address: 12625 FREDERICK ST
City,State,Zip: MORENO VALLEY, CA

Region: RIVERSIDE Facility ID: 200117290 Employee: Boltinghous-LOP

Site Closed: Yes
Case Type: Soil only

Facility Status: closed/action completed
Casetype Decode: Soil only is impacted
Fstatus Decode: Closed/Action completed

CPS-SLIC:

Name: TOWNGATE CLEANERS
Address: 12625 FREDERICK ST
City,State,Zip: MORENO VALLEY, CA 92553

Region: STATE

Facility Status: Open - Site Assessment

Status Date: 09/21/2011 Global Id: T10000005207

Lead Agency: DEPARTMENT OF TOXIC SUBSTANCES CONTROL

Lead Agency Case Number: 60001956

 Latitude:
 33.9364686326477

 Longitude:
 -117.262192134439

 Case Type:
 Cleanup Program Site

Case Worker: Not reported

Local Agency: RIVERSIDE COUNTY

RB Case Number: Not reported File Location: Not reported Potential Media Affected: Not reported Potential Contaminants of Concern: Not reported Site History: Not reported

Click here to access the California GeoTracker records for this facility:

CERS HAZ WASTE:

Name: ROSS DRESS FOR LESS #0177
Address: 12625 FREDERICK ST STE C5
City,State,Zip: MORENO VALLEY, CA 92553

 Site ID:
 149049

 CERS ID:
 10506046

CERS Description: Hazardous Waste Generator

 Name:
 TJ MAXX 1301

 Address:
 12625 FREDERICK ST

 City,State,Zip:
 MORENO VALLEY, CA 92553

Site ID: 162486

Direction Distance

Elevation Site Database(s) **EPA ID Number**

ROSS DRESS FOR LESS #0177 (Continued)

S108404242

EDR ID Number

CERS ID: 10489180

Hazardous Waste Generator **CERS** Description:

CHMIRS:

Name: Not reported 12625 FREDERICK Address:

MORENO VALLEY, CA City, State, Zip: **OES Incident Number:** 5-4271 OES notification: 07/19/2005 OES Date: Not reported **OES Time:** Not reported **Date Completed:** Not reported Not reported Property Use: Agency Id Number: Not reported Agency Incident Number: Not reported Time Notified: Not reported Time Completed: Not reported Surrounding Area: Not reported **Estimated Temperature:** Not reported **Property Management:** Not reported More Than Two Substances Involved?: Not reported Resp Agncy Personel # Of Decontaminated: Not reported Responding Agency Personel # Of Injuries: Not reported Responding Agency Personel # Of Fatalities: Not reported Others Number Of Decontaminated: Not reported Others Number Of Injuries: Not reported Others Number Of Fatalities: Not reported Vehicle Make/year: Not reported Vehicle License Number: Not reported Not reported Vehicle State: Vehicle Id Number: Not reported CA DOT PUC/ICC Number: Not reported Company Name: Not reported Reporting Officer Name/ID: Not reported Report Date: Not reported Facility Telephone: Not reported Waterway Involved: Not reported Waterway: Not reported Spill Site: Not reported Cleanup By: Unknown Containment: Not reported

Year: 2005 Veeder Root Agency: Incident Date: 7/19/200512:00:00 AM

Riverside County Environmental Health Admin Agency:

Not reported

Not reported

Not reported

Not reported

Not reported

Not reported Amount:

Contained: Yes

What Happened:

Type:

Other:

Measure:

Date/Time:

Site Type: Service Station E Date: Not reported Substance: Gasoline Gallons: 0.000000 Quarts: 2

Direction Distance Elevation

Site Database(s) EPA ID Number

ROSS DRESS FOR LESS #0177 (Continued)

S108404242

EDR ID Number

Unknown: 0

Substance #2: Not reported Substance #3: Not reported

Evacuations: 0
Number of Injuries: 0
Number of Fatalities: 0

#1 Pipeline: Not reported #2 Pipeline: Not reported #3 Pipeline: Not reported #1 Vessel >= 300 Tons: Not reported #2 Vessel >= 300 Tons: Not reported #3 Vessel >= 300 Tons: Not reported Evacs: Not reported Injuries: Not reported Fatals: Not reported Comments: Not reported

Description: The auto shut off failed causing the spill.

Name: Not reported Address: 12625 FREDERICK ST.

City, State, Zip: MORENO VALLEY, CA

OES Incident Number: 1-0274
OES notification: 01/15/2011
OES Date: Not reported
OES Time: Not reported
Date Completed: Not reported
Property Use: Not reported

Property Use: Agency Id Number: Not reported Agency Incident Number: Not reported Time Notified: Not reported Time Completed: Not reported Surrounding Area: Not reported **Estimated Temperature:** Not reported **Property Management:** Not reported More Than Two Substances Involved?: Not reported Resp Agncy Personel # Of Decontaminated: Not reported Responding Agency Personel # Of Injuries: Not reported

Responding Agency Personel # Of Fatalities: Not reported Others Number Of Decontaminated: Not reported Others Number Of Injuries: Not reported Others Number Of Fatalities: Not reported Vehicle Make/year: Not reported Vehicle License Number: Not reported Not reported Vehicle State: Not reported Vehicle Id Number: CA DOT PUC/ICC Number: Not reported

Company Name: Not reported Reporting Officer Name/ID: Not reported Report Date: Not reported Facility Telephone: Not reported Waterway Involved: No Waterway: Not reported

Spill Site: Service Station
Cleanup By: Unknown
Containment: Not reported
What Happened: Not reported
Type: Not reported

Direction Distance

EDR ID Number Elevation Site Database(s) **EPA ID Number**

ROSS DRESS FOR LESS #0177 (Continued)

S108404242

Measure: Gal(s) Other: Not reported Date/Time: 1215 2011 Year: Agency: Veeder Root 1/15/2011 Incident Date:

Riverside County Environmental Health Admin Agency:

Amount: Not reported Contained: Yes

Site Type: Not reported E Date: Not reported Substance: Gasoline Quantity Released:

Unknown: Not reported Substance #2: Not reported Substance #3: Not reported Not reported Evacuations: Number of Injuries: Not reported Number of Fatalities: Not reported #1 Pipeline: Not reported #2 Pipeline: Not reported #3 Pipeline: Not reported Not reported #1 Vessel >= 300 Tons: #2 Vessel >= 300 Tons: Not reported #3 Vessel >= 300 Tons: Not reported Evacs: Not reported Injuries: Not reported Fatals: Not reported Comments: Not reported

The auto shutoff malfunctioned and gasoline Description:

spilled on the ground.

NOTIFY 65:

TOWNGATE CLEANERS Name: 12625 FREDERICK ST Address: MORENO VALLEY, CA 92553 City,State,Zip:

Date Reported: Not reported Staff Initials: Not reported Board File Number: Not reported Not reported Facility Type: Not reported Discharge Date: Issue Date: 09/21/2011 Incident Description: Not reported Global ID: Not reported Status: Not reported

Name: **TOWNGATE CLEANERS** 12625 FREDERICK ST Address: City,State,Zip: MORENO VALLEY, CA 92553

Date Reported: Not reported Staff Initials: Not reported Board File Number: Not reported Facility Type: Not reported Discharge Date: Not reported Issue Date: Not reported Incident Description: Not reported Global ID: Not reported

Direction Distance

Elevation Site Database(s) EPA ID Number

ROSS DRESS FOR LESS #0177 (Continued)

S108404242

EDR ID Number

Status: Not reported

CERS:

Name:MOBIL STATION 18-GOYAddress:12625 FREDERICK STCity,State,Zip:MORENO VALLEY, CA 92553

Site ID: 216724 CERS ID: T0606599292

CERS Description: Leaking Underground Storage Tank Cleanup Site

Affiliation:

Affiliation Type Desc: Local Agency Caseworker

Entity Name: SHARON BOLTINGHOUSE - RIVERSIDE COUNTY LOP

Entity Title: Not reported

Affiliation Address: 3880 LEMON ST SUITE 200

Affiliation City: RIVERSIDE

Affiliation State: CA

Affiliation Country: Not reported Affiliation Zip: Not reported Affiliation Phone: 9519558980,

Affiliation Type Desc: Regional Board Caseworker

Entity Name: ROSE SCOTT - SANTA ANA RWQCB (REGION 8)

Entity Title: Not reported

Affiliation Address: 3737 MAIN STREET, SUITE 500

Affiliation City: RIVERSIDE

Affiliation State: CA

Affiliation Country: Not reported Affiliation Zip: Not reported Affiliation Phone: 9513206375,

Name: ROSS DRESS FOR LESS #0177
Address: 12625 FREDERICK ST STE C5
City,State,Zip: MORENO VALLEY, CA 92553

Site ID: 149049 CERS ID: 10506046

CERS Description: Chemical Storage Facilities

Violations:

Site ID: 149049

Site Name: Ross Dress For Less #0177

Violation Date: 01-22-2015

Citation: HSC 6.5 25186.2 - California Health and Safety Code, Chapter 6.5,

Section(s) 25186.2

Violation Description: Failure to properly handle, store, or treat hazardous waste or

provided false information submitted on the permit application and

other documents.

Violation Notes: Returned to compliance on 01/22/2015.
Violation Division: Riverside County Department of Env Health

Violation Program: HW Violation Source: CERS,

Site ID: 149049

Site Name: Ross Dress For Less #0177

Violation Date: 01-06-2020

Citation: 22 CCR 12 66262.40(a) - California Code of Regulations, Title 22,

Chapter 12, Section(s) 66262.40(a)

Distance

Elevation Site Database(s) EPA ID Number

ROSS DRESS FOR LESS #0177 (Continued)

S108404242

EDR ID Number

Violation Description: Failure to keep a copy of each properly signed manifest for at least

three years from the date the waste was accepted by the initial transporter. The manifest signed at the time the waste was accepted for transport shall be kept until receiving a signed copy from the

designated facility which received the waste.

Violation Notes: Returned to compliance on 01/28/2020. OBSERVATION: Observed the

following manifest numbers: 002050674, 002050672 & 002050670 dated 12/10/2018, 001781436 & 0017811440 dated 2/19/2018, 001831788, 001831769 & 001831733 dated 4/16/2018, 002094943 dated 1/14/2019, 0023022728 & 002332744 dated 5/7/2019, 002440228 dated 8/16/2019, 002540032 dated 10/7/2019, 002573596 & 002573592 dated 11/11/2019 with no matching TSDF-signed copy. CORRECTIVE ACTION: Owner/operator shall

locate TSDF-signed copy of aforementioned manifest.

Violation Division: Riverside County Department of Env Health

Violation Program: HW Violation Source: CERS,

Site ID: 149049

Site Name: Ross Dress For Less #0177

Violation Date: 01-06-2020

Citation: 40 CFR 1 265.31 - U.S. Code of Federal Regulations, Title 40, Chapter

1, Section(s) 265.31

Violation Description: Failure to maintain and operate the facility to minimize the

possibility of a fire, explosion, or any unplanned sudden or

non-sudden release of hazardous waste or hazardous waste constituents to air, soil, or surface water which could threaten human health or

the environment.

Violation Notes: Returned to compliance on 01/28/2020. OBSERVATION: Observed several

bags of various retail hazardous waste being store outside of

hazardous waste container and hazardous waste containers overflowing with bagged retail hazardous waste. Manager on site said due to the holidays they had more retail hazardous waste than usuall. He stated that they have already contacted Stericycle for a waste pick up. CORRECTIVE ACTION: Owner/operator shall ensure that all retail hazardous waste is manage according to Title 22 hazardous waste regulations. Submit a statement and supporting documentation (photos)

explaining how this waste was managed to this department.

Violation Division: Riverside County Department of Env Health

Violation Program: HW
Violation Source: CERS,

Site ID: 149049

Site Name: Ross Dress For Less #0177

Violation Date: 01-22-2015

Citation: HSC 6.11 25404.1 - California Health and Safety Code, Chapter 6.11,

Section(s) 25404.1

Violation Description: Failure to obtain and/or maintain an active hazardous waste generator

permit

Violation Notes: Returned to compliance on 03/23/2015.

Violation Division: Riverside County Department of Env Health

Violation Program: HW Violation Source: CERS,

Site ID: 149049

Site Name: Ross Dress For Less #0177

Violation Date: 01-22-2015

Citation: HSC 6.5 25189.5(a) - California Health and Safety Code, Chapter 6.5,

Direction Distance

Elevation Site Database(s) EPA ID Number

ROSS DRESS FOR LESS #0177 (Continued)

S108404242

EDR ID Number

Section(s) 25189.5(a)

Violation Description: Failure to properly dispose of hazardous waste at an authorized

location.

Violation Notes: Returned to compliance on 01/22/2015.
Violation Division: Riverside County Department of Env Health

Violation Program: HW Violation Source: CERS,

Evaluation:

Eval General Type: Compliance Evaluation Inspection

Eval Date: 01-22-2015

Violations Found: Yes

Eval Type: Routine done by local agency

Eval Notes: Not reported

Eval Division: Riverside County Department of Env Health

Eval Program: HW Eval Source: CERS,

Eval General Type: Compliance Evaluation Inspection

Eval Date: 01-06-2020 Violations Found: Yes

Eval Type: Routine done by local agency

Eval Notes: Facility is a retail department store. Hazardous waste stored on site:

Various retail hazardous waste.

Eval Division: Riverside County Department of Env Health

Eval Program: HW
Eval Source: CERS.

Enforcement Action:

Site ID: 149049

Site Name: Ross Dress For Less #0177
Site Address: 12625 FREDERICK ST STE C5

Site City: MORENO VALLEY

 Site Zip:
 92553

 Enf Action Date:
 01-22-2015

Enf Action Type: Notice of Violation (Unified Program)

Enf Action Description: Notice of Violation Issued by the Inspector at the Time of Inspection

Enf Action Notes: Not reported

Enf Action Division: Riverside County Department of Env Health

Enf Action Program: HW Enf Action Source: CERS,

Affiliation:

Affiliation Type Desc: CUPA District

Entity Name: Riverside Cnty Env Health

Entity Title: Not reported

Affiliation Address: 4065 County Circle Drive, Room 104

Affiliation City: Riverside
Affiliation State: CA
Affiliation Country: Not reported
Affiliation Zip: 92503
Affiliation Phone: (951) 358-5055,

Affiliation Type Desc: Facility Mailing Address
Entity Name: Mailing Address

Entity Title: Not reported

Direction Distance

Elevation Site Database(s) EPA ID Number

ROSS DRESS FOR LESS #0177 (Continued)

Affiliation Address:

5130 Hacienda Dr

Affiliation City: Dublin
Affiliation State: CA
Affiliation Country: Not report

Affiliation Country: Not reported Affiliation Zip: 94568-7579

Affiliation Phone:

Affiliation Type Desc: Identification Signer Entity Name: Brian Oxley **Entity Title:** National Manager Affiliation Address: Not reported Affiliation City: Not reported Affiliation State: Not reported Affiliation Country: Not reported Affiliation Zip: Not reported

Affiliation Phone: ,

Affiliation Type Desc: Document Preparer

Entity Name: Brian Oxley
Entity Title: Not reported
Affiliation Address: Not reported
Affiliation City: Not reported
Affiliation State: Not reported
Affiliation Country: Not reported
Affiliation Zip: Not reported

Affiliation Phone: ,

Affiliation Type Desc: Environmental Contact

Entity Name: Brian Oxley
Entity Title: Not reported
Affiliation Address: 101 Philip Dr
Affiliation City: Norwell
Affiliation State: MA

Affiliation Country: Not reported
Affiliation Zip: 02061
Affiliation Phone: ,

Affiliation Type Desc: Operator

Entity Name: Ross Dress For Less Inc.

Entity Title: Not reported
Affiliation Address: Not reported
Affiliation City: Not reported
Affiliation State: Not reported
Affiliation Country: Not reported
Affiliation Zip: Not reported
Affiliation Phone: (925) 965-4831,

Affiliation Type Desc: Legal Owner

Entity Name: Ross Dress For Less Inc.

Entity Title: Not reported
Affiliation Address: 5130 Hacienda Dr

Affiliation City: Dublin
Affiliation State: CA

Affiliation Country: United States
Affiliation Zip: 94568-7579
Affiliation Phone: (925) 965-4831,

EDR ID Number

S108404242

Direction Distance

Elevation Site Database(s) EPA ID Number

ROSS DRESS FOR LESS #0177 (Continued)

S108404242

EDR ID Number

Affiliation Type Desc: Parent Corporation Ross Stores, Inc. **Entity Name:** Entity Title: Not reported Affiliation Address: Not reported Affiliation City: Not reported Affiliation State: Not reported Affiliation Country: Not reported Affiliation Zip: Not reported

Affiliation Phone:

Name: TJ MAXX 1301 Address: 12625 FREDERICK ST City,State,Zip: MORENO VALLEY, CA 92553

 Site ID:
 162486

 CERS ID:
 10489180

CERS Description: Chemical Storage Facilities

Violations:

 Site ID:
 162486

 Site Name:
 TJ Maxx 1301

 Violation Date:
 07-24-2019

Citation: 22 CCR 12 66262.23(a) - California Code of Regulations, Title 22,

Chapter 12, Section(s) 66262.23(a)

Violation Description: Failure to properly complete the Uniform Hazardous Waste Manifest.

Violation Notes: Returned to compliance on 09/11/2019.
Violation Division: Riverside County Department of Env Health

Violation Program: HW
Violation Source: CERS,

Evaluation:

Eval General Type: Compliance Evaluation Inspection

Eval Date: 07-24-2019 Violations Found: Yes

Eval Type: Routine done by local agency

Eval Notes: Not reported

Eval Division: Riverside County Department of Env Health

Eval Program: HW Eval Source: CERS,

Eval General Type: Compliance Evaluation Inspection

Eval Date: 05-08-2014

Violations Found: No

Eval Type: Routine done by local agency

Eval Notes: TJ Maxx, 12625 Frederick, Moreno Valley
Eval Division: Riverside County Department of Env Health

Eval Program: HW Eval Source: CERS,

Affiliation:

Affiliation Type Desc: CUPA District

Entity Name: Riverside Cnty Env Health

Entity Title: Not reported

Affiliation Address: 4065 County Circle Drive, Room 104

Affiliation City: Riverside
Affiliation State: CA

Affiliation Country: Not reported

Direction Distance

Elevation Site Database(s) EPA ID Number

ROSS DRESS FOR LESS #0177 (Continued)

S108404242

EDR ID Number

Affiliation Zip: 92503

Affiliation Phone: (951) 358-5055,

Affiliation Type Desc: Identification Signer Entity Name: Paul Kangas

Entity Title: SVP, Chief Compliance Officer

Affiliation Address: Not reported
Affiliation City: Not reported
Affiliation State: Not reported
Affiliation Country: Not reported
Affiliation Zip: Not reported

Affiliation Phone: ,

Affiliation Type Desc: **Document Preparer** Entity Name: Susan Allen Entity Title: Not reported Affiliation Address: Not reported Affiliation City: Not reported Affiliation State: Not reported Affiliation Country: Not reported Affiliation Zip: Not reported

Affiliation Phone: ,

Affiliation Type Desc: Facility Mailing Address
Entity Name: Mailing Address
Entity Title: Not reported
Affiliation Address: 770 Cochituate Road

Affiliation City: Framingham

Affiliation State: MA

Affiliation Country: Not reported Affiliation Zip: 01701
Affiliation Phone:

Affiliation Type Desc:

Entity Name:

Entity Title:

Legal Owner

TJ Maxx of CA, LLC

Not reported

Affiliation Address: 770 Cochituate Road

Affiliation City: Framingham

Affiliation State: MA

Affiliation Country: United States
Affiliation Zip: 01701

Affiliation Phone: (774) 308-3651,

Affiliation Type Desc: Operator Entity Name: TJ Maxx Entity Title: Not reported Affiliation Address: Not reported Affiliation City: Not reported Affiliation State: Not reported Affiliation Country: Not reported Affiliation Zip: Not reported Affiliation Phone: (774) 308-3651,

Affiliation Type Desc: Environmental Contact

Entity Name: Paul Kangas Entity Title: Not reported

Affiliation Address: 770 Cochituate Road 300.1AN

Direction Distance

EDR ID Number Elevation Site Database(s) **EPA ID Number**

ROSS DRESS FOR LESS #0177 (Continued)

S108404242

Affiliation City: Framingham Affiliation State: MA Affiliation Country: Not reported Affiliation Zip: 01701 Affiliation Phone:

Affiliation Type Desc: Parent Corporation Entity Name: The TJX Companies, Inc.

Entity Title: Not reported Affiliation Address: Not reported Not reported Affiliation City: Affiliation State: Not reported Affiliation Country: Not reported Affiliation Zip: Not reported

Affiliation Phone:

TOWNGATE CLEANERS Name: Address: 12625 FREDERICK ST MORENO VALLEY, CA 92553 City,State,Zip:

Site ID: 220768 CERS ID: T10000005207 **CERS** Description: Cleanup Program Site

Affiliation:

Affiliation Type Desc: Local Agency Caseworker

SHARON BOLTINGHOUSE - RIVERSIDE COUNTY Entity Name:

Entity Title: Not reported

3880 LEMON ST SUITE 200 Affiliation Address:

RIVERSIDE Affiliation City:

Affiliation State: CA

Affiliation Country: Not reported Affiliation Zip: Not reported

Affiliation Phone:

J62 CIRCLE K STORES INC. SITE #2709471 CERS HAZ WASTE \$123076257 **CERS TANKS** SW 12625 FREDERICK ST STE Q N/A 1/8-1/4 **MORENO VALLEY, CA 92553 CERS**

0.236 mi. 1245 ft.

Site 2 of 21 in cluster J **CERS HAZ WASTE:** Relative:

Lower CIRCLE K STORES INC. SITE #2709471 Name:

12625 FREDERICK ST STE Q Address: Actual: City,State,Zip: MORENO VALLEY, CA 92553 1623 ft.

Site ID: 19237 CERS ID: 10175791

CERS Description: Hazardous Waste Generator

ULTA BEAUTY #697 (MORENO VALLEY) Name:

12625 FREDERICK ST STE G-1 Address: City,State,Zip: MORENO VALLEY, CA 92553

Site ID: 366551 CERS ID: 10664485

CERS Description: Hazardous Waste Generator

SHERWIN-WILLIAMS #8215 Name:

Direction Distance

Elevation Site Database(s) EPA ID Number

CIRCLE K STORES INC. SITE #2709471 (Continued)

S123076257

EDR ID Number

Address: 12625 FREDERICK ST STE W1
City,State,Zip: MORENO VALLEY, CA 92553

Site ID: 445596 CERS ID: 10777474

CERS Description: Hazardous Waste Generator

Name:BURLINGTON STORE #761Address:12625 FREDERICK ST STE ACity, State, Zip:MORENO VALLEY, CA 92553

 Site ID:
 273957

 CERS ID:
 10625896

CERS Description: Hazardous Waste Generator

CERS TANKS:

Name: CIRCLE K STORES INC. SITE #2709471

Address: 12625 FREDERICK ST STE Q City,State,Zip: MORENO VALLEY, CA 92553

Site ID: 19237 CERS ID: 10175791

CERS Description: Underground Storage Tank

CERS:

Name: CHIPOTLE MEXICAN GRILL #1916

Address: 12625 FREDERICK ST
City,State,Zip: MORENO VALLEY, CA 92553

Site ID: 105245 CERS ID: 10507069

CERS Description: Chemical Storage Facilities

Violations:

Site ID: 105245

Site Name: Chipotle Mexican Grill #1916

Violation Date: 05-27-2021

Citation: HSC 6.95 25508(a)(3) - California Health and Safety Code, Chapter

6.95, Section(s) 25508(a)(3)

Violation Description: Failure to complete and electronically submit the Business Activities

Page and/or Business Owner Operator Identification Page.

Violation Notes: Returned to compliance on 08/18/2021. OBSERVATION: The owner/operator

page submitted with the most recent hazardous materials business plan contained outdated information. Specifically, information entered in Primary Emergency Contact section included staff who are no longer

with the company. CORRECTIVE ACTION: Owner/operator shall complete and

submit an updated owner/operator page in the statewide information management system (e.g. CERS) at http://cers.calepa.ca.gov.

Violation Division: Riverside County Department of Env Health

Violation Program: HMRRP Violation Source: CERS,

Site ID: 105245

Site Name: Chipotle Mexican Grill #1916

Violation Date: 07-16-2014

Citation: HSC 6.95 Multiple - California Health and Safety Code, Chapter 6.95,

Section(s) Multiple

Violation Description: Business Plan Program - Administration/Documentation - General

Violation Notes: Returned to compliance on 09/16/2014.
Violation Division: Riverside County Department of Env Health

Violation Program: HMRRP

Distance EDR ID Number Elevation Site EDR ID Number Database(s) EPA ID Number

CIRCLE K STORES INC. SITE #2709471 (Continued)

Violation Source: CERS,

Site ID: 105245

Site Name: Chipotle Mexican Grill #1916

Violation Date: 05-27-2021

Citation: HSC 6.95 25508(a)(3) - California Health and Safety Code, Chapter

6.95, Section(s) 25508(a)(3)

Violation Description: Failure to establish and electronically submit an adequate emergency

response plan and procedures for a release or threatened release of a

hazardous material.

Violation Notes: Returned to compliance on 08/18/2021. OBSERVATION: Observed an

incomplete emergency response plan and procedures submitted to CERS.

Specifically, an outdated form was uploaded missing Emergency

Coordinator Contact information. CORRECTIVE ACTION: Owner/operator

shall update the emergency response plans and procedures. The following must be included: immediate notification contacts to the appropriate local emergency response personnel and to the unified program agency, procedures for the mitigation of a release or threatened release to minimize any potential harm or damage to persons, property, or the environment, and evacuation plans and procedures that includes immediate notice for the business site. Should repeat non-compliance continue further enforcement from this

department will ensue.

Violation Division: Riverside County Department of Env Health

Violation Program: HMRRP Violation Source: CERS,

Site ID: 105245

Site Name: Chipotle Mexican Grill #1916

Violation Date: 03-05-2021

Citation: HSC 6.95 25505(a)(4) - California Health and Safety Code, Chapter

6.95, Section(s) 25505(a)(4)

Violation Description: Failure to provide initial and annual training to all employees in

safety procedures in the event of a release or threatened release of a hazardous material or failure to document and maintain training

records for a minimum of three years.

Violation Notes: Returned to compliance on 08/18/2021. OBSERVATION: No training records

observed/provided during inspection. CORRECTIVE ACTION: Owner/operator

shall provide training to all employees. Documentation shall be

retained and be made available for inspection for a minimum period of

3 years from the date of the training.

Violation Division: Riverside County Department of Env Health

Violation Program: HMRRP Violation Source: CERS,

Site ID: 105245

Site Name: Chipotle Mexican Grill #1916

Violation Date: 03-05-2021

Citation: HSC 6.95 25507 - California Health and Safety Code, Chapter 6.95,

Section(s) 25507

Violation Description: Failure to adequately establish and implement a business plan when

storing/handling a hazardous material at or above reportable

quantities.

Violation Notes: Returned to compliance on 08/18/2021. OBSERVATION: The business plan

submitted in the statewide information management system (e.g. CERS) has not been implemented. Please see compliance item #11 for further detail. CORRECTIVE ACTION: Owner/operator shall implement the

S123076257

Distance Elevation Site EDR ID Number

Database(s) EPA ID Number

CIRCLE K STORES INC. SITE #2709471 (Continued)

Violation Division:

S123076257

submitted hazardous materials business plan. Riverside County Department of Env Health

Violation Program: HMRRP Violation Source: CERS,

Site ID: 105245

Site Name: Chipotle Mexican Grill #1916

Violation Date: 05-27-2021

Citation: HSC 6.95 25505(a)(4) - California Health and Safety Code, Chapter

6.95, Section(s) 25505(a)(4)

Violation Description: Failure to provide initial and annual training to all employees in

safety procedures in the event of a release or threatened release of a hazardous material or failure to document and maintain training

records for a minimum of three years.

Violation Notes: Returned to compliance on 08/18/2021. OBSERVATION: No training records

observed/provided during inspection. CORRECTIVE ACTION: Owner/operator

shall provide training to all employees. Documentation shall be

retained and be made available for inspection for a minimum period of

3 years from the date of the training.

Violation Division: Riverside County Department of Env Health

Violation Program: HMRRP Violation Source: CERS,

Site ID: 105245

Site Name: Chipotle Mexican Grill #1916

Violation Date: 03-05-2021

Citation: HSC 6.95 25508(a)(3) - California Health and Safety Code, Chapter

6.95, Section(s) 25508(a)(3)

Violation Description: Failure to complete and electronically submit the Business Activities

Page and/or Business Owner Operator Identification Page.

Violation Notes: Returned to compliance on 08/18/2021. OBSERVATION: The owner/operator

page submitted with the most recent hazardous materials business plan contained outdated information. Specifically, information entered in Primary Emergency Contact section included staff who are no longer

with the company. CORRECTIVE ACTION: Owner/operator shall complete and

submit an updated owner/operator page in the statewide information management system (e.g. CERS) at http://cers.calepa.ca.gov.

Violation Division: Riverside County Department of Env Health

Violation Program: HMRRP Violation Source: CERS,

Site ID: 105245

Site Name: Chipotle Mexican Grill #1916

Violation Date: 05-27-2021

Citation: HSC 6.95 25508(a)(3) - California Health and Safety Code, Chapter

6.95, Section(s) 25508(a)(3)

Violation Description: Failure to establish and electronically submit an adequate training

program in safety procedures in the event of a release or threatened

release of a hazardous material.

Violation Notes: Returned to compliance on 08/18/2021. OBSERVATION: Observed staff

on-site without training on the hazards associated with Carbon Dioxide and the Hazardous Materials Business Plan [H.M.B.P.]. CORRECTIVE ACTION: Owner/operator shall provide training to all employees who handle. Documentation shall be retained and be made available for inspection for a minimum period of 3 years from the date of the training. Copies of Hazardous Materials Training Sign-off sheets can be emailed to: rsgarcia@rivco.org, faxed to: 951-791-1778, or I can

Distance

Elevation Site Database(s) EPA ID Number

CIRCLE K STORES INC. SITE #2709471 (Continued)

S123076257

EDR ID Number

stop by to review in-person.

Violation Division: Riverside County Department of Env Health

Violation Program: HMRRP Violation Source: CERS,

Site ID: 105245

Site Name: Chipotle Mexican Grill #1916

Violation Date: 07-16-2014

Citation: HSC 6.95 Multiple - California Health and Safety Code, Chapter 6.95,

Section(s) Multiple

Violation Description: Business Plan Program - Administration/Documentation - General

Violation Notes: Returned to compliance on 04/26/2016. [LOCAL ORDINANCE VIOLATION 104A]

NFPA 704 sign(s) have been posted appropriately.

Violation Division: Riverside County Department of Env Health

Violation Program: HMRRP Violation Source: CERS,

Site ID: 105245

Site Name: Chipotle Mexican Grill #1916

Violation Date: 05-27-2021

Citation: HSC 6.95 25507 - California Health and Safety Code, Chapter 6.95,

Section(s) 25507

Violation Description: Failure to adequately establish and implement a business plan when

storing/handling a hazardous material at or above reportable

quantities.

Violation Notes: Returned to compliance on 08/18/2021. OBSERVATION: The business plan

submitted in the statewide information management system (e.g. CERS) has not been implemented. Please see compliance item #11 for further detail. CORRECTIVE ACTION: Owner/operator shall implement the submitted hazardous materials business plan. Should repeat

non-compliance continue further enforcement from this department will

ensue.

Violation Division: Riverside County Department of Env Health

Violation Program: HMRRP Violation Source: CERS,

Site ID: 105245

Site Name: Chipotle Mexican Grill #1916

Violation Date: 03-05-2021

Citation: HSC 6.95 25508(a)(3) - California Health and Safety Code, Chapter

6.95, Section(s) 25508(a)(3)

Violation Description: Failure to establish and electronically submit an adequate training

program in safety procedures in the event of a release or threatened

release of a hazardous material.

Violation Notes: Returned to compliance on 08/18/2021. OBSERVATION: Observed staff

on-site without training on the hazards associated with Carbon Dioxide and the Hazardous Materials Business Plan [H.M.B.P.]. CORRECTIVE ACTION: Owner/operator shall provide training to all employees who handle. Documentation shall be retained and be made available for inspection for a minimum period of 3 years from the date of the training. Copies of Hazardous Materials Training Sign-off sheets can be emailed to: rsgarcia@rivco.org, faxed to: 951-791-1778, or I can

stop by to review in-person.

Violation Division: Riverside County Department of Env Health

Violation Program: HMRRP Violation Source: CERS.

Direction Distance

Elevation Site Database(s) **EPA ID Number**

CIRCLE K STORES INC. SITE #2709471 (Continued)

S123076257

EDR ID Number

Site ID: 105245

Chipotle Mexican Grill #1916 Site Name:

03-05-2021 Violation Date:

HSC 6.95 25508(a)(3) - California Health and Safety Code, Chapter Citation:

6.95, Section(s) 25508(a)(3)

Failure to establish and electronically submit an adequate emergency Violation Description:

response plan and procedures for a release or threatened release of a

hazardous material.

Returned to compliance on 08/18/2021. OBSERVATION: Observed an Violation Notes:

incomplete emergency response plan and procedures submitted to CERS.

Specifically, an outdated form was uploaded missing Emergency

Coordinator Contact information. CORRECTIVE ACTION: Owner/operator

shall update the emergency response plans and procedures. The following must be included: immediate notification contacts to the appropriate local emergency response personnel and to the unified program agency, procedures for the mitigation of a release or threatened release to minimize any potential harm or damage to persons, property, or the environment, and evacuation plans and

procedures that includes immediate notice for the business site.

Violation Division: Riverside County Department of Env Health

Violation Program: **HMRRP** Violation Source: CERS.

Site ID: 105245

Site Name: Chipotle Mexican Grill #1916

Violation Date: 03-29-2016

Citation: HSC 6.95 Multiple - California Health and Safety Code, Chapter 6.95,

Section(s) Multiple

Violation Description: Business Plan Program - Administration/Documentation - General Returned to compliance on 04/26/2016. Owner/operator failed to post Violation Notes:

NFPA-704 signs. CORRECTIVE ACTION: Owner operator shall research the

safety data sheets for chemicals stored onsite and post the

appropriate NFPA-704 signs where hazardous materials are stored and at

all entrances to the facility.

Violation Division: Riverside County Department of Env Health

HMRRP Violation Program: Violation Source: CERS.

Evaluation:

Eval General Type: Compliance Evaluation Inspection

04-12-2018 Eval Date:

Violations Found: No

Eval Type: Routine done by local agency

Eval Notes: Not reported

Eval Division: Riverside County Department of Env Health

Eval Program: **HMRRP Eval Source:** CERS,

Eval General Type: Compliance Evaluation Inspection

07-16-2014 Eval Date: Violations Found: Yes

Eval Type: Routine done by local agency

Eval Notes: Not reported

Riverside County Department of Env Health **Eval Division:**

Eval Program: **HMRRP Eval Source:** CERS,

Direction Distance

Elevation Site Database(s) EPA ID Number

CIRCLE K STORES INC. SITE #2709471 (Continued)

S123076257

EDR ID Number

Eval General Type: Other/Unknown Eval Date: 03-29-2016

Violations Found: No

Eval Type: Other, not routine, done by local agency

Eval Notes: Reinspection prep

Eval Division: Riverside County Department of Env Health

Eval Program: HMRRP Eval Source: CERS,

Eval General Type: Compliance Evaluation Inspection

Eval Date: 03-05-2021 Violations Found: Yes

Eval Type: Routine done by local agency

Eval Notes: Facility is a restaurant which has a bulk Carbon Dioxide tank on-site.

Eval Division: Riverside County Department of Env Health

Eval Program: HMRRP Eval Source: CERS,

Eval General Type: Other/Unknown Eval Date: 03-29-2016

Violations Found: Yes

Eval Type: Other, not routine, done by local agency

Eval Notes: Not reported

Eval Division: Riverside County Department of Env Health

Eval Program: HMRRP Eval Source: CERS,

Eval General Type: Other/Unknown
Eval Date: 08-18-2021

Violations Found: No

Eval Type: Other, not routine, done by local agency

Eval Notes: Re-inspection following original inspection on 3/5/21 and

re-inspection on 5/7/21

Eval Division: Riverside County Department of Env Health

Eval Program: HMRRP Eval Source: CERS,

Eval General Type: Other/Unknown
Eval Date: 04-26-2016

Violations Found: No

Eval Type: Other, not routine, done by local agency

Eval Notes: Reinspection

Eval Division: Riverside County Department of Env Health

Eval Program: HMRRP Eval Source: CERS,

Eval General Type: Other/Unknown
Eval Date: 05-27-2021

Violations Found: Yes

Eval Type: Other, not routine, done by local agency

Eval Notes: Facility has undergone new staff change including Manager and crew.

Eval Division: Riverside County Department of Env Health

Eval Program: HMRRP Eval Source: CERS,

Enforcement Action:

Site ID: 105245

Direction Distance

Elevation Site Database(s) **EPA ID Number**

CIRCLE K STORES INC. SITE #2709471 (Continued)

S123076257

EDR ID Number

Site Name: Chipotle Mexican Grill #1916 12625 FREDERICK ST Site Address: Site City: MORENO VALLEY

Site Zip: 92553 Enf Action Date: 03-29-2016

Enf Action Type: Notice of Violation (Unified Program)

Enf Action Description: Notice of Violation Issued by the Inspector at the Time of Inspection

Enf Action Notes: Not reported

Enf Action Division: Riverside County Department of Env Health

Enf Action Program: **HMRRP** Enf Action Source: CERS,

Site ID: 105245

Site Name: Chipotle Mexican Grill #1916 12625 FREDERICK ST Site Address: MORENO VALLEY Site City:

Site Zip: 92553 Enf Action Date: 07-16-2014

Enf Action Type: Notice of Violation (Unified Program)

Enf Action Description: Notice of Violation Issued by the Inspector at the Time of Inspection

Enf Action Notes: Not reported

Enf Action Division: Riverside County Department of Env Health

Enf Action Program: **HMRRP** Enf Action Source: CERS,

Affiliation:

Affiliation Type Desc: Legal Owner

Entity Name: Chipotle Mexican Grill, Inc.

Entity Title: Not reported Affiliation Address: PO Box 182566 Affiliation City: Columbus Affiliation State: ОН

United States Affiliation Country: Affiliation Zip: 43218

Affiliation Phone: (614) 318-2482,

Affiliation Type Desc: Operator

Entity Name: Chipotle Mexican Grill #1916

Entity Title: Not reported Affiliation Address: Not reported Affiliation City: Not reported Affiliation State: Not reported Affiliation Country: Not reported Affiliation Zip: Not reported Affiliation Phone: (951) 269-2429,

Affiliation Type Desc: **Document Preparer**

Entity Name: Sam Smith Entity Title: Not reported Affiliation Address: Not reported Not reported Affiliation City: Affiliation State: Not reported Affiliation Country: Not reported Affiliation Zip: Not reported

Affiliation Phone:

Affiliation Type Desc: **CUPA District**

Direction Distance

Elevation Site Database(s) EPA ID Number

CIRCLE K STORES INC. SITE #2709471 (Continued)

S123076257

EDR ID Number

Entity Name: Riverside Cnty Env Health

Entity Title: Not reported

Affiliation Address: 4065 County Circle Drive, Room 104

Affiliation City: Riverside
Affiliation State: CA

Affiliation Country: Not reported Affiliation Zip: 92503

Affiliation Phone: (951) 358-5055,

Affiliation Type Desc: Environmental Contact

Entity Name: Tim Luskin
Entity Title: Not reported
Affiliation Address: PO Box 182566
Affiliation City: Columbus
Affiliation State: OH

Affiliation Country: Not reported Affiliation Zip: 43218
Affiliation Phone: ,

Affiliation Type Desc: Facility Mailing Address

Entity Name: Mailing Address
Entity Title: Not reported
Affiliation Address: PO Box 182566
Affiliation City: Columbus
Affiliation State: OH
Affiliation Country: Not reported
Affiliation Zip: 43218

Affiliation Phone:

Affiliation Type Desc: Identification Signer

Entity Name: Sam Smith

Entity Title: Facilities Coordinator

Affiliation Address: Not reported
Affiliation City: Not reported
Affiliation State: Not reported
Affiliation Country: Not reported
Affiliation Zip: Not reported

Affiliation Phone: ,

Affiliation Type Desc: Parent Corporation
Entity Name: Chipotle Mexican Grill

Entity Title: Not reported Affiliation Address: Not reported Affiliation City: Not reported Affiliation State: Not reported Affiliation Country: Not reported Affiliation Zip: Not reported

Affiliation Phone:

Affiliation Type Desc: Property Owner

Entity Name: Brixton-Alto Shopping Center, LLC

Entity Title: Not reported

Affiliation Address: 4435 Eastgate Mall, Suite 300

Affiliation City: San Diego
Affiliation State: CA

Affiliation Country: United States
Affiliation Zip: 92121

Distance Flevation Site

Elevation Site Database(s) EPA ID Number

CIRCLE K STORES INC. SITE #2709471 (Continued)

S123076257

EDR ID Number

Affiliation Phone: (858) 362-1698,

Name: BURLINGTON STORE #761 Address: 12625 FREDERICK ST STE A City,State,Zip: MORENO VALLEY, CA 92553

 Site ID:
 273957

 CERS ID:
 10625896

CERS Description: Chemical Storage Facilities

Violations:

Site ID: 273957

Site Name: Burlington Store #761

Violation Date: 01-06-2020

Citation: 40 CFR 1 265.31 - U.S. Code of Federal Regulations, Title 40, Chapter

1, Section(s) 265.31

Violation Description: Failure to maintain and operate the facility to minimize the

possibility of a fire, explosion, or any unplanned sudden or

non-sudden release of hazardous waste or hazardous waste constituents to air, soil, or surface water which could threaten human health or

the environment.

Violation Notes: Returned to compliance on 01/21/2020. OBSERVATION: Observed several

boxes of various retail hazardous waste being store outside of hazardous waste container. Manager on site said that they currently ran out of plastic bags to properly manage hazardous waste. I asked what procedures do you have in place if a liquid spill occurred and no bags are available she stated they would use regular clear trash bags. CORRECTIVE ACTION: Owner/operator shall ensure that all retail hazardous waste is manage according to Title 22 hazardous waste regulations. Submit a statement and supporting documentation (photos)

explaining how this waste was managed to this department.

Violation Division: Riverside County Department of Env Health

Violation Program: HW Violation Source: CERS,

Site ID: 273957

Site Name: Burlington Store #761

Violation Date: 01-06-2020

Citation: 22 CCR 12 66262.40(a) - California Code of Regulations, Title 22,

Chapter 12, Section(s) 66262.40(a)

Violation Description: Failure to keep a copy of each properly signed manifest for at least

three years from the date the waste was accepted by the initial transporter. The manifest signed at the time the waste was accepted for transport shall be kept until receiving a signed copy from the

designated facility which received the waste.

Violation Notes: Returned to compliance on 01/21/2020. OBSERVATION: Observed manifest

numbers 011313656 dated 5/31/2018, 013676306 & 013676309 dated 9/27/2019 with no matching TSDF-signed copy. CORRECTIVE ACTION: Owner/operator shall locate TSDF-signed copy of aforementioned

manifest.

Violation Division: Riverside County Department of Env Health

Violation Program: HW
Violation Source: CERS,

Site ID: 273957

Site Name: Burlington Store #761

Violation Date: 09-22-2015

Citation: 22 CCR 23 66273.34 - California Code of Regulations, Title 22, Chapter

Distance

Elevation Site Database(s) EPA ID Number

CIRCLE K STORES INC. SITE #2709471 (Continued)

S123076257

EDR ID Number

23, Section(s) 66273.34

Violation Description: Failure to properly label the following categories of universal waste

as: 1) Each batteries or the container in which the batteries are contained as "Universal Waste-Battery(ies)". 2) Each

mercury-containing equipment or the container in which the mercury-containing equipment is contained as "Universal Waste -Mercury-Containing Equipment". 3) Each Florescent lamp or the container or package in which the lamps are contained as "Universal Waste-Lamp(s)". 4) Each electronic devices or the container or pallet in or on which the electronic devices are contained as "Universal Waste-Electronic Device(s)". 5) Each CRTs or the container or pallet in or on which the CRTs are contained as "Universal Waste-CRT(s)". 6) A container of CRT glass shall be labeled or marked clearly with the following phrase: "Universal Waste-CRT glass". 7) In lieu of labeling individual electronic devices, CRTs, and/or containers of CRT glass

pursuant to subsections d) through f) of this section, a universal waste handler may combine, package, and accumulate those universal wastes in appropriate containers or within a designated area

demarcated by boundaries that are clearly labeled with the applicable portion(s) of the following phrase: "Universal Waste-Electronic Device(s)/Universal Waste - CRT(s)/Universal Waste-CRT Glass".

Violation Notes: Returned to compliance on 09/22/2015.
Violation Division: Riverside County Department of Env Health

Violation Program: HW Violation Source: CERS,

Site ID: 273957

Site Name: Burlington Store #761

Violation Date: 09-22-2015

Citation: HSC 6.11 25404.1 - California Health and Safety Code, Chapter 6.11,

Section(s) 25404.1

Violation Description: Failure to obtain and/or maintain an active hazardous waste generator

permit.

Violation Notes: Returned to compliance on 11/04/2015.

Violation Division: Riverside County Department of Env Health

Violation Program: HW
Violation Source: CERS,

Site ID: 273957

Site Name: Burlington Store #761

Violation Date: 09-22-2015

Citation: 22 CCR 12 66262.34(f) - California Code of Regulations, Title 22,

Chapter 12, Section(s) 66262.34(f)

Violation Description: Failure to properly label hazardous waste accumulation containers with

the following requirements: "Hazardous Waste", name and address of the

generator, physical and chemical characteristics of the Hazardous

Waste, and starting accumulation date.
Returned to compliance on 09/22/2015.
Riverside County Department of Env Health

Violation Division: Riverside Cour Violation Program: HW Violation Source: CERS,

Evaluation:

Violation Notes:

Eval General Type: Compliance Evaluation Inspection

Eval Date: 09-22-2015 Violations Found: Yes

Eval Type: Routine done by local agency

Direction Distance

Elevation Site Database(s) EPA ID Number

CIRCLE K STORES INC. SITE #2709471 (Continued)

S123076257

EDR ID Number

Eval Notes: New facility inspection

Eval Division: Riverside County Department of Env Health

Eval Program: HW Eval Source: CERS,

Eval General Type: Compliance Evaluation Inspection

Eval Date: 01-06-2020 Violations Found: Yes

Eval Type: Routine done by local agency

Eval Notes: Facility is a retail department store. Hazardous waste stored on site:

various retail hazardous waste.

Eval Division: Riverside County Department of Env Health

Eval Program: HW Eval Source: CERS,

Enforcement Action:

Site ID: 273957

Site Name: Burlington Store #761

Site Address: 12625 FREDERICK ST STE A

Site City: MORENO VALLEY

 Site Zip:
 92553

 Enf Action Date:
 09-22-2015

Enf Action Type: Notice of Violation (Unified Program)

Enf Action Description: Notice of Violation Issued by the Inspector at the Time of Inspection

Enf Action Notes: Not reported

Enf Action Division: Riverside County Department of Env Health

Enf Action Program: HW
Enf Action Source: CERS,

Affiliation:

Affiliation Type Desc: CUPA District

Entity Name: Riverside Cnty Env Health

Entity Title: Not reported

Affiliation Address: 4065 County Circle Drive, Room 104

Affiliation City: Riverside
Affiliation State: CA
Affiliation Country: Not reported
Affiliation Zip: 92503

Affiliation Phone: (951) 358-5055,

Affiliation Type Desc: Parent Corporation Entity Name: **Burlington Stores** Entity Title: Not reported Affiliation Address: Not reported Affiliation City: Not reported Affiliation State: Not reported Affiliation Country: Not reported Affiliation Zip: Not reported

Affiliation Phone: ,

Affiliation Type Desc: Property Owner
Entity Name: Realty Income Corp
Entity Title: Not reported

Affiliation Address: 1002 Lakeside Ave, Ste 1680

Affiliation City: Cleveland Affiliation State: OH

Direction Distance

Elevation Site Database(s) **EPA ID Number**

CIRCLE K STORES INC. SITE #2709471 (Continued)

S123076257

EDR ID Number

Affiliation Country: **United States** Affiliation Zip: 44111 Affiliation Phone: (760) 741-2111,

Affiliation Type Desc: **Document Preparer** Entity Name: ASHLEY CAMPBELL

Entity Title: Not reported Affiliation Address: Not reported Affiliation City: Not reported Affiliation State: Not reported Affiliation Country: Not reported Affiliation Zip: Not reported

Affiliation Phone:

Affiliation Type Desc: **Environmental Contact** ASHLEY CAMPBELL **Entity Name:**

Entity Title: Not reported

Affiliation Address: 5151 San Felipe St, Suite 1000

Affiliation City: Houston Affiliation State: TX

Affiliation Country: Not reported Affiliation Zip: 77056

Affiliation Phone:

Affiliation Type Desc: Legal Owner **Burlington Stores** Entity Name: Entity Title: Not reported

Affiliation Address: 1830 Route 130 North

Affiliation City: Burlington Affiliation State: NJ

Affiliation Country: **United States** Affiliation Zip: 08016

Affiliation Phone: (609) 387-7800,

Affiliation Type Desc: Identification Signer Entity Name: ASHLEY CAMPBELL

Entity Title: Agent For Affiliation Address: Not reported Affiliation City: Not reported Affiliation State: Not reported Affiliation Country: Not reported Affiliation Zip: Not reported

Affiliation Phone:

Affiliation Type Desc: Operator Entity Name: **Burlington Stores Entity Title:** Not reported Affiliation Address: Not reported Affiliation City: Not reported Affiliation State: Not reported Not reported Affiliation Country: Affiliation Zip: Not reported Affiliation Phone: (609) 387-7800,

Affiliation Type Desc: Facility Mailing Address Entity Name: Mailing Address Entity Title: Not reported

Direction Distance

Elevation Site Database(s) EPA ID Number

CIRCLE K STORES INC. SITE #2709471 (Continued)

S123076257

EDR ID Number

Affiliation Address: 1830 Route 130 North

Affiliation City: Burlington
Affiliation State: NJ
Affiliation Country: Not reported
Affiliation Zip: 08016
Affiliation Phone: .

Name: CIRCLE K STORES INC. SITE #2709471

Address: 12625 FREDERICK ST STE Q City, State, Zip: MORENO VALLEY, CA 92553

Site ID: 19237 CERS ID: 10175791

CERS Description: Chemical Storage Facilities

Violations:

Site ID: 19237

Site Name: Circle K Stores Inc. Site #2709471

Violation Date: 01-10-2019

Citation: 23 CCR 16 2712 - California Code of Regulations, Title 23, Chapter 16,

Section(s) 2712

Violation Description: Failure to comply with any of the applicable requirements of the

permit issued for the operation of the UST system.

Violation Notes: Returned to compliance on 01/31/2019. OBSERVATION: The facility's spill

log was not available for review in order to verify proper usage. When the Manager was asked if facility personnel have had to use absorbent for spills she said they had. She printed a copy of a blank spill log

and placed it in the binder at the POS. CORRECTIVE ACTION: Locate the

missing spill log and submit (Mail, fax, or scan/email) copy to this Department for review. Owner/operator shall maintain onsite all monitoring and maintenance records as required as part of the the

operating permit condition.

Violation Division: Riverside County Department of Env Health

Violation Program: UST Violation Source: CERS,

Site ID: 19237

Site Name: Circle K Stores Inc. Site #2709471

Violation Date: 01-18-2018

Citation: 23 CCR 16 2711(a)(8) - California Code of Regulations, Title 23,

Chapter 16, Section(s) 2711(a)(8)

Violation Description: Failure to submit or maintain a current facility plot plan.

Violation Notes: Returned to compliance on 09/24/2018.

Violation Division: Riverside County Department of Env Health

Violation Program: UST Violation Source: CERS,

Site ID: 19237

Site Name: Circle K Stores Inc. Site #2709471

Violation Date: 01-18-2018

Citation: HSC 6.95 25508(a)(1) - California Health and Safety Code, Chapter

6.95, Section(s) 25508(a)(1)

Violation Description: Failure to complete and electronically submit a site map with all

required content.

Violation Notes: Returned to compliance on 09/24/2018.
Violation Division: Riverside County Department of Env Health

Violation Program: HMRRP Violation Source: CERS,

Direction Distance

Elevation Site Database(s) EPA ID Number

CIRCLE K STORES INC. SITE #2709471 (Continued)

S123076257

EDR ID Number

Site ID: 19237

Site Name: Circle K Stores Inc. Site #2709471

Violation Date: 02-24-2014

Citation: 23 CCR 16 2636(f) - California Code of Regulations, Title 23, Chapter

16, Section(s) 2636(f)

Violation Description: Failure to continuously monitor the interstitial space of the tank,

piping and/or sumps sump such that the leak detection activates an

audible/visual alarm when a leak is detected.

Violation Notes: Returned to compliance on 03/04/2014.
Violation Division: Riverside County Department of Env Health

Violation Program: UST Violation Source: CERS,

Site ID: 19237

Site Name: Circle K Stores Inc. Site #2709471

Violation Date: 01-18-2018

Citation: HSC 6.95 25508(a)(1) - California Health and Safety Code, Chapter

6.95, Section(s) 25508(a)(1)

Violation Description: Failure to complete and electronically submit hazardous material

inventory information for all reportable hazardous materials on site

at or above reportable quantities.

Violation Notes: Returned to compliance on 09/24/2018.

Violation Division: Riverside County Department of Env Health

Violation Program: HMRRP Violation Source: CERS,

Site ID: 19237

Site Name: Circle K Stores Inc. Site #2709471

Violation Date: 01-19-2021

Citation: HSC 6.95 25505(c) - California Health and Safety Code, Chapter 6.95,

Section(s) 25505(c)

Violation Description: Failure to have a business plan readily available to personnel of the

business or the unified program facility with responsibilities for

emergency response or training.

Violation Notes: Returned to compliance on 06/29/2021. OBSERVATION: Facility personnel

were unable to access/locate a current copy of the business plan during the inspection. The copy the facility has on site is outdated. CORRECTIVE ACTION: Owner/operator shall ensure a current copy of the

hazardous materials business plan is readily available on site at all

times when the facility is staffed.

Violation Division: Riverside County Department of Env Health

Violation Program: HMRRP Violation Source: CERS,

Site ID: 19237

Site Name: Circle K Stores Inc. Site #2709471

Violation Date: 03-30-2021

Citation: HSC 6.95 25505(c) - California Health and Safety Code, Chapter 6.95,

Section(s) 25505(c)

Violation Description: Failure to have a business plan readily available to personnel of the

business or the unified program facility with responsibilities for

emergency response or training.

Violation Notes: Returned to compliance on 06/29/2021.

Violation Division: Riverside County Department of Env Health

Violation Program: HMRRP Violation Source: CERS.

Direction Distance

Elevation Site Database(s) EPA ID Number

CIRCLE K STORES INC. SITE #2709471 (Continued)

S123076257

EDR ID Number

Site ID: 19237

Site Name: Circle K Stores Inc. Site #2709471

Violation Date: 03-30-2021 Citation: Un-Specified

Violation Description: Business Plan Program - Administration/Documentation - General Local

Ordinance

Violation Notes: Returned to compliance on 06/29/2021.
Violation Division: Riverside County Department of Env Health

Violation Program: HMRRP Violation Source: CERS,

Site ID: 19237

Site Name: Circle K Stores Inc. Site #2709471

Violation Date: 01-10-2019

Citation: 23 CCR 16 2715(a)(2) - California Code of Regulations, Title 23,

Chapter 16, Section(s) 2715(a)(2)

Violation Description: Failure to submit the Underground Storage Tank Statement of

Understanding and Compliance Form.

Violation Notes: Returned to compliance on 01/31/2019. OBSERVATION: Observed that an

"Underground Storage Tank Statement of Understanding and Compliance Form" was not submitted electronically in CERS. CORRECTIVE ACTION:

Owner/operator shall electronically submit into CERS a complete, accurate and signed "Underground Storage Tank Statement of

Understanding and Compliance Form".

Violation Division: Riverside County Department of Env Health

Violation Program: UST Violation Source: CERS,

Site ID: 19237

Site Name: Circle K Stores Inc. Site #2709471

Violation Date: 02-24-2014

Citation: 23 CCR 16 2715(c)(2) - California Code of Regulations, Title 23,

Chapter 16, Section(s) 2715(c)(2)

Violation Description: Failure to comply with one or more of the following: maintain the

spill bucket in good condition, containment free of debris/liquid, and/or to remove the contents of the spill bucket when a

release/leak/spill was observed.

Violation Notes: Returned to compliance on 03/04/2014.
Violation Division: Riverside County Department of Env Health

Violation Program: UST Violation Source: CERS,

Site ID: 19237

Site Name: Circle K Stores Inc. Site #2709471

Violation Date: 01-18-2018

Citation: 23 CCR 16 2712 - California Code of Regulations, Title 23, Chapter 16,

Section(s) 2712

Violation Description: Failure to comply with any of the applicable requirements of the

permit issued for the operation of the UST system.

Violation Notes: Returned to compliance on 09/24/2018.

Violation Division: Riverside County Department of Env Health

Violation Program: UST
Violation Source: CERS,
Site ID: 19237

Site Name: Circle K Stores Inc. Site #2709471

Violation Date: 01-19-2021

Distance EDR ID Number Elevation Site EDR ID Number Database(s) EPA ID Number

CIRCLE K STORES INC. SITE #2709471 (Continued)

S123076257

Citation: Un-Specified

Violation Description: Business Plan Program - Administration/Documentation - General Local

Ordinance

Violation Notes: Returned to compliance on 06/29/2021. OBSERVATION: No emergency

contact posting was observed. CORRECTIVE ACTION: Owner/operator shall post emergency contact information in a conspicuous location and shall

include but not be limited to all of the following: 911; local

appropriate hospital name and phone number; primary facility emergency contact person s name and phone number; Riverside County Environmental Health Hazardous Materials Program name and phone number; California Office of Emergency Services name and phone number; National Response Center name and phone number; Poison Control Center name and phone number; and if applicable the name and phone number of a licensed

hazardous materials cleanup contractor and location of fire

extinguishers, spill control materials, and fire alarm. Riverside County Department of Env Health

Violation Division: Riverside County
Violation Program: HMRRP
Violation Source: CERS,

Site ID: 19237

Site Name: Circle K Stores Inc. Site #2709471

Violation Date: 01-18-2018
Citation: Un-Specified

Violation Description: Business Plan Program - Operations/Maintenance - General Local

Ordinance

Violation Notes: Returned to compliance on 09/24/2018.
Violation Division: Riverside County Department of Env Health

Violation Program: HMRRP Violation Source: CERS,

Site ID: 19237

Site Name: Circle K Stores Inc. Site #2709471

Violation Date: 01-19-2021 Citation: Un-Specified

Violation Description: Business Plan Program - Administration/Documentation - General Local

Ordinance

Violation Notes: Returned to compliance on 06/29/2021. OBSERVATION: Owner/ operator

failed to maintain Safety Data Sheets for all hazardous material stored on site. Specifically, the Safety Data Sheet for Propane and Liquid Carbon Dioxide was not available on site. CORRECTIVE ACTION: Owner/operator shall have Safety Data Sheets as defined in Title 8 CCR, readily accessible or maintained on site for each hazardous

material stored/handled at the facility.

Violation Division: Riverside County Department of Env Health

Violation Program: HMRRP Violation Source: CERS,

Site ID: 19237

Site Name: Circle K Stores Inc. Site #2709471

Violation Date: 01-25-2019

Citation: 23 CCR 16 2712(b)(1)(G) - California Code of Regulations, Title 23,

Chapter 16, Section(s) 2712(b)(1)(G)

Violation Description: Failure to comply with one or more of the following overfill

prevention equipment requirements: Alert the transfer operator when the tank is 90 percent full by restricting the flow into the tank or triggering an audible and visual alarm; or Restrict delivery of flow to the tank at least 30 minutes before the tank overfills, provided

Map ID MAP FINDINGS
Direction

Distance

Elevation Site Database(s) EPA ID Number

CIRCLE K STORES INC. SITE #2709471 (Continued)

S123076257

EDR ID Number

the restriction occurs when the tank is filled to no more than 95 percent of capacity; and activate an audible alarm at least five minutes before the tank overfills, or Provide positive shut-off of flow to the tank when the tank is filled to no more than 95 percent of capacity; or Provide positive shut-off of flow to the tank so that none of the fittings located on the top of the tank are exposed to product due to overfilling. Install/retrofit overfill prevention equipment that does not use flow restrictors on vent piping to meet overfill prevention equipment requirements when the overfill prevention equipment is installed, repaired, or replaced on and after October 1, 2018. For USTs installed before October 1, 2018, perform an inspection by October 13, 2018 and every 36 months thereafter. For USTs installed on and after October 1, 2018, perform an inspection at installation and every 36 months thereafter. Inspected within 30 days after a repair to the overfill prevention equipment. Inspected using an applicable manufacturer guidelines, industry codes, engineering standards, or a method approved by a professional engineer. Inspected by a certified UST service technician. Maintain records of overfill prevention equipment inspection for 36 months.

Violation Notes: Returned to compliance on 10/02/2019.
Violation Division: Riverside County Department of Env Health

Violation Program: UST
Violation Source: CERS.

Evaluation:

Eval General Type: Compliance Evaluation Inspection

Eval Date: 01-06-2020

Violations Found: No

Eval Type: Routine done by local agency

Eval Notes: Annual monitoring certification today. IDECO on site to conduct

testing. 37. Please note unable to verify Spill Buckets during testing. Please submit passing results to this department.

Eval Division: Riverside County Department of Env Health

Eval Program: UST Eval Source: CERS,

Eval General Type: Compliance Evaluation Inspection

Eval Date: 01-18-2018

Violations Found: Yes

Eval Type: Routine done by local agency

Eval Notes: Not reported

Eval Division: Riverside County Department of Env Health

Eval Program: HMRRP Eval Source: CERS,

Eval General Type: Other/Unknown
Eval Date: 01-25-2019
Violations Found: Yes

Eval Type: Other, not routine, done by local agency
Eval Notes: Deliver NOV (plus travel time to site)
Eval Division: Riverside County Department of Env Health

Eval Program: UST Eval Source: CERS,

Eval General Type: Compliance Evaluation Inspection

Eval Date: 01-18-2018

Violations Found: Yes

Direction Distance

Elevation Site Database(s) EPA ID Number

CIRCLE K STORES INC. SITE #2709471 (Continued)

S123076257

EDR ID Number

Eval Type: Routine done by local agency

Eval Notes: Not reported

Eval Division: Riverside County Department of Env Health

Eval Program: UST Eval Source: CERS,

Eval General Type: Compliance Evaluation Inspection

Eval Date: 01-19-2017

Violations Found: No

Eval Type: Routine done by local agency

Eval Notes: Not reported

Eval Division: Riverside County Department of Env Health

Eval Program: UST Eval Source: CERS,

Eval General Type: Compliance Evaluation Inspection

Eval Date: 01-19-2021

Violations Found: Yes

Eval Type: Routine done by local agency

Eval Notes: Facility is a gasoline station and car wash. Hazardous materials on

site: gasoline, propane, liquid carbon dioxide, various car wash

chemicals.

Eval Division: Riverside County Department of Env Health

Eval Program: HMRRP Eval Source: CERS,

Eval General Type: Other/Unknown Eval Date: 01-23-2019

Violations Found: No

Eval Type: Other, not routine, done by local agency

Eval Notes: Failed. Too high.

Eval Division: Riverside County Department of Env Health

Eval Program: UST Eval Source: CERS,

Eval General Type: Other/Unknown Eval Date: 01-23-2019

Violations Found: No

Eval Type: Other, not routine, done by local agency

Eval Notes: NOV issued.

Eval Division: Riverside County Department of Env Health

Eval Program: UST Eval Source: CERS,

Eval General Type: Compliance Evaluation Inspection

Eval Date: 02-24-2014

Violations Found: No

Eval Type: Routine done by local agency

Eval Notes: Not reported

Eval Division: Riverside County Department of Env Health

Eval Program: HMRRP Eval Source: CERS,

Eval General Type: Other/Unknown
Eval Date: 03-30-2021
Violations Found: Yes

Eval Type: Other, not routine, done by local agency

Direction Distance

EDR ID Number Elevation Site Database(s) **EPA ID Number**

CIRCLE K STORES INC. SITE #2709471 (Continued)

S123076257

Eval Notes: Not reported

Eval Division: Riverside County Department of Env Health

Eval Program: **HMRRP** Eval Source: CERS.

Eval General Type: Other/Unknown Eval Date: 09-29-2016

Violations Found: No

Other, not routine, done by local agency Eval Type:

Eval Notes: SB989 post failure retest.

Eval Division: Riverside County Department of Env Health

Eval Program: UST **Eval Source:** CERS.

Eval General Type: Compliance Evaluation Inspection

Eval Date: 01-10-2019 Violations Found: Yes

Routine done by local agency Eval Type:

Eval Notes: Not reported

Riverside County Department of Env Health Eval Division:

Eval Program: UST Eval Source: CERS.

Eval General Type: Compliance Evaluation Inspection

01-18-2018 Eval Date:

Violations Found: No

Routine done by local agency Eval Type:

Eval Notes: Not reported

Eval Division: Riverside County Department of Env Health

Eval Program: HWEval Source: CERS,

Eval General Type: Compliance Evaluation Inspection

Eval Date: 01-19-2021

Violations Found: Nο

Eval Type: Routine done by local agency

Annual monitoring certification today. Ideco on site to conduct **Eval Notes:**

> testing. PLEASE NOTE: #3 Please ensure that an updated Financial Responsibility is available on site. The facility has a 2019 copy on

Eval Division: Riverside County Department of Env Health

Eval Program: UST Eval Source: CERS,

Eval General Type: Compliance Evaluation Inspection

01-19-2021 Eval Date:

Violations Found: No

Eval Type: Routine done by local agency

Eval Notes: Facility is a gasoline station and car wash. Hazardous waste on site:

UST test water, contaminated absorbent, spent florescent light bulbs, used filters and used break away nozzles. PLEASE NOTE: Observed a round cardboard box with universal waste florescent light bulbs in the hazardous waste area exposed to the elements and is showing water damage towards the bottom of the box. Please ensure that universal

waste is picked up.

Eval Division: Riverside County Department of Env Health

Eval Program: HW

Direction Distance

Elevation Site Database(s) EPA ID Number

CIRCLE K STORES INC. SITE #2709471 (Continued)

S123076257

EDR ID Number

Eval Source: CERS,

Eval General Type: Compliance Evaluation Inspection

Eval Date: 02-09-2015

Violations Found: No

Eval Type: Routine done by local agency

Eval Notes: Not reported

Eval Division: Riverside County Department of Env Health

Eval Program: UST Eval Source: CERS,

Eval General Type: Compliance Evaluation Inspection

Eval Date: 02-24-2014 Violations Found: Yes

Eval Type: Routine done by local agency

Eval Notes: Not reported

Eval Division: Riverside County Department of Env Health

Eval Program: UST Eval Source: CERS,

Eval General Type: Other/Unknown Eval Date: 04-08-2019

Violations Found: No

Eval Type: Other, not routine, done by local agency

Eval Notes: NOV Delivered

Eval Division: Riverside County Department of Env Health

Eval Program: UST Eval Source: CERS,

Eval General Type: Other/Unknown Eval Date: 06-29-2021

Violations Found: No

Eval Type: Other, not routine, done by local agency

Eval Notes: Reinspection following original inspection on 1/19/21 and reinspection

on 3/30/21. All violations were observed to be corrected at the time

of reinspection.

Eval Division: Riverside County Department of Env Health

Eval Program: HMRRP Eval Source: CERS,

Eval General Type: Compliance Evaluation Inspection

Eval Date: 02-01-2016

Violations Found: No

Eval Type: Routine done by local agency

Eval Notes: Annual CMD

Eval Division: Riverside County Department of Env Health

Eval Program: UST Eval Source: CERS,

Eval General Type: Compliance Evaluation Inspection

Eval Date: 02-24-2014

Violations Found: No

Eval Type: Routine done by local agency

Eval Notes: Not reported

Eval Division: Riverside County Department of Env Health

Eval Program: HW
Eval Source: CERS,

Direction Distance

EDR ID Number Elevation Site Database(s) **EPA ID Number**

CIRCLE K STORES INC. SITE #2709471 (Continued)

S123076257

Enforcement Action:

Site ID: 19237

Circle K Stores Inc. Site #2709471 Site Name: Site Address: 12625 FREDERICK ST STE Q

MORENO VALLEY Site City:

Site Zip: 92553 Enf Action Date: 02-24-2014

Enf Action Type: Notice of Violation (Unified Program)

Enf Action Description: Notice of Violation Issued by the Inspector at the Time of Inspection

Enf Action Notes: Not reported

Enf Action Division: Riverside County Department of Env Health

Enf Action Program: UST Enf Action Source: CERS,

Affiliation:

Affiliation Type Desc: **Document Preparer** Entity Name: Robert Velasco Entity Title: Not reported Affiliation Address: Not reported Affiliation City: Not reported Affiliation State: Not reported Affiliation Country: Not reported Affiliation Zip: Not reported

Affiliation Phone:

Affiliation Type Desc: **Environmental Contact Entity Name:** Yolanda Jones Entity Title: Not reported

Affiliation Address: P.O. Box 52085, Attn: Environmental

Affiliation City: Phoenix Affiliation State: ΑZ

Affiliation Country: Not reported Affiliation Zip: 85072 Affiliation Phone:

Affiliation Type Desc: Operator

Entity Name: Circle K Stores Inc. Entity Title: Not reported Affiliation Address: Not reported Affiliation City: Not reported Affiliation State: Not reported Affiliation Country: Not reported Not reported Affiliation Zip: Affiliation Phone: (980) 875-1745,

Affiliation Type Desc: **UST Tank Owner** Entity Name: Circle K Stores Inc.

Entity Title: Not reported

Affiliation Address: P.O. Box 52085, Attn: Environmental

Affiliation City: Phoenix Affiliation State: Affiliation Country:

United States Affiliation Zip: 85072

Affiliation Phone: (980) 875-1745,

Affiliation Type Desc: Facility Mailing Address

Direction Distance

Elevation Site Database(s) EPA ID Number

CIRCLE K STORES INC. SITE #2709471 (Continued)

S123076257

EDR ID Number

Entity Name: Mailing Address
Entity Title: Not reported

Affiliation Address: P.O. Box 52085, Attn: Environmental

Affiliation City: Phoenix
Affiliation State: AZ
Affiliation Country: Not reported
Affiliation Zip: 85072
Affiliation Phone:

Affiliation Type Desc: Property Owner

Entity Name: TSC, L.C. c/o Fritz Duda Co.

Entity Title: Not reported

Affiliation Address: 3425 Via Lido, Suite 250

Affiliation City: Newport Beach

Affiliation State: CA

Affiliation Country: United States
Affiliation Zip: 92663

Affiliation Phone: (951) 697-6644,

Affiliation Type Desc: UST Property Owner Name Entity Name: TSC, L.C. c/o Fritz Duda Co.

Entity Title: Not reported

Affiliation Address: 3425 Via Lido, Suite 250

Affiliation City: Newport Beach

Affiliation State: CA

Affiliation Country: United States
Affiliation Zip: 92663
Affiliation Phone: (951) 697-6644,

Affiliation Type Desc: CUPA District

Entity Name: Riverside Cnty Env Health

Entity Title: Not reported

Affiliation Address: 4065 County Circle Drive, Room 104

Affiliation City: Riverside
Affiliation State: CA
Affiliation Country: Not reported
Affiliation Zip: 92503

Affiliation Phone: (951) 358-5055,

Affiliation Type Desc:

Entity Name:

Entity Title:

Legal Owner

Circle K Stores Inc.

Not reported

Affiliation Address: P.O. Box 52085, Attn: Environmental

Affiliation City: Phoenix
Affiliation State: AZ

Affiliation Country: United States
Affiliation Zip: 85072

Affiliation Phone: (980) 875-1745,

Affiliation Type Desc: Identification Signer Entity Name: Robert Velasco **Entity Title:** Agent For Circle K Affiliation Address: Not reported Affiliation City: Not reported Affiliation State: Not reported Affiliation Country: Not reported Affiliation Zip: Not reported

Direction Distance

Elevation Site Database(s) EPA ID Number

CIRCLE K STORES INC. SITE #2709471 (Continued)

S123076257

EDR ID Number

Affiliation Phone:

Parent Corporation Affiliation Type Desc: Entity Name: Circle K Stores Inc. **Entity Title:** Not reported Affiliation Address: Not reported Affiliation City: Not reported Affiliation State: Not reported Affiliation Country: Not reported Affiliation Zip: Not reported

Affiliation Phone:

Affiliation Type Desc: **UST Permit Applicant** Entity Name: Robert Velasco Entity Title: Agent For Circle K Affiliation Address: Not reported Affiliation City: Not reported Affiliation State: Not reported Affiliation Country: Not reported Not reported Affiliation Zip: Affiliation Phone: (661) 250-9300,

Affiliation Type Desc: UST Tank Operator Entity Name: Circle K Stores Inc. Entity Title: Not reported

Affiliation Address: P.O. Box 52085, Attn: Environmental

Affiliation City: Phoenix
Affiliation State: AZ

Affiliation Country: United States
Affiliation Zip: 85072

Affiliation Phone: (980) 875-1745,

Name: SHERWIN-WILLIAMS #8215
Address: 12625 FREDERICK ST STE W1
City,State,Zip: MORENO VALLEY, CA 92553

Site ID: 445596 CERS ID: 10777474

CERS Description: Chemical Storage Facilities

Affiliation:

Affiliation Type Desc: CUPA District

Entity Name: Riverside Cnty Env Health

Entity Title: Not reported

Affiliation Address: 4065 County Circle Drive, Room 104

Affiliation City: Riverside
Affiliation State: CA

Affiliation Country: Not reported Affiliation Zip: 92503

Affiliation Phone: (951) 358-5055,

Affiliation Type Desc: Identification Signer
Entity Name: Yenny Khuu
Entity Title: EHS Manager
Affiliation Address: Not reported
Affiliation City: Not reported
Affiliation State: Not reported
Affiliation Country: Not reported

Direction Distance

Elevation Site Database(s) EPA ID Number

CIRCLE K STORES INC. SITE #2709471 (Continued)

S123076257

EDR ID Number

Affiliation Zip: Not reported

Affiliation Phone:

Affiliation Type Desc: Property Owner

Entity Name: Brixton Capital - Michelle Nguyen

Entity Title: Not reported
Affiliation Address: 120 S. Sierra Ave
Affiliation City: Solana Beach

Affiliation State: CA

Affiliation Country: United States
Affiliation Zip: 92075

Affiliation Phone: (858) 304-1214,

Affiliation Type Desc:

Entity Name:

Entity Title:

Affiliation Address:

Affiliation City:

Affiliation State:

Document Preparer

Yenny Khuu

Not reported

Not reported

Not reported

Not reported

Affiliation Country: Not reported Affiliation Zip: Not reported

Affiliation Phone: ,

Affiliation Type Desc: Environmental Contact

Entity Name: Yenny Khuu Entity Title: Not reported

Affiliation Address: 2100 W. Orangewood Ave Ste.100

Affiliation City: Orange
Affiliation State: CA
Affiliation Country: Not reported
Affiliation Zip: 92868

Affiliation Phone: ,

Affiliation Type Desc: Legal Owner

Entity Name: The Sherwin-Williams Co.

Entity Title: Not reported

Affiliation Address: 101 Prospect Ave NW, 1000 Midland Building

Affiliation City: Cleveland
Affiliation State: OH
Affiliation Country: United States
Affiliation Zip: 44115

Affiliation Phone: (216) 566-1710,

Affiliation Type Desc: Facility Mailing Address
Entity Name: Mailing Address
Entity Title: Not reported

Affiliation Address: 12625 Frederick St Ste W1

Affiliation City: Moreno Valley

Affiliation State: CA

Affiliation Country:

Affiliation Zip:

Affiliation Zip:

Affiliation Phone:

,

Affiliation Type Desc: Operator

Entity Name: The Sherwin-Williams Co.

Entity Title: Not reported Affiliation Address: Not reported

Direction Distance

EDR ID Number Elevation Site Database(s) **EPA ID Number**

CIRCLE K STORES INC. SITE #2709471 (Continued)

S123076257

1024837529

CAL000383045

Affiliation City: Not reported Affiliation State: Not reported Affiliation Country: Not reported Affiliation Zip: Not reported Affiliation Phone: (216) 566-1710,

Affiliation Type Desc: Parent Corporation Sherwin-Williams Company Entity Name:

Entity Title: Not reported Affiliation Address: Not reported Affiliation City: Not reported Affiliation State: Not reported Affiliation Country: Not reported Affiliation Zip: Not reported

Affiliation Phone:

TJ MAXX 1301 RCRA NonGen / NLR

J63 SW 12625 FREDERICK ST 1/8-1/4 **MORENO VALLEY, CA 92553**

0.236 mi.

1245 ft. Site 3 of 21 in cluster J

Relative: RCRA NonGen / NLR:

Date Form Received by Agency: Lower 20130301

TJ MAXX 1301 Handler Name: Actual:

Handler Address: 12625 FREDERICK ST 1623 ft. Handler City, State, Zip: MORENO VALLEY, CA 92553

> EPA ID: CAL000383045 Contact Name: PAUL KANGAS Contact Address: 770 COCHITUATE RD Contact City, State, Zip: FRAMINGHAM, MA 01701

Contact Telephone: 774-308-3651 774-308-3635 Contact Fax:

PAUL_KANGAS@TJX.COM Contact Email:

Contact Title: Not reported EPA Region: 09 Land Type: Not reported

Federal Waste Generator Description: Not a generator, verified

Not reported Non-Notifier: Biennial Report Cycle: Not reported Accessibility: Not reported Active Site Indicator: Handler Activities State District Owner: Not reported State District: Not reported

Mailing Address: 770 COCHITUATE RD Mailing City, State, Zip: FRAMINGHAM, MA 01701 TJ MAXX OF CA LLC Owner Name:

Owner Type: Other

Operator Name: PAUL KANGAS

Operator Type: Other Short-Term Generator Activity: No Importer Activity: No Mixed Waste Generator: No Transporter Activity: No Transfer Facility Activity: No Recycler Activity with Storage: No Small Quantity On-Site Burner Exemption: No

Direction Distance Elevation

ance EDR ID Number ation Site Database(s) EPA ID Number

TJ MAXX 1301 (Continued) 1024837529

 Smelting Melting and Refining Furnace Exemption:
 No

 Underground Injection Control:
 No

 Off-Site Waste Receipt:
 No

 Universal Waste Indicator:
 Yes

 Universal Waste Destination Facility:
 Yes

 Federal Universal Waste:
 No

Active Site Fed-Reg Treatment Storage and Disposal Facility:
Active Site Converter Treatment storage and Disposal Facility:
Active Site State-Reg Treatment Storage and Disposal Facility:

Not reported
Not reported

Active Site State-Reg Handler: ---

Federal Facility Indicator:

Hazardous Secondary Material Indicator:

Not reported
N

Sub-Part K Indicator: Not reported

Commercial TSD Indicator: No

Treatment Storage and Disposal Type: Not reported 2018 GPRA Permit Baseline: Not on the Baseline 2018 GPRA Renewals Baseline: Not on the Baseline Permit Renewals Workload Universe: Not reported Permit Workload Universe: Not reported Permit Progress Universe: Not reported Post-Closure Workload Universe: Not reported Closure Workload Universe: Not reported

202 GPRA Corrective Action Baseline:

Corrective Action Workload Universe:

Subject to Corrective Action Universe:

No
Non-TSDFs Where RCRA CA has Been Imposed Universe:

TSDFs Potentially Subject to CA Under 3004 (u)/(v) Universe:

No
TSDFs Only Subject to CA under Discretionary Auth Universe:

No

Corrective Action Priority Ranking: No NCAPS ranking

Environmental Control Indicator:

Institutional Control Indicator:

Human Exposure Controls Indicator:

Groundwater Controls Indicator:

N/A

Operating TSDF Universe:

Full Enforcement Universe:

Not reported
Not reported

Significant Non-Complier Universe: No Unaddressed Significant Non-Complier Universe: No Addressed Significant Non-Complier Universe: No Significant Non-Complier With a Compliance Schedule Universe: No

Financial Assurance Required: Not reported Handler Date of Last Change: 20180906 Recognized Trader-Importer: No Recognized Trader-Exporter: No Importer of Spent Lead Acid Batteries: No Exporter of Spent Lead Acid Batteries: No Recycler Activity Without Storage: No Manifest Broker: No

No

Handler - Owner Operator:

Sub-Part P Indicator:

Owner/Operator Indicator: Owner

Owner/Operator Name: TJ MAXX OF CA LLC

Legal Status: Other
Date Became Current: Not reported
Date Ended Current: Not reported

Owner/Operator Address: 770 COCHITUATE RD

Distance

Elevation Site Database(s) EPA ID Number

TJ MAXX 1301 (Continued) 1024837529

Owner/Operator City, State, Zip: FRAMINGHAM, MA 01701

Owner/Operator Telephone: 774-308-3651
Owner/Operator Telephone Ext: Not reported
Owner/Operator Fax: Not reported
Owner/Operator Email: Not reported

Owner/Operator Indicator: Operator
Owner/Operator Name: PAUL KANGAS

Legal Status:OtherDate Became Current:Not reportedDate Ended Current:Not reported

Owner/Operator Address: 770 COCHITUATE RD
Owner/Operator City,State,Zip: FRAMINGHAM, MA 01701

Owner/Operator Telephone: 774-308-3651
Owner/Operator Telephone Ext: Not reported
Owner/Operator Fax: Not reported
Owner/Operator Email: Not reported

Historic Generators:

Receive Date: 20130301

Handler Name: TJ MAXX 1301

Federal Waste Generator Description: Not a generator, verified

State District Owner: Not reported

Large Quantity Handler of Universal Waste:

Recognized Trader Importer:

No
Recognized Trader Exporter:

No
Spent Lead Acid Battery Importer:

No
Spent Lead Acid Battery Exporter:

No
Current Record:

Yes

Non Storage Recycler Activity:

Electronic Manifest Broker:

Not reported

Not reported

List of NAICS Codes and Descriptions:

NAICS Code: 44814

NAICS Description: FAMILY CLOTHING STORES

Facility Has Received Notices of Violations:

Violations: No Violations Found

Evaluation Action Summary:

Evaluations: No Evaluations Found

J64 DOLLAR TREE #04073 RCRA NonGen / NLR 1024836620

SW 12625 FREDERICK ST STE D2 1/8-1/4 MORENO VALLEY, CA 92553

0.236 mi.

1245 ft. Site 4 of 21 in cluster J
Relative: RCRA NonGen / NLR:

Lower Date Form Received by Agency: 20121205

Actual: Handler Name: DOLLAR TREE #04073

1623 ft.Handler Address:12625 FREDERICK ST STE D2Handler City, State, Zip:MORENO VALLEY, CA 92553-5236

EPA ID: CAL000380713
Contact Name: ANGELA JONES

CAL000380713

EDR ID Number

MAP FINDINGS Map ID Direction

EDR ID Number Distance Elevation Site **EPA ID Number** Database(s)

DOLLAR TREE #04073 (Continued)

1024836620

Contact Address: 500 VOLVO PKWY

Contact City, State, Zip: CHESAPEAKE, VA 23320-1604

757-321-5761 Contact Telephone: Contact Fax: 757-321-5160

Contact Email: AJONES@DOLLARTREE.COM

Contact Title: Not reported EPA Region: 09

Land Type: Not reported

Federal Waste Generator Description:

Not a generator, verified Non-Notifier: Not reported

Biennial Report Cycle: Not reported Accessibility: Not reported Active Site Indicator: Handler Activities State District Owner: Not reported State District: Not reported Mailing Address: 500 VOLVO PKWY

Mailing City, State, Zip: CHESAPEAKE, VA 23320-1604 Owner Name: DOLLAR TREE STORES, INC.

Owner Type: Other

ANGELA JONES Operator Name:

Operator Type: Other Short-Term Generator Activity: No Importer Activity: No Mixed Waste Generator: No Transporter Activity: No Transfer Facility Activity: Nο Recycler Activity with Storage: Nο Small Quantity On-Site Burner Exemption: No Smelting Melting and Refining Furnace Exemption: No **Underground Injection Control:** No Off-Site Waste Receipt: Nο Universal Waste Indicator: Yes Universal Waste Destination Facility: Yes Federal Universal Waste:

Active Site Fed-Reg Treatment Storage and Disposal Facility: Not reported Active Site Converter Treatment storage and Disposal Facility: Not reported Active Site State-Reg Treatment Storage and Disposal Facility: Not reported

Active Site State-Reg Handler:

Federal Facility Indicator: Not reported Hazardous Secondary Material Indicator: Ν

Sub-Part K Indicator: Not reported

Commercial TSD Indicator: No

Treatment Storage and Disposal Type: Not reported 2018 GPRA Permit Baseline: Not on the Baseline 2018 GPRA Renewals Baseline: Not on the Baseline

Permit Renewals Workload Universe: Not reported Permit Workload Universe: Not reported Permit Progress Universe: Not reported Post-Closure Workload Universe: Not reported Closure Workload Universe: Not reported

202 GPRA Corrective Action Baseline: No Corrective Action Workload Universe: No Subject to Corrective Action Universe: No Non-TSDFs Where RCRA CA has Been Imposed Universe: No TSDFs Potentially Subject to CA Under 3004 (u)/(v) Universe: No TSDFs Only Subject to CA under Discretionary Auth Universe: No

Corrective Action Priority Ranking: No NCAPS ranking

Direction Distance Elevation

on Site Database(s) EPA ID Number

DOLLAR TREE #04073 (Continued)

1024836620

EDR ID Number

Environmental Control Indicator:

Institutional Control Indicator:

Human Exposure Controls Indicator:

N/A

Groundwater Controls Indicator:

N/A

Operating TSDE Universe:

Not rer

Operating TSDF Universe: Not reported Full Enforcement Universe: Not reported

Significant Non-Complier Universe: No Unaddressed Significant Non-Complier Universe: No Addressed Significant Non-Complier Universe: No Significant Non-Complier With a Compliance Schedule Universe: No

Financial Assurance Required: Not reported Handler Date of Last Change: 20180906 Recognized Trader-Importer: No Recognized Trader-Exporter: No Importer of Spent Lead Acid Batteries: No Exporter of Spent Lead Acid Batteries: No Recycler Activity Without Storage: Nο Manifest Broker: No Sub-Part P Indicator: No

Handler - Owner Operator:

Owner/Operator Indicator: Operator

Owner/Operator Name: ANGELA JONES

 Legal Status:
 Other

 Date Became Current:
 Not reported

 Date Ended Current:
 Not reported

 Owner/Operator Address:
 500 VOLVO PKWY

Owner/Operator City,State,Zip: CHESAPEAKE, VA 23320-1604

Owner/Operator Telephone: 757-321-5761
Owner/Operator Telephone Ext: Not reported
Owner/Operator Fax: Not reported
Owner/Operator Email: Not reported

Owner/Operator Indicator: Owner

Owner/Operator Name: DOLLAR TREE STORES, INC.

 Legal Status:
 Other

 Date Became Current:
 Not reported

 Date Ended Current:
 Not reported

 Owner/Operator Address:
 500 VOLVO PKWY

Owner/Operator City, State, Zip: CHESAPEAKE, VA 23320-1604

Owner/Operator Telephone: 757-321-5000
Owner/Operator Telephone Ext: Not reported
Owner/Operator Fax: Not reported
Owner/Operator Email: Not reported

Historic Generators:

Receive Date: 20121205

Handler Name: DOLLAR TREE #04073

Federal Waste Generator Description: Not a generator, verified

State District Owner: Not reported

Large Quantity Handler of Universal Waste:

Recognized Trader Importer:

No
Recognized Trader Exporter:

No
Spent Lead Acid Battery Importer:

No
Spent Lead Acid Battery Exporter:

No

Direction Distance

EDR ID Number Elevation Site Database(s) **EPA ID Number**

DOLLAR TREE #04073 (Continued) 1024836620

Current Record: Yes Not reported Non Storage Recycler Activity: Electronic Manifest Broker: Not reported

List of NAICS Codes and Descriptions:

NAICS Code: 45299

NAICS Description: ALL OTHER GENERAL MERCHANDISE STORES

Facility Has Received Notices of Violations:

No Violations Found Violations:

Evaluation Action Summary:

Evaluations: No Evaluations Found

J65 BURLINGTON STORE #761 RCRA NonGen / NLR 1024847981 SW 12625 FREDERICK ST STE A CAL000403256

1/8-1/4 **MORENO VALLEY, CA 92553**

0.236 mi.

1245 ft. Site 5 of 21 in cluster J Relative: RCRA NonGen / NLR:

Lower Date Form Received by Agency: 20141224

Handler Name: **BURLINGTON STORE #761** Actual:

Handler Address: 12625 FREDERICK ST STE A 1623 ft. Handler City, State, Zip: MORENO VALLEY, CA 92553

> EPA ID: CAL000403256 Contact Name: NANCY DENNION Contact Address: 1830 ROUTE 130N

Contact City, State, Zip: **BURLINGTON, NJ 08016-3017**

Contact Telephone: 609-387-7800 Contact Fax: Not reported

Contact Email: NANCY.DENNION@COAT.COM

Contact Title: Not reported

EPA Region: 09

Land Type: Not reported

Not a generator, verified Federal Waste Generator Description:

Non-Notifier: Not reported Biennial Report Cycle: Not reported Accessibility: Not reported Active Site Indicator: Handler Activities State District Owner: Not reported State District: Not reported Mailing Address: 1830 ROUTE 130 N

Mailing City, State, Zip: BURLINGTON ', NJ 08016-0000 Owner Name: **BURLINGTON COAT FACTORY**

Owner Type: Other

Operator Name: NANCY DENNION

Operator Type: Other Short-Term Generator Activity: No Importer Activity: No Mixed Waste Generator: No Transporter Activity: No Transfer Facility Activity: No Recycler Activity with Storage: No Small Quantity On-Site Burner Exemption: No

Distance
Elevation Site

Site Database(s) EPA ID Number

BURLINGTON STORE #761 (Continued)

1024847981

EDR ID Number

Smelting Melting and Refining Furnace Exemption:

Underground Injection Control:

No
Off-Site Waste Receipt:

Universal Waste Indicator:

Universal Waste Destination Facility:

Yes
Federal Universal Waste:

No

Active Site Fed-Reg Treatment Storage and Disposal Facility:
Active Site Converter Treatment storage and Disposal Facility:
Active Site State-Reg Treatment Storage and Disposal Facility:

Not reported
Not reported

Active Site State-Reg Handler: ---

Federal Facility Indicator: Not reported

Hazardous Secondary Material Indicator: N

Sub-Part K Indicator: Not reported

Commercial TSD Indicator: No
Treatment Storage and Disposal Type: Not reported

2018 GPRA Permit Baseline:

2018 GPRA Renewals Baseline:

Permit Renewals Workload Universe:

Permit Workload Universe:

Permit Progress Universe:

Post-Closure Workload Universe:

Closure Workload Universe:

Not reported

202 GPRA Corrective Action Baseline:

Corrective Action Workload Universe:

Subject to Corrective Action Universe:

No
Non-TSDFs Where RCRA CA has Been Imposed Universe:

TSDFs Potentially Subject to CA Under 3004 (u)/(v) Universe:

TSDFs Only Subject to CA under Discretionary Auth Universe:

No

Corrective Action Priority Ranking:

No NCAPS ranking

Environmental Control Indicator: No
Institutional Control Indicator: No
Human Exposure Controls Indicator: N/A
Groundwater Controls Indicator: N/A

Operating TSDF Universe: Not reported Full Enforcement Universe: Not reported

Significant Non-Complier Universe: No Unaddressed Significant Non-Complier Universe: No Addressed Significant Non-Complier Universe: No Significant Non-Complier With a Compliance Schedule Universe: No

Financial Assurance Required: Not reported Handler Date of Last Change: 20180906 Recognized Trader-Importer: No Recognized Trader-Exporter: No Importer of Spent Lead Acid Batteries: No Exporter of Spent Lead Acid Batteries: No Recycler Activity Without Storage: No Manifest Broker: No Sub-Part P Indicator: No

Handler - Owner Operator:

Owner/Operator Indicator: Operator

Owner/Operator Name: NANCY DENNION

Legal Status:OtherDate Became Current:Not reportedDate Ended Current:Not reportedOwner/Operator Address:1830 ROUTE 130N

Direction Distance

Elevation Site Database(s) EPA ID Number

BURLINGTON STORE #761 (Continued)

1024847981

EDR ID Number

Owner/Operator City, State, Zip: BURLINGTON, NJ 08016-3017

Owner/Operator Telephone: 609-387-7800
Owner/Operator Telephone Ext: Not reported
Owner/Operator Fax: Not reported
Owner/Operator Email: Not reported

Owner/Operator Indicator: Owner

Owner/Operator Name: BURLINGTON COAT FACTORY

Legal Status: Other
Date Became Current: Not reported
Date Ended Current: Not reported
Owner/Operator Address: 1830 ROUTE 130 N

Owner/Operator City, State, Zip: BURLINGTON, NJ 08016-3017

Owner/Operator Telephone: 609-387-7800
Owner/Operator Telephone Ext: Not reported
Owner/Operator Fax: Not reported
Owner/Operator Email: Not reported

Historic Generators:

Receive Date: 20141224

Handler Name: BURLINGTON STORE # 761

Federal Waste Generator Description: Not a generator, verified

State District Owner: Not reported

Large Quantity Handler of Universal Waste:

Recognized Trader Importer:

No
Recognized Trader Exporter:

No
Spent Lead Acid Battery Importer:

No
Spent Lead Acid Battery Exporter:

No
Current Record:

No

Non Storage Recycler Activity: Not reported Electronic Manifest Broker: Not reported

List of NAICS Codes and Descriptions:

NAICS Code: 45211

NAICS Description: DEPARTMENT STORES

Facility Has Received Notices of Violations:

Violations: No Violations Found

Evaluation Action Summary:

Evaluations: No Evaluations Found

 J66
 MOBIL
 SWEEPS UST
 U002095543

 SW
 12625 FREDERICK ST
 CA FID UST
 N/A

1/8-1/4 MORENO VALLEY, CA 92553

0.236 mi.

1245 ft. Site 6 of 21 in cluster J

Relative: SWEEPS UST:

Lower Name: MOBIL

Actual: Address: 12625 FREDERICK ST 1623 ft. City: MORENO VALLEY

Status: Active Comp Number: 1881 Number: 1

EMI

Direction Distance

Elevation Site Database(s) EPA ID Number

MOBIL (Continued) U002095543

Board Of Equalization: Not reported Referral Date: 02-27-92 Action Date: 02-27-92 Created Date: 02-27-92

Owner Tank Id: 1

SWRCB Tank ld: 33-000-001881-000001

 Tank Status:
 A

 Capacity:
 10000

 Active Date:
 02-27-92

 Tank Use:
 M.V. FUEL

STG: P

Content: REG UNLEADED

Number Of Tanks: 4

Name: MOBIL

Address: 12625 FREDERICK ST City: MORENO VALLEY

Status: Active Comp Number: 1881 Number: 1

Board Of Equalization: Not reported Referral Date: 02-27-92 Action Date: 02-27-92 Created Date: 02-27-92

Owner Tank Id: 2

SWRCB Tank ld: 33-000-001881-000002

 Tank Status:
 A

 Capacity:
 10000

 Active Date:
 02-27-92

 Tank Use:
 M.V. FUEL

STG: P

Content: REG UNLEADED Number Of Tanks: Not reported

Name: MOBIL

Address: 12625 FREDERICK ST City: MORENO VALLEY

Status: Active Comp Number: 1881 Number: 1

Board Of Equalization: Not reported Referral Date: 02-27-92 Action Date: 02-27-92 Created Date: 02-27-92

Owner Tank Id: 3

SWRCB Tank ld: 33-000-001881-000003

Tank Status:

Capacity: 10000
Active Date: 02-27-92
Tank Use: M.V. FUEL

STG: P

Content: REG UNLEADED Number Of Tanks: Not reported

Name: MOBIL

Address: 12625 FREDERICK ST City: MORENO VALLEY **EDR ID Number**

Direction Distance

Elevation Site Database(s) EPA ID Number

MOBIL (Continued) U002095543

Status: Active
Comp Number: 1881
Number: 1

Board Of Equalization: Not reported Referral Date: 02-27-92 Action Date: 02-27-92 Created Date: 02-27-92

Owner Tank Id: 4

SWRCB Tank Id: 33-000-001881-000004

Tank Status: A
Capacity: 10000
Active Date: 02-27-92
Tank Use: M.V. FUEL
STG: P
Content: LEADED
Number Of Tanks: Not reported

CA FID UST:

Facility ID: 33004346 UTNKA Regulated By: Regulated ID: Not reported Not reported Cortese Code: SIC Code: Not reported Facility Phone: 7146976644 Not reported Mail To: Mailing Address: 3225 GALLOWS RD

Mailing Address 2: Not reported

Mailing City,St,Zip: MORENO VALLEY 92553

Contact: Not reported
Contact Phone: Not reported
DUNs Number: Not reported
NPDES Number: Not reported
EPA ID: Not reported
Comments: Not reported
Status: Active

EMI:

Name: MERVYN'S

Address: 12625 FREDERICK ST
City, State, Zip: MORENO VALLEY, CA 92553

 Year:
 1990

 County Code:
 33

 Air Basin:
 SC

 Facility ID:
 65150

 Air District Name:
 SC

 SIC Code:
 5311

Air District Name: SOUTH COAST AQMD

Community Health Air Pollution Info System: Not reported Consolidated Emission Reporting Rule: Not reported

Total Organic Hydrocarbon Gases Tons/Yr: 0
Reactive Organic Gases Tons/Yr: 0
Carbon Monoxide Emissions Tons/Yr: 0
NOX - Oxides of Nitrogen Tons/Yr: 1
SOX - Oxides of Sulphur Tons/Yr: 0
Particulate Matter Tons/Yr: 0
Part. Matter 10 Micrometers and Smllr Tons/Yr:0

EDR ID Number

Direction Distance

Distance EDR ID Number

Elevation Site EDA ID Number

J67 CIRCLE K STORES INC. SITE #2709471 UST U004354520
SW 12625 FREDERICK ST STE Q N/A

SW 12625 FREDERICK ST STE Q 1/8-1/4 MORENO VALLEY, CA 92553

0.236 mi.

1245 ft. Site 7 of 21 in cluster J

Relative: UST:

Lower Name: CIRCLE K STORES INC. SITE #2709471

Actual: Address: 12625 FREDERICK ST STE Q 1623 ft. City,State,Zip: MORENO VALLEY, CA 92553

Facility ID: FA0036725

Permitting Agency: Riverside County Department of Environmental Health

CERSID: 10175791 Latitude: 33.93702 Longitude: -117.26346

J68 TOWNGATE CLEANERS, YOUNG JIN HONG, DBA DRYCLEANERS \$106841279

SW 12625 FREDERICK ST #I-6 EMI N/A

1/8-1/4 MORENO VALLEY, CA 92553

0.236 mi.

1245 ft. Site 8 of 21 in cluster J

Relative: DRYCLEAN SOUTH COAST:

Lower Name: TOWNGATE CLEANERS, YOUNG JIN HONG, DBA

 Actual:
 Address:
 12625 FREDERICK ST #I-6

 1623 ft.
 City,State,Zip:
 MORENO VALLEY, CA 92553

Facility ID: 110336
Application Number: 321136
Permit Number: F3621
Status: S

Representative Name: YOUNG JIN HONG
Representative Telephone: 951 6569780
Permit Status: INACTIVE
BCAT Number: 000601

BCAT Description: DRY CLEANING, DRY-TO-DRY NON-VENT, PERC

CCAT Number: Not reported **CCAT** Description: Not reported **UTM East:** 475.82699585 UTM North: 3755.1708984 Application Date: 10/18/1996 PO Issue Date: 10/30/1996 NAICS Code: Not reported SIC Code: 7216

Name: TOWNGATE CLEANERS, YOUNG JIN HONG, DBA

Address: 12625 FREDERICK ST #I-6 City,State,Zip: MORENO VALLEY, CA 92553

Facility ID: 110336
Application Number: 401845
Permit Number: F52411
Status: S

Representative Name: YOUNG JIN HONG
Representative Telephone: 951 6569780
Permit Status: INACTIVE
BCAT Number: 000603

BCAT Description: DRY CLEANING, DRY-TO-DRY NV, W/ SIC, PERC

CCAT Number: 04

CCAT Description: VAPOR RECOVERY UNIT COMPRESS & CONDENSE

 UTM East:
 475.82699585

 UTM North:
 3755.1708984

Direction Distance

Elevation Site Database(s) EPA ID Number

TOWNGATE CLEANERS, YOUNG JIN HONG, DBA (Continued)

S106841279

EDR ID Number

Application Date: 05/24/2002
PO Issue Date: 05/30/2002
NAICS Code: Not reported
SIC Code: 7216

Name: TOWNGATE CLEANERS, YOUNG JIN HONG, DBA

Address: 12625 FREDERICK ST #I-6 City,State,Zip: MORENO VALLEY, CA 92553

 Facility ID:
 110336

 Application Number:
 445227

 Permit Number:
 F77121

 Status:
 S

Representative Name: YOUNG JIN HONG
Representative Telephone: 951 6569780
Permit Status: INACTIVE
BCAT Number: 000234

BCAT Description: DRY CLEANING EQUIP PERCHLOROETHYLENE

CCAT Number: Not reported **CCAT Description:** Not reported 475.82699585 UTM East: UTM North: 3755.1708984 Application Date: 06/21/2005 PO Issue Date: 08/03/2005 NAICS Code: Not reported SIC Code: 7216

EMI:

Name: TOWNGATE CLEANERS, YOUNG JIN HONG, DBA

Address: 12625 FREDERICK ST #I-6
City,State,Zip: MORENO VALLEY, CA 92553

 Year:
 2002

 County Code:
 33

 Air Basin:
 SC

 Facility ID:
 110336

 Air District Name:
 SC

 SIC Code:
 7216

Air District Name: SOUTH COAST AQMD

Community Health Air Pollution Info System: Not reported Consolidated Emission Reporting Rule: Not reported

Total Organic Hydrocarbon Gases Tons/Yr: 0
Reactive Organic Gases Tons/Yr: 0
Carbon Monoxide Emissions Tons/Yr: 0
NOX - Oxides of Nitrogen Tons/Yr: 0
SOX - Oxides of Sulphur Tons/Yr: 0
Particulate Matter Tons/Yr: 0
Part. Matter 10 Micrometers and Smllr Tons/Yr:0

Name: TOWNGATE CLEANERS, YOUNG JIN HONG, DBA

Address: 12625 FREDERICK ST #I-6
City,State,Zip: MORENO VALLEY, CA 92553

 Year:
 2003

 County Code:
 33

 Air Basin:
 SC

 Facility ID:
 110336

 Air District Name:
 SC

 SIC Code:
 7216

Air District Name: SOUTH COAST AQMD

Direction Distance

EDR ID Number Elevation Site Database(s) **EPA ID Number**

TOWNGATE CLEANERS, YOUNG JIN HONG, DBA (Continued)

S106841279

Community Health Air Pollution Info System: Not reported Consolidated Emission Reporting Rule: Not reported

Total Organic Hydrocarbon Gases Tons/Yr: 0 Reactive Organic Gases Tons/Yr: 0 Carbon Monoxide Emissions Tons/Yr: 0 NOX - Oxides of Nitrogen Tons/Yr: 0 SOX - Oxides of Sulphur Tons/Yr: 0 Particulate Matter Tons/Yr: 0 Part. Matter 10 Micrometers and Smllr Tons/Yr:0

TOWNGATE CLEANERS, YOUNG JIN HONG, DBA Name:

Address: 12625 FREDERICK ST #I-6 MORENO VALLEY, CA 92553 City, State, Zip:

Year: County Code: 33 Air Basin: SC Facility ID: 110336 Air District Name: SC SIC Code: 7216

SOUTH COAST AQMD Air District Name:

Community Health Air Pollution Info System: Not reported Consolidated Emission Reporting Rule: Not reported Total Organic Hydrocarbon Gases Tons/Yr: 0.00369 Reactive Organic Gases Tons/Yr: 0.0238 Carbon Monoxide Emissions Tons/Yr: NOX - Oxides of Nitrogen Tons/Yr: 0.0283 SOX - Oxides of Sulphur Tons/Yr: 0.00017 Particulate Matter Tons/Yr: 0.00215

Part. Matter 10 Micrometers and Smllr Tons/Yr:0

J69 CIRCLE K STORE #2709471 **RCRA NonGen / NLR** 1024831873 CAL000369447

SW 12625 FREDERICK ST STE Q 1/8-1/4 **MORENO VALLEY, CA 92553**

0.236 mi.

1245 ft. Site 9 of 21 in cluster J Relative: RCRA NonGen / NLR:

Lower Date Form Received by Agency: 20111201

CIRCLE K STORE #2709471 Handler Name: Actual:

12625 FREDERICK ST STE Q Handler Address: 1623 ft. Handler City, State, Zip: MORENO VALLEY, CA 92553

EPA ID: CAL000369447 Contact Name: KRISTI HODGE

Contact Address: 255 E. RINCON ST. SUITE 100

Contact City, State, Zip: CORONA, CA 92879 Contact Telephone: 951-270-5153 Contact Fax: 951-270-5116

Contact Email: KHODGE@CIRCLEK.COM

Contact Title: Not reported EPA Region: 09

Land Type:

Not reported Federal Waste Generator Description: Not a generator, verified

Not reported Non-Notifier: Biennial Report Cycle: Not reported Accessibility: Not reported Handler Activities Active Site Indicator: State District Owner: Not reported State District: Not reported

Map ID MAP FINDINGS
Direction

Distance Elevation Site EDR ID Number

Database(s) EPA ID Number

CIRCLE K STORE #2709471 (Continued)

1024831873

Mailing Address:255 E RINCON ST STE 100Mailing City,State,Zip:CORONA, CA 92879-0000Owner Name:CIRCLE K STORES INC

Owner Type: Other

Operator Name: KRISTI HODGE

Operator Type: Other Short-Term Generator Activity: No Importer Activity: No Mixed Waste Generator: No Transporter Activity: No Transfer Facility Activity: Nο Recycler Activity with Storage: No Small Quantity On-Site Burner Exemption: No Smelting Melting and Refining Furnace Exemption: No **Underground Injection Control:** No Off-Site Waste Receipt: No Universal Waste Indicator: Yes Universal Waste Destination Facility: Yes Federal Universal Waste: No

Active Site Fed-Reg Treatment Storage and Disposal Facility:
Active Site Converter Treatment storage and Disposal Facility:
Active Site State-Reg Treatment Storage and Disposal Facility:
Not reported
Not reported

Active Site State-Reg Handler:

Federal Facility Indicator: Not reported

Hazardous Secondary Material Indicator: N

Sub-Part K Indicator: Not reported

Commercial TSD Indicator: No

Treatment Storage and Disposal Type: Not reported 2018 GPRA Permit Baseline: Not on the Baseline 2018 GPRA Renewals Baseline: Not on the Baseline Permit Renewals Workload Universe: Not reported Permit Workload Universe: Not reported Permit Progress Universe: Not reported Post-Closure Workload Universe: Not reported Closure Workload Universe: Not reported

202 GPRA Corrective Action Baseline:

Corrective Action Workload Universe:

No Subject to Corrective Action Universe:

No Non-TSDFs Where RCRA CA has Been Imposed Universe:

TSDFs Potentially Subject to CA Under 3004 (u)/(v) Universe:

TSDFs Only Subject to CA under Discretionary Auth Universe:

No

Corrective Action Priority Ranking: No NCAPS ranking

Environmental Control Indicator:

Institutional Control Indicator:

No
Human Exposure Controls Indicator:

N/A
Groundwater Controls Indicator:

N/A

Operating TSDF Universe: Not reported Full Enforcement Universe: Not reported

Significant Non-Complier Universe:
Unaddressed Significant Non-Complier Universe:
No Addressed Significant Non-Complier Universe:
No Significant Non-Complier With a Compliance Schedule Universe:
No

Financial Assurance Required:

Handler Date of Last Change:

Not reported
20180906

Recognized Trader-Importer:NoRecognized Trader-Exporter:NoImporter of Spent Lead Acid Batteries:No

Distance Elevation Site

Elevation Site Database(s) EPA ID Number

CIRCLE K STORE #2709471 (Continued)

1024831873

EDR ID Number

Exporter of Spent Lead Acid Batteries:

Recycler Activity Without Storage:

No
Manifest Broker:

No
Sub-Part P Indicator:

No

Handler - Owner Operator:

Owner/Operator Indicator: Owner

Owner/Operator Name: CIRCLE K STORES INC

Legal Status: Other

Date Became Current:

Date Ended Current:

Not reported

Not reported

Owner/Operator Address: 255 E RINCON ST STE 100 Owner/Operator City, State, Zip: CORONA, CA 92879-0000

Owner/Operator Telephone: 951-270-5153
Owner/Operator Telephone Ext: Not reported
Owner/Operator Fax: Not reported
Owner/Operator Email: Not reported

Owner/Operator Indicator: Operator
Owner/Operator Name: KRISTI HODGE

Legal Status: Other
Date Became Current: Not reported
Date Ended Current: Not reported

Owner/Operator Address: 255 E. RINCON ST. SUITE 100

Owner/Operator City,State,Zip:
Owner/Operator Telephone:
Owner/Operator Telephone Ext:
Owner/Operator Fax:
Owner/Operator Fax:
Owner/Operator Email:
Owner/Operator Email:
CORONA, CA 92879
OS17-270-5153
Not reported
Not reported
Not reported

Historic Generators:

Receive Date: 20111201

Handler Name: CIRCLE K STORE #2709471

Federal Waste Generator Description: Not a generator, verified

State District Owner: Not reported

Large Quantity Handler of Universal Waste:

Recognized Trader Importer:

Recognized Trader Exporter:

No
Spent Lead Acid Battery Importer:

No
Spent Lead Acid Battery Exporter:

No
Current Record:

No
Storage Recycler Activity:

Not re

Non Storage Recycler Activity: Not reported Electronic Manifest Broker: Not reported

List of NAICS Codes and Descriptions:

NAICS Code: 44719

NAICS Description: OTHER GASOLINE STATIONS

Facility Has Received Notices of Violations:

Violations: No Violations Found

Evaluation Action Summary:

Evaluations: No Evaluations Found

Direction Distance

EDR ID Number Elevation Site Database(s) **EPA ID Number**

J70 DRY CLEAN U.S.A. **DRYCLEANERS** S106830257 SW N/A

12625 FREDERICK ST #1-6 **EMI**

1/8-1/4 **MORENO VALLEY, CA 92388**

0.236 mi.

1245 ft. Site 10 of 21 in cluster J

Relative: DRYCLEAN SOUTH COAST: Lower DRY CLEAN U.S.A. Name:

12625 FREDERICK ST #1-6 Address: Actual: City,State,Zip: MORENO VALLEY, CA 92553 1623 ft.

Facility ID: 66163 Application Number: 183010 Permit Number: D06473 Status:

RHONDA MCMINN Representative Name: Representative Telephone: 714 6530433 Permit Status: **INACTIVE BCAT Number:** 000234

BCAT Description: DRY CLEANING EQUIP PERCHLOROETHYLENE

CCAT Number:

CCAT Description: VAPOR RECOVERY UNIT COMPRESS & CONDENSE

UTM East: UTM North:

Application Date: 01/27/1989 03/15/1989 PO Issue Date: NAICS Code: 812320 SIC Code: 7216

EMI:

Name: DRY CLEAN U.S.A.

Address: 12625 FREDERICK ST #1-6 City,State,Zip: MORENO VALLEY, CA 92388

1990 Year: County Code: 33 Air Basin: SC Facility ID: 66163 Air District Name: SC SIC Code: 7216

Air District Name: SOUTH COAST AQMD

Community Health Air Pollution Info System: Not reported Consolidated Emission Reporting Rule: Not reported

Total Organic Hydrocarbon Gases Tons/Yr: 2 Reactive Organic Gases Tons/Yr: 0 Carbon Monoxide Emissions Tons/Yr: 0 NOX - Oxides of Nitrogen Tons/Yr: 0 SOX - Oxides of Sulphur Tons/Yr: 0 Particulate Matter Tons/Yr: 0 Part. Matter 10 Micrometers and Smllr Tons/Yr:0

J71 **SHERWIN-WILLIAMS #8215** RCRA NonGen / NLR 1024870741 SW 12625 FREDRICK ST STW1 CAL000439382

1/8-1/4 **MORENO VALLEY, CA 92553**

0.236 mi.

1245 ft. Site 11 of 21 in cluster J Relative: RCRA NonGen / NLR:

Lower Date Form Received by Agency: 20180925

Handler Name: SHERWIN-WILLIAMS #8215 Actual:

Handler Address: 12625 FREDRICK ST STW1 1623 ft.

Distance

Elevation Site Database(s) EPA ID Number

SHERWIN-WILLIAMS #8215 (Continued)

1024870741

EDR ID Number

Handler City, State, Zip: MORENO VALLEY, CA 92553

EPA ID: CAL000439382 Contact Name: YENNY KHUU

Contact Address: 2100 W ORANGEWOOD AVE STE 100

 Contact City, State, Zip:
 ORANGE, CA 92868

 Contact Telephone:
 714-474-7617

 Contact Fax:
 216-263-8432

Contact Email: YENNY.KHUU@SHERWIN-WILLIAMS CO

Contact Title: Not reported

EPA Region: 09

Land Type: Not reported

Federal Waste Generator Description: Not a generator, verified

Non-Notifier:

Not reported
Biennial Report Cycle:

Accessibility:

Active Site Indicator:

State District Owner:

State District:

Not reported

Not reported

Not reported

Not reported

Not reported

Mailing Address: 2100 W ORANGEWOOD AVE STE 100

Mailing City, State, Zip: ORANGE, CA 92868

Owner Name: THE SHERWIN-WILLIAMS CO

Owner Type: Other

Operator Name: YENNY KHUU

Operator Type: Other Short-Term Generator Activity: No Importer Activity: No Mixed Waste Generator: Nο Transporter Activity: No Transfer Facility Activity: No Recycler Activity with Storage: No Small Quantity On-Site Burner Exemption: Nο Smelting Melting and Refining Furnace Exemption: No

Underground Injection Control:

Off-Site Waste Receipt:

Universal Waste Indicator:

Universal Waste Destination Facility:

Federal Universal Waste:

No

Active Site Fed-Reg Treatment Storage and Disposal Facility:
Active Site Converter Treatment storage and Disposal Facility:
Active Site State-Reg Treatment Storage and Disposal Facility:
Not reported
Not reported

Active Site State-Reg Handler: ---

Federal Facility Indicator: Not reported

Hazardous Secondary Material Indicator: N

Sub-Part K Indicator: Not reported

Commercial TSD Indicator: No

Treatment Storage and Disposal Type: Not reported

2018 GPRA Permit Baseline:

2018 GPRA Renewals Baseline:

Permit Renewals Workload Universe:

Permit Workload Universe:

Permit Progress Universe:

Not on the Baseline

Not reported

Not reported

Not reported

Post-Closure Workload Universe:

Closure Workload Universe:

Not reported
Not reported
Not reported
Not reported
Not reported
No

Corrective Action Workload Universe:

Subject to Corrective Action Universe:

No
Non-TSDFs Where RCRA CA has Been Imposed Universe:

No

Distance

Elevation Site Database(s) EPA ID Number

SHERWIN-WILLIAMS #8215 (Continued)

1024870741

EDR ID Number

TSDFs Potentially Subject to CA Under 3004 (u)/(v) Universe: No TSDFs Only Subject to CA under Discretionary Auth Universe: No

Corrective Action Priority Ranking: No NCAPS ranking

Environmental Control Indicator:

Institutional Control Indicator:

Human Exposure Controls Indicator:

No
Groundwater Controls Indicator:

N/A

Operating TSDF Universe:

Full Enforcement Universe:

Not reported

Not reported

Significant Non-Complier Universe: No Unaddressed Significant Non-Complier Universe: No Addressed Significant Non-Complier Universe: No Significant Non-Complier With a Compliance Schedule Universe: No

Financial Assurance Required: Not reported Handler Date of Last Change: 20181001 Recognized Trader-Importer: No Recognized Trader-Exporter: No Importer of Spent Lead Acid Batteries: No Exporter of Spent Lead Acid Batteries: No Recycler Activity Without Storage: No Manifest Broker: No Sub-Part P Indicator: No

Handler - Owner Operator:

Owner/Operator Indicator: Owner

Owner/Operator Name: THE SHERWIN-WILLIAMS CO

Legal Status:OtherDate Became Current:Not reportedDate Ended Current:Not reported

Owner/Operator Address: 101 W PROSPECT AVE Owner/Operator City, State, Zip: CLEVELAND, OH 44115

Owner/Operator Telephone: 216-566-1710
Owner/Operator Telephone Ext: Not reported
Owner/Operator Fax: Not reported
Owner/Operator Email: Not reported

Owner/Operator Indicator:
Owner/Operator Name:

Legal Status:
Other
Date Became Current:
Not reported
Not reported
Not reported

Owner/Operator Address: 2100 W ORANGEWOOD AVE STE 100

Owner/Operator City, State, Zip:
Owner/Operator Telephone:
Owner/Operator Telephone Ext:
Owner/Operator Fax:
Owner/Operator Fax:
Owner/Operator Email:
Orange, CA 92868
Not reported
Not reported
Not reported

Historic Generators:

Receive Date: 20180925

Handler Name: SHERWIN-WILLIAMS #8215

Federal Waste Generator Description: Not a generator, verified

State District Owner: Not reported

Large Quantity Handler of Universal Waste: No Recognized Trader Importer: No

Direction Distance

EDR ID Number Elevation Site Database(s) **EPA ID Number**

SHERWIN-WILLIAMS #8215 (Continued) 1024870741

Recognized Trader Exporter: No Spent Lead Acid Battery Importer: No Spent Lead Acid Battery Exporter: No Current Record: Yes

Non Storage Recycler Activity: Not reported Electronic Manifest Broker: Not reported

List of NAICS Codes and Descriptions:

NAICS Code: 444190

NAICS Description: OTHER BUILDING MATERIAL DEALERS

Facility Has Received Notices of Violations:

Violations: No Violations Found

Evaluation Action Summary:

Evaluations: No Evaluations Found

U003790989 J72 CIRCLE K STORES, INC#2709471 UST SW 12625 FREDERICK ST STE Q N/A

MORENO VALLEY, CA 92553 1/8-1/4

0.236 mi.

1245 ft. Site 12 of 21 in cluster J Relative: RIVERSIDE CO. UST:

Lower Name: CIRCLE K STORES, INC#2709471 Address: 12625 FREDERICK ST STE Q Actual: City,State,Zip: MORENO VALLEY, CA 92553 1623 ft.

Region: RIVERSIDE

Total Tanks:

J73 **DOLLAR TREE #04073** CERS HAZ WASTE S118232872

SW 12625 FREDERICK ST STE D2 **HAZNET** N/A **MORENO VALLEY, CA 92553** 1/8-1/4 **CERS**

0.236 mi.

1245 ft. Site 13 of 21 in cluster J

Relative: **CERS HAZ WASTE:** Lower

Name: DOLLAR TREE #04073 12625 FREDERICK ST STE D2 Address: Actual: City, State, Zip: MORENO VALLEY, CA 92553 1623 ft.

Site ID: 112143 CERS ID: 10397944

CERS Description: Hazardous Waste Generator

HAZNET:

Name: DOLLAR TREE #04073 Address: 12625 FREDERICK ST STE D2

Address 2: Not reported

City, State, Zip: MORENO VALLEY, CA 233201604

ANGELA JONES Contact: Telephone: 7573215761 Mailing Name: Not reported Mailing Address: 500 VOLVO PKWY **HWTS**

Direction Distance Elevation

ance EDR ID Number vation Site Database(s) EPA ID Number

DOLLAR TREE #04073 (Continued)

S118232872

Year: 2019

 Gepaid:
 CAL000380713

 TSD EPA ID:
 CAD008364432

CA Waste Code: 214 - Unspecified solvent mixture

Disposal Method: H141 - Storage, Bulking, And/Or Transfer Off Site--No

Treatment/Reovery (H010-H129) Or (H131-H135)

Tons: 0.00100

Year: 2019

 Gepaid:
 CAL000380713

 TSD EPA ID:
 CAD008364432

CA Waste Code: 331 - Off-specification, aged or surplus organics
Disposal Method: H141 - Storage, Bulking, And/Or Transfer Off Site--No

Treatment/Reovery (H010-H129) Or (H131-H135)

Tons: 0.00050

Year: 2019

 Gepaid:
 CAL000380713

 TSD EPA ID:
 AZR000515924

CA Waste Code: 331 - Off-specification, aged or surplus organics
Disposal Method: H141 - Storage, Bulking, And/Or Transfer Off Site--No

Treatment/Reovery (H010-H129) Or (H131-H135)

Tons: 0.13350

Year: 2019

 Gepaid:
 CAL000380713

 TSD EPA ID:
 CAD008364432

CA Waste Code: 122 - Alkaline solution without metals pH >= 12.5
Disposal Method: H141 - Storage, Bulking, And/Or Transfer Off Site--No

Treatment/Reovery (H010-H129) Or (H131-H135)

Tons: 0.00200

Year: 2019

 Gepaid:
 CAL000380713

 TSD EPA ID:
 NVD980895338

CA Waste Code: 214 - Unspecified solvent mixture

Disposal Method: H141 - Storage, Bulking, And/Or Transfer Off Site--No

Treatment/Reovery (H010-H129) Or (H131-H135)

Tons: 0.00250

Year: 2019

 Gepaid:
 CAL000380713

 TSD EPA ID:
 NVD980895338

CA Waste Code: 331 - Off-specification, aged or surplus organics
Disposal Method: H141 - Storage, Bulking, And/Or Transfer Off Site--No

Treatment/Reovery (H010-H129) Or (H131-H135)

Tons: 0.00150

Year: 2018

 Gepaid:
 CAL000380713

 TSD EPA ID:
 CAD008364432

CA Waste Code: 122 - Alkaline solution without metals pH >= 12.5
Disposal Method: H141 - Storage, Bulking, And/Or Transfer Off Site--No

Treatment/Reovery (H010-H129) Or (H131-H135)

Tons: 0.01900

Year: 2018

Direction Distance

Elevation Site Database(s) EPA ID Number

DOLLAR TREE #04073 (Continued)

S118232872

EDR ID Number

 Gepaid:
 CAL000380713

 TSD EPA ID:
 NVD980895338

CA Waste Code: 331 - Off-specification, aged or surplus organics
Disposal Method: H141 - Storage, Bulking, And/Or Transfer Off Site--No

Treatment/Reovery (H010-H129) Or (H131-H135)

Tons: 0.01500

Year: 2018

 Gepaid:
 CAL000380713

 TSD EPA ID:
 NVD980895338

CA Waste Code: 214 - Unspecified solvent mixture

Disposal Method: H141 - Storage, Bulking, And/Or Transfer Off Site--No

Treatment/Reovery (H010-H129) Or (H131-H135)

Tons: 0.02000

Year: 2018

 Gepaid:
 CAL000380713

 TSD EPA ID:
 CAD008364432

CA Waste Code: 214 - Unspecified solvent mixture

Disposal Method: H141 - Storage, Bulking, And/Or Transfer Off Site--No

Treatment/Reovery (H010-H129) Or (H131-H135)

Tons: 0.00300

Click this hyperlink while viewing on your computer to access 23 additional CA HAZNET: record(s) in the EDR Site Report.

Additional Info:

Year: 2015

Gen EPA ID: CAL000380713

Shipment Date: 20151013

 Creation Date:
 12/18/2015 22:15:09

 Receipt Date:
 20151019

 Manifest ID:
 008563053FLE

 Trans EPA ID:
 MNS000110924

Trans Name: STERICYCLE SPECIALTY WASTE SOLUTIONS INC

Trans 2 EPA ID: CAD983649880

Trans 2 Name: PSC ENVIRONMENTAL SERVICES LP

TSDF EPA ID: CAD008364432
Trans Name: RHO CHEM LLC
TSDF Alt EPA ID: Not reported
TSDF Alt Name: Not reported

Waste Code Description: 214 - Unspecified solvent mixture

RCRA Code: D001

Meth Code: H141 - Storage, Bulking, And/Or Transfer Off Site--No

Treatment/Reovery (H010-H129) Or (H131-H135)

Quantity Tons: 0.007
Waste Quantity: 14
Quantity Unit: P

Additional Code 1: Not reported
Additional Code 2: Not reported
Additional Code 3: Not reported
Additional Code 4: Not reported
Additional Code 5: Not reported

Shipment Date: 20151013

Direction Distance

EDR ID Number Elevation Site Database(s) **EPA ID Number**

DOLLAR TREE #04073 (Continued)

S118232872

Creation Date: 12/18/2015 22:15:09 Receipt Date: 20151019 Manifest ID: 008563053FLE Trans EPA ID: MNS000110924

Trans Name: STERICYCLE SPECIALTY WASTE SOLUTIONS INC

Trans 2 EPA ID: CAD983649880

PSC ENVIRONMENTAL SERVICES LP Trans 2 Name:

TSDF EPA ID: CAD008364432 Trans Name: **RHO CHEM LLC** TSDF Alt EPA ID: Not reported TSDF Alt Name: Not reported

181 - Other inorganic solid waste Organics Waste Code Description:

RCRA Code: Not reported

Meth Code: H141 - Storage, Bulking, And/Or Transfer Off Site--No

Treatment/Reovery (H010-H129) Or (H131-H135)

Quantity Tons: 0.0225 Waste Quantity: 45 Quantity Unit:

Additional Code 1: Not reported Additional Code 2: Not reported Additional Code 3: Not reported Additional Code 4: Not reported Additional Code 5: Not reported

Shipment Date: 20151013

Creation Date: 12/18/2015 22:15:09 Receipt Date: 20151019

Manifest ID: 008563053FLE Trans EPA ID: MNS000110924

Trans Name: STERICYCLE SPECIALTY WASTE SOLUTIONS INC

CAD983649880 Trans 2 EPA ID:

PSC ENVIRONMENTAL SERVICES LP Trans 2 Name:

TSDF EPA ID: CAD008364432 Trans Name: **RHO CHEM LLC** TSDF Alt EPA ID: Not reported TSDF Alt Name: Not reported

122 - Alkaline solution without metals (pH > 12.5 Waste Code Description:

RCRA Code: D002

H141 - Storage, Bulking, And/Or Transfer Off Site--No Meth Code:

Treatment/Reovery (H010-H129) Or (H131-H135)

Quantity Tons: 0.06 Waste Quantity: 120 Quantity Unit:

Additional Code 1: Not reported Additional Code 2: Not reported Additional Code 3: Not reported Additional Code 4: Not reported Additional Code 5: Not reported

Shipment Date: 20151013

Creation Date: 12/18/2015 22:15:09 Receipt Date: 20151019 008563053FLE Manifest ID: Trans EPA ID: MNS000110924

Trans Name: STERICYCLE SPECIALTY WASTE SOLUTIONS INC

Trans 2 EPA ID: CAD983649880

Trans 2 Name: PSC ENVIRONMENTAL SERVICES LP

Direction Distance

EDR ID Number Elevation Site Database(s) **EPA ID Number**

DOLLAR TREE #04073 (Continued)

S118232872

TSDF EPA ID: CAD008364432 RHO CHEM LLC Trans Name: TSDF Alt EPA ID: Not reported TSDF Alt Name: Not reported

Waste Code Description: 214 - Unspecified solvent mixture

D035 RCRA Code:

Meth Code: H141 - Storage, Bulking, And/Or Transfer Off Site--No

Treatment/Reovery (H010-H129) Or (H131-H135)

Quantity Tons: 0.0045 Waste Quantity: Quantity Unit: Ρ Additional Code 1: D001 Additional Code 2: Not reported Additional Code 3: Not reported Additional Code 4: Not reported Additional Code 5: Not reported

Shipment Date: 20151013 Creation Date: Not reported Not reported Receipt Date: Manifest ID: 008563053FLE Trans EPA ID: MNS000110924

Trans Name: STERICYCLE SPECIALTY WASTE SOLUTIONS INC

Trans 2 EPA ID: CAD983649880

PSC ENVIRONMENTAL SERVICES LP Trans 2 Name:

TSDF EPA ID: CAD008364432 Trans Name: **RHO CHEM LLC** TSDF Alt EPA ID: Not reported TSDF Alt Name: Not reported

141 - Off-specification, aged, or surplus inorganics Waste Code Description:

RCRA Code: Not reported

Meth Code: H141 - Storage, Bulking, And/Or Transfer Off Site--No

Treatment/Reovery (H010-H129) Or (H131-H135)

Quantity Tons: 0.069 138 Waste Quantity: Quantity Unit:

Additional Code 1: Not reported Additional Code 2: Not reported Additional Code 3: Not reported Additional Code 4: Not reported Additional Code 5: Not reported

Shipment Date: 20150417

Creation Date: 8/21/2015 22:15:28 Receipt Date: 20150428 Manifest ID: 007239384FLE Trans EPA ID: MNS000110924

Trans Name: STERICYCLE SPECIALTY WASTE SOLUTIONS INC

Trans 2 EPA ID: CAD983649880

Trans 2 Name: PSC ENVIRONMENTAL SERVICES LP

TSDF EPA ID: CAD008364432 Trans Name: **RHO CHEM LLC** TSDF Alt EPA ID: Not reported TSDF Alt Name: Not reported

Waste Code Description: 122 - Alkaline solution without metals (pH > 12.5

RCRA Code:

Meth Code: H141 - Storage, Bulking, And/Or Transfer Off Site--No

Direction Distance

EDR ID Number Elevation Site Database(s) **EPA ID Number**

DOLLAR TREE #04073 (Continued)

S118232872

Treatment/Reovery (H010-H129) Or (H131-H135)

Quantity Tons: 0.0005 Waste Quantity: 1 Quantity Unit: Р

Additional Code 1: Not reported Additional Code 2: Not reported Not reported Additional Code 3: Additional Code 4: Not reported Additional Code 5: Not reported

Shipment Date: 20150417

Creation Date: 8/21/2015 22:15:28

Receipt Date: 20150428 Manifest ID: 007239384FLE Trans EPA ID: MNS000110924

Trans Name: STERICYCLE SPECIALTY WASTE SOLUTIONS INC

Trans 2 EPA ID: CAD983649880

PSC ENVIRONMENTAL SERVICES LP Trans 2 Name:

TSDF EPA ID: CAD008364432 **RHO CHEM LLC** Trans Name: TSDF Alt EPA ID: Not reported TSDF Alt Name: Not reported

214 - Unspecified solvent mixture Waste Code Description:

RCRA Code: D035

Meth Code: H141 - Storage, Bulking, And/Or Transfer Off Site--No

Treatment/Reovery (H010-H129) Or (H131-H135)

Quantity Tons: 0.0025 Waste Quantity: 5 Ρ Quantity Unit: Additional Code 1: D001 Additional Code 2: Not reported Additional Code 3: Not reported Additional Code 4: Not reported Additional Code 5: Not reported

20150417 Shipment Date:

8/21/2015 22:15:28 Creation Date:

Receipt Date: 20150428 007239384FLE Manifest ID: Trans EPA ID: MNS000110924

Trans Name: STERICYCLE SPECIALTY WASTE SOLUTIONS INC

Trans 2 EPA ID: CAD983649880

Trans 2 Name: PSC ENVIRONMENTAL SERVICES LP

TSDF EPA ID: CAD008364432 Trans Name: **RHO CHEM LLC** TSDF Alt EPA ID: Not reported TSDF Alt Name: Not reported

Waste Code Description: 214 - Unspecified solvent mixture

RCRA Code:

Meth Code: H141 - Storage, Bulking, And/Or Transfer Off Site--No Treatment/Reovery (H010-H129) Or (H131-H135)

Quantity Tons: 0.005 10 Waste Quantity: Quantity Unit:

Not reported Additional Code 1: Additional Code 2: Not reported Additional Code 3: Not reported

Direction Distance

EDR ID Number Elevation Site Database(s) **EPA ID Number**

DOLLAR TREE #04073 (Continued)

S118232872

Additional Code 4: Not reported Additional Code 5: Not reported

Shipment Date: 20150417

Creation Date: 8/21/2015 22:15:28

Receipt Date: 20150428 007239384FLE Manifest ID: Trans EPA ID: MNS000110924

Trans Name: STERICYCLE SPECIALTY WASTE SOLUTIONS INC

Trans 2 EPA ID: CAD983649880

Trans 2 Name: PSC ENVIRONMENTAL SERVICES LP

TSDF EPA ID: CAD008364432 **RHO CHEM LLC** Trans Name: TSDF Alt EPA ID: Not reported TSDF Alt Name: Not reported

141 - Off-specification, aged, or surplus inorganics Waste Code Description:

RCRA Code: Not reported

H141 - Storage, Bulking, And/Or Transfer Off Site--No Meth Code:

Treatment/Reovery (H010-H129) Or (H131-H135)

Quantity Tons: 0.126 Waste Quantity: 252 Quantity Unit: Ρ

Additional Code 1: Not reported Additional Code 2: Not reported Additional Code 3: Not reported Additional Code 4: Not reported Additional Code 5: Not reported

Shipment Date: 20150202

Creation Date: 5/27/2015 22:15:12

Receipt Date: 20150209 Manifest ID: 007331819FLE Trans EPA ID: MNS000110924

Trans Name: STERICYCLE SPECIALTY WASTE SOLUTIONS INC

Trans 2 EPA ID: CAD983649880

PSC ENVIRONMENTAL SERVICES LP Trans 2 Name:

TSDF EPA ID: CAD008364432 Trans Name: **RHO CHEM LLC** TSDF Alt EPA ID: Not reported TSDF Alt Name: Not reported

Waste Code Description: 214 - Unspecified solvent mixture

RCRA Code:

Meth Code: H141 - Storage, Bulking, And/Or Transfer Off Site--No

Treatment/Reovery (H010-H129) Or (H131-H135)

0.0235 Quantity Tons: Waste Quantity: 47 Quantity Unit: Ρ

Additional Code 1: Not reported Additional Code 2: Not reported Additional Code 3: Not reported Additional Code 4: Not reported Additional Code 5: Not reported

Additional Info:

Year: 2014

Gen EPA ID: CAL000380713

Direction Distance

EDR ID Number Elevation Site Database(s) **EPA ID Number**

DOLLAR TREE #04073 (Continued)

S118232872

Shipment Date: 20141108 Creation Date: Not reported Receipt Date: Not reported Manifest ID: 007330396FLE Trans EPA ID: MNS000110924

STERICYCLE SPECIALTY WASTE SOLUTIONS INC Trans Name:

Trans 2 EPA ID: CAD983649880

Trans 2 Name: PSC ENVIRONMENTAL SERVICES OF POMONA LP

TSDF EPA ID: CAD008364432 Trans Name: **RHO CHEM LLC** TSDF Alt EPA ID: Not reported TSDF Alt Name: Not reported

141 - Off-specification, aged, or surplus inorganics Waste Code Description:

RCRA Code: Not reported

Meth Code: H141 - Storage, Bulking, And/Or Transfer Off Site--No

Treatment/Reovery (H010-H129) Or (H131-H135)

Quantity Tons: 0.084 Waste Quantity: 168 Quantity Unit:

Additional Code 1: Not reported Additional Code 2: Not reported Additional Code 3: Not reported Additional Code 4: Not reported Additional Code 5: Not reported

Shipment Date: 20141108 Creation Date: Not reported Receipt Date: Not reported 007330396FLE Manifest ID: Trans EPA ID: MNS000110924

STERICYCLE SPECIALTY WASTE SOLUTIONS INC Trans Name:

Trans 2 EPA ID: CAD983649880

Trans 2 Name: PSC ENVIRONMENTAL SERVICES OF POMONA LP

TSDF EPA ID: CAD008364432 RHO CHEM LLC Trans Name: TSDF Alt EPA ID: Not reported TSDF Alt Name: Not reported Waste Code Description: - Not reported RCRA Code: Not reported

H141 - Storage, Bulking, And/Or Transfer Off Site--No Meth Code:

Treatment/Reovery (H010-H129) Or (H131-H135)

Quantity Tons: 0.009 Waste Quantity: 18 Р Quantity Unit:

Additional Code 1: Not reported Additional Code 2: Not reported Additional Code 3: Not reported Additional Code 4: Not reported Additional Code 5: Not reported

Shipment Date: 20141108 Creation Date: Not reported Not reported Receipt Date: Manifest ID: 007330396FLE Trans EPA ID: MNS000110924

STERICYCLE SPECIALTY WASTE SOLUTIONS INC Trans Name:

Trans 2 EPA ID: CAD983649880

Direction Distance

EDR ID Number Elevation Site Database(s) **EPA ID Number**

DOLLAR TREE #04073 (Continued)

S118232872

Trans 2 Name: PSC ENVIRONMENTAL SERVICES OF POMONA LP

TSDF EPA ID: CAD008364432 **RHO CHEM LLC** Trans Name: TSDF Alt EPA ID: Not reported TSDF Alt Name: Not reported

141 - Off-specification, aged, or surplus inorganics Waste Code Description:

RCRA Code: Not reported

Meth Code: H141 - Storage, Bulking, And/Or Transfer Off Site--No

Treatment/Reovery (H010-H129) Or (H131-H135)

Quantity Tons: 0.0155 Waste Quantity: 31 Quantity Unit:

Additional Code 1: Not reported Additional Code 2: Not reported Additional Code 3: Not reported Additional Code 4: Not reported Additional Code 5: Not reported

Shipment Date: 20141108

Creation Date: 1/14/2015 22:14:59

Receipt Date: 20141113 Manifest ID: 007330396FLE Trans EPA ID: MNS000110924

Trans Name: STERICYCLE SPECIALTY WASTE SOLUTIONS INC

Trans 2 EPA ID: CAD983649880

Trans 2 Name: PSC ENVIRONMENTAL SERVICES OF POMONA LP

TSDF EPA ID: CAD008364432 Trans Name: **RHO CHEM LLC** TSDF Alt EPA ID: Not reported TSDF Alt Name: Not reported - Not reported Waste Code Description: RCRA Code: Not reported

Meth Code: H141 - Storage, Bulking, And/Or Transfer Off Site--No

Treatment/Reovery (H010-H129) Or (H131-H135)

Quantity Tons: 0.0025 Waste Quantity: 5 Quantity Unit:

Additional Code 1: Not reported Additional Code 2: Not reported Additional Code 3: Not reported Additional Code 4: Not reported Additional Code 5: Not reported

Shipment Date: 20141108

Creation Date: 1/14/2015 22:14:59

Receipt Date: 20141113 Manifest ID: 007330396FLE Trans EPA ID: MNS000110924

Trans Name: STERICYCLE SPECIALTY WASTE SOLUTIONS INC

Trans 2 EPA ID: CAD983649880

Trans 2 Name: PSC ENVIRONMENTAL SERVICES OF POMONA LP

TSDF EPA ID: CAD008364432 RHO CHEM LLC Trans Name: TSDF Alt EPA ID: Not reported TSDF Alt Name: Not reported

122 - Alkaline solution without metals (pH > 12.5 Waste Code Description:

RCRA Code: D002

Direction Distance

EDR ID Number Elevation Site Database(s) **EPA ID Number**

DOLLAR TREE #04073 (Continued)

S118232872

Meth Code: H141 - Storage, Bulking, And/Or Transfer Off Site--No

Treatment/Reovery (H010-H129) Or (H131-H135)

Quantity Tons: 0.034 Waste Quantity: 68 Quantity Unit: Р

Additional Code 1: Not reported Additional Code 2: Not reported Additional Code 3: Not reported Additional Code 4: Not reported Additional Code 5: Not reported

Shipment Date: 20141108

Creation Date: 1/14/2015 22:14:59

Receipt Date: 20141113 Manifest ID: 007330396FLE Trans EPA ID: MNS000110924

Trans Name: STERICYCLE SPECIALTY WASTE SOLUTIONS INC

Trans 2 EPA ID: CAD983649880

Trans 2 Name: PSC ENVIRONMENTAL SERVICES OF POMONA LP

TSDF EPA ID: CAD008364432 Trans Name: **RHO CHEM LLC** TSDF Alt EPA ID: Not reported TSDF Alt Name: Not reported

Waste Code Description: 214 - Unspecified solvent mixture

RCRA Code: D035

Meth Code: H141 - Storage, Bulking, And/Or Transfer Off Site--No

Treatment/Reovery (H010-H129) Or (H131-H135)

Quantity Tons: 0.0025 Waste Quantity: 5 Quantity Unit: P Additional Code 1: D001 Additional Code 2: Not reported Additional Code 3: Not reported Additional Code 4: Not reported Additional Code 5: Not reported

Shipment Date: 20141108 Creation Date: 1/14/2015 22:14:59 Receipt Date: 20141113 Manifest ID: 007330396FLE Trans EPA ID: MNS000110924

Trans Name: STERICYCLE SPECIALTY WASTE SOLUTIONS INC

Trans 2 EPA ID: CAD983649880

PSC ENVIRONMENTAL SERVICES OF POMONA LP Trans 2 Name:

TSDF EPA ID: CAD008364432 **RHO CHEM LLC** Trans Name: TSDF Alt EPA ID: Not reported TSDF Alt Name: Not reported

Waste Code Description: 214 - Unspecified solvent mixture

D001 RCRA Code:

H141 - Storage, Bulking, And/Or Transfer Off Site--No Meth Code:

Treatment/Reovery (H010-H129) Or (H131-H135)

Quantity Tons: 0.0165 Waste Quantity: 33 Quantity Unit:

Additional Code 1: Not reported Additional Code 2: Not reported

Direction Distance

EDR ID Number Elevation Site Database(s) **EPA ID Number**

DOLLAR TREE #04073 (Continued)

S118232872

Additional Code 3: Not reported Additional Code 4: Not reported Additional Code 5: Not reported

Shipment Date: 20140724 Creation Date: Not reported Receipt Date: Not reported Manifest ID: 006413719FLE Trans EPA ID: MNS000110924

Trans Name: STERICYCLE SPECIALTY WASTE SOLUTIONS INC

Trans 2 EPA ID: OKD981588791

Trans 2 Name: TRIAD TRANSPORT INC

TSDF EPA ID: CAD008364432 Trans Name: **RHO CHEM LLC** TSDF Alt EPA ID: NVD980895338 TSDF Alt Name: 21ST EMN LLC

141 - Off-specification, aged, or surplus inorganics Waste Code Description:

RCRA Code: Not reported

Meth Code: H141 - Storage, Bulking, And/Or Transfer Off Site--No

Treatment/Reovery (H010-H129) Or (H131-H135)

Quantity Tons: 0.007 Waste Quantity: 14 Quantity Unit:

Additional Code 1: Not reported Additional Code 2: Not reported Additional Code 3: Not reported Additional Code 4: Not reported Additional Code 5: Not reported

Shipment Date: 20140724 Not reported Creation Date: Receipt Date: Not reported Manifest ID: 006413719FLE Trans EPA ID: MNS000110924

STERICYCLE SPECIALTY WASTE SOLUTIONS INC Trans Name:

Trans 2 EPA ID: OKD981588791

Trans 2 Name: TRIAD TRANSPORT INC

TSDF EPA ID: CAD008364432 Trans Name: RHO CHEM LLC TSDF Alt EPA ID: NVD980895338 TSDF Alt Name: 21ST EMN LLC Waste Code Description: - Not reported RCRA Code: Not reported

Meth Code: H141 - Storage, Bulking, And/Or Transfer Off Site--No

Treatment/Reovery (H010-H129) Or (H131-H135)

Quantity Tons: 0.0045 Waste Quantity: 9 Quantity Unit: Р

Additional Code 1: Not reported Additional Code 2: Not reported Additional Code 3: Not reported Additional Code 4: Not reported Additional Code 5: Not reported

Shipment Date: 20140724

Creation Date: 1/27/2015 22:15:03

Receipt Date: 20140805

Direction Distance

EDR ID Number Elevation Site Database(s) **EPA ID Number**

DOLLAR TREE #04073 (Continued)

S118232872

Manifest ID: 006413719FLE Trans EPA ID: MNS000110924

Trans Name: STERICYCLE SPECIALTY WASTE SOLUTIONS INC

Trans 2 EPA ID: OKD981588791

Trans 2 Name: TRIAD TRANSPORT INC

TSDF EPA ID: CAD008364432 Trans Name: **RHO CHEM LLC** TSDF Alt EPA ID: NVD980895338 TSDF Alt Name: 21ST EMN LLC

Waste Code Description: 791 - Liquids with pH < 2 792 Liquids with pH < 2 with metals

RCRA Code: D002

Meth Code: H121 - Neutralization Only

Quantity Tons: 0.004 Waste Quantity: Quantity Unit:

Additional Code 1: Not reported Additional Code 2: Not reported Additional Code 3: Not reported Additional Code 4: Not reported Additional Code 5: Not reported

Additional Info:

Year: 2016

CAL000380713 Gen EPA ID:

Shipment Date: 20151013

Creation Date: 12/18/2015 22:15:09

Receipt Date: 20151019 Manifest ID: 008563053FLE Trans EPA ID: MNS000110924

Trans Name: STERICYCLE SPECIALTY WASTE SOLUTIONS INC

Trans 2 EPA ID: CAD983649880

Trans 2 Name: PSC ENVIRONMENTAL SERVICES LP

TSDF EPA ID: CAD008364432 **RHO CHEM LLC** Trans Name: TSDF Alt EPA ID: Not reported Not reported TSDF Alt Name:

Waste Code Description: 122 - Alkaline solution without metals (pH > 12.5

RCRA Code: D002

H141 - Storage, Bulking, And/Or Transfer Off Site--No Meth Code:

Treatment/Reovery (H010-H129) Or (H131-H135)

Quantity Tons: 0.06 Waste Quantity: 120 Quantity Unit:

Additional Code 1: Not reported Additional Code 2: Not reported Additional Code 3: Not reported Additional Code 4: Not reported Additional Code 5: Not reported

Shipment Date: 20151013

Creation Date: 12/18/2015 22:15:09

Receipt Date: 20151019 Manifest ID: 008563053FLE Trans EPA ID: MNS000110924

Trans Name: STERICYCLE SPECIALTY WASTE SOLUTIONS INC

Trans 2 EPA ID: CAD983649880

Direction Distance

EDR ID Number Elevation Site Database(s) **EPA ID Number**

DOLLAR TREE #04073 (Continued)

S118232872

Trans 2 Name: PSC ENVIRONMENTAL SERVICES LP

TSDF EPA ID: CAD008364432 **RHO CHEM LLC** Trans Name: TSDF Alt EPA ID: Not reported TSDF Alt Name: Not reported

214 - Unspecified solvent mixture Waste Code Description:

RCRA Code: D035

Meth Code: H141 - Storage, Bulking, And/Or Transfer Off Site--No

Treatment/Reovery (H010-H129) Or (H131-H135)

Quantity Tons: 0.0045 Waste Quantity: 9 Quantity Unit: Р Additional Code 1: D001 Additional Code 2: Not reported Additional Code 3: Not reported Additional Code 4: Not reported Additional Code 5: Not reported

Shipment Date: 20151013

12/18/2015 22:15:09 Creation Date:

Receipt Date: 20151019 Manifest ID: 008563053FLE Trans EPA ID: MNS000110924

Trans Name: STERICYCLE SPECIALTY WASTE SOLUTIONS INC

Trans 2 EPA ID: CAD983649880

Trans 2 Name: PSC ENVIRONMENTAL SERVICES LP

TSDF EPA ID: CAD008364432 Trans Name: **RHO CHEM LLC** TSDF Alt EPA ID: Not reported TSDF Alt Name: Not reported

214 - Unspecified solvent mixture Waste Code Description:

RCRA Code:

Meth Code: H141 - Storage, Bulking, And/Or Transfer Off Site--No

Treatment/Reovery (H010-H129) Or (H131-H135)

Quantity Tons: 0.007 Waste Quantity: 14 Quantity Unit:

Additional Code 1: Not reported Additional Code 2: Not reported Additional Code 3: Not reported Additional Code 4: Not reported Additional Code 5: Not reported

Shipment Date: 20151013

Creation Date: 12/18/2015 22:15:09

Receipt Date: 20151019 Manifest ID: 008563053FLE Trans EPA ID: MNS000110924

Trans Name: STERICYCLE SPECIALTY WASTE SOLUTIONS INC

Trans 2 EPA ID: CAD983649880

Trans 2 Name: PSC ENVIRONMENTAL SERVICES LP

TSDF EPA ID: CAD008364432 RHO CHEM LLC Trans Name: TSDF Alt EPA ID: Not reported TSDF Alt Name: Not reported

Waste Code Description: 181 - Other inorganic solid waste Organics

RCRA Code: Not reported

Direction Distance

Elevation Site Database(s) EPA ID Number

DOLLAR TREE #04073 (Continued)

S118232872

EDR ID Number

Meth Code: H141 - Storage, Bulking, And/Or Transfer Off Site--No

Treatment/Reovery (H010-H129) Or (H131-H135)

Quantity Tons:0.0225Waste Quantity:45Quantity Unit:P

Additional Code 1: Not reported Additional Code 2: Not reported Additional Code 3: Not reported Additional Code 4: Not reported Additional Code 5: Not reported

 Shipment Date:
 20151013

 Creation Date:
 Not reported

 Receipt Date:
 Not reported

 Manifest ID:
 008563053FLE

 Trans EPA ID:
 MNS000110924

Trans Name: STERICYCLE SPECIALTY WASTE SOLUTIONS INC

Trans 2 EPA ID: CAD983649880

Trans 2 Name: PSC ENVIRONMENTAL SERVICES LP

TSDF EPA ID: CAD008364432
Trans Name: RHO CHEM LLC
TSDF Alt EPA ID: Not reported
TSDF Alt Name: Not reported

Waste Code Description: 141 - Off-specification, aged, or surplus inorganics

RCRA Code: Not reported

Meth Code: H141 - Storage, Bulking, And/Or Transfer Off Site--No

Treatment/Reovery (H010-H129) Or (H131-H135)

Quantity Tons:0.069Waste Quantity:138Quantity Unit:P

Additional Code 1: Not reported Additional Code 2: Not reported Additional Code 3: Not reported Additional Code 4: Not reported Additional Code 5: Not reported Not reported

 Shipment Date:
 20150417

 Creation Date:
 8/21/2015 22:15:28

 Receipt Date:
 20150428

 Manifest ID:
 007239384FLE

 Trans EPA ID:
 MNS000110924

Trans Name: STERICYCLE SPECIALTY WASTE SOLUTIONS INC

Trans 2 EPA ID: CAD983649880

Trans 2 Name: PSC ENVIRONMENTAL SERVICES LP

TSDF EPA ID: CAD008364432
Trans Name: RHO CHEM LLC
TSDF Alt EPA ID: Not reported
TSDF Alt Name: Not reported

Waste Code Description: 214 - Unspecified solvent mixture

RCRA Code: D001

Meth Code: H141 - Storage, Bulking, And/Or Transfer Off Site--No

Treatment/Reovery (H010-H129) Or (H131-H135)

Quantity Tons:0.005Waste Quantity:10Quantity Unit:P

Additional Code 1: Not reported Additional Code 2: Not reported

Direction Distance

EDR ID Number Elevation Site Database(s) **EPA ID Number**

DOLLAR TREE #04073 (Continued)

S118232872

Additional Code 3: Not reported Additional Code 4: Not reported Additional Code 5: Not reported

Shipment Date: 20150417

Creation Date: 8/21/2015 22:15:28 Receipt Date: 20150428 Manifest ID: 007239384FLE Trans EPA ID: MNS000110924

Trans Name: STERICYCLE SPECIALTY WASTE SOLUTIONS INC

Trans 2 EPA ID: CAD983649880

Trans 2 Name: PSC ENVIRONMENTAL SERVICES LP

TSDF EPA ID: CAD008364432 Trans Name: **RHO CHEM LLC** TSDF Alt EPA ID: Not reported TSDF Alt Name: Not reported

141 - Off-specification, aged, or surplus inorganics Waste Code Description:

RCRA Code: Not reported

Meth Code: H141 - Storage, Bulking, And/Or Transfer Off Site--No

Treatment/Reovery (H010-H129) Or (H131-H135)

Quantity Tons: 0.126 Waste Quantity: 252 Quantity Unit:

Additional Code 1: Not reported Additional Code 2: Not reported Additional Code 3: Not reported Additional Code 4: Not reported Additional Code 5: Not reported

Shipment Date: 20150417

Creation Date: 8/21/2015 22:15:28

Receipt Date: 20150428 Manifest ID: 007239384FLE Trans EPA ID: MNS000110924

STERICYCLE SPECIALTY WASTE SOLUTIONS INC Trans Name:

Trans 2 EPA ID: CAD983649880

Trans 2 Name: PSC ENVIRONMENTAL SERVICES LP

TSDF EPA ID: CAD008364432 **RHO CHEM LLC** Trans Name: TSDF Alt EPA ID: Not reported TSDF Alt Name: Not reported

122 - Alkaline solution without metals (pH > 12.5 Waste Code Description:

RCRA Code: D002

Meth Code: H141 - Storage, Bulking, And/Or Transfer Off Site--No

Treatment/Reovery (H010-H129) Or (H131-H135)

Quantity Tons: 0.0005 Waste Quantity: 1 Quantity Unit: Р Additional Code 1:

Not reported Additional Code 2: Not reported Additional Code 3: Not reported Additional Code 4: Not reported Additional Code 5: Not reported

Shipment Date: 20150417

Creation Date: 8/21/2015 22:15:28

Receipt Date: 20150428

Direction Distance

EDR ID Number Elevation Site Database(s) **EPA ID Number**

DOLLAR TREE #04073 (Continued)

S118232872

Manifest ID: 007239384FLE Trans EPA ID: MNS000110924

Trans Name: STERICYCLE SPECIALTY WASTE SOLUTIONS INC

Trans 2 EPA ID: CAD983649880

Trans 2 Name: PSC ENVIRONMENTAL SERVICES LP

TSDF EPA ID: CAD008364432 **RHO CHEM LLC** Trans Name: TSDF Alt EPA ID: Not reported TSDF Alt Name: Not reported

Waste Code Description: 214 - Unspecified solvent mixture

RCRA Code: D035

H141 - Storage, Bulking, And/Or Transfer Off Site--No Meth Code:

Treatment/Reovery (H010-H129) Or (H131-H135)

Quantity Tons: Waste Quantity: Quantity Unit: Р Additional Code 1: D001 Additional Code 2: Not reported Additional Code 3: Not reported Additional Code 4: Not reported Additional Code 5: Not reported

Shipment Date: 20150202

Creation Date: 5/27/2015 22:15:12

Receipt Date: 20150209 Manifest ID: 007331819FLE Trans EPA ID: MNS000110924

Trans Name: STERICYCLE SPECIALTY WASTE SOLUTIONS INC

Trans 2 EPA ID: CAD983649880

Trans 2 Name: PSC ENVIRONMENTAL SERVICES LP

TSDF EPA ID: CAD008364432 Trans Name: **RHO CHEM LLC** TSDF Alt EPA ID: Not reported TSDF Alt Name: Not reported

214 - Unspecified solvent mixture Waste Code Description:

RCRA Code: D001

Meth Code: H141 - Storage, Bulking, And/Or Transfer Off Site--No

Treatment/Reovery (H010-H129) Or (H131-H135)

Quantity Tons: 0.0235 Waste Quantity: 47 Quantity Unit:

Additional Code 1: Not reported Additional Code 2: Not reported Additional Code 3: Not reported Additional Code 4: Not reported Additional Code 5: Not reported

Additional Info:

Year: 2017

Gen EPA ID: CAL000380713

Shipment Date: 20171023

Creation Date: 7/16/2018 18:30:36 Receipt Date: 20171101

Manifest ID: 010837989FLE Trans EPA ID: MNS000110924

STERICYCLE SPECIALTY WASTE SOLUTIONS INC Trans Name:

Direction Distance

EDR ID Number Elevation Site Database(s) **EPA ID Number**

DOLLAR TREE #04073 (Continued)

S118232872

Trans 2 EPA ID: CAR000217554

CRUZ CONTAINERS LOGISTICS INC Trans 2 Name:

TSDF EPA ID: CAD008364432 **RHO CHEM LLC** Trans Name: TSDF Alt EPA ID: Not reported TSDF Alt Name: Not reported

331 - Off-specification, aged, or surplus organics Waste Code Description:

RCRA Code: D001

Meth Code: H141 - Storage, Bulking, And/Or Transfer Off Site--No

Treatment/Reovery (H010-H129) Or (H131-H135)

Quantity Tons: 0.009 Waste Quantity: 18 Quantity Unit:

Additional Code 1: Not reported Additional Code 2: Not reported Additional Code 3: Not reported Additional Code 4: Not reported Additional Code 5: Not reported

Shipment Date: 20171023

Creation Date: 7/16/2018 18:30:36 Receipt Date: 20171101 Manifest ID: 010837989FLE Trans EPA ID: MNS000110924

Trans Name: STERICYCLE SPECIALTY WASTE SOLUTIONS INC

Trans 2 EPA ID: CAR000217554

Trans 2 Name: CRUZ CONTAINERS LOGISTICS INC

TSDF EPA ID: CAD008364432 **RHO CHEM LLC** Trans Name: TSDF Alt EPA ID: Not reported TSDF Alt Name: Not reported

Waste Code Description: 331 - Off-specification, aged, or surplus organics

RCRA Code: Not reported

Meth Code: H141 - Storage, Bulking, And/Or Transfer Off Site--No

Treatment/Reovery (H010-H129) Or (H131-H135)

Quantity Tons: 0.025 Waste Quantity: 50 Quantity Unit:

Additional Code 1: Not reported Additional Code 2: Not reported Additional Code 3: Not reported Additional Code 4: Not reported Additional Code 5: Not reported

Shipment Date: 20171023

Creation Date: 7/16/2018 18:30:36

Receipt Date: 20171101 Manifest ID: 010837989FLE Trans EPA ID: MNS000110924

Trans Name: STERICYCLE SPECIALTY WASTE SOLUTIONS INC

Trans 2 EPA ID: CAR000217554

Trans 2 Name: CRUZ CONTAINERS LOGISTICS INC

TSDF EPA ID: CAD008364432 Trans Name: RHO CHEM LLC Not reported TSDF Alt EPA ID: TSDF Alt Name: Not reported

Waste Code Description: 122 - Alkaline solution without metals (pH > 12.5

Direction Distance Elevation

stance EDR ID Number evation Site Database(s) EPA ID Number

DOLLAR TREE #04073 (Continued)

S118232872

RCRA Code: D002

Meth Code: H141 - Storage, Bulking, And/Or Transfer Off Site--No

Treatment/Reovery (H010-H129) Or (H131-H135)

Quantity Tons:0.0035Waste Quantity:7Quantity Unit:P

Additional Code 1: Not reported Additional Code 2: Not reported Additional Code 3: Not reported Additional Code 4: Not reported Additional Code 5: Not reported Not reported

Shipment Date: 20171023

Creation Date: 7/16/2018 18:30:36

 Receipt Date:
 20171101

 Manifest ID:
 010837989FLE

 Trans EPA ID:
 MNS000110924

Trans Name: STERICYCLE SPECIALTY WASTE SOLUTIONS INC

Trans 2 EPA ID: CAR000217554

Trans 2 Name: CRUZ CONTAINERS LOGISTICS INC

TSDF EPA ID: CAD008364432
Trans Name: RHO CHEM LLC
TSDF Alt EPA ID: Not reported
TSDF Alt Name: Not reported

Waste Code Description: 214 - Unspecified solvent mixture

RCRA Code: D035

Meth Code: H141 - Storage, Bulking, And/Or Transfer Off Site--No

Treatment/Reovery (H010-H129) Or (H131-H135)

Quantity Tons: 0.003 Waste Quantity: 6 Quantity Unit: Р Additional Code 1: D001 Additional Code 2: Not reported Additional Code 3: Not reported Additional Code 4: Not reported Additional Code 5: Not reported

 Shipment Date:
 20171023

 Creation Date:
 Not reported

 Receipt Date:
 Not reported

 Manifest ID:
 010837989FLE

 Trans EPA ID:
 MNS000110924

Trans Name: STERICYCLE SPECIALTY WASTE SOLUTIONS INC

Trans 2 EPA ID: CAR000217554

Trans 2 Name: CRUZ CONTAINERS LOGISTICS INC

TSDF EPA ID: CAD008364432
Trans Name: RHO CHEM LLC
TSDF Alt EPA ID: Not reported
TSDF Alt Name: Not reported

Waste Code Description: 331 - Off-specification, aged, or surplus organics

RCRA Code: Not reported

Meth Code: H141 - Storage, Bulking, And/Or Transfer Off Site--No

Treatment/Reovery (H010-H129) Or (H131-H135)

Quantity Tons:0.0575Waste Quantity:115Quantity Unit:P

Additional Code 1: Not reported

Direction Distance

EDR ID Number Elevation Site Database(s) **EPA ID Number**

DOLLAR TREE #04073 (Continued)

S118232872

Additional Code 2: Not reported Not reported Additional Code 3: Additional Code 4: Not reported Additional Code 5: Not reported

Shipment Date: 20170619

Creation Date: 7/10/2018 18:30:15

Receipt Date: 20170628 Manifest ID: 009164764FLE Trans EPA ID: MNS000110924

Trans Name: STERICYCLE SPECIALTY WASTE SOLUTIONS INC

Trans 2 EPA ID: CAR000217554

CRUZ CONTAINERS LOGISTICS INC Trans 2 Name:

TSDF EPA ID: CAD008364432 **RHO CHEM LLC** Trans Name: TSDF Alt EPA ID: Not reported TSDF Alt Name: Not reported

331 - Off-specification, aged, or surplus organics Waste Code Description:

RCRA Code: D001

H141 - Storage, Bulking, And/Or Transfer Off Site--No Meth Code:

Treatment/Reovery (H010-H129) Or (H131-H135)

Quantity Tons: 0.003 Waste Quantity: 6 Quantity Unit:

Additional Code 1: Not reported Additional Code 2: Not reported Additional Code 3: Not reported Additional Code 4: Not reported Additional Code 5: Not reported

Shipment Date: 20170619

Creation Date: 7/10/2018 18:30:15

Receipt Date: 20170628 Manifest ID: 009164764FLE Trans EPA ID: MNS000110924

STERICYCLE SPECIALTY WASTE SOLUTIONS INC Trans Name:

Trans 2 EPA ID: CAR000217554

Trans 2 Name: CRUZ CONTAINERS LOGISTICS INC

TSDF EPA ID: CAD008364432 Trans Name: **RHO CHEM LLC** TSDF Alt EPA ID: Not reported TSDF Alt Name: Not reported

Waste Code Description: 214 - Unspecified solvent mixture

RCRA Code: D035

H141 - Storage, Bulking, And/Or Transfer Off Site--No Meth Code:

Treatment/Reovery (H010-H129) Or (H131-H135)

Quantity Tons: 0.002 Waste Quantity: Quantity Unit: Р Additional Code 1: D001 Additional Code 2: Not reported Additional Code 3: Not reported Additional Code 4: Not reported Additional Code 5: Not reported

Shipment Date: 20170619

Creation Date: 7/10/2018 18:30:15

Direction Distance

EDR ID Number Elevation Site Database(s) **EPA ID Number**

DOLLAR TREE #04073 (Continued)

S118232872

Receipt Date: 20170628 Manifest ID: 009164764FLE Trans EPA ID: MNS000110924

Trans Name: STERICYCLE SPECIALTY WASTE SOLUTIONS INC

Trans 2 EPA ID: CAR000217554

CRUZ CONTAINERS LOGISTICS INC Trans 2 Name:

TSDF EPA ID: CAD008364432 Trans Name: **RHO CHEM LLC** TSDF Alt EPA ID: Not reported TSDF Alt Name: Not reported

Waste Code Description: 331 - Off-specification, aged, or surplus organics

Not reported RCRA Code:

H141 - Storage, Bulking, And/Or Transfer Off Site--No Meth Code:

Treatment/Reovery (H010-H129) Or (H131-H135)

Quantity Tons: 0.0495 Waste Quantity: 99 Quantity Unit:

Additional Code 1: Not reported Additional Code 2: Not reported Additional Code 3: Not reported Additional Code 4: Not reported Additional Code 5: Not reported

Shipment Date: 20170619

Creation Date: 7/10/2018 18:30:15 Receipt Date: 20170628

Manifest ID: 009164764FLE Trans EPA ID: MNS000110924

Trans Name: STERICYCLE SPECIALTY WASTE SOLUTIONS INC

Trans 2 EPA ID: CAR000217554

CRUZ CONTAINERS LOGISTICS INC Trans 2 Name:

TSDF EPA ID: CAD008364432 Trans Name: **RHO CHEM LLC** TSDF Alt EPA ID: Not reported TSDF Alt Name: Not reported

331 - Off-specification, aged, or surplus organics Waste Code Description:

RCRA Code:

Meth Code: H141 - Storage, Bulking, And/Or Transfer Off Site--No

Treatment/Reovery (H010-H129) Or (H131-H135)

Quantity Tons: 0.003 Waste Quantity: 6 **Quantity Unit:**

Additional Code 1: Not reported Not reported Additional Code 2: Not reported Additional Code 3: Additional Code 4: Not reported Additional Code 5: Not reported

Shipment Date: 20170619 Creation Date: Not reported Receipt Date: Not reported Manifest ID: 009164764FLE Trans EPA ID: MNS000110924

Trans Name: STERICYCLE SPECIALTY WASTE SOLUTIONS INC

CAR000217554 Trans 2 EPA ID:

CRUZ CONTAINERS LOGISTICS INC Trans 2 Name:

TSDF EPA ID: CAD008364432

Distance Elevation Site EDR ID Number

Database(s) EPA ID Number

DOLLAR TREE #04073 (Continued)

S118232872

Trans Name: RHO CHEM LLC
TSDF Alt EPA ID: Not reported
TSDF Alt Name: Not reported

Waste Code Description: 331 - Off-specification, aged, or surplus organics

RCRA Code: Not reported

Meth Code: H141 - Storage, Bulking, And/Or Transfer Off Site--No

Treatment/Reovery (H010-H129) Or (H131-H135)

Quantity Tons:0.03Waste Quantity:60Quantity Unit:P

Additional Code 1: Not reported Additional Code 2: Not reported Additional Code 3: Not reported Additional Code 4: Not reported Additional Code 5: Not reported

CERS:

Name: DOLLAR TREE #04073
Address: 12625 FREDERICK ST STE D2
City,State,Zip: MORENO VALLEY, CA 92553

 Site ID:
 112143

 CERS ID:
 10397944

CERS Description: Chemical Storage Facilities

Violations:

Site ID: 112143

Site Name: Dollar Tree #04073
Violation Date: 09-17-2020
Citation: Un-Specified

Violation Description: Business Plan Program - Administration/Documentation - General Local

Ordinance

Violation Notes: Returned to compliance on 10/29/2020. OBSERVATION: No emergency

contact posting was observed. CORRECTIVE ACTION: Owner/operator shall post emergency contact information in a conspicuous location and shall

include but not be limited to all of the following: 911; local

appropriate hospital name and phone number; primary facility emergency contact person s name and phone number; Riverside County Environmental Health Hazardous Materials Program name and phone number; California Office of Emergency Services name and phone number; National Response Center name and phone number; Poison Control Center name and phone number; and if applicable the name and phone number of a licensed

hazardous materials cleanup contractor and location of fire

extinguishers, spill control materials, and fire alarm.

Violation Division: Riverside County Department of Env Health

Violation Program: HMRRP Violation Source: CERS,

Site ID: 112143

Site Name: Dollar Tree #04073
Violation Date: 09-17-2020
Citation: Un-Specified

Violation Description: Business Plan Program - Operations/Maintenance - General Local

Ordinance

Violation Notes: Returned to compliance on 10/29/2020. OBSERVATION: Observed

incorrectly posted NFPA-704 sign located on door leading to stock room is incorrect. Specifically, the numbers 2,2, SA were incorrect based on the chemicals observed during the inspection. CORRECTIVE ACTION:

Map ID MAP FINDINGS
Direction

Distance Elevation Site EDR ID Number

Database(s) EPA ID Number

DOLLAR TREE #04073 (Continued)

S118232872

Owner/operator shall research chemical safety data sheets and replace

incorrect NFPA-704 signs. Submit photos to this department.

OBSERVATION: Required NFPA-704 signs were not posted on outside of back door leading to the stock room and front entrance. CORRECTIVE ACTION: Owner/operator shall research chemical safety data sheets and post proper NFPA-704 signs. Signs shall be posted outside of back door leading to the stock room and front entrance. Submit photos to this

department.

Violation Division: Riverside County Department of Env Health

Violation Program: HMRRP Violation Source: CERS,

Site ID: 112143

Site Name: Dollar Tree #04073 Violation Date: 09-17-2020

Citation: HSC 6.95 25508(a)(1) - California Health and Safety Code, Chapter

6.95, Section(s) 25508(a)(1)

Violation Description: Failure to establish and electronically submit an adequate training

program in safety procedures in the event of a release or threatened

release of a hazardous material.

Violation Notes: Returned to compliance on 10/29/2020. OBSERVATION: The hazardous

materials training plan for this facility is inadequate. Specifically,

training on helium. CORRECTIVE ACTION: Owner/operator shall develop a training plan which is reasonable and appropriate for the size of the business and the nature of the hazardous material(s) handled. Submit the training plan into the statewide information management system

(e.g. CERS) at http://cers.calepa.ca.gov.
Riverside County Department of Env Health

Violation Program: HMRRP Violation Source: CERS,

Violation Division:

Site ID: 112143

Site Name: Dollar Tree #04073

Violation Date: 09-17-2020

Citation: HSC 6.95 25505(a)(4) - California Health and Safety Code, Chapter

6.95, Section(s) 25505(a)(4)

Violation Description: Failure to provide initial and annual training to all employees in

safety procedures in the event of a release or threatened release of a hazardous material or failure to document and maintain training

records for a minimum of three years.

Violation Notes: Returned to compliance on 10/29/2020. OBSERVATION: No initial and

annual training records were found for Hazardous Materials training. CORRECTIVE ACTION: Owner/operator shall provide training to all employees. Documentation shall be retained and be made available for inspection for a minimum period of 3 years from the date of the training. Please provide a training syllabus and wet signatures of all

hazardous materials employee training.

Violation Division: Riverside County Department of Env Health

Violation Program: HMRRP Violation Source: CERS,

Evaluation:

Eval General Type: Compliance Evaluation Inspection

Eval Date: 05-08-2014

Violations Found: No

Eval Type: Routine done by local agency

Eval Notes: Dollar Tree, 12625 Frederick, Moreno Valley

Direction Distance

Elevation Site Database(s) EPA ID Number

DOLLAR TREE #04073 (Continued)

S118232872

EDR ID Number

Eval Division: Riverside County Department of Env Health

Eval Program: HW Eval Source: CERS,

Eval General Type: Compliance Evaluation Inspection

Eval Date: 04-23-2018

Violations Found: No

Eval Type: Routine done by local agency

Eval Notes: Not reported

Eval Division: Riverside County Department of Env Health

Eval Program: HW Eval Source: CERS,

Eval General Type: Compliance Evaluation Inspection

Eval Date: 09-17-2020 Violations Found: Yes

Eval Type: Routine done by local agency

Eval Notes: Facility is a retail store. Hazardous Materials stored on site: Helium

Eval Division: Riverside County Department of Env Health

Eval Program: HMRRP Eval Source: CERS,

Eval General Type: Compliance Evaluation Inspection

Eval Date: 04-23-2018

Violations Found: No

Eval Type: Routine done by local agency

Eval Notes: Not reported

Eval Division: Riverside County Department of Env Health

Eval Program: HMRRP Eval Source: CERS,

Eval General Type: Compliance Evaluation Inspection

Eval Date: 05-08-2014

Violations Found: No

Eval Type: Routine done by local agency

Eval Notes: Dollar Tree, 12625 Frederick, Moreno Valley
Eval Division: Riverside County Department of Env Health

Eval Program: HMRRP Eval Source: CERS,

Eval General Type: Compliance Evaluation Inspection

Eval Date: 09-17-2020

Violations Found: No

Eval Type: Routine done by local agency

Eval Notes: Facility is a retail store. Hazardous waste generated on site: various

retail waste, electronic waste and contaminated absorbent waste.

Eval Division: Riverside County Department of Env Health

Eval Program: HW Eval Source: CERS,

Affiliation:

Affiliation Type Desc: Environmental Contact Entity Name: Sherry Aebersold Entity Title: Not reported Affiliation Address: 1122 Runway Drive

Affiliation City: Stockton
Affiliation State: CA

Direction Distance

Elevation Site Database(s) EPA ID Number

DOLLAR TREE #04073 (Continued)

S118232872

EDR ID Number

Affiliation Country: Not reported
Affiliation Zip: 95206
Affiliation Phone: ,

Affiliation Type Desc: Identification Signer Entity Name: Jose Figueroa EH&S Specialist Entity Title: Affiliation Address: Not reported Affiliation City: Not reported Affiliation State: Not reported Affiliation Country: Not reported Affiliation Zip: Not reported

Affiliation Phone: ,

Affiliation Type Desc: Facility Mailing Address
Entity Name: Mailing Address
Entity Title: Not reported

Affiliation Address: 500 Volvo Pkwy EH&S

Affiliation City: Chesapeake

Affiliation State: VA

Affiliation Country: Not reported Affiliation Zip: 23320
Affiliation Phone: .

Affiliation Type Desc: Property Owner

Entity Name: Brixton-Alto Shopping Center, LLC c/o Colliers International

Entity Title: Not reported

Affiliation Address: 12625 Frederick Street, Suite E-2

Affiliation City: Moreno Valley

Affiliation State: CA

Affiliation Country: United States
Affiliation Zip: 92553

Affiliation Phone: (951) 363-3663,

Affiliation Type Desc: CUPA District

Entity Name: Riverside Cnty Env Health

Entity Title: Not reported

Affiliation Address: 4065 County Circle Drive, Room 104

Affiliation City: Riverside
Affiliation State: CA
Affiliation Country: Not reported
Affiliation Zip: 92503

Affiliation Zip: 92503

Affiliation Phone: (951) 358-5055,

Document Preparer Affiliation Type Desc: Entity Name: JOSE FIGUEROA **Entity Title:** Not reported Affiliation Address: Not reported Affiliation City: Not reported Affiliation State: Not reported Not reported Affiliation Country: Affiliation Zip: Not reported

Affiliation Phone: ,

Affiliation Type Desc: Legal Owner

Entity Name: Dollar Tree Stores, Inc.

Entity Title: Not reported

Direction Distance

Elevation Site Database(s) EPA ID Number

DOLLAR TREE #04073 (Continued)

S118232872

EDR ID Number

Affiliation Address: 12625 Frederick St Ste D2

Affiliation City: Moreno Valley

Affiliation State: CA

Affiliation Country: United States
Affiliation Zip: 92553

Affiliation Phone: (757) 321-5000,

Affiliation Type Desc: Operator

Entity Name: Dollar Tree Stores, Inc.

Entity Title: Not reported
Affiliation Address: Not reported
Affiliation City: Not reported
Affiliation State: Not reported
Affiliation Country: Not reported
Affiliation Zip: Not reported
Affiliation Phone: (757) 321-5000,

Affiliation Type Desc: Parent Corporation
Entity Name: Dollar Tree Stores, Inc.

Entity Title: Not reported
Affiliation Address: Not reported
Affiliation City: Not reported
Affiliation State: Not reported
Affiliation Country: Not reported
Affiliation Zip: Not reported

Affiliation Phone: ,

HWTS:

Name: DOLLAR TREE #04073
Address: 12625 FREDERICK ST STE D2

Address 2: Not reported

City, State, Zip: MORENO VALLEY, CA 92553

EPA ID: CAL000380713
Inactive Date: Not reported
Create Date: 12/05/2012
Last Act Date: Not reported
Mailing Name: Not reported
Mailing Address: 500 VOLVO PKWY
Mailing Address 2: Not reported

Mailing City,State,Zip: CHESAPEAKE, VA 233201604
Owner Name: DOLLAR TREE STORES, INC.

Owner Address: 500 VOLVO PKWY
Owner Address 2: Not reported

Owner City, State, Zip: CHESAPEAKE, VA 233201604

Contact Name: JESSICA DUBUQUE
Contact Address: 500 VOLVO PKWY
Contact Address 2: Not reported

City, State, Zip: CHESAPEAKE, VA 233201604

Facility Status: Active
Facility Type: PERMANENT
Category: STATE
Latitude: 33.936361
Longitude: -117.261588

NAICS:

EPA ID: CAL000380713

Direction Distance

EDR ID Number Elevation Site Database(s) **EPA ID Number**

DOLLAR TREE #04073 (Continued)

S118232872

N/A

Create Date: 2012-12-05 10:15:51.770

NAICS Code: 45299

NAICS Description: All Other General Merchandise Stores

Issued EPA ID Date: 2012-12-05 10:15:51.77000

Inactive Date: Not reported

DOLLAR TREE #04073 Facility Name: Facility Address: 12625 FREDERICK ST STE D2

Facility Address 2: Not reported Facility City: MORENO VALLEY Facility County: Not reported

Facility State: CA

Facility Zip: 925535236

J74 **TOWNGATE CLEANERS. BONG JOO SHIN DBA** DRYCLEANERS S121695949

SW 1/8-1/4 **MORENO VALLEY, CA 92553**

12625 FREDERICK ST # I-6

0.236 mi.

1245 ft. Site 14 of 21 in cluster J

DRYCLEAN SOUTH COAST: Relative:

Lower Name: TOWNGATE CLEANERS, BONG JOO SHIN DBA Address: 12625 FREDERICK ST # I-6 Actual:

City,State,Zip: MORENO VALLEY, CA 92553 1623 ft.

Facility ID: 148719 Application Number: 458877 Permit Number: F84404 Status:

BONG JOO SHIN Representative Name: Representative Telephone: 951 8978585 Permit Status: **INACTIVE BCAT Number:** 000234

BCAT Description: DRY CLEANING EQUIP PERCHLOROETHYLENE

CCAT Number: Not reported **CCAT** Description: Not reported **UTM East:** 475.82998657 UTM North: 3755.1101074 Application Date: 07/18/2006 PO Issue Date: 09/29/2006 NAICS Code: 812320 SIC Code: 7216

TOWNGATE CLEANERS, BONG JOO SHIN DBA Name:

12625 FREDERICK ST # I-6 Address: MORENO VALLEY, CA 92553 City, State, Zip:

Facility ID: 148719 Application Number: 468032 Permit Number: F89970 Status:

Representative Name: **BONG JOO SHIN** Representative Telephone: 951 8978585 Permit Status: INACT_NR **BCAT Number:** 000603

BCAT Description: DRY CLEANING, DRY-TO-DRY NV, W/SIC, PERC

CCAT Number: Not reported **CCAT Description:** Not reported 475.82998657 **UTM East: UTM North:** 3755.1101074

Direction Distance

EDR ID Number Elevation Site Database(s) **EPA ID Number**

TOWNGATE CLEANERS, BONG JOO SHIN DBA (Continued)

Application Date: 04/20/2007 PO Issue Date: 05/22/2007 NAICS Code: 812320 SIC Code: 7216

J75 **ULTA BEAUTY 697** RCRA NonGen / NLR 1024840302 SW 12625 FREDERICK ST CAL000388910

1/8-1/4 **MORENO VALLEY, CA 92553**

RCRA NonGen / NLR:

0.236 mi.

Relative:

1245 ft. Site 15 of 21 in cluster J

Lower Date Form Received by Agency: 20130823

ULTA BEAUTY 697 Handler Name: Actual:

12625 FREDERICK ST 1623 ft. Handler Address:

Handler City, State, Zip: MORENO VALLEY, CA 92553-5216

EPA ID: CAL000388910 Contact Name: JEREMY HOJNICKI

1000 REMINGTON BLVD STE 120 Contact Address: Contact City, State, Zip: BOLINGBROOK, IL 60440

630-296-1552 Contact Telephone: Contact Fax: Not reported

Contact Email: JHOJNICKI@ULTA.COM

Contact Title: Not reported EPA Region: 09

Land Type: Not reported

Federal Waste Generator Description: Not a generator, verified

Non-Notifier: Not reported Biennial Report Cycle: Not reported Accessibility: Not reported Active Site Indicator: Handler Activities State District Owner: Not reported State District: Not reported

1000 REMINGTON BLVD, SUITE 120 Mailing Address:

Mailing City, State, Zip: BOLINGBROOK, IL 60440

Owner Name: **ULTA SALON COSMETICS & FRAGRANCE IN**

Owner Type: Other

JEREMY HOJNICKI Operator Name:

Other Operator Type: Short-Term Generator Activity: No Importer Activity: No Mixed Waste Generator: No Transporter Activity: No Transfer Facility Activity: Nο Recycler Activity with Storage: No Small Quantity On-Site Burner Exemption: No Smelting Melting and Refining Furnace Exemption: No Underground Injection Control: No Off-Site Waste Receipt: No Universal Waste Indicator: Yes Universal Waste Destination Facility: Yes

Federal Universal Waste: No Active Site Fed-Reg Treatment Storage and Disposal Facility: Not reported Active Site Converter Treatment storage and Disposal Facility: Not reported Active Site State-Reg Treatment Storage and Disposal Facility: Not reported

Active Site State-Reg Handler:

Federal Facility Indicator: Not reported

Hazardous Secondary Material Indicator: N S121695949

Distance Elevation Site

e Database(s) EPA ID Number

ULTA BEAUTY 697 (Continued)

1024840302

EDR ID Number

Sub-Part K Indicator: Not reported Commercial TSD Indicator: No

Treatment Storage and Disposal Type: Not reported 2018 GPRA Permit Baseline: Not on the Baseline 2018 GPRA Renewals Baseline: Not on the Baseline Permit Renewals Workload Universe: Not reported Not reported Permit Workload Universe: Permit Progress Universe: Not reported Post-Closure Workload Universe: Not reported Closure Workload Universe: Not reported

202 GPRA Corrective Action Baseline:

Corrective Action Workload Universe:

No Subject to Corrective Action Universe:

No Non-TSDFs Where RCRA CA has Been Imposed Universe:

TSDFs Potentially Subject to CA Under 3004 (u)/(v) Universe:

No TSDFs Only Subject to CA under Discretionary Auth Universe:

No

Corrective Action Priority Ranking: No NCAPS ranking

Environmental Control Indicator:

Institutional Control Indicator:

No
Human Exposure Controls Indicator:

N/A
Groundwater Controls Indicator:

N/A

Operating TSDF Universe:

Full Enforcement Universe:

Not reported

Not reported

Significant Non-Complier Universe: No Unaddressed Significant Non-Complier Universe: No Addressed Significant Non-Complier Universe: No Significant Non-Complier With a Compliance Schedule Universe: No

Financial Assurance Required:
Handler Date of Last Change:
Recognized Trader-Importer:
No
Not reported
20180906
No

Recognized Trader-Exporter:

No Importer of Spent Lead Acid Batteries:

No Exporter of Spent Lead Acid Batteries:

No Recycler Activity Without Storage:

No Manifest Broker:

No Sub-Part P Indicator:

No

Handler - Owner Operator:

Owner/Operator Indicator: Owner

Owner/Operator Name: ULTA SALON COSMETICS & FRAGRANCE IN

Legal Status: Other

Date Became Current: Not reported

Date Ended Current: Not reported

Owner/Operator Address: 1000 REMINGTON BLVD Owner/Operator City, State, Zip: BOLINGBROOK, IL 60440

Owner/Operator Telephone: 630-410-4800
Owner/Operator Telephone Ext: Not reported
Owner/Operator Fax: Not reported
Owner/Operator Email: Not reported

Owner/Operator Indicator: Operator

Owner/Operator Name: JEREMY HOJNICKI

 Legal Status:
 Other

 Date Became Current:
 Not reported

 Date Ended Current:
 Not reported

Owner/Operator Address: 1000 REMINGTON BLVD STE 120

Direction Distance

EDR ID Number Elevation Site Database(s) **EPA ID Number**

ULTA BEAUTY 697 (Continued) 1024840302

Owner/Operator City, State, Zip: BOLINGBROOK, IL 60440

Owner/Operator Telephone: 630-296-1552 Owner/Operator Telephone Ext: Not reported Owner/Operator Fax: Not reported Owner/Operator Email: Not reported

Historic Generators:

20130823 Receive Date:

Handler Name: **ULTA BEAUTY 697**

Federal Waste Generator Description: Not a generator, verified

State District Owner: Not reported

Large Quantity Handler of Universal Waste: No Recognized Trader Importer: No Recognized Trader Exporter: No Spent Lead Acid Battery Importer: No Spent Lead Acid Battery Exporter: No Current Record: Yes

Non Storage Recycler Activity: Not reported Electronic Manifest Broker: Not reported

List of NAICS Codes and Descriptions:

NAICS Code:

NAICS Description: ALL OTHER MISCELLANEOUS STORE RETAILERS (EXCEPT TOBACCO STORES)

Facility Has Received Notices of Violations:

Violations: No Violations Found

Evaluation Action Summary:

Evaluations: No Evaluations Found

ENVIROSTOR S113074882

J76 **TOWNGATE CLEANERS** SW 12625 FREDERICK ST STE I6 1/8-1/4 **MORENO VALLEY, CA 92553**

0.236 mi. 1245 ft. Site 16 of 21 in cluster J

ENVIROSTOR: Relative:

Lower Name: **TOWNGATE CLEANERS** Address: 12625 FREDERICK ST STE I6 Actual: City, State, Zip: MORENO VALLEY, CA 925530000 1623 ft.

Facility ID: 60001956

Status: Refer: 1248 Local Agency

Status Date: 11/24/2014 540057 Site Code:

Voluntary Cleanup Site Type: Site Type Detailed: Voluntary Cleanup

Acres: 0.07 NPL:

Regulatory Agencies: RIVERSIDE COUNTY Lead Agency: RIVERSIDE COUNTY

Program Manager: Not reported Supervisor: Manny Alonzo Cleanup Cypress Division Branch:

Assembly: 61 Senate: 31 VCP

HAZNET

HWTS

N/A

Direction Distance

Elevation Site Database(s) EPA ID Number

TOWNGATE CLEANERS (Continued)

S113074882

EDR ID Number

Special Program: Not reported

Restricted Use: NO

Site Mgmt Req: NONE SPECIFIED Funding: Responsible Party Latitude: 33.93645 Longitude: -117.2621

APN: NONE SPECIFIED Past Use: DRY CLEANING

Potential COC: Tetrachloroethylene (PCE Trichloroethylene (TCE

Confirmed COC: 30022-NO 30027-NO

Potential Description: SOIL, SV

Alias Name: CAL000136063

Alias Type: EPA Identification Number

Alias Name: T10000005207
Alias Type: GeoTracker Global ID

Alias Name: 540057

Alias Type: Project Code (Site Code)

Alias Name: 60001956

Alias Type: Envirostor ID Number

Completed Info:

Completed Area Name: PROJECT WIDE
Completed Sub Area Name: Not reported
Completed Document Type: Consent Agreement
Completed Date: 11/24/2014

Comments: Not reported

Future Area Name: Not reported Future Sub Area Name: Not reported Future Document Type: Not reported Not reported Future Due Date: Schedule Area Name: Not reported Schedule Sub Area Name: Not reported Schedule Document Type: Not reported Schedule Due Date: Not reported Not reported Schedule Revised Date:

VCP:

Name: TOWNGATE CLEANERS
Address: 12625 FREDERICK ST STE I6
City,State,Zip: MORENO VALLEY, CA 925530000

Facility ID: 60001956

Site Type: Voluntary Cleanup
Site Type Detail: Voluntary Cleanup
Site Mgmt. Req.: NONE SPECIFIED

Acres: 0.07 National Priorities List: NO

Cleanup Oversight Agencies: RIVERSIDE COUNTY Lead Agency: RIVERSIDE COUNTY Lead Agency Description: RIVERSIDE COUNTY

Project Manager: Not reported
Supervisor: Manny Alonzo
Division Branch: Cleanup Cypress

 Site Code:
 540057

 Assembly:
 61

 Senate:
 31

Special Programs Code: Not reported

Direction Distance

Elevation Site Database(s) EPA ID Number

TOWNGATE CLEANERS (Continued)

S113074882

EDR ID Number

Status: Refer: 1248 Local Agency

Status Date: 11/24/2014

Restricted Use: NO

Funding: Responsible Party
Lat/Long: 33.93645 / -117.2621
APN: NONE SPECIFIED
Past Use: DRY CLEANING
Potential COC: 30022, 30027
Confirmed COC: 30022-NO,30027-NO

Potential Description: SOIL, SV
Alias Name: CAL000136063

Alias Type: EPA Identification Number

Alias Name: T10000005207
Alias Type: GeoTracker Global ID

Alias Name: 540057

Alias Type: Project Code (Site Code)

Alias Name: 60001956

Alias Type: Envirostor ID Number

Completed Info:

Completed Area Name: PROJECT WIDE
Completed Sub Area Name: Not reported
Completed Document Type: Consent Agreement

Completed Date: 11/24/2014
Comments: Not reported

Future Area Name: Not reported Not reported Future Sub Area Name: Future Document Type: Not reported Future Due Date: Not reported Not reported Schedule Area Name: Schedule Sub Area Name: Not reported Schedule Document Type: Not reported Schedule Due Date: Not reported Not reported Schedule Revised Date:

HAZNET:

Name: TOWNGATE CLEANERS
Address: 12625 FREDERICK ST STE I6

Address 2: Not reported

City,State,Zip: MORENO VALLEY, CA 925530000
Contact: YOUNG JIN HONG/OWNER

Telephone: 9096569780 Mailing Name: Not reported

Mailing Address: 12625 FREDERICK ST STE I6

Year: 2005

 Gepaid:
 CAL000136063

 TSD EPA ID:
 CAT000613893

CA Waste Code: 741 - Liquids with halogenated organic compounds >= 1,000 Mg./L

Disposal Method: H01 - Transfer Station

Tons: 0.475
Year: 2004

 Gepaid:
 CAL000136063

 TSD EPA ID:
 CAT000613893

CA Waste Code:

Direction Distance

EDR ID Number Elevation Site Database(s) **EPA ID Number**

TOWNGATE CLEANERS (Continued)

S113074882

Disposal Method: H01 - Transfer Station

Tons: Not reported

Year: 2004

Gepaid: CAL000136063 TSD EPA ID: CAT000613893

CA Waste Code: 741 - Liquids with halogenated organic compounds >= 1,000 Mg./L

Disposal Method: Tons: 0.19

Year: 2004

CAL000136063 Gepaid: CAT000613893 TSD EPA ID:

CA Waste Code: 741 - Liquids with halogenated organic compounds >= 1,000 Mg./L

Disposal Method: H01 - Transfer Station

Tons: 0.2925

2003 Year:

Gepaid: CAL000136063 TSD EPA ID: CAT000613893

CA Waste Code: 741 - Liquids with halogenated organic compounds >= 1,000 Mg./L

Disposal Method: H01 - Transfer Station

Tons: 0.51

2002 Year:

CAL000136063 Gepaid: TSD EPA ID: CAT000613893

CA Waste Code: 741 - Liquids with halogenated organic compounds >= 1,000 Mg./L

Disposal Method: H01 - Transfer Station

Tons: 0.59

Additional Info:

2003 Year:

Gen EPA ID: CAL000136063

Shipment Date: 20030730

Creation Date: 7/23/2004 13:22:40 Receipt Date: 20030804 Manifest ID: 22639924

Trans EPA ID: TXR000050930 Trans Name: Not reported Trans 2 EPA ID: Not reported Trans 2 Name: Not reported TSDF EPA ID: CAT000613893 Trans Name: Not reported TSDF Alt EPA ID: CAT000613893 TSDF Alt Name: Not reported

Waste Code Description: 741 - Liquids with halogenated organic compounds > 1000 mg/l

RCRA Code: F002

Meth Code: H01 - Transfer Station

Quantity Tons: 0.225 Waste Quantity: 450 Quantity Unit:

Additional Code 1: Not reported Additional Code 2: Not reported Additional Code 3: Not reported

Direction Distance

EDR ID Number Elevation Site Database(s) **EPA ID Number**

TOWNGATE CLEANERS (Continued)

S113074882

Additional Code 4: Not reported Additional Code 5: Not reported

Shipment Date: 20030228

Creation Date: 3/16/2007 18:30:32

Receipt Date: 20030306 Manifest ID: 22109044 Trans EPA ID: TXR000050930 Trans Name: Not reported Trans 2 EPA ID: Not reported Trans 2 Name: Not reported TSDF EPA ID: CAT000613893 Not reported Trans Name: TSDF Alt EPA ID: CAT000613893 TSDF Alt Name: Not reported

Waste Code Description: 741 - Liquids with halogenated organic compounds > 1000 mg/l

F002 RCRA Code:

Meth Code: H01 - Transfer Station

Quantity Tons: 0.285 Waste Quantity: 570 Quantity Unit:

Additional Code 1: Not reported Additional Code 2: Not reported Additional Code 3: Not reported Additional Code 4: Not reported Additional Code 5: Not reported

Additional Info:

Year: 2002

Gen EPA ID: CAL000136063

Shipment Date: 20020709

Creation Date: 2/7/2003 18:31:14 Receipt Date: 20020715 Manifest ID: 21554380 Trans EPA ID: SCR000075150 Trans Name: Not reported Trans 2 EPA ID: Not reported Trans 2 Name: Not reported

TSDF EPA ID: CAT000613893 Not reported Trans Name: TSDF Alt EPA ID: Not reported TSDF Alt Name: Not reported

741 - Liquids with halogenated organic compounds > 1000 mg/l Waste Code Description:

RCRA Code: F002

Meth Code: H01 - Transfer Station

Quantity Tons: 0.34 680 Waste Quantity: Quantity Unit:

Additional Code 1: Not reported Additional Code 2: Not reported Additional Code 3: Not reported Additional Code 4: Not reported Additional Code 5: Not reported

Shipment Date: 20020328

Creation Date: 7/22/2002 18:32:38

Direction
Distance

Elevation Site Database(s) EPA ID Number

TOWNGATE CLEANERS (Continued)

S113074882

EDR ID Number

Receipt Date: 20020405 Manifest ID: 21572430 Trans EPA ID: SCR000075150 Trans Name: Not reported Trans 2 EPA ID: Not reported Not reported Trans 2 Name: CAT000613893 TSDF EPA ID: Trans Name: Not reported TSDF Alt EPA ID: Not reported TSDF Alt Name: Not reported

Waste Code Description: 741 - Liquids with halogenated organic compounds > 1000 mg/l

RCRA Code: F002

Meth Code: H01 - Transfer Station

Quantity Tons: 0.25
Waste Quantity: 500
Quantity Unit: P

Additional Code 1: Not reported Additional Code 2: Not reported Additional Code 3: Not reported Additional Code 4: Not reported Additional Code 5: Not reported

Additional Info:

Year: 2004

Gen EPA ID: CAL000136063

Shipment Date: 20040910

Creation Date: 12/22/2004 18:31:08

 Receipt Date:
 20040917

 Manifest ID:
 23727288

 Trans EPA ID:
 TXR000050930

Trans Name: SAFETY-KLEEN SYSTEMS INC

Trans 2 EPA ID: Not reported
Trans 2 Name: Not reported
TSDF EPA ID: CAT000613893

Trans Name: SAFETY-KLEEN SYSTEMS INC

TSDF Alt EPA ID: CAT000613893
TSDF Alt Name: Not reported
Waste Code Description: - Not reported
RCRA Code: Not reported

Meth Code: H01 - Transfer Station

Quantity Tons: Not reported Waste Quantity: Not reported Quantity Unit: Not reported Additional Code 1: Not reported Additional Code 2: Not reported Additional Code 3: Not reported Additional Code 4: Not reported Additional Code 5: Not reported

Shipment Date: 20040910

Creation Date: 12/22/2004 18:31:08

 Receipt Date:
 20040917

 Manifest ID:
 23727288

 Trans EPA ID:
 TXR000050930

Trans Name: SAFETY-KLEEN SYSTEMS INC

Trans 2 EPA ID: Not reported

Direction Distance

EDR ID Number Elevation Site Database(s) **EPA ID Number**

TOWNGATE CLEANERS (Continued)

S113074882

Trans 2 Name: Not reported TSDF EPA ID: CAT000613893

SAFETY-KLEEN SYSTEMS INC Trans Name:

TSDF Alt EPA ID: CAT000613893 TSDF Alt Name: Not reported

741 - Liquids with halogenated organic compounds > 1000 mg/l Waste Code Description:

F002 RCRA Code:

Meth Code: - Not reported

Quantity Tons: 0.19 Waste Quantity: 380 **Quantity Unit:**

Additional Code 1: Not reported Additional Code 2: Not reported Additional Code 3: Not reported Additional Code 4: Not reported Additional Code 5: Not reported

Shipment Date: 20040413

Creation Date: 10/14/2004 7:49:48

Receipt Date: 20040423 Manifest ID: 23342612 Trans EPA ID: TXR000050930

Trans Name: SAFETY-KLEEN SYSTEMS INC

Trans 2 EPA ID: Not reported Trans 2 Name: Not reported TSDF EPA ID: CAT000613893

Trans Name: SAFETY-KLEEN SYSTEMS INC

TSDF Alt EPA ID: CAT000613893 TSDF Alt Name: Not reported

741 - Liquids with halogenated organic compounds > 1000 mg/l Waste Code Description:

RCRA Code: F002

Meth Code: H01 - Transfer Station

Quantity Tons: 0.15 Waste Quantity: 300 **Quantity Unit:**

Additional Code 1: Not reported Additional Code 2: Not reported Additional Code 3: Not reported Additional Code 4: Not reported Additional Code 5: Not reported

Shipment Date: 20040115 Creation Date: 8/13/2004 7:53:20

Receipt Date: 20040122 Manifest ID: 23009259 Trans EPA ID: TXR000050930

Trans Name: SAFETY-KLEEN SYSTEMS INC

Trans 2 EPA ID: Not reported Trans 2 Name: Not reported TSDF EPA ID: CAT000613893

Trans Name: SAFETY-KLEEN SYSTEMS INC

TSDF Alt EPA ID: CAT000613893 TSDF Alt Name: Not reported

741 - Liquids with halogenated organic compounds > 1000 mg/l Waste Code Description:

RCRA Code: F002

Meth Code: H01 - Transfer Station

Quantity Tons: 0.095

Direction Distance

Elevation Site Database(s) EPA ID Number

TOWNGATE CLEANERS (Continued)

S113074882

EDR ID Number

Waste Quantity: 190
Quantity Unit: P

Additional Code 1: Not reported Additional Code 2: Not reported Additional Code 3: Not reported Additional Code 4: Not reported Additional Code 5: Not reported

 Shipment Date:
 20040115

 Creation Date:
 8/13/2004 7:53:20

 Receipt Date:
 20040122

 Manifest ID:
 23009259

 Trans EPA ID:
 TXR000050930

Trans Name: SAFETY-KLEEN SYSTEMS INC

Trans 2 EPA ID:
Not reported
Trans 2 Name:
Not reported
TSDF EPA ID:
CAT000613893

Trans Name: SAFETY-KLEEN SYSTEMS INC

TSDF Alt EPA ID: CAT000613893
TSDF Alt Name: Not reported

Waste Code Description: 741 - Liquids with halogenated organic compounds > 1000 mg/l

RCRA Code: F002

Meth Code: H01 - Transfer Station

Quantity Tons: 0.0475
Waste Quantity: 95
Quantity Unit: P

Additional Code 1: Not reported Additional Code 2: Not reported Additional Code 3: Not reported Additional Code 4: Not reported Additional Code 5: Not reported Not reported

Additional Info:

Year: 2005

Gen EPA ID: CAL000136063

 Shipment Date:
 20050622

 Creation Date:
 9/16/2005 18:31:41

 Receipt Date:
 20050630

 Manifest ID:
 24361279

 Trans EPA ID:
 TXR000050930

Trans Name: SAFETY-KLEEN SYSTEMS INC

Trans 2 EPA ID: Not reported
Trans 2 Name: Not reported
TSDF EPA ID: CAT000613893

Trans Name: SAFETY-KLEEN SYSTEMS INC

TSDF Alt EPA ID: CAT000613893
TSDF Alt Name: Not reported

Waste Code Description: 741 - Liquids with halogenated organic compounds > 1000 mg/l

RCRA Code: F002

Meth Code: H01 - Transfer Station

Quantity Tons: 0.095
Waste Quantity: 190
Quantity Unit: P

Additional Code 1: Not reported Additional Code 2: Not reported Additional Code 3: Not reported

Direction Distance Elevation

levation Site Database(s) EPA ID Number

TOWNGATE CLEANERS (Continued)

S113074882

EDR ID Number

Additional Code 4: Not reported Additional Code 5: Not reported

 Shipment Date:
 20050622

 Creation Date:
 9/16/2005 18:31:41

 Receipt Date:
 20050630

 Manifest ID:
 24361279

 Trans EPA ID:
 TXR000050930

Trans Name: SAFETY-KLEEN SYSTEMS INC

Trans 2 EPA ID: Not reported
Trans 2 Name: Not reported
TSDF EPA ID: CAT000613893

Trans Name: SAFETY-KLEEN SYSTEMS INC

TSDF Alt EPA ID: CAT000613893
TSDF Alt Name: Not reported

Waste Code Description: 741 - Liquids with halogenated organic compounds > 1000 mg/l

RCRA Code: F002

Meth Code: H01 - Transfer Station

Quantity Tons:0.095Waste Quantity:190Quantity Unit:P

Additional Code 1:

Additional Code 2:

Additional Code 3:

Additional Code 4:

Additional Code 4:

Additional Code 5:

Not reported

Not reported

Not reported

Shipment Date: 20050406

Creation Date: 7/21/2005 18:31:13

 Receipt Date:
 20050411

 Manifest ID:
 24262508

 Trans EPA ID:
 TXR000050930

Trans Name: SAFETY-KLEEN SYSTEMS INC

Trans 2 EPA ID: Not reported
Trans 2 Name: Not reported
TSDF EPA ID: CAT000613893

Trans Name: SAFETY-KLEEN SYSTEMS INC

TSDF Alt EPA ID: CAT000613893
TSDF Alt Name: Not reported

Waste Code Description: 741 - Liquids with halogenated organic compounds > 1000 mg/l

RCRA Code: F002

Meth Code: H01 - Transfer Station

Quantity Tons:0.095Waste Quantity:190Quantity Unit:P

Additional Code 1: Not reported
Additional Code 2: Not reported
Additional Code 3: Not reported
Additional Code 4: Not reported
Additional Code 5: Not reported

Shipment Date: 20050406

Creation Date: 7/21/2005 18:31:13

 Receipt Date:
 20050411

 Manifest ID:
 24262508

 Trans EPA ID:
 TXR000050930

Trans Name: SAFETY-KLEEN SYSTEMS INC

Direction Distance

Elevation Site Database(s) EPA ID Number

TOWNGATE CLEANERS (Continued)

S113074882

EDR ID Number

Trans 2 EPA ID:

Trans 2 Name:

TSDF EPA ID:

Not reported

Not reported

CAT000613893

Trans Name: SAFETY-KLEEN SYSTEMS INC

TSDF Alt EPA ID: CAT000613893
TSDF Alt Name: Not reported

Waste Code Description: 741 - Liquids with halogenated organic compounds > 1000 mg/l

RCRA Code: F002

Meth Code: H01 - Transfer Station

Quantity Tons:0.19Waste Quantity:380Quantity Unit:P

Additional Code 1: Not reported Additional Code 2: Not reported Additional Code 3: Not reported Additional Code 4: Not reported Additional Code 5: Not reported

HWTS:

Name: TOWNGATE CLEANERS
Address: 12625 FREDERICK ST STE I6

Address 2: Not reported

City, State, Zip: MORENO VALLEY, CA 92553

 EPA ID:
 CAL000136063

 Inactive Date:
 06/30/1998

 Create Date:
 08/12/1997

 Last Act Date:
 Not reported

 Mailing Name:
 Not reported

Mailing Address: 12625 FREDERICK ST STE I6

Mailing Address 2: Not reported

Mailing City, State, Zip: MORENO VALLEY, CA 925530000

Owner Name: YOUNG JIN HONG

Owner Address: 12625 FREDERICK ST STE I6

Owner Address 2: Not reported

Owner City,State,Zip: MORENO VALLEY, CA 925530000
Contact Name: YOUNG JIN HONG/OWNER
Contact Address: INACT PER 98VQ FINAL NOTICE

Contact Address 2: Not reported

City, State, Zip: MORENO VALLEY, CA 925530000

Facility Status: Inactive
Facility Type: PERMANENT
Category: STATE
Latitude: 33.937901
Longitude: -117.261504

NAICS:

EPA ID: CAL000136063

Create Date: 2005-09-27 15:01:35.000

NAICS Code: 81232

NAICS Description: Drycleaning and Laundry Services (except Coin-Operated)

 Issued EPA ID Date:
 1997-08-12 00:00:00

 Inactive Date:
 1998-06-30 00:00:00

 Facility Name:
 TOWNGATE CLEANERS

 Facility Address:
 12625 FREDERICK ST STE I6

Facility Address 2: Not reported
Facility City: MORENO VALLEY
Facility County: Not reported

Direction Distance

EDR ID Number Elevation Site Database(s) **EPA ID Number**

TOWNGATE CLEANERS (Continued)

S113074882

Facility State: CA

925530000 Facility Zip:

J77 **EXXONMOBIL OIL CORP.** 1007200250 RCRA-SQG SW 12625 FREDRICK STREET CAL000080837

1/8-1/4 **MORENO VALLEY, CA 92553**

0.236 mi.

1245 ft. Site 17 of 21 in cluster J

RCRA-SQG: Relative:

Lower Date Form Received by Agency: 20020228

Handler Name: EXXONMOBIL OIL CORP. Actual:

12625 FREDRICK STREET Handler Address: 1623 ft. Handler City, State, Zip: MORENO VALLEY, CA 92553

EPA ID: CAL000080837 Contact Name: JOHN HOOVER Contact Address: Not reported Contact City, State, Zip: Not reported Contact Telephone: 800-253-8054 Contact Fax: Not reported Contact Email: Not reported Not reported

Contact Title: EPA Region: 09 Land Type: Private

Federal Waste Generator Description: **Small Quantity Generator**

Non-Notifier: Not reported Biennial Report Cycle: Not reported Accessibility: Not reported Active Site Indicator: Handler Activities State District Owner: Not reported State District: Not reported

WEST BAYAUD AVE. Mailing Address: Mailing City, State, Zip: LAKEWOOD, CO 80228 Owner Name: EXXONMOBIL OIL CORP.

Owner Type: Private Operator Name: Not reported Operator Type: Not reported

Short-Term Generator Activity: No Importer Activity: No Mixed Waste Generator: No Transporter Activity: No Transfer Facility Activity: No Recycler Activity with Storage: Nο Small Quantity On-Site Burner Exemption: No Smelting Melting and Refining Furnace Exemption: No **Underground Injection Control:** No Off-Site Waste Receipt: No Universal Waste Indicator: No Universal Waste Destination Facility: No Federal Universal Waste: No

Active Site Fed-Reg Treatment Storage and Disposal Facility: Not reported Active Site Converter Treatment storage and Disposal Facility: Not reported Active Site State-Reg Treatment Storage and Disposal Facility: Not reported Active Site State-Reg Handler:

Federal Facility Indicator: Not reported

Hazardous Secondary Material Indicator:

Sub-Part K Indicator: Not reported

Distance EDR ID Number
Elevation Site EDR ID Number
Database(s) EPA ID Number

EXXONMOBIL OIL CORP. (Continued)

1007200250

Commercial TSD Indicator: No

Treatment Storage and Disposal Type: Not reported 2018 GPRA Permit Baseline: Not on the Baseline 2018 GPRA Renewals Baseline: Not on the Baseline Permit Renewals Workload Universe: Not reported Permit Workload Universe: Not reported Permit Progress Universe: Not reported Post-Closure Workload Universe: Not reported Closure Workload Universe: Not reported

202 GPRA Corrective Action Baseline:

Corrective Action Workload Universe:

No Subject to Corrective Action Universe:

No Non-TSDFs Where RCRA CA has Been Imposed Universe:

TSDFs Potentially Subject to CA Under 3004 (u)/(v) Universe:

No TSDFs Only Subject to CA under Discretionary Auth Universe:

No

Corrective Action Priority Ranking: No NCAPS ranking

Environmental Control Indicator:

Institutional Control Indicator:

Human Exposure Controls Indicator:

Groundwater Controls Indicator:

N/A

Operating TSDF Universe:

Full Enforcement Universe:

Not reported
Not reported

Significant Non-Complier Universe: No Unaddressed Significant Non-Complier Universe: No Addressed Significant Non-Complier Universe: No Significant Non-Complier With a Compliance Schedule Universe: No

Financial Assurance Required:

Handler Date of Last Change:

Not reported
20060905

 Recognized Trader-Importer:
 No

 Recognized Trader-Exporter:
 No

 Importer of Spent Lead Acid Batteries:
 No

 Exporter of Spent Lead Acid Batteries:
 No

 Recycler Activity Without Storage:
 No

 Manifest Broker:
 No

 Sub-Part P Indicator:
 No

Biennial: List of Years

Year: 2001

Click Here for Biennial Reporting System Data:

Hazardous Waste Summary:

Waste Code: D001

Waste Description: IGNITABLE WASTE

Handler - Owner Operator:

Owner/Operator Indicator: Owner

Owner/Operator Name: EXXONMOBIL OIL CORP.

Legal Status: Private Date Became Current: 20020531 Date Ended Current: Not reported Owner/Operator Address: Not reported Not reported Owner/Operator City, State, Zip: Owner/Operator Telephone: Not reported Owner/Operator Telephone Ext: Not reported Owner/Operator Fax: Not reported

Direction Distance

Elevation Site Database(s) EPA ID Number

EXXONMOBIL OIL CORP. (Continued)

1007200250

EDR ID Number

Owner/Operator Email: Not reported

Owner/Operator Indicator: Owner

Owner/Operator Name: EXXONMOBIL OIL CORP.

Legal Status: Private Date Became Current: 20020531 Date Ended Current: Not reported Owner/Operator Address: Not reported Owner/Operator City, State, Zip: Not reported Owner/Operator Telephone: Not reported Owner/Operator Telephone Ext: Not reported Owner/Operator Fax: Not reported Owner/Operator Email: Not reported

Historic Generators:

Receive Date: 20020228

Handler Name: EXXONMOBIL OIL CORP.

Federal Waste Generator Description: Small Quantity Generator

State District Owner: Not reported

Large Quantity Handler of Universal Waste:

Recognized Trader Importer:

No
Recognized Trader Exporter:

No
Spent Lead Acid Battery Importer:

No
Spent Lead Acid Battery Exporter:

No
Current Record:

Yes

Non Storage Recycler Activity: Not reported Electronic Manifest Broker: Not reported

Receive Date: 20020228

Handler Name: EXXONMOBIL OIL CORP.

Federal Waste Generator Description: Large Quantity Generator

State District Owner: Not reported

Large Quantity Handler of Universal Waste: No Recognized Trader Importer: No Recognized Trader Exporter: No Spent Lead Acid Battery Importer: No Spent Lead Acid Battery Exporter: No Current Record: No

Non Storage Recycler Activity:

Electronic Manifest Broker:

Not reported
Not reported

List of NAICS Codes and Descriptions:

NAICS Code: 44711

NAICS Description: GASOLINE STATIONS WITH CONVENIENCE STORES

Facility Has Received Notices of Violations:

Violations: No Violations Found

Evaluation Action Summary:

Evaluations: No Evaluations Found

Direction Distance

EDR ID Number Elevation Site Database(s) **EPA ID Number**

J78 **MOBIL SERVICE STATION #18-GOY** UST U004349169 SW N/A

12625 FREDERICK ST **MORENO VALLEY, CA 92553**

1/8-1/4 0.236 mi.

1245 ft. Site 18 of 21 in cluster J

UST: Relative: Lower

MOBIL SERVICE STATION #18-GOY Name:

Actual: 1623 ft. Address: 12625 FREDERICK ST City,State,Zip: MORENO VALLEY, CA 92553

Facility ID:

Permitting Agency: RIVERSIDE COUNTY

CERSID: Not reported 33.9383223 Latitude: -117.260366 Longitude:

J79 **TOWNGATE CLEANERS INC** DRYCLEANERS \$105266138

SW 12625 FREDERICK ST STE I6 1/8-1/4 **MORENO VALLEY, CA 92553**

0.236 mi.

1245 ft. Site 19 of 21 in cluster J

Relative: DRYCLEANERS:

Lower Name:

TOWNGATE CLEANERS INC Address: 12625 FREDERICK ST STE I6 Actual: City,State,Zip: MORENO VALLEY, CA 925535235 1623 ft.

EPA Id: CAL000299040

NAICS Code: 81232

NAICS Description: Drycleaning and Laundry Services (except Coin-Operated)

SIC Code: 7211

SIC Description: Power Laundries, Family and Commercial

Create Date: 10/03/2005 Facility Active: No Inactive Date: 06/30/2013 Facility Addr2: Not reported

Owner Name: SHIN BONG JOO 1709 REDWOOD WAY Owner Address: Owner Address 2: Not reported

Owner Telephone: 9099812755 SHIN BONG JOO Contact Name: Contact Address: 37 COPPER LEAF Contact Address 2: Not reported Contact Telephone: 7144179388

Contact Fax:

Mailing Name: Not reported

Mailing Address 1: 12625 FREDERICK ST STE I6

Mailing Address 2: Not reported Mailing City: MORENO VALLEY

Mailing State: CA Mailing Zip: 925535235 Owner Fax: 0

Region Code: 4 Latitude: 33.937899 Longitude: -117.261504

Name: TOWNGATE CLEANERS Address: 12625 FREDERICK ST STE I6 City,State,Zip: MORENO VALLEY, CA 925530000

CAL000136063 EPA Id:

NAICS Code: 81232 N/A

Direction Distance

EDR ID Number Elevation Site **EPA ID Number** Database(s)

TOWNGATE CLEANERS INC (Continued)

S105266138

NAICS Description: Drycleaning and Laundry Services (except Coin-Operated)

SIC Code: 7211

SIC Description: Power Laundries, Family and Commercial

Create Date: 08/12/1997 Facility Active: No

Inactive Date: 06/30/1998 Not reported Facility Addr2: Owner Name: YOUNG JIN HONG

Owner Address: 12625 FREDERICK ST STE I6

Owner Address 2: Not reported Owner Telephone: 9096569780

YOUNG JIN HONG/OWNER Contact Name: **INACT PER 98VQ FINAL NOTICE** Contact Address:

Contact Address 2: - BATCH 4/27 Contact Telephone: 9096569780 Contact Fax: Not reported Mailing Name: Not reported

Mailing Address 1: 12625 FREDERICK ST STE I6

Mailing Address 2: Not reported MORENO VALLEY Mailing City:

Mailing State: CA

Mailing Zip: 925530000 Owner Fax: Not reported Region Code: Latitude: 33.937901

Longitude: -117.261504

ROSS DRESS FOR LESS #0177 J80 RCRA NonGen / NLR 1024844722 SW 12625 FREDERICK ST STE C5 CAL000397373

1/8-1/4 **MORENO VALLEY, CA 92553**

0.236 mi.

1245 ft. Site 20 of 21 in cluster J Relative: RCRA NonGen / NLR:

Lower Date Form Received by Agency: 20140604

Handler Name: ROSS DRESS FOR LESS #0177 Actual:

1623 ft. Handler Address: 12625 FREDERICK ST STE C5 Handler City, State, Zip: MORENO VALLEY, CA 92553-5216

EPA ID: CAL000397373 KATHY HATCH Contact Name: Contact Address: 5130 HACIENDA DR Contact City, State, Zip: DUBLIN, CA 94568 Contact Telephone: 925-965-4015 Contact Fax: 925-965-4183

ERIC.GUARD@ROS.COM Contact Email:

Contact Title: Not reported

EPA Region: 09

Land Type: Not reported

Federal Waste Generator Description: Not a generator, verified

Not reported Non-Notifier: Biennial Report Cycle: Not reported Accessibility: Not reported Active Site Indicator: Handler Activities State District Owner: Not reported State District: Not reported

5151 SAN FELIPE ST STE 1000 Mailing Address:

Mailing City, State, Zip: HOUSTON, TX 77056

Owner Name: ROSS DRESS FOR LESS INC

Distance Elevation Site

Site Database(s) EPA ID Number

ROSS DRESS FOR LESS #0177 (Continued)

1024844722

EDR ID Number

Owner Type: Other

Operator Name: KATHY HATCH

Operator Type: Other Short-Term Generator Activity: No Importer Activity: No Mixed Waste Generator: No Transporter Activity: No Transfer Facility Activity: Nο Recycler Activity with Storage: No Small Quantity On-Site Burner Exemption: No Smelting Melting and Refining Furnace Exemption: No No

Underground Injection Control:

Off-Site Waste Receipt:

Universal Waste Indicator:

Universal Waste Destination Facility:

Federal Universal Waste:

No

Active Site Fed-Reg Treatment Storage and Disposal Facility:
Active Site Converter Treatment storage and Disposal Facility:
Active Site State-Reg Treatment Storage and Disposal Facility:
Not reported
Not reported

Active Site State-Reg Handler: ---

Federal Facility Indicator: Not reported

Hazardous Secondary Material Indicator: N

Sub-Part K Indicator: Not reported

Commercial TSD Indicator: No

Treatment Storage and Disposal Type:

2018 GPRA Permit Baseline:

2018 GPRA Renewals Baseline:

Permit Renewals Workload Universe:

Permit Workload Universe:

Not reported

Not reported

Not reported

Permit Workload Universe:

Permit Progress Universe:

Post-Closure Workload Universe:

Not reported

Not reported

Not reported

Not reported

Not reported

Not reported

202 GPRA Corrective Action Baseline:

Corrective Action Workload Universe:

Subject to Corrective Action Universe:

No
Non-TSDFs Where RCRA CA has Been Imposed Universe:

TSDFs Potentially Subject to CA Under 3004 (u)/(v) Universe:

No
TSDFs Only Subject to CA under Discretionary Auth Universe:

No

Corrective Action Priority Ranking:

No NCAPS ranking

Environmental Control Indicator: No
Institutional Control Indicator: No
Human Exposure Controls Indicator: N/A
Groundwater Controls Indicator: N/A

Operating TSDF Universe:

Full Enforcement Universe:

Not reported
Not reported

Significant Non-Complier Universe: No Unaddressed Significant Non-Complier Universe: No Addressed Significant Non-Complier Universe: No Significant Non-Complier With a Compliance Schedule Universe: No

Financial Assurance Required:
Handler Date of Last Change:
Recognized Trader-Importer:
No
Recognized Trader-Exporter:
No
Importer of Spent Lead Acid Batteries:
Not reported
20180906
No

Exporter of Spent Lead Acid Batteries: No Recycler Activity Without Storage: No Manifest Broker: No

Direction Distance

EDR ID Number Elevation Site Database(s) **EPA ID Number**

No

Not reported

ROSS DRESS FOR LESS #0177 (Continued)

1024844722

Sub-Part P Indicator:

Handler - Owner Operator:

Owner/Operator Email:

Owner/Operator Indicator: Owner

Owner/Operator Name: ROSS DRESS FOR LESS INC

Legal Status: Other Date Became Current: Not reported **Date Ended Current:** Not reported Owner/Operator Address: 5130 HACIENDA DR Owner/Operator City, State, Zip: **DUBLIN, CA 94568** Owner/Operator Telephone: 925-965-4831 Owner/Operator Telephone Ext: Not reported Owner/Operator Fax: Not reported

Owner/Operator Indicator: Operator Owner/Operator Name: KATHY HATCH

Legal Status: Other Date Became Current: Not reported Date Ended Current: Not reported

5130 HACIENDA DR Owner/Operator Address: Owner/Operator City, State, Zip: **DUBLIN, CA 94568** Owner/Operator Telephone: 925-965-4015 Owner/Operator Telephone Ext: Not reported Owner/Operator Fax: Not reported Owner/Operator Email: Not reported

Historic Generators:

20140604 Receive Date:

ROSS DRESS FOR LESS #0177 Handler Name:

Federal Waste Generator Description: Not a generator, verified

State District Owner: Not reported

Large Quantity Handler of Universal Waste: No Recognized Trader Importer: No Recognized Trader Exporter: No Spent Lead Acid Battery Importer: No Spent Lead Acid Battery Exporter: No Current Record: Yes

Non Storage Recycler Activity: Not reported Electronic Manifest Broker: Not reported

List of NAICS Codes and Descriptions:

NAICS Code: 44814

FAMILY CLOTHING STORES NAICS Description:

Facility Has Received Notices of Violations:

Violations: No Violations Found

Evaluation Action Summary:

No Evaluations Found Evaluations:

Direction Distance

Elevation Site Database(s) EPA ID Number

J81 MOBIL STATION 18-GOY LUST S105180835 SW 12625 FREDERICK ST Cortese N/A

1/8-1/4 MORENO VALLEY, CA 92553

0.236 mi.

1245 ft. Site 21 of 21 in cluster J

 Relative:
 LUST REG 8:

 Lower
 Name:
 MOBIL STATION 18-GOY

 Actual:
 Address:
 12625 FREDERICK ST

 1623 ft.
 City:
 MORENO VALLEY

Region: 8

County: Riverside Regional Board: Santa Ana

Santa Ana Region Facility Status: Case Closed Case Number: 083303816T Local Case Num: 200117290 Case Type: Soil only Substance: Gasoline Qty Leaked: Not reported Abate Method: Not reported Cross Street: TOWNGATE BLVD Enf Type: Not reported Funding: Not reported How Discovered: OM How Stopped: Not reported

Leak Cause: UNK Leak Source: Piping Global ID: T0606599292 How Stopped Date: 3/29/2001 Enter Date: Not reported 4/3/2001 Date Confirmation of Leak Began: Date Preliminary Assessment Began: Not reported Discover Date: 4/3/2001 **Enforcement Date:** Not reported Close Date: 12/11/2002 Date Prelim Assessment Workplan Submitted: Not reported

Date Prelim Assessment Workplan Submitted:
Date Pollution Characterization Began:
Not reported
Date Remediation Plan Submitted:
Not reported
Date Remedial Action Underway:
Not reported
Date Post Remedial Action Monitoring:
Not reported
Enter Date:
GW Qualifies:
Not reported
Not reported
Soil Qualifies:
=

Operator: Not reported Facility Contact: Not reported Interim: Not reported Oversite Program: LUST Latitude: 33.938582 Longitude: -117.261664

MTBE Date:

Max MTBE GW:

MTBE Concentration:

Max MTBE Soil:

.11

MTBE Fuel:

MTBE Tested: MTBE Detected. Site tested for MTBE & MTBE detected

MTBE Class: *
Staff: RS
Staff Initials: SCB

Lead Agency: Local Agency

EDR ID Number

CERS

Direction Distance

Elevation Site Database(s) EPA ID Number

MOBIL STATION 18-GOY (Continued)

S105180835

EDR ID Number

Local Agency: 33000L

Hydr Basin #: SAN JACINTO (8-5)
Beneficial: Not reported
Priority: Not reported
Cleanup Fund Id: Not reported
Work Suspended: Not reported
Summary: Haz Mat incident report filed: RE-PIPE

CORTESE:

Name: MOBIL STATION 18-GOY
Address: 12625 FREDERICK ST
City,State,Zip: MORENO VALLEY, CA 92553

Region: CORTESE
Envirostor Id: Not reported
Global ID: T0606599292

Site/Facility Type: LUST CLEANUP SITE

Cleanup Status: COMPLETED - CASE CLOSED

Status Date: Not reported Site Code: Not reported Latitude: Not reported Not reported Longitude: Owner: Not reported Enf Type: Not reported Swat R: Not reported Flag: active Order No: Not reported Waste Discharge System No: Not reported Effective Date: Not reported Region 2: Not reported WID Id: Not reported Solid Waste Id No: Not reported Waste Management Uit Name: Not reported File Name: Active Open

CERS:

 Name:
 DEL TACO 240

 Address:
 12625 FREDERICK ST.

 City,State,Zip:
 MORENO VALLEY, CA 92553

 Site ID:
 576733

 CERS ID:
 10876156

CERS Description: Chemical Storage Facilities

Violations:

 Site ID:
 576733

 Site Name:
 Del Taco 240

 Violation Date:
 05-27-2021

Citation: HSC 6.95 25505(c) - California Health and Safety Code, Chapter 6.95,

Section(s) 25505(c)

Violation Description: Failure to have a business plan readily available to personnel of the

business or the unified program facility with responsibilities for

emergency response or training.

Violation Notes: Returned to compliance on 08/11/2021. OBSERVATION: Facility personnel

were unable to access/locate a current copy of the business plan

during the inspection. CORRECTIVE ACTION: Owner/operator shall ensure

a current copy of the hazardous materials business plan is readily

available on site at all times when the facility is staffed.

Violation Division: Riverside County Department of Env Health

Direction Distance Elevation

vation Site Database(s) EPA ID Number

MOBIL STATION 18-GOY (Continued)

S105180835

EDR ID Number

Violation Program: HMRRP Violation Source: CERS,

 Site ID:
 576733

 Site Name:
 Del Taco 240

 Violation Date:
 05-27-2021

Citation: HSC 6.95 25508(a)(3) - California Health and Safety Code, Chapter

6.95, Section(s) 25508(a)(3)

Violation Description: Failure to establish and electronically submit an adequate training

program in safety procedures in the event of a release or threatened

release of a hazardous material.

Violation Notes: Returned to compliance on 08/10/2021. OBSERVATION: All new staff

on-site and no training records observed. CORRECTIVE ACTION: Owner/operator shall provide training to all employees who handle. Documentation shall be retained and be made available for inspection for a minimum period of 3 years from the date of the training.

for a minimum period of 3 years from the date of the training. Documentation can be emailed to: rsgarcia@rivco.org, faxed to:

951-791-1778, or I can stop by to review in-person.

Violation Division: Riverside County Department of Env Health

Violation Program: HMRRP Violation Source: CERS,

 Site ID:
 576733

 Site Name:
 Del Taco 240

 Violation Date:
 05-27-2021

Citation: HSC 6.95 25508(a)(3) - California Health and Safety Code, Chapter

6.95, Section(s) 25508(a)(3)

Violation Description: Failure to complete and electronically submit the Business Activities

Page and/or Business Owner Operator Identification Page.

Violation Notes: Returned to compliance on 08/10/2021. OBSERVATION: The Business

Activities and Owner/operator pages were not submitted in the statewide information management system (e.g. CERS) at

http://cers.calepa.ca.gov. CORRECTIVE ACTION: Owner/operator shall complete and submit Business Activities and Owner/operator pages in the statewide information management system (e.g. CERS) at

http://cers.calepa.ca.gov.

Violation Division: Riverside County Department of Env Health

Violation Program: HMRRP Violation Source: CERS,

 Site ID:
 576733

 Site Name:
 Del Taco 240

 Violation Date:
 05-27-2021

Citation: HSC 6.95 25508(a)(1) - California Health and Safety Code, Chapter

6.95, Section(s) 25508(a)(1)

Violation Description: Failure to complete and electronically submit a business plan when

storing/handling a hazardous material at or above reportable

quantities

Violation Notes: Returned to compliance on 08/10/2021. OBSERVATION: A complete business

plan has not been submitted into the statewide information management system. CORRECTIVE ACTION: Owner/operator shall submit a complete Business Plan into the statewide information management system (e.g. CERS) at http://cers.calepa.ca.gov. Should repeat non-compliance continue further enforcement from this department will ensue.

Violation Division: Riverside County Department of Env Health

Violation Program: HMRRP Violation Source: CERS,

Distance

Elevation Site Database(s) EPA ID Number

MOBIL STATION 18-GOY (Continued)

S105180835

EDR ID Number

 Site ID:
 576733

 Site Name:
 Del Taco 240

 Violation Date:
 05-27-2021

Citation: HSC 6.95 25508(a)(3) - California Health and Safety Code, Chapter

6.95, Section(s) 25508(a)(3)

Violation Description: Failure to complete and electronically submit a site map with all

required content.

Violation Notes: Returned to compliance on 08/10/2021. OBSERVATION: No site map

submitted into the statewide information management system. CORRECTIVE ACTION: Owner/operator shall complete an annotated site map which includes all elements outlined in CA Health and Safety Code: north orientation, loading areas, internal roads, adjacent streets, storm and sewer drain, access and exit points, emergency shut offs, evacuation staging areas, hazardous material handling and storage areas, and emergency response equipment. Submit site map into the

statewide information management system (e.g. CERS) at

http://cers.calepa.ca.gov.

Violation Division: Riverside County Department of Env Health

Violation Program: HMRRP Violation Source: CERS,

 Site ID:
 576733

 Site Name:
 Del Taco 240

 Violation Date:
 05-27-2021

Citation: HSC 6.95 25507 - California Health and Safety Code, Chapter 6.95,

Section(s) 25507

Violation Description: Failure to adequately establish and implement a business plan when

storing/handling a hazardous material at or above reportable

quantities.

Violation Notes: Returned to compliance on 08/11/2021. OBSERVATION: A business plan has

not been established. CORRECTIVE ACTION: Owner/operator shall establish a hazardous materials business plan and submit a new copy in

the statewide information management system (e.g. CERS) at http://cers.calepa.ca.gov. Should repeat non-compliance continue

further enforcement from this department will ensue.

Violation Division: Riverside County Department of Env Health

Violation Program: HMRRP Violation Source: CERS,

 Site ID:
 576733

 Site Name:
 Del Taco 240

 Violation Date:
 08-11-2021

 Citation:
 Un-Specified

Violation Description: Business Plan Program - Administration/Documentation - General Local

Ordinance

Violation Notes: Returned to compliance on 08/11/2021. OBSERVATION: Owner/ operator

failed to maintain Safety Data Sheets for liquid carbon dioxidel

stored on site. CORRECTIVE ACTION: Owner/operator shall have Safety

Data Sheets as defined in Title 8 CCR, readily accessible or

maintained on site for each hazardous material stored/handled at the

facility.

Violation Division: Riverside County Department of Env Health

Violation Program: HMRRP Violation Source: CERS,

Site ID: 576733
Site Name: Del Taco 240

Direction Distance

Elevation Site Database(s) EPA ID Number

MOBIL STATION 18-GOY (Continued)

S105180835

EDR ID Number

Violation Date: 05-27-2021

Citation: HSC 6.95 25508(a)(3) - California Health and Safety Code, Chapter

6.95, Section(s) 25508(a)(3)

Violation Description: Failure to complete and electronically submit hazardous material

inventory information for all reportable hazardous materials on site

at or above reportable quantities.

Violation Notes: Returned to compliance on 08/10/2021. OBSERVATION: The most recent

business plan submission in the statewide information management system (CERS) failed to contain a chemical inventory description page for Carbon Dioxide. CORRECTIVE ACTION: Owner/operator shall complete a chemical inventory page for all reportable hazardous materials on site and submit to the statewide information management system (e.g. CERS)

at http://cers.calepa.ca.gov.

Violation Division: Riverside County Department of Env Health

Violation Program: HMRRP Violation Source: CERS,

 Site ID:
 576733

 Site Name:
 Del Taco 240

 Violation Date:
 05-27-2021

Citation: HSC 6.95 25508(a)(3) - California Health and Safety Code, Chapter

6.95, Section(s) 25508(a)(3)

Violation Description: Failure to establish and electronically submit an adequate emergency

response plan and procedures for a release or threatened release of a

hazardous material.

Violation Notes: Returned to compliance on 08/10/2021. OBSERVATION: No emergency

response plans and procedures were submitted in the statewide information management system (CERS) at http://cers.calepa.gov.

CORRECTIVE ACTION: Owner/operator shall update the emergency response

plans and procedures. The following must be included: immediate notification contacts to the appropriate local emergency response personnel and to the unified program agency, procedures for the mitigation of a release or threatened release to minimize any

potential harm or damage to persons, property, or the environment, and evacuation plans and procedures that includes immediate notice for the

business site. Should repeat non-compliance continue further

enforcement from this department will ensue. Riverside County Department of Env Health

Violation Program: HMRRP Violation Source: CERS,

Violation Division:

 Site ID:
 576733

 Site Name:
 Del Taco 240

 Violation Date:
 05-27-2021

 Citation:
 Un-Specified

Violation Description: Business Plan Program - Administration/Documentation - General Local

Ordinance

Violation Notes: Returned to compliance on 08/11/2021. OBSERVATION: Owner/ operator

failed to maintain Safety Data Sheets for all hazardous material stored on site. Specifically, the Safety Data Sheet for Carbon Dioxide was not available on site. CORRECTIVE ACTION: Owner/operator shall have Safety Data Sheets as defined in Title 8 CCR, readily accessible or maintained on site for each hazardous material stored/handled at

the facility.

Violation Division: Riverside County Department of Env Health

Violation Program: HMRRP Violation Source: CERS,

Distance

Elevation Site Database(s) EPA ID Number

MOBIL STATION 18-GOY (Continued)

S105180835

EDR ID Number

Evaluation:

Eval General Type: Other/Unknown
Eval Date: 05-27-2021
Violations Found: Yes

Eval Type: Other, not routine, done by local agency
Eval Notes: Facility recently underwent new staff change.
Eval Division: Riverside County Department of Env Health

Eval Program: HMRRP Eval Source: CERS,

Eval General Type: Other/Unknown Eval Date: 08-11-2021

Violations Found: Yes

Eval Type: Other, not routine, done by local agency

Eval Notes: Re inspection following original inspection on 3/12/21 and

reinspection on 5/27/21. Please note: Pursuant to the form provided during reinspection today. If violations are not corrected within 7 days you will be billed for reinspection and enforcement action may

occur.

Eval Division: Riverside County Department of Env Health

Eval Program: HMRRP Eval Source: CERS,

Affiliation:

Affiliation Type Desc: Facility Mailing Address
Entity Name: Mailing Address
Entity Title: Not reported
Affiliation Address: 12625 Frederick St.
Affiliation City: Moreno Valley

Affiliation State: CA

Affiliation Country: Not reported Affiliation Zip: 92553
Affiliation Phone: ,

Affiliation Type Desc: Property Owner

Entity Name: Tumon Bay Resort & Spa, LLC a Guam limited liability company

Entity Title: Not reported

Affiliation Address: 17542 E. 17th Street Suite 420

Affiliation City: Tustin
Affiliation State: CA

Affiliation Country: United States
Affiliation Zip: 92781

Affiliation Phone: (714) 573-7780,

Affiliation Type Desc: Legal Owner
Entity Name: Del Taco, LLC
Entity Title: Not reported

Affiliation Address: 25521 Commercentre Dr. 2nd Floor

Affiliation City: Lake Forest

Affiliation State: CA

Affiliation Country: United States
Affiliation Zip: 92630

Affiliation Phone: (949) 462-9300,

Affiliation Type Desc: Parent Corporation

Entity Name: Del Taco

Direction Distance Elevation

tion Site Database(s) EPA ID Number

MOBIL STATION 18-GOY (Continued)

S105180835

EDR ID Number

Entity Title: Not reported
Affiliation Address: Not reported
Affiliation City: Not reported
Affiliation State: Not reported
Affiliation Country: Not reported
Affiliation Zip: Not reported

Affiliation Phone: ,

Affiliation Type Desc: CUPA District

Entity Name: Riverside Cnty Env Health

Entity Title: Not reported

Affiliation Address: 4065 County Circle Drive, Room 104

Affiliation City: Riverside
Affiliation State: CA
Affiliation Country: Not reported
Affiliation Zip: 92503

Affiliation Phone: (951) 358-5055,

Affiliation Type Desc: Document Preparer

Entity Name: Mark Raber
Entity Title: Not reported
Affiliation Address: Not reported
Affiliation City: Not reported
Affiliation State: Not reported
Affiliation Country: Not reported
Affiliation Zip: Not reported

Affiliation Phone: ,

Affiliation Type Desc: Environmental Contact

Entity Name: Mark Raber
Entity Title: Not reported

Affiliation Address: 25521 Commercentre Dr. 2nd Floor

Affiliation City: Lake Forest

Affiliation State: CA

Affiliation Country: Not reported
Affiliation Zip: 92630
Affiliation Phone: ,

Affiliation Type Desc: Identification Signer

Entity Name: Mark Raber

Entity Title: Facilities Special Projects Manager

Affiliation Address: Not reported Affiliation City: Not reported Affiliation State: Not reported Affiliation Country: Not reported Affiliation Zip: Not reported

Affiliation Phone: ,

Affiliation Type Desc: Operator Entity Name: Del Taco 240 Entity Title: Not reported Affiliation Address: Not reported Affiliation City: Not reported Affiliation State: Not reported Affiliation Country: Not reported Affiliation Zip: Not reported Affiliation Phone: (951) 653-4911,

Direction Distance

Elevation Site Database(s) EPA ID Number

82 MORENO VALLEY CLEANERS CPS-SLIC S103978402 ESE 23779 SUNNYMEAD BLVD CERS N/A

1/4-1/2 0.345 mi. 1819 ft.

Relative: SLIC REG 8:

LowerName:MORENO VALLEY CLEANERSActual:Address:23779 SUNNYMEAD BLVD

1644 ft. City: MORENO VALLEY

MORENO VALLEY, CA

Type: Soil
Facility Status: Closed
Staff: WDM
Substance: PCE

Lead Agency: Regional Board
Location Code: Not reported
Thomas Bros Code: Not reported

CPS-SLIC:

Name: MORENO VALLEY CLEANERS
Address: 23779 SUNNYMEAD BOULEVARD

City,State,Zip: MORENO VALLEY, CA

Region: STATE

Facility Status: Completed - Case Closed

 Status Date:
 08/20/1997

 Global Id:
 SLT8R0773960

Lead Agency: SANTA ANA RWQCB (REGION 8)

Lead Agency Case Number: Not reported 33.938934 Longitude: -117.248849

Case Type: Cleanup Program Site

Case Worker: Not reported Local Agency: Not reported RB Case Number: SLT8R077 File Location: Not reported

Potential Media Affected: Soil

Potential Contaminants of Concern: Tetrachloroethylene (PCE)

Site History: Not reported

Click here to access the California GeoTracker records for this facility:

CERS:

Name: MORENO VALLEY CLEANERS
Address: 23779 SUNNYMEAD BOULEVARD

City,State,Zip: MORENO VALLEY, CA

Site ID: 221508

CERS ID: SLT8R0773960
CERS Description: Cleanup Program Site

EDR ID Number

MAP FINDINGS Map ID

Direction Distance

EDR ID Number Elevation Site Database(s) **EPA ID Number**

83 **BEST CLEANERS/MORENO VALLEY ENVIROSTOR** S118098166 NNW 11875 PIGEON PASS ROAD VCP N/A

1/4-1/2 **MORENO VALLEY, CA 92557**

0.445 mi. 2352 ft.

Relative: **ENVIROSTOR:**

Higher BEST CLEANERS/MORENO VALLEY Name: Address: 11875 PIGEON PASS ROAD Actual: City,State,Zip: MORENO VALLEY, CA 92557 1739 ft.

Facility ID: 60002207 Status: Active Status Date: 07/07/2015 Site Code: 401722

Site Type: Voluntary Cleanup Site Type Detailed: Voluntary Cleanup

Acres: NPL: NO **HWMP** Regulatory Agencies: Lead Agency: **HWMP**

Program Manager: Anthony Rosas Maryam Tasnif-Abbasi Supervisor: Division Branch: Cleanup Cypress

Assembly: 61 , 31 Senate:

Special Program: Not reported NO

Restricted Use:

Site Mgmt Req: NONE SPECIFIED Funding: Not reported Latitude: 33.94769 -117.2625 Longitude:

NONE SPECIFIED APN: **DRY CLEANING** Past Use: Potential COC:

Tetrachloroethylene (PCE Confirmed COC: Tetrachloroethylene (PCE

SOIL, SV Potential Description: 401722 Alias Name:

Project Code (Site Code) Alias Type:

Alias Name: 60002207

Alias Type: **Envirostor ID Number**

Completed Info:

PROJECT WIDE Completed Area Name: Completed Sub Area Name: Not reported Completed Document Type: **Technical Report** Completed Date: 09/23/2015 Comments: Completed

PROJECT WIDE Completed Area Name: Completed Sub Area Name: Not reported

Completed Document Type: Remedial Investigation Workplan

Completed Date: 11/15/2017 Comments: Not reported

PROJECT WIDE Completed Area Name: Completed Sub Area Name: Not reported Fieldwork Completed Document Type: Completed Date: 10/19/2018 Comments: Completed

Distance

Elevation Site Database(s) EPA ID Number

BEST CLEANERS/MORENO VALLEY (Continued)

S118098166

EDR ID Number

Completed Area Name: PROJECT WIDE Completed Sub Area Name: Not reported

Completed Document Type: Remedial Investigation Report

Completed Date: 09/28/2016 Comments: Not reported

Completed Area Name: PROJECT WIDE Completed Sub Area Name: Not reported

Completed Document Type: Remedial Investigation / Feasibility Study

Completed Date: 11/18/2015 Comments: Not reported

Completed Area Name: PROJECT WIDE
Completed Sub Area Name: Not reported
Completed Document Type: Fieldwork
Completed Date: 03/31/2016
Comments: Completed

Completed Area Name: PROJECT WIDE Completed Sub Area Name: Not reported

Completed Document Type: Remedial Investigation / Feasibility Study

Completed Date: 04/18/2019
Comments: Not reported

Completed Area Name: PROJECT WIDE Completed Sub Area Name: Not reported

Completed Document Type: Pilot Study/Treatability Workplan

Completed Date: 03/18/2020 Comments: Not reported

Completed Area Name: PROJECT WIDE Completed Sub Area Name: Not reported

Completed Document Type: Site Characterization Report

Completed Date: 01/29/2020 Comments: Not reported

Completed Area Name: PROJECT WIDE Completed Sub Area Name: Not reported

Completed Document Type: Site Characterization Report

Completed Date: 12/20/2016
Comments: Not reported

Completed Area Name: PROJECT WIDE
Completed Sub Area Name: Not reported
Completed Document Type: Fieldwork
Completed Date: 03/09/2017
Comments: Completed

Completed Area Name: PROJECT WIDE
Completed Sub Area Name: Not reported
Completed Document Type: Fieldwork
Completed Date: 10/24/2017
Comments: COMPLETED

Completed Area Name: PROJECT WIDE
Completed Sub Area Name: Not reported
Completed Document Type: Monitoring Plan

Direction Distance Elevation

Site Database(s) EPA ID Number

BEST CLEANERS/MORENO VALLEY (Continued)

S118098166

EDR ID Number

Completed Date: 11/03/2017 Comments: Not reported

Completed Area Name: PROJECT WIDE
Completed Sub Area Name: Not reported
Completed Document Type: Monitoring Report
Completed Date: 06/26/2018
Comments: Not reported

Completed Area Name: PROJECT WIDE
Completed Sub Area Name: Not reported
Completed Document Type: Fieldwork
Completed Date: 06/21/2018
Comments: Completed

Completed Area Name: PROJECT WIDE
Completed Sub Area Name: Not reported
Completed Document Type: Technical Workplan
Completed Date: 12/22/2017
Comments: Not reported

Completed Area Name: PROJECT WIDE
Completed Sub Area Name: Not reported
Completed Document Type: Technical Report
Completed Date: 10/06/2020
Comments: Not reported

Completed Area Name: PROJECT WIDE
Completed Sub Area Name: Not reported
Completed Document Type: Monitoring Report
Completed Date: 03/15/2019
Comments: Not reported

Completed Area Name: PROJECT WIDE Completed Sub Area Name: Not reported

Completed Document Type: Site Characterization Workplan

Completed Date: 07/18/2019
Comments: Not reported

Completed Area Name: PROJECT WIDE
Completed Sub Area Name: Not reported
Completed Document Type: Community Profile
Completed Date: 10/23/2019
Comments: Not reported

Completed Area Name: PROJECT WIDE
Completed Sub Area Name: Not reported
Completed Document Type: Fieldwork
Completed Date: 11/04/2019
Comments: Not reported

Completed Area Name: PROJECT WIDE Completed Sub Area Name: Not reported

Completed Document Type: Annual Oversight Cost Estimate

Completed Date: 11/29/2018 Comments: Completed

Direction Distance Elevation

vation Site Database(s) EPA ID Number

BEST CLEANERS/MORENO VALLEY (Continued)

S118098166

EDR ID Number

Completed Area Name: PROJECT WIDE Completed Sub Area Name: Not reported

Completed Document Type: Annual Oversight Cost Estimate

Completed Date: 11/19/2019
Comments: Not reported

Completed Area Name: PROJECT WIDE
Completed Sub Area Name: Not reported
Completed Document Type: Correspondence
Completed Date: 03/16/2020
Comments: Not reported

Completed Area Name: PROJECT WIDE Completed Sub Area Name: Not reported

Completed Document Type: Annual Oversight Cost Estimate

Completed Date: 09/15/2021 Comments: Not reported

Completed Area Name: PROJECT WIDE Completed Sub Area Name: Not reported

Completed Document Type: Annual Oversight Cost Estimate

Completed Date: 10/19/2016 Comments: Completed

Completed Area Name: PROJECT WIDE Completed Sub Area Name: Not reported

Completed Document Type: Annual Oversight Cost Estimate

Completed Date: 12/01/2017 Comments: Completed

Completed Area Name: PROJECT WIDE
Completed Sub Area Name: Not reported
Completed Document Type: Correspondence
Completed Date: 06/21/2018
Comments: Not reported

Completed Area Name: PROJECT WIDE
Completed Sub Area Name: Not reported
Completed Document Type: Fieldwork
Completed Date: 06/23/2020
Comments: Not reported

Completed Area Name: PROJECT WIDE
Completed Sub Area Name: Not reported
Completed Document Type: Health & Safety Plan

Completed Date: 06/03/2020 Comments: Not reported

Completed Area Name: PROJECT WIDE
Completed Sub Area Name: Not reported
Completed Document Type: Technical Report
Completed Date: 03/04/2021
Comments: Not reported

Completed Area Name: PROJECT WIDE
Completed Sub Area Name: Not reported
Completed Document Type: Technical Report

Direction Distance

Elevation Site Database(s) EPA ID Number

BEST CLEANERS/MORENO VALLEY (Continued)

S118098166

EDR ID Number

Completed Date: 04/27/2021 Comments: Not reported

Completed Area Name: PROJECT WIDE Completed Sub Area Name: Not reported

Completed Document Type: Pilot Study/Treatability Workplan

Completed Date: 09/13/2021 Comments: Not reported

Completed Area Name: PROJECT WIDE Completed Sub Area Name: Not reported

Completed Document Type: Standard Voluntary Agreement

Completed Date: 07/29/2015 Comments: Completed

Future Area Name: PROJECT WIDE Future Sub Area Name: Not reported

Future Document Type: Removal Action Workplan

Future Due Date: 2022

Schedule Area Name: Not reported Schedule Sub Area Name: Not reported Schedule Document Type: Not reported Schedule Due Date: Not reported Schedule Revised Date: Not reported

VCP:

Name: BEST CLEANERS/MORENO VALLEY

Address: 11875 PIGEON PASS ROAD City, State, Zip: MORENO VALLEY, CA 92557

Facility ID: 60002207

Site Type: Voluntary Cleanup
Site Type Detail: Voluntary Cleanup
Site Mgmt. Req.: NONE SPECIFIED

Acres: 9
National Priorities List: NO
Cleanup Oversight Agencies: HWMP
Lead Agency: HWMP

Lead Agency Description: DTSC - Hazardous Waste Management Program

Project Manager: Anthony Rosas
Supervisor: Maryam Tasnif-Abbasi
Division Branch: Cleanup Cypress

Site Code: 401722
Assembly: 61
Senate: , 31
Special Programs Code: Not reported

Status: Active
Status Date: 07/07/2015
Restricted Use: NO

Funding: Not reported
Lat/Long: 33.94769 / -117.2625
APN: NONE SPECIFIED
Past Use: DRY CLEANING

Potential COC: 30022 Confirmed COC: 30022 Potential Description: SOIL, SV Alias Name: 401722

Alias Type: Project Code (Site Code)

Direction Distance Elevation

evation Site Database(s) EPA ID Number

BEST CLEANERS/MORENO VALLEY (Continued)

S118098166

EDR ID Number

Alias Name: 60002207

Alias Type: Envirostor ID Number

Completed Info:

Completed Area Name: PROJECT WIDE
Completed Sub Area Name: Not reported
Completed Document Type: Technical Report
Completed Date: 09/23/2015
Comments: Completed

Completed Area Name: PROJECT WIDE Completed Sub Area Name: Not reported

Completed Document Type: Remedial Investigation Workplan

Completed Date: 11/15/2017
Comments: Not reported

Completed Area Name: PROJECT WIDE
Completed Sub Area Name: Not reported
Completed Document Type: Fieldwork
Completed Date: 10/19/2018
Comments: Completed

Completed Area Name: PROJECT WIDE Completed Sub Area Name: Not reported

Completed Document Type: Remedial Investigation Report

Completed Date: 09/28/2016 Comments: Not reported

Completed Area Name: PROJECT WIDE Completed Sub Area Name: Not reported

Completed Document Type: Remedial Investigation / Feasibility Study

Completed Date: 11/18/2015 Comments: Not reported

Completed Area Name: PROJECT WIDE
Completed Sub Area Name: Not reported
Completed Document Type: Fieldwork
Completed Date: 03/31/2016
Comments: Completed

Completed Area Name: PROJECT WIDE Completed Sub Area Name: Not reported

Completed Document Type: Remedial Investigation / Feasibility Study

Completed Date: 04/18/2019 Comments: Not reported

Completed Area Name: PROJECT WIDE
Completed Sub Area Name: Not reported

Completed Document Type: Pilot Study/Treatability Workplan

Completed Date: 03/18/2020 Comments: Not reported

Completed Area Name: PROJECT WIDE Completed Sub Area Name: Not reported

Completed Document Type: Site Characterization Report

Completed Date: 01/29/2020 Comments: Not reported

Direction Distance Elevation

on Site Database(s) EPA ID Number

BEST CLEANERS/MORENO VALLEY (Continued)

S118098166

EDR ID Number

Completed Area Name: PROJECT WIDE Completed Sub Area Name: Not reported

Completed Document Type: Site Characterization Report

Completed Date: 12/20/2016
Comments: Not reported

Completed Area Name: PROJECT WIDE
Completed Sub Area Name: Not reported
Completed Document Type: Fieldwork
Completed Date: 03/09/2017
Comments: Completed

Completed Area Name: PROJECT WIDE
Completed Sub Area Name: Not reported
Completed Document Type: Fieldwork
Completed Date: 10/24/2017
Comments: COMPLETED

Completed Area Name: PROJECT WIDE
Completed Sub Area Name: Not reported
Completed Document Type: Monitoring Plan
Completed Date: 11/03/2017
Comments: Not reported

Completed Area Name: PROJECT WIDE
Completed Sub Area Name: Not reported
Completed Document Type: Monitoring Report
Completed Date: 06/26/2018
Comments: Not reported

Completed Area Name: PROJECT WIDE
Completed Sub Area Name: Not reported
Completed Document Type: Fieldwork
Completed Date: 06/21/2018
Comments: Completed

Completed Area Name: PROJECT WIDE
Completed Sub Area Name: Not reported
Completed Document Type: Technical Workplan
12/22/2017
Comments: Not reported

Completed Area Name: PROJECT WIDE
Completed Sub Area Name: Not reported
Completed Document Type: Technical Report
Completed Date: 10/06/2020
Comments: Not reported

Completed Area Name: PROJECT WIDE
Completed Sub Area Name: Not reported
Completed Document Type: Monitoring Report
Completed Date: 03/15/2019
Comments: Not reported

Completed Area Name: PROJECT WIDE Completed Sub Area Name: Not reported

Completed Document Type: Site Characterization Workplan

Direction Distance Elevation

tion Site Database(s) EPA ID Number

BEST CLEANERS/MORENO VALLEY (Continued)

S118098166

EDR ID Number

Completed Date: 07/18/2019
Comments: Not reported

Completed Area Name: PROJECT WIDE
Completed Sub Area Name: Not reported
Completed Document Type: Community Profile
Completed Date: 10/23/2019
Comments: Not reported

Completed Area Name: PROJECT WIDE
Completed Sub Area Name: Not reported
Completed Document Type: Fieldwork
Completed Date: 11/04/2019
Comments: Not reported

Completed Area Name: PROJECT WIDE Completed Sub Area Name: Not reported

Completed Document Type: Annual Oversight Cost Estimate

Completed Date: 11/29/2018 Comments: Completed

Completed Area Name: PROJECT WIDE Completed Sub Area Name: Not reported

Completed Document Type: Annual Oversight Cost Estimate

Completed Date: 11/19/2019
Comments: Not reported

Completed Area Name: PROJECT WIDE
Completed Sub Area Name: Not reported
Completed Document Type: Correspondence
Completed Date: 03/16/2020
Comments: Not reported

Completed Area Name: PROJECT WIDE Completed Sub Area Name: Not reported

Completed Document Type: Annual Oversight Cost Estimate

Completed Date: 09/15/2021 Comments: Not reported

Completed Area Name: PROJECT WIDE Completed Sub Area Name: Not reported

Completed Document Type: Annual Oversight Cost Estimate

Completed Date: 10/19/2016 Comments: Completed

Completed Area Name: PROJECT WIDE Completed Sub Area Name: Not reported

Completed Document Type: Annual Oversight Cost Estimate

Completed Date: 12/01/2017 Comments: Completed

Completed Area Name: PROJECT WIDE
Completed Sub Area Name: Not reported
Completed Document Type: Correspondence
Completed Date: 06/21/2018
Comments: Not reported

MAP FINDINGS Map ID

Direction Distance

EDR ID Number Elevation Site Database(s) **EPA ID Number**

BEST CLEANERS/MORENO VALLEY (Continued)

S118098166

Completed Area Name: PROJECT WIDE Completed Sub Area Name: Not reported Completed Document Type: Fieldwork Completed Date: 06/23/2020 Comments: Not reported

Completed Area Name: PROJECT WIDE Completed Sub Area Name: Not reported Completed Document Type: Health & Safety Plan Completed Date: 06/03/2020

Not reported

PROJECT WIDE Completed Area Name: Completed Sub Area Name: Not reported Completed Document Type: **Technical Report** Completed Date: 03/04/2021 Comments: Not reported

Comments:

Completed Area Name: PROJECT WIDE Completed Sub Area Name: Not reported Completed Document Type: **Technical Report** Completed Date: 04/27/2021 Comments: Not reported

Completed Area Name: PROJECT WIDE Completed Sub Area Name: Not reported

Completed Document Type: Pilot Study/Treatability Workplan

Completed Date: 09/13/2021 Comments: Not reported

PROJECT WIDE Completed Area Name: Completed Sub Area Name: Not reported

Completed Document Type: Standard Voluntary Agreement

Completed Date: 07/29/2015 Comments: Completed

Future Area Name: PROJECT WIDE Future Sub Area Name: Not reported

Future Document Type: Removal Action Workplan

Future Due Date: 2022

Schedule Area Name: Not reported Not reported Schedule Sub Area Name: Schedule Document Type: Not reported Schedule Due Date: Not reported Not reported Schedule Revised Date:

K84 **CIRCLE K #0312** LUST S104025206 12255 HEACOCK ST **CERS HAZ WASTE East** N/A

1/4-1/2 **MORENO VALLEY, CA 92557**

0.486 mi.

Lower

Site 1 of 2 in cluster K 2568 ft.

Relative:

LUST: Actual:

CIRCLE K #312 Name: 1649 ft. 12255 HEACOCK ST Address:

City,State,Zip: MORENO VALLEY, CA 92557 **CERS TANKS**

Cortese

HAZNET CERS

HWTS

Direction Distance

Elevation Site Database(s) EPA ID Number

CIRCLE K #0312 (Continued) S104025206

Lead Agency: RIVERSIDE COUNTY LOP

Case Type: LUST Cleanup Site

Geo Track: http://geotracker.waterboards.ca.gov/profile_report.asp?global_id=T0606500488
Global Id: T0606500488
Latitude: 33.9424599

Longitude: -117.244121 Status: Completed - Case Closed

 Status Date:
 04/30/1996

 Case Worker:
 SCB

 RB Case Number:
 083302975T

Local Agency: RIVERSIDE COUNTY LOP File Location: Local Agency Warehouse

Local Case Number: 95243
Potential Media Affect: Soil
Potential Contaminants of Concern: Gasoline
Site History: Not reported

LUST:

Global Id: T0606500488

Contact Type: Local Agency Caseworker
Contact Name: SHARON BOLTINGHOUSE
Organization Name: RIVERSIDE COUNTY LOP
Address: 3880 LEMON ST SUITE 200

City: RIVERSIDE
Email: sbolting@rivco.org
Phone Number: 9519558980

Global Id: T0606500488

Contact Type: Regional Board Caseworker Contact Name: CARL BERNHARDT

Organization Name: SANTA ANA RWQCB (REGION 8)
Address: 3737 MAIN STREET, SUITE 500

City: RIVERSIDE

Email: carl.bernhardt@waterboards.ca.gov

Phone Number: 9517824495

LUST:

 Global Id:
 T0606500488

 Action Type:
 Other

 Date:
 03/14/1995

 Action:
 Leak Discovery

Global Id: T0606500488
Action Type: ENFORCEMENT
Date: 04/30/1996

Action: Closure/No Further Action Letter - #RCDEH0430

Global Id: T0606500488
Action Type: REMEDIATION
Date: 03/14/1995
Action: Excavation

 Global Id:
 T0606500488

 Action Type:
 Other

 Date:
 03/14/1995

 Action:
 Leak Reported

EDR ID Number

MAP FINDINGS Map ID Direction

Distance

EDR ID Number Elevation Site Database(s) **EPA ID Number**

CIRCLE K #0312 (Continued)

S104025206

Global Id: T0606500488 **ENFORCEMENT** Action Type: 03/31/2008 Date: Action: File review

Global Id: T0606500488 Action Type: Other 03/12/1995 Date: Action: Leak Stopped

LUST:

Global Id: T0606500488

Status: Open - Case Begin Date

03/12/1995 Status Date:

T0606500488 Global Id: Status: Open - Remediation

Status Date: 03/14/1995

T0606500488 Global Id:

Open - Site Assessment Status:

03/16/1995 Status Date:

Global Id: T0606500488

Open - Site Assessment Status:

05/15/1995 Status Date:

Global Id: T0606500488

Status: Completed - Case Closed

04/30/1996 Status Date:

LUST REG 8:

CIRCLE K #0312 Name: Address: 12255 HEACOCK ST City: MORENO VALLEY

Region: 8

Riverside County:

Santa Ana Region Regional Board: Facility Status: Case Closed Case Number: 083302975T Local Case Num: 950243 Case Type: Soil only Substance: Gasoline Qty Leaked: Not reported

Abate Method: Excavate and Dispose - remove contaminated soil and dispose in

approved site

HEMLOCK Cross Street: Enf Type: Not reported Funding: Not reported How Discovered: Tank Closure How Stopped: Not reported Leak Cause: Not reported Leak Source: Not reported Global ID: T0606500488 How Stopped Date: 3/14/1995

MAP FINDINGS Map ID

Direction Distance

Elevation Site Database(s) **EPA ID Number**

CIRCLE K #0312 (Continued)

S104025206

EDR ID Number

Enter Date: 1/25/1996 Date Confirmation of Leak Began: Not reported Date Preliminary Assessment Began: Not reported Discover Date: 3/14/1995 **Enforcement Date:** Not reported Close Date: 4/30/1996 Date Prelim Assessment Workplan Submitted: Not reported Date Pollution Characterization Began: Not reported Date Remediation Plan Submitted: Not reported Date Remedial Action Underway: Not reported Not reported Date Post Remedial Action Monitoring: 1/25/1996 Enter Date: **GW Qualifies:** Not reported Soil Qualifies: Not reported Operator: Not reported Facility Contact: Not reported Interim: Not reported Oversite Program: LUST Latitude: 33.942542 -117.243861 Longitude: MTBE Date: Not reported Max MTBE GW: Not reported MTBE Concentration: 0

Max MTBE Soil: Not reported

MTBE Fuel:

MTBE Tested: Site NOT Tested for MTBE.Includes Unknown and Not Analyzed.

MTBE Class:

Staff: CAB UNK Staff Initials:

Lead Agency: Local Agency Local Agency: 33000L

Hydr Basin #: SAN JACINTO (8-5) Beneficial: Not reported Priority: Not reported Not reported Cleanup Fund Id: Work Suspended: Not reported

Summary: Not reported

RIVERSIDE CO. LUST:

CIRCLE K #312 Name: Address: 12255 HEACOCK ST City,State,Zip: MORENO VALLEY, CA

Region: **RIVERSIDE** Facility ID: 95243

Employee: **Boltinghous-LOP**

Site Closed: Yes Case Type: Soil only

closed/action completed Facility Status: Casetype Decode: Soil only is impacted Fstatus Decode: Closed/Action completed

CERS HAZ WASTE:

Name: NICHOLAS LIQUOR & GAS Address: 12255 HEACOCK ST City, State, Zip: MORENO VALLEY, CA 92557

Site ID: 52125

Direction Distance

Elevation Site Database(s) EPA ID Number

CIRCLE K #0312 (Continued) S104025206

CERS ID: 10559671

CERS Description: Hazardous Waste Generator

CERS TANKS:

Name: NICHOLAS LIQUOR & GAS
Address: 12255 HEACOCK ST
City,State,Zip: MORENO VALLEY, CA 92557

 Site ID:
 52125

 CERS ID:
 10559671

CERS Description: Underground Storage Tank

CORTESE:

 Name:
 CIRCLE K #312

 Address:
 12255 HEACOCK ST

 City,State,Zip:
 MORENO VALLEY, CA 92557

Region: CORTESE
Envirostor Id: Not reported
Global ID: T0606500488

Site/Facility Type: LUST CLEANUP SITE

Cleanup Status: COMPLETED - CASE CLOSED

Status Date: Not reported Site Code: Not reported Latitude: Not reported Not reported Longitude: Owner: Not reported Enf Type: Not reported Swat R: Not reported Flag: active Order No: Not reported Waste Discharge System No: Not reported Effective Date: Not reported Region 2: Not reported WID Id: Not reported Solid Waste Id No: Not reported

Waste Management Uit Name: Not reported Active Open

HAZNET:

Name: NICHOLAS LIQUOR & GAS Address: 12255 HEACOCK ST

Address 2: Not reported

City, State, Zip: MORENO VALLEY, CA 92557

Contact: GHATAS HALAWI
Telephone: 9512370622
Mailing Name: Not reported

Mailing Address: 12255 HEACOCK ST

Year: 2018

 Gepaid:
 CAL000406808

 TSD EPA ID:
 CAD028409019

 CA Waste Code:
 241 - Tank bottom waste

Disposal Method: H135 - Discharge To Sewer/Potw Or Npdes(With Prior Storage--With Or

Without Treatment)

Tons: 0.22935

EDR ID Number

Direction Distance

Elevation Site Database(s) EPA ID Number

CIRCLE K #0312 (Continued)

S104025206

EDR ID Number

CERS:

 Name:
 CIRCLE K #312

 Address:
 12255 HEACOCK ST

 City,State,Zip:
 MORENO VALLEY, CA 92557

Site ID: 241885 CERS ID: T0606500488

CERS Description: Leaking Underground Storage Tank Cleanup Site

Affiliation:

Affiliation Type Desc: Regional Board Caseworker

Entity Name: CARL BERNHARDT - SANTA ANA RWQCB (REGION 8)

Entity Title: Not reported

Affiliation Address: 3737 MAIN STREET, SUITE 500

Affiliation City: RIVERSIDE

Affiliation State: CA

Affiliation Country: Not reported Affiliation Zip: Not reported Affiliation Phone: 9517824495,

Affiliation Type Desc: Local Agency Caseworker

Entity Name: SHARON BOLTINGHOUSE - RIVERSIDE COUNTY LOP

Entity Title: Not reported

Affiliation Address: 3880 LEMON ST SUITE 200

Affiliation City: RIVERSIDE
Affiliation State: CA
Affiliation Country: Not reported

Affiliation Country: Not reported
Affiliation Zip: Not reported
Affiliation Phone: 9519558980,

Name: NICHOLAS LIQUOR & GAS Address: 12255 HEACOCK ST

City, State, Zip: MORENO VALLEY, CA 92557

 Site ID:
 52125

 CERS ID:
 10559671

CERS Description: Chemical Storage Facilities

Violations:

Site ID: 52125

Site Name: Nicholas Liquor & Gas

Violation Date: 05-02-2017

Citation: 23 CCR 16 2715(f) - California Code of Regulations, Title 23, Chapter

16, Section(s) 2715(f)

Violation Description: Failure to have at least one employee present during operating hours

that has been trained in the proper operation and maintenance of the

UST system by a designated operator (DO).

Violation Notes: Returned to compliance on 01/02/2018.

Violation Division: Riverside County Department of Env Health

Violation Program: UST Violation Source: CERS,

Site ID: 52125

Site Name: Nicholas Liquor & Gas

Violation Date: 08-13-2013

Citation: HSC 6.7 Multiple Sections - California Health and Safety Code, Chapter

6.7, Section(s) Multiple Sections

Violation Description: UST Program - Operations/Maintenance - General

Violation Notes: Returned to compliance on 10/03/2013.

Distance EDR ID Number Elevation Site EDR ID Number Database(s) EPA ID Number

CIRCLE K #0312 (Continued)

S104025206

Violation Division: Riverside County Department of Env Health

Violation Program: UST Violation Source: CERS,

Site ID: 52125

Site Name: Nicholas Liquor & Gas

Violation Date: 05-31-2018

Citation: 23 CCR 16 2715(f)(3) - California Code of Regulations, Title 23,

Chapter 16, Section(s) 2715(f)(3)

Violation Description: Failure to maintain a list of employees trained by the designated

operator on-site or off-site at a readily available location, if

approved by the UPA.

Violation Notes: Returned to compliance on 09/17/2018.

Violation Division: Riverside County Department of Env Health

Violation Program: UST Violation Source: CERS,

Site ID: 52125

Site Name: Nicholas Liquor & Gas

Violation Date: 05-31-2018

Citation: 23 CCR 16 2715(f)(2) - California Code of Regulations, Title 23,

Chapter 16, Section(s) 2715(f)(2)

Violation Description: Failure to have at least one facility employee present during

operating hours that has been trained in the proper operation and maintenance of the UST system by a designated operator (DO).

Violation Notes: Returned to compliance on 09/17/2018.

Violation Division: Riverside County Department of Env Health

Violation Program: UST Violation Source: CERS,

Site ID: 52125

Site Name: Nicholas Liquor & Gas

Violation Date: 05-02-2017

Citation: 23 CCR 16 2665 - California Code of Regulations, Title 23, Chapter 16,

Section(s) 2665

Violation Description: Failure of the overfill prevention system to meet one of the following

requirements: Alert the transfer operator when the tank is 90 percent full by restricting the flow into the tank or triggering an audible and visual alarm; or Restrict delivery of flow to the tank at least 30 minutes before the tank overfills, provided the restriction occurs when the tank is filled to no more than 95 percent of capacity; and activate an audible alarm at least five minutes before the tank overfills; or Provide positive shut-off of flow to the tank when the tank is filled to no more than 95 percent of capacity; or Provide positive shut-off of flow to the tank so that none of the fittings located on the top of the tank are exposed to product due to

overfilling.

52125

Violation Notes: Returned to compliance on 01/02/2018. 87 ATG
Violation Division: Riverside County Department of Env Health

Violation Program: UST Violation Source: CERS,

Site ID:

Site Name: Nicholas Liquor & Gas

Violation Date: 06-13-2016

Citation: HSC 6.7 25290.1(c)(3), 25290.2(c)(3) - California Health and Safety

Code, Chapter 6.7, Section(s) 25290.1(c)(3), 25290.2(c)(3)

Distance EDR ID Number Elevation Site EDR ID Number Database(s) EPA ID Number

CIRCLE K #0312 (Continued) S104025206

Violation Description: Failure to keep water out of the secondary containment of UST systems

installed on or after July 1, 2003 and before July 1, 2004, or on or

after July 1, 2004.

Violation Notes: Returned to compliance on 06/13/2016. liquid in 87 Fill. 87 secondary

line fail at UDC 1/2

Violation Division: Riverside County Department of Env Health

Violation Program: UST Violation Source: CERS,

Site ID: 52125

Site Name: Nicholas Liquor & Gas

Violation Date: 05-22-2015

Citation: 23 CCR 16 2712(b) - California Code of Regulations, Title 23, Chapter

16, Section(s) 2712(b)

Violation Description: Failure to maintain leak detection alarm logs and/or maintain records

of appropriate follow-up actions

Violation Notes: Returned to compliance on 06/13/2016. Violation cleared due to 2016

inspection and facility in compliance with section

Violation Division: Riverside County Department of Env Health

Violation Program: UST Violation Source: CERS,

Site ID: 52125

Site Name: Nicholas Liquor & Gas

Violation Date: 05-31-2018

Citation: 23 CCR 16 2712 - California Code of Regulations, Title 23, Chapter 16,

Section(s) 2712

Violation Description: Failure to comply with any of the applicable requirements of the

permit issued for the operation of the UST system.

Violation Notes: Returned to compliance on 09/17/2018.
Violation Division: Riverside County Department of Env Health

Violation Program: UST Violation Source: CERS,

Site ID: 52125

Site Name: Nicholas Liquor & Gas

Violation Date: 05-22-2015

Citation: HSC 6.75 25299.30-25299.34 - California Health and Safety Code,

Chapter 6.75, Section(s) 25299.30-25299.34

Violation Description: Failure to submit and maintain complete and current Certification of

Financial Responsibility or other mechanism of financial assurance.

Violation Notes: Returned to compliance on 06/02/2015.
Violation Division: Riverside County Department of Env Health

Violation Program: UST Violation Source: CERS,

Site ID: 52125

Site Name: Nicholas Liquor & Gas

Violation Date: 05-02-2017

Citation: 23 CCR 16 2665 - California Code of Regulations, Title 23, Chapter 16,

Section(s) 2665

Violation Description: Failure of the overfill prevention system to meet one of the following

requirements: Alert the transfer operator when the tank is 90 percent full by restricting the flow into the tank or triggering an audible and visual alarm; or Restrict delivery of flow to the tank at least 30 minutes before the tank overfills, provided the restriction occurs when the tank is filled to no more than 95 percent of capacity; and

Distance EDR ID Number
Elevation Site EDR ID Number
Database(s) EPA ID Number

CIRCLE K #0312 (Continued) S104025206

activate an audible alarm at least five minutes before the tank overfills; or Provide positive shut-off of flow to the tank when the tank is filled to no more than 95 percent of capacity; or Provide positive shut-off of flow to the tank so that none of the fittings located on the top of the tank are exposed to product due to

overfilling.

Violation Notes: Returned to compliance on 01/02/2018. 89 ATG
Violation Division: Riverside County Department of Env Health

Violation Program: UST Violation Source: UST CERS,

Site ID: 52125

Site Name: Nicholas Liquor & Gas

Violation Date: 05-22-2015

Citation: HSC 6.7 25299 - California Health and Safety Code, Chapter 6.7,

Section(s) 25299

Violation Description: Failure to comply with one or more of the operating permit conditions.

Violation Notes: Returned to compliance on 06/29/2015.
Violation Division: Riverside County Department of Env Health

Violation Program: UST Violation Source: UST CERS,

Site ID: 52125

Site Name: Nicholas Liquor & Gas

Violation Date: 05-22-2015

Citation: HSC 6.7 25284 - California Health and Safety Code, Chapter 6.7,

Section(s) 25284

Violation Description: Failure to obtain and maintain a valid operation permit from the CUPA.

Violation Notes: Returned to compliance on 07/16/2015.
Violation Division: Riverside County Department of Env Health
Violation Program: UST

Violation Program: UST
Violation Source: CERS,
Site ID: 52125

Site Name: Nicholas Liquor & Gas

Violation Date: 05-22-2015

Citation: HSC 6.7 25286(a) - California Health and Safety Code, Chapter 6.7,

Section(s) 25286(a)

Violation Description: Failure to submit an complete and accurate application for a permit to

operate an underground storage tank, or for renewal of the permit.

Violation Notes: Returned to compliance on 06/02/2015.
Violation Division: Riverside County Department of Env Health

Violation Program: UST Violation Source: UST CERS,

Site ID: 52125

Site Name: Nicholas Liquor & Gas

Violation Date: 05-30-2019

Citation: 23 CCR 16 2712(i) - California Code of Regulations, Title 23, Chapter

16, Section(s) 2712(i)

Violation Description: Failure to have current UST Monitoring Plan available on site.

Violation Notes: Returned to compliance on 07/08/2019. OBSERVATION: Observed UST

Monitoring Plan(s) for the 87, 89, and 91 tanks to be inaccurate and/or missing information. The plan is missing information with regard to how the pipe is monitored. UST Monitoring Plan is not approved as submitted. Please see the reviewer's comments in the

California Environmental Reporting System (CERS). CORRECTIVE ACTION:

Distance **EDR ID Number** Elevation **EPA ID Number** Site Database(s)

CIRCLE K #0312 (Continued)

S104025206

Owner/operator shall make the necessary corrections to the UST Monitoring Plan(s) and submit in CERS. Owner/operator shall maintain a current UST Monitoring Plan on site that has been accepted in CERS and

make available for review.

Violation Division: Riverside County Department of Env Health

Violation Program: UST Violation Source: CERS,

Site ID: 52125

Site Name: Nicholas Liquor & Gas

Violation Date: 05-30-2019

23 CCR 16 2712 - California Code of Regulations, Title 23, Chapter 16, Citation:

Section(s) 2712

Violation Description: Failure to comply with any of the applicable requirements of the

permit issued for the operation of the UST system.

Violation Notes: Returned to compliance on 07/08/2019. OBSERVATION: Owner/operator

> failed to comply with all the required operating permit conditions. The owner/operator failed to have an accurate UST system monitoring plans submitted in CERS and available on site as the operating permit requires. Refer to violation #2010013 and/or 2030033 for details.

CORRECTIVE ACTION: Owner/operator shall maintain on site a complete

and accurate monitoring plan that has been accepted in CERS as

required as part of the the operating permit condition.

Violation Division: Riverside County Department of Env Health

Violation Program: UST Violation Source: CERS,

Site ID: 52125

Site Name: Nicholas Liquor & Gas

Violation Date: 06-13-2016

23 CCR 16 2641(a) - California Code of Regulations, Title 23, Chapter Citation:

16, Section(s) 2641(a)

Failure of leak detection equipment to be located such that equipment Violation Description:

is capable of detecting a leak at the earliest possible opportunity.

Violation Notes: Returned to compliance on 06/13/2016. 87 Fill sensor on side Riverside County Department of Env Health

Violation Division: UST Violation Program:

Violation Source: CERS,

Site ID: 52125

Site Name: Nicholas Liquor & Gas

Violation Date: 11-05-2014

Citation: 22 CCR 12 66262.34(d) - California Code of Regulations, Title 22,

Chapter 12, Section(s) 66262.34(d)

Failure to dispose of hazardous waste within 180 days (or 270 if waste Violation Description:

is transported over 200 miles) for the generator who generates less than 1000 kilogram per month, but more than 100 kilograms per month.

Violation Notes: Returned to compliance on 04/28/2015. Violation Division: Riverside County Department of Env Health

Violation Program: HW Violation Source: CERS.

Site ID: 52125

Site Name: Nicholas Liquor & Gas

Violation Date: 05-22-2015

Citation: HSC 6.7 25286 - California Health and Safety Code, Chapter 6.7.

Section(s) 25286

Distance EDR ID Number Elevation Site EDR ID Number Database(s) EPA ID Number

CIRCLE K #0312 (Continued)

S104025206

Violation Description: Failure to obtain and maintain a valid Board of Equalization account

number.

Violation Notes: Returned to compliance on 07/16/2015.
Violation Division: Riverside County Department of Env Health

Violation Program: UST Violation Source: UST CERS,

Site ID: 52125

Site Name: Nicholas Liquor & Gas

Violation Date: 05-30-2019

Citation: 23 CCR 16 2641(h) - California Code of Regulations, Title 23, Chapter

16, Section(s) 2641(h)

Violation Description: Failure to have an approved UST Monitoring Plan.

Violation Notes: Returned to compliance on 07/08/2019. OBSERVATION: Observed UST

Monitoring Plan(s) for the 87, 89, and 91 tanks to be inaccurate and/or missing information. The plan is missing information with regard to how the pipe is monitored. UST Monitoring Plan is not approved as submitted. Please see the reviewer's comments in the

California Environmental Reporting System (CERS). CORRECTIVE ACTION:

Owner/operator shall make the necessary corrections to the UST

Monitoring Plan(s) and submit in CERS. Riverside County Department of Env Health

Violation Division: Riverside County Department of E

Violation Program: UST Violation Source: CERS,

Site ID: 52125

Site Name: Nicholas Liquor & Gas

Violation Date: 05-30-2019

Citation: 23 CCR 16 2712(b)(1)(G) - California Code of Regulations, Title 23,

Chapter 16, Section(s) 2712(b)(1)(G)

Violation Description: Failure to comply with one or more of the following overfill

prevention equipment requirements: Alert the transfer operator when the tank is 90 percent full by restricting the flow into the tank or triggering an audible and visual alarm; or Restrict delivery of flow to the tank at least 30 minutes before the tank overfills, provided the restriction occurs when the tank is filled to no more than 95 percent of capacity; and activate an audible alarm at least five minutes before the tank overfills; or Provide positive shut-off of flow to the tank when the tank is filled to no more than 95 percent of capacity; or Provide positive shut-off of flow to the tank so that none of the fittings located on the top of the tank are exposed to product due to overfilling. Install/retrofit overfill prevention

equipment that does not use flow restrictors on vent piping to meet

overfill prevention equipment requirements when the overfill

prevention equipment is installed, repaired, or replaced on and after October 1, 2018. For USTs installed before October 1, 2018, perform an inspection by October 13, 2018 and every 36 months thereafter. For USTs installed on and after October 1, 2018, perform an inspection at installation and every 36 months thereafter. Inspected within 30 days after a repair to the overfill prevention equipment. Inspected using an applicable manufacturer guidelines, industry codes, engineering standards, or a method approved by a professional engineer. Inspected

by a certified UST service technician. Maintain records of overfill prevention equipment inspection for 36 months.

Violation Notes: Returned to compliance on 07/08/2019. OBSERVATION: An overfill equipment inspection was not completed by the October 13, 2018

deadline. CORRECTIVE ACTION: Owner/operator shall immediately schedule

Distance EDR ID Number Elevation Site EDR ID Number Database(s) EPA ID Number

CIRCLE K #0312 (Continued)

S104025206

and complete an overfill equipment inspection providing the required 48 hour notification prior to conducting the inspection. Inspection results and all supporting documentation (inspection procedures used, tank charts, printouts, etc.) must be submitted to this Department

within 30 days upon completion of the inspection.

Violation Division: Riverside County Department of Env Health Violation Program: UST

Violation Frogram.

Violation Source: CERS,

Site ID: 52125

Site Name: Nicholas Liquor & Gas

Violation Date: 05-22-2015

Citation: HSC 6.7 25291 - California Health and Safety Code, Chapter 6.7,

Section(s) 25291

Violation Description: Failure to maintain under-dispenser containment, sumps, and/or other

secondary containment in good condition and/or free of debris/liquid.

Violation Notes: Returned to compliance on 06/29/2015.
Violation Division: Riverside County Department of Env Health

Violation Program: UST Violation Source: UST CERS,

Site ID: 52125

Site Name: Nicholas Liquor & Gas

Violation Date: 06-13-2016

Citation: HSC 6.7 25290.1(c)(3), 25290.2(c)(3) - California Health and Safety

Code, Chapter 6.7, Section(s) 25290.1(c)(3), 25290.2(c)(3)

Violation Description: Failure to keep water out of the secondary containment of UST systems

installed on or after July 1, 2003 and before July 1, 2004, or on or

after July 1, 2004.

Violation Notes: Returned to compliance on 06/13/2016. liquid in 91 Fill. 91 secondary

line fail at UDC 1/2

Violation Division: Riverside County Department of Env Health

Violation Program: UST Violation Source: CERS,

Site ID: 52125

Site Name: Nicholas Liquor & Gas

Violation Date: 06-13-2016

Citation: HSC 6.7 25290.1(c)(3), 25290.2(c)(3) - California Health and Safety

Code, Chapter 6.7, Section(s) 25290.1(c)(3), 25290.2(c)(3)

Violation Description: Failure to keep water out of the secondary containment of UST systems

installed on or after July 1, 2003 and before July 1, 2004, or on or

after July 1, 2004.

Violation Notes: Returned to compliance on 01/02/2018. SB989: 89 Visual fail glued

boots and UDC 1/2

Violation Division: Riverside County Department of Env Health

Violation Program: UST Violation Source: CERS,

Site ID: 52125

Site Name: Nicholas Liquor & Gas

Violation Date: 05-22-2015

Citation: 23 CCR 16 2644.1(a)(4) - California Code of Regulations, Title 23,

Chapter 16, Section(s) 2644.1(a)(4)

Violation Description: Failure to notify the CUPA the prescribed number of hours prior to

testing.

Violation Notes: Returned to compliance on 06/02/2015.

Distance

Elevation Site Database(s) EPA ID Number

CIRCLE K #0312 (Continued)

Violation Notes:

Violation Division:

S104025206

EDR ID Number

Violation Division: Riverside County Department of Env Health

Violation Program: UST Violation Source: CERS,

Site ID: 52125

Site Name: Nicholas Liquor & Gas

Violation Date: 11-05-2014

Citation: 22 CCR 12 66262.34(f) - California Code of Regulations, Title 22,

Chapter 12, Section(s) 66262.34(f)

Violation Description: Failure to properly label hazardous waste accumulation containers with

the following requirements: "Hazardous Waste", name and address of the $\,$

generator, physical and chemical characteristics of the Hazardous

Waste, and starting accumulation date.
Returned to compliance on 04/28/2015.
Riverside County Department of Env Health

Violation Program: HW
Violation Source: CERS,

Site ID: 52125

Site Name: Nicholas Liquor & Gas

Violation Date: 06-13-2016

Citation: 23 CCR 16 2632(d)(1)(C), 2641(h), 2711(a)(8) - California Code of

Regulations, Title 23, Chapter 16, Section(s) 2632(d)(1)(C), 2641(h),

2711(a)(8)

Violation Description: Failure to submit or update a plot plan.
Violation Notes: Returned to compliance on 06/21/2016.
Violation Division: Riverside County Department of Env Health

Violation Program: UST Violation Source: CERS,

Site ID: 52125

Site Name: Nicholas Liquor & Gas

Violation Date: 05-12-2020

Citation: 23 CCR 16 2712(b)(2) - California Code of Regulations, Title 23,

Chapter 16, Section(s) 2712(b)(2)

Violation Description: Failure to maintain monitoring records for release detection and/or

maintain records of appropriate follow-up actions.

Violation Notes: Returned to compliance on 05/12/2020. OBSERVATION: Observed an high

liquid, alarm occurrences for the 87, 89 & 91 Annulars in May 2019, June 2019, March 2020 and May (7 - 12), 2020. Records of alarms and/or

records of appropriate follow-up action was not indicated. Testing

company recommended sensor replacement in June 2019. CORRECTIVE ACTION: Owner/operator shall ensure all alarms are properly addressed and records of appropriate follow-up action for alarm conditions are initiated, documented and maintained on site. ICC Technician was able to clear alarms at the time of this inspection. Owner / Operator shall continue to investigate the cause of continuing alarms and repair or

replace sensors as necessary.

Violation Division: Riverside County Department of Env Health

52125

Violation Program: UST Violation Source: CERS,

Site ID:

Site Name: Nicholas Liquor & Gas

Violation Date: 03-04-2020

Citation: 23 CCR 16 2712(b)(1)(G) - California Code of Regulations, Title 23,

Chapter 16, Section(s) 2712(b)(1)(G)

Direction Distance Elevation

ion Site Database(s) EPA ID Number

CIRCLE K #0312 (Continued)

S104025206

EDR ID Number

Violation Description: Failure to comply with one or more of the following overfill

prevention equipment requirements: Alert the transfer operator when the tank is 90 percent full by restricting the flow into the tank or triggering an audible and visual alarm; or Restrict delivery of flow to the tank at least 30 minutes before the tank overfills, provided the restriction occurs when the tank is filled to no more than 95 percent of capacity; and activate an audible alarm at least five minutes before the tank overfills; or Provide positive shut-off of flow to the tank when the tank is filled to no more than 95 percent of capacity; or Provide positive shut-off of flow to the tank so that none of the fittings located on the top of the tank are exposed to product due to overfilling. Install/retrofit overfill prevention equipment that does not use flow restrictors on vent piping to meet overfill prevention equipment requirements when the overfill prevention equipment is installed, repaired, or replaced on and after October 1, 2018. For USTs installed before October 1, 2018, perform an inspection by October 13, 2018 and every 36 months thereafter. For USTs installed on and after October 1, 2018, perform an inspection at installation and every 36 months thereafter. Inspected within 30 days after a repair to the overfill prevention equipment. Inspected using an applicable manufacturer guidelines, industry codes, engineering standards, or a method approved by a professional engineer. Inspected by a certified UST service technician. Maintain records of overfill prevention equipment inspection for 36 months.

Violation Notes: Returned to compliance on 03/09/2020.
Violation Division: Riverside County Department of Env Health

Violation Program: UST Violation Source: CERS,

Site ID: 52125

Site Name: Nicholas Liquor & Gas

Violation Date: 05-22-2015

Citation: 23 CCR 16 2712(i) - California Code of Regulations, Title 23, Chapter

16, Section(s) 2712(i)

Violation Description: Failure to submit, obtain approval, or maintain a complete/accurate

response plan.

Violation Notes: Returned to compliance on 06/02/2015.
Violation Division: Riverside County Department of Env Health

Violation Program: UST Violation Source: UST CERS,

Site ID: 52125

Site Name: Nicholas Liquor & Gas

Violation Date: 05-31-2018

Citation: 23 CCR 16 2636(f)(1) - California Code of Regulations, Title 23,

Chapter 16, Section(s) 2636(f)(1)

Violation Description: Failure of the leak detection equipment to have an audible and visual

alarm as required.

Violation Notes: Returned to compliance on 09/17/2018.

Violation Division: Riverside County Department of Env Health

Violation Program: UST Violation Source: CERS,

Site ID: 52125

Site Name: Nicholas Liquor & Gas

Violation Date: 06-13-2016

Citation: 23 CCR 16 2665 - California Code of Regulations, Title 23, Chapter 16,

Distance EDR ID Number
Elevation Site EDA ID Number

CIRCLE K #0312 (Continued)

S104025206

Section(s) 2665

Violation Description: Failure of the overfill prevention system to meet one of the following

requirements: Alert the transfer operator when the tank is 90 percent full by restricting the flow into the tank or triggering an audible and visual alarm; or Restrict delivery of flow to the tank at least 30 minutes before the tank overfills, provided the restriction occurs when the tank is filled to no more than 95 percent of capacity; and activate an audible alarm at least five minutes before the tank overfills; or Provide positive shut-off of flow to the tank when the tank is filled to no more than 95 percent of capacity; or Provide positive shut-off of flow to the tank so that none of the fittings located on the top of the tank are exposed to product due to

overfilling.

Violation Notes: Returned to compliance on 01/02/2018. 87 ATG broken cable

Violation Division: Riverside County Department of Env Health

Violation Program: UST Violation Source: CERS,

Site ID: 52125

Site Name: Nicholas Liquor & Gas

Violation Date: 06-13-2016

Citation: 23 CCR 16 2641(a) - California Code of Regulations, Title 23, Chapter

16, Section(s) 2641(a)

Violation Description: Failure of leak detection equipment to be located such that equipment

is capable of detecting a leak at the earliest possible opportunity. Returned to compliance on 06/13/2016. 91 Fill sensor on side

Violation Division: Riverside County Department of Env Health

Violation Program: UST Violation Source: CERS,

Violation Notes:

Site ID: 52125

Site Name: Nicholas Liquor & Gas

Violation Date: 05-30-2019

Citation: HSC 6.95 25505(a)(4) - California Health and Safety Code, Chapter

6.95, Section(s) 25505(a)(4)

Violation Description: Failure to provide initial and annual training to all employees in

safety procedures in the event of a release or threatened release of a hazardous material or failure to document and maintain training

records for a minimum of three years.

Violation Notes: Returned to compliance on 07/08/2019. OBSERVATION: No training records

related to the HMBP program observed during inspection. Observed UST designated operator employee training only which does not include other hazardous materials storage on site (i.e. carbon dioxide). CORRECTIVE ACTION: Owner/operator shall provide training to all employees. Documentation shall be retained and be made available for

inspection for a minimum period of 3 years from the date of the

training.

Violation Division: Riverside County Department of Env Health

Violation Program: HMRRP Violation Source: CERS,

Site ID: 52125

Site Name: Nicholas Liquor & Gas

Violation Date: 05-12-2020

Citation: 23 CCR 16 2715(c)(4) - California Code of Regulations, Title 23,

Chapter 16, Section(s) 2715(c)(4)

Violation Description: Failure to maintain a list of employees trained by the designated

Distance Elevation Site EDR ID Number

Database(s) EPA ID Number

CIRCLE K #0312 (Continued) S104025206

operator on-site or off-site at a readily available location, if approved by the UPA. For training that occurs on or after October 1, 2018, failure to maintain a copy of the "Facility Employee Training Certificate" on-site or off-site at a readily available location, if

approved by the UPA.

Violation Notes: Returned to compliance on 06/23/2020. OBSERVATION: Owner/operator

unable to produce a current list of employees trained by the

designated operator. CORRECTIVE ACTION: Owner/operator shall provide list of employees trained by the designated operator and maintain on site readily available for review. Employees are required to be trained within 30 days of hire. Employees hired on/after 10/13/2018

are required to be trained before assuming their duties.

Violation Division: Riverside County Department of Env Health

Violation Program: UST Violation Source: CERS,

Site ID: 52125

Site Name: Nicholas Liquor & Gas

Violation Date: 06-13-2016

Citation: 23 CCR 16 2636(f)(1) - California Code of Regulations, Title 23,

Chapter 16, Section(s) 2636(f)(1)

Violation Description: Failure of the double-walled pressurized piping to be continuously

monitored with a system that activates an audible and visual alarm or

stops flow at the dispenser when a leak is detected.

Violation Notes: Returned to compliance on 01/02/2018. Float Chain fail UDC 3/4.

Violation Division: Riverside County Department of Env Health

Violation Program: UST Violation Source: UST CERS,

Site ID: 52125

Site Name: Nicholas Liquor & Gas

Violation Date: 04-27-2015

Citation: 22 CCR 12 66262.12 - California Code of Regulations, Title 22, Chapter

12, Section(s) 66262.12

Violation Description: Failure to obtain and/or maintain an Active EPA ID.

Violation Notes: Returned to compliance on 06/29/2015.
Violation Division: Riverside County Department of Env Health

Violation Program: HW Violation Source: CERS,

Site ID: 52125

Site Name: Nicholas Liquor & Gas

Violation Date: 05-30-2019

Citation: HSC 6.7 25284, 25286 - California Health and Safety Code, Chapter 6.7,

Section(s) 25284, 25286

Violation Description: Failure to submit a complete and accurate application for a permit to

operate a UST, or for renewal of the permit.

Violation Notes: Returned to compliance on 07/08/2019. OBSERVATION: Observed 87, 89,

and 91 UST Tank Information pages submitted in CERS to be inaccurate. The overfill prevention equipment selected in CERS reflects fill tube shut off vales (flappers) as the only overfill prevention. Fill tube shut off valves are not equipped on the USTs on site, as verified at the time of inspection today. CORRECTIVE ACTION: Owner/operator shall make the corrections noted above to the UST Tank Information pages mentioned above and re-submit updated forms in CERS. Please indicate

the accurate overfill prevention equipment for the USTs on site.

Violation Division: Riverside County Department of Env Health

Direction Distance

Elevation Site Database(s) EPA ID Number

CIRCLE K #0312 (Continued)

S104025206

EDR ID Number

Violation Program: UST Violation Source: CERS,

Site ID: 52125

Site Name: Nicholas Liquor & Gas

Violation Date: 05-22-2015

Citation: 23 CCR 16 2711(a)(8) - California Code of Regulations, Title 23,

Chapter 16, Section(s) 2711(a)(8)

Violation Description: Failure to submit, obtain approval, or maintain a complete/accurate

plot plan.

Violation Notes: Returned to compliance on 06/02/2015.
Violation Division: Riverside County Department of Env Health

Violation Program: UST Violation Source: CERS,

Site ID: 52125

Site Name: Nicholas Liquor & Gas

Violation Date: 04-27-2015

Citation: HSC 6.7 25286 - California Health and Safety Code, Chapter 6.7,

Section(s) 25286

Violation Description: Failure to obtain and maintain a valid Board of Equalization account

number.

Violation Notes: Returned to compliance on 07/16/2015.
Violation Division: Riverside County Department of Env Health

Violation Program: UST Violation Source: UST CERS,

Site ID: 52125

Site Name: Nicholas Liquor & Gas

Violation Date: 05-22-2015

Citation: 23 CCR 16 2712(i) - California Code of Regulations, Title 23, Chapter

16, Section(s) 2712(i)

Violation Description: Failure to maintain on site an approved monitoring plan.

Violation Notes: Returned to compliance on 06/02/2015.
Violation Division: Riverside County Department of Env Health

Violation Program: UST Violation Source: CERS,

Evaluation:

Eval General Type: Compliance Evaluation Inspection

Eval Date: 08-13-2013

Violations Found: No

Eval Type: Routine done by local agency

Eval Notes: Not reported

Eval Division: Riverside County Department of Env Health

Eval Program: HMRRP Eval Source: CERS,

Eval General Type: Compliance Evaluation Inspection

Eval Date: 11-05-2014

Violations Found: No

Eval Type: Routine done by local agency

Eval Notes: Not reported

Eval Division: Riverside County Department of Env Health

Eval Program: HMRRP Eval Source: CERS,

MAP FINDINGS Map ID

Direction Distance

EDR ID Number Elevation Site **EPA ID Number** Database(s)

CIRCLE K #0312 (Continued)

S104025206

Eval General Type: Compliance Evaluation Inspection

05-02-2017 Eval Date: Violations Found: Yes

Routine done by local agency Eval Type:

Eval Notes: Not reported

Riverside County Department of Env Health **Eval Division:**

Eval Program: UST Eval Source: CERS,

Eval General Type: Compliance Evaluation Inspection

Eval Date: 05-11-2021 Violations Found: No

Eval Type: Routine done by local agency

Eval Notes: The purpose of this visit is to conduct an annual monitoring

> certification testing. Service Technician (ICC # 8186010) with Shancor testing, is on site performing the monitoring certification test and an overfill test. NOTE: Inspector arrived about 20 minutes after the set time for the test due to heavy traffic. Technician and his crew (x2) were already done performing all 9 sensors testing. Veeder-Root print-out reading for the day of confirmed the passing of all sensors. NOTE: Facility is non operational at this time, prior to resuming operation facility shall complete full monitoring system requirements. Owner/ operator shall initiate proper repairs. This location holds three fuel tanks products 91/89/and 87. The two bases of the none functioning UDC's are observed to be lacking the ability of continuous monitoring since the float and chain assembly are missing. No Line Leak Detector testing is available at this site at the time of this

inspection. [Truncated]

Riverside County Department of Env Health **Eval Division:**

UST Eval Program: Eval Source: CERS,

Eval General Type: Compliance Evaluation Inspection

Eval Date: 05-30-2019 Violations Found: Yes

Eval Type: Routine done by local agency

Annual monitoring certification today. Shancor on site for testing. **Eval Notes:**

> Service Technician: John Reilly ICC 5249679. Note: The USTs on site are being maintained and monitored, however the facility is not actively dispensing fuel. Secondary containment (SB989) testing was conducted on 7/8/2016 with failures and the supplemental retest was conducted on 5/2/17. Historical test results indicate SB989 testing was conducted on 5/30/2013, therefore, secondary containment test is

coming due on 5/30/2019.

Eval Division: Riverside County Department of Env Health

Eval Program: UST Eval Source: CERS,

Eval General Type: Other/Unknown Eval Date: 06-04-2014

Violations Found: No

Eval Type: Other, not routine, done by local agency

Eval Notes: Not reported

Eval Division: Riverside County Department of Env Health

Eval Program: UST **Eval Source:** CERS.

Direction Distance

Elevation Site Database(s) EPA ID Number

CIRCLE K #0312 (Continued)

S104025206

EDR ID Number

Eval General Type: Other/Unknown Eval Date: 06-29-2015

Violations Found: No

Eval Type: Other, not routine, done by local agency

Eval Notes: Not reported

Eval Division: Riverside County Department of Env Health

Eval Program: UST Eval Source: CERS,

Eval General Type: Other/Unknown Eval Date: 07-08-2016

Violations Found: No

Eval Type: Other, not routine, done by local agency

Eval Notes: SB989 Repairs and testing by SanCor (w/ M. Shalhub)

Eval Division: Riverside County Department of Env Health

Eval Program: UST Eval Source: CERS,

Eval General Type: Compliance Evaluation Inspection

Eval Date: 08-13-2013

Violations Found: No

Eval Type: Routine done by local agency

Eval Notes: Not reported

Eval Division: Riverside County Department of Env Health

Eval Program: HW Eval Source: CERS,

Eval General Type: Compliance Evaluation Inspection

Eval Date: 08-14-2013 Violations Found: No

Eval Type: Routine done by local agency

Eval Notes: Not reported

Eval Division: Riverside County Department of Env Health

Eval Program: HMRRP
Eval Source: CERS,

Eval General Type: Other/Unknown Eval Date: 11-05-2014

Violations Found: No

Eval Type: Other, not routine, done by local agency

Eval Notes: Not reported

Eval Division: Riverside County Department of Env Health

Eval Program: UST Eval Source: CERS,

Eval General Type: Compliance Evaluation Inspection

Eval Date: 05-12-2020

Violations Found: Yes

Eval Type: Routine done by local agency

Eval Notes: This facility is currently not dispensing gas. UDC are partially

removed. Annual Monitoring Certification and routine UST inspection were performed today to ensure the monitoring system is maintained and functioning. Note: Line Leak Detector was not tested as there are no functioning UDC, nor do the turbines turn on at this time. The float and chain assemblies in the remaining base of UDC 1/2 are removed and the assemblies in the base of UDC 3/4 are broken. The fill cap on the 91 fill was severely corroded and required minor repairs to become

Distance EDR ID Number Elevation Site EDR ID Number Database(s) EPA ID Number

CIRCLE K #0312 (Continued)

Eval Division:

S104025206

liquid tight. All three fill sumps had approximately 1+ gallon of liquid in them, that the technician pumped out. All three annulars were in high liquid alarm and have a history of alarming. Sensor

replacement was recommended by the testing company June of 2019. Due

to the condition of the system and the ongoing collection of liquid that is potentially hazardous, facility shall maintain a labeled,

liquid, hazardous waste container [Truncated] Riverside County Department of Env Health

Eval Program: UST Eval Source: CERS,

Eval General Type: Compliance Evaluation Inspection

Eval Date: 05-30-2019

Violations Found: No

Eval Type: Routine done by local agency

Eval Notes: Facility is a convenience store with underground storage tanks. The

facility is not actively dispensing fuel, however the USTs on site are being maintained and monitored. Hazardous waste generated on site includes potentially hazardous UST test water. There are no hazardous waste containers actively accumulating waste on site at the time of

inspection. No violations observed at the time of inspection.

Eval Division: Riverside County Department of Env Health

Eval Program: HW Eval Source: CERS,

Eval General Type: Compliance Evaluation Inspection

Eval Date: 05-30-2019 Violations Found: Yes

Violations Found.

Eval Type: Routine done by local agency

Eval Notes: Facility is a convenience store with underground storage tanks. The facility is not actively dispensing fuel, however the USTs on site are

being maintained and monitored. Hazardous materials on site include

gasoline and carbon dioxide.

Eval Division: Riverside County Department of Env Health

Eval Program: HMRRP Eval Source: CERS,

Eval General Type: Compliance Evaluation Inspection

Eval Date: 05-31-2018 Violations Found: Yes

Eval Type: Routine done by local agency

Eval Notes: Not reported

Eval Division: Riverside County Department of Env Health

Eval Program: UST Eval Source: CERS,

Eval General Type: Other/Unknown Eval Date: 06-10-2015

Violations Found: No

Eval Type: Other, not routine, done by local agency

Eval Notes: Gave retraction letter for violations 2010010, 2030046, 2030041,

2010007, and 2030033 from inspection dated $5/22/2015\,$

Eval Division: Riverside County Department of Env Health

Eval Program: UST Eval Source: CERS,

Eval General Type: Other/Unknown

MAP FINDINGS Map ID Direction

Distance

EDR ID Number Elevation Site Database(s) **EPA ID Number**

CIRCLE K #0312 (Continued)

S104025206

Eval Date: 01-02-2018

Violations Found: No

Eval Type: Other, not routine, done by local agency

Eval Notes: Not reported

Eval Division: Riverside County Department of Env Health

Eval Program: UST Eval Source: CERS,

Eval General Type: Compliance Evaluation Inspection

Eval Date: 05-22-2015

Violations Found: Yes

Eval Type: Routine done by local agency

Eval Notes: Not reported

Eval Division: Riverside County Department of Env Health

Eval Program: UST **Eval Source:** CERS,

Eval General Type: Compliance Evaluation Inspection

Eval Date: 06-04-2014

Violations Found: No

Eval Type: Routine done by local agency

Eval Notes: Not reported

Eval Division: Riverside County Department of Env Health

Eval Program: UST Eval Source: CERS,

Eval General Type: Other/Unknown Eval Date: 06-13-2016

Violations Found: No

Eval Type: Other, not routine, done by local agency

Eval Notes: CMD cont and SB989 Testing

Eval Division: Riverside County Department of Env Health

Eval Program: **Eval Source:** CERS,

Other/Unknown Eval General Type: 07-08-2019 Eval Date:

Violations Found: No

Eval Type: Other, not routine, done by local agency

Re-inspection following routine inspection on May 30, 2019. Paperwork **Eval Notes:**

verification only. Monitoring certification took place on May 30, 2019. All violations were observed to be corrected at the time of re-inspection. NOTE: Secondary containment testing and overfill prevention equipment testing today was witnessed at the time of re-inspection. Shancor Inc. on site for testing. Ball float visual inspection only due to technician inability to remove the ball float without compromising the tank. David Simon ICC: 8191470.

Riverside County Department of Env Health

Eval Program: UST Eval Source: CERS.

Eval Division:

Eval General Type: Compliance Evaluation Inspection

11-05-2014 Eval Date: Violations Found: Yes

Eval Type: Routine done by local agency

Eval Notes: Not reported

Eval Division: Riverside County Department of Env Health

Direction Distance

Elevation Site Database(s) EPA ID Number

CIRCLE K #0312 (Continued)

S104025206

EDR ID Number

Eval Program: HW Eval Source: CERS,

Eval General Type: Other/Unknown
Eval Date: 03-02-2020
Violations Found: Yes

Eval Type: Other, not routine, done by local agency

Eval Notes: Not reported

Eval Division: Riverside County Department of Env Health

Eval Program: UST Eval Source: CERS,

Eval General Type: Compliance Evaluation Inspection

Eval Date: 04-27-2015

Violations Found: No

Eval Type: Routine done by local agency

Eval Notes: Not reported

Eval Division: Riverside County Department of Env Health

Eval Program: HMRRP Eval Source: CERS,

Eval General Type: Compliance Evaluation Inspection

Eval Date: 04-27-2015

Violations Found: Yes

Eval Type: Routine done by local agency

Eval Notes: Not reported

Eval Division: Riverside County Department of Env Health

Eval Program: HW Eval Source: CERS,

Eval General Type: Compliance Evaluation Inspection

Eval Date: 04-27-2015 Violations Found: Yes

Eval Type: Routine done by local agency

Eval Notes: Not reported

Eval Division: Riverside County Department of Env Health

Eval Program: UST Eval Source: CERS,

Eval General Type: Compliance Evaluation Inspection

Eval Date: 06-13-2016 Violations Found: Yes

Eval Type: Routine done by local agency

Eval Notes: Annual CMD

Eval Division: Riverside County Department of Env Health

Eval Program: UST Eval Source: CERS,

Eval General Type: Other/Unknown Eval Date: 07-08-2019

Violations Found: No

Eval Type: Other, not routine, done by local agency

Eval Notes: Not reported

Eval Division: Riverside County Department of Env Health

Eval Program: HMRRP Eval Source: CERS.

Direction Distance

Elevation Site Database(s) EPA ID Number

CIRCLE K #0312 (Continued)

S104025206

EDR ID Number

Eval General Type: Other/Unknown Eval Date: 08-13-2013

Violations Found: Yes

Eval Type: Other, not routine, done by local agency

Eval Notes: Not reported

Eval Division: Riverside County Department of Env Health

Eval Program: UST Eval Source: CERS,

Eval General Type: Compliance Evaluation Inspection

Eval Date: 09-04-2018

Violations Found: No

Eval Type: Routine done by local agency

Eval Notes: Facility is liquor store with UST systems that are currently not being

operated (no dispensers) but are properly monitored. Due to this, waste streams are limited to test water and absorbents used for any

extraordinary vehicle discharges (oil/antifreeze leaks).

Eval Division: Riverside County Department of Env Health

Eval Program: HW Eval Source: CERS,

Eval General Type: Compliance Evaluation Inspection

Eval Date: 09-04-2018

Violations Found: No

Eval Type: Routine done by local agency

Eval Notes: The facility is a liquor store with UST systems that are not in use

but being monitored. Reportable materials are C02, gasoline, and waste

solids/liquids drums.

Eval Division: Riverside County Department of Env Health

Eval Program: HMRRP Eval Source: CERS,

Enforcement Action:

Site ID: 52125

Site Name: Nicholas Liquor & Gas
Site Address: 12255 HEACOCK ST
Site City: MORENO VALLEY

 Site Zip:
 92557

 Enf Action Date:
 04-27-2015

Enf Action Type: Notice of Violation (Unified Program)

Enf Action Description: Notice of Violation Issued by the Inspector at the Time of Inspection

Enf Action Notes: Not reported

Enf Action Division: Riverside County Department of Env Health

Enf Action Program: HW Enf Action Source: CERS,

Site ID: 52125

Site Name: Nicholas Liquor & Gas
Site Address: 12255 HEACOCK ST
Site City: MORENO VALLEY

Site Zip: 92557 Enf Action Date: 04-27-2015

Enf Action Type: Notice of Violation (Unified Program)

Enf Action Description: Notice of Violation Issued by the Inspector at the Time of Inspection

Enf Action Notes: Not reported

Enf Action Division: Riverside County Department of Env Health

Enf Action Program: UST

Direction Distance

EDR ID Number Elevation Site Database(s) **EPA ID Number**

CIRCLE K #0312 (Continued)

S104025206

Enf Action Source: CERS.

52125 Site ID:

Site Name: Nicholas Liquor & Gas Site Address: 12255 HEACOCK ST MORENO VALLEY Site City:

Site Zip: 92557 Enf Action Date: 05-22-2015

Enf Action Type: Notice of Violation (Unified Program)

Enf Action Description: Notice of Violation Issued by the Inspector at the Time of Inspection

Enf Action Notes: Not reported

Enf Action Division: Riverside County Department of Env Health

Enf Action Program: UST Enf Action Source: CERS,

Site ID: 52125

Site Name: Nicholas Liquor & Gas 12255 HEACOCK ST Site Address: Site City: MORENO VALLEY

Site Zip: 92557 Enf Action Date: 07-28-2016

Enf Action Type: AEO - Unified Program

Enf Action Description: Administrative Enforcement Order Based on the Unified Program Statute

Enf Action Notes: Fines/Penalties Assessed: \$500.00. Enf Action Division: Riverside County Department of Env Health

Enf Action Program: UST Enf Action Source: CERS,

Site ID: 52125

Site Name: Nicholas Liquor & Gas Site Address: 12255 HEACOCK ST Site City: MORENO VALLEY

Site Zip: Enf Action Date: 08-13-2013

Enf Action Type: Notice of Violation (Unified Program)

Enf Action Description: Notice of Violation Issued by the Inspector at the Time of Inspection

Enf Action Notes: Not reported

Enf Action Division: Riverside County Department of Env Health

UST Enf Action Program: Enf Action Source: CERS,

Site ID: 52125

Site Name: Nicholas Liquor & Gas 12255 HEACOCK ST Site Address: Site City: MORENO VALLEY

Site Zip: 92557 Enf Action Date: 11-05-2014

Enf Action Type: Notice of Violation (Unified Program)

Enf Action Description: Notice of Violation Issued by the Inspector at the Time of Inspection

Enf Action Notes: Not reported

Enf Action Division: Riverside County Department of Env Health

Enf Action Program: HW Enf Action Source: CERS,

Coordinates:

Site ID: 52125

Facility Name: Nicholas Liquor & Gas

MAP FINDINGS Map ID Direction

Distance

EDR ID Number Elevation Site Database(s) **EPA ID Number**

CIRCLE K #0312 (Continued)

S104025206

Env Int Type Code: **HWG** Program ID: 10559671 Coord Name: Not reported

Ref Point Type Desc: Center of a facility or station.,

Latitude: 33.942460 Longitude: -117.244120

Affiliation:

Affiliation Type Desc: **Environmental Contact** Entity Name: **GHATAS HALAWI** Entity Title: Not reported Affiliation Address: 12255 Heacock St Affiliation City: Moreno Valley

Affiliation State: CA

Affiliation Country: Not reported Affiliation Zip: 92557 Affiliation Phone:

Affiliation Type Desc: **CUPA District**

Riverside Cnty Env Health **Entity Name:**

Entity Title: Not reported

Affiliation Address: 4065 County Circle Drive, Room 104

Affiliation City: Riverside Affiliation State: CA Affiliation Country: Not reported Affiliation Zip: 92503

Affiliation Phone: (951) 358-5055,

Affiliation Type Desc: Legal Owner **GHATAS HALAWI** Entity Name: Entity Title: Not reported Affiliation Address: 12255 Heacock St Affiliation City: Moreno Valley Affiliation State: CA Affiliation Country: **United States** Affiliation Zip: 92557 Affiliation Phone: (951) 237-0622,

Property Owner Affiliation Type Desc: Entity Name: MIN TAI INVESTMENT

Entity Title: Not reported Affiliation Address: 12255 Heacock St Affiliation City: Moreno Valley

Affiliation State:

Affiliation Country: **United States** Affiliation Zip: 92557

(951) 601-9888, Affiliation Phone:

Affiliation Type Desc: **UST Tank Owner** Entity Name: Min Tai Investment **Entity Title:** Not reported Affiliation Address: 12255 Heacock St. Affiliation City: Moreno Valley

Affiliation State: CA

United States Affiliation Country: Affiliation Zip: 92557

(951) 601-9888, Affiliation Phone:

Distance Elevation

nce EDR ID Number tition Site Database(s) EPA ID Number

CIRCLE K #0312 (Continued)

S104025206

Affiliation Type Desc: **Document Preparer** Dianne Fowler **Entity Name:** Entity Title: Not reported Affiliation Address: Not reported Affiliation City: Not reported Affiliation State: Not reported Affiliation Country: Not reported Affiliation Zip: Not reported

Affiliation Phone: ,

Affiliation Type Desc: Identification Signer
Entity Name: GHATAS HALAWI
Entity Title: OWNER / OPERATOR

Affiliation Address:

Affiliation City:

Affiliation State:

Affiliation Country:

Affiliation Zip:

Not reported

Not reported

Not reported

Not reported

Not reported

Not reported

Affiliation Phone: ,

UST Permit Applicant Affiliation Type Desc: Entity Name: Ghatas Halawi **Entity Title:** Operator Affiliation Address: Not reported Affiliation City: Not reported Affiliation State: Not reported Affiliation Country: Not reported Affiliation Zip: Not reported (951) 237-0922, Affiliation Phone:

Affiliation Type Desc:

UST Tank Operator
Entity Name:
GHATAS HALAWI
Entity Title:
Not reported
Affiliation Address:
12255 Heacock St.
Affiliation City:
Moreno Valley

Affiliation State: CA

Affiliation Country: United States
Affiliation Zip: 92557

Affiliation Phone: (951) 237-0922,

Affiliation Type Desc: Facility Mailing Address

Entity Name: Mailing Address
Entity Title: Not reported
Affiliation Address: 12255 Heacock St
Affiliation City: Moreno Valley

Affiliation State: CA

Affiliation Country: Not reported
Affiliation Zip: 92557
Affiliation Phone: ,

Affiliation Type Desc: Operator

Entity Name: GHATAS HALAWI
Entity Title: Not reported
Affiliation Address: Not reported
Affiliation City: Not reported
Affiliation State: Not reported
Affiliation Country: Not reported

Direction Distance

EDR ID Number Elevation Site Database(s) **EPA ID Number**

CIRCLE K #0312 (Continued)

S104025206

Affiliation Zip: Not reported (951) 237-0622, Affiliation Phone:

Affiliation Type Desc: Parent Corporation **Entity Name:** Nicholas Liquor & Gas

Entity Title: Not reported Affiliation Address: Not reported Affiliation City: Not reported Affiliation State: Not reported Affiliation Country: Not reported Affiliation Zip: Not reported

Affiliation Phone:

Affiliation Type Desc: **UST Property Owner Name** MIN TAI INVESTMENT Entity Name:

Entity Title: Not reported Affiliation Address: 12255 Heacock St. Affiliation City: Moreno Valley

Affiliation State: CA

United States Affiliation Country: Affiliation Zip: 92557

Affiliation Phone: (951) 601-9888,

HWTS:

Name: **NICHOLAS LIQUOR & GAS** Address: 12255 HEACOCK ST

Address 2: Not reported

City, State, Zip: MORENO VALLEY, CA 92557

CAL000406808 EPA ID: Inactive Date: Not reported Create Date: 05/14/2015 Last Act Date: Not reported Mailing Name: Not reported

Mailing Address: 12255 HEACOCK ST

Mailing Address 2: Not reported

Mailing City, State, Zip: MORENO VALLEY, CA 92557

Owner Name: **GHATTAS HALAWI** Owner Address: 12255 HEACOCK ST Owner Address 2: Not reported

Owner City, State, Zip: MORENO VALLEY, CA 92557

Contact Name: **GHATAS HALAWI** Contact Address: 12255 HEACOCK ST

Contact Address 2: Not reported

City, State, Zip: MORENO VALLEY, CA 92557

Facility Status: Active **PERMANENT** Facility Type: Category: STATE Latitude: 33.942456 Longitude: -117.2441565

NAICS:

EPA ID: CAL000406808

Create Date: 2015-05-14 08:15:57.460

NAICS Code: 44719

NAICS Description: Other Gasoline Stations Issued EPA ID Date: 2015-05-14 08:15:57.43300

Direction Distance

Elevation Site Database(s) EPA ID Number

CIRCLE K #0312 (Continued) S104025206

Inactive Date: Not reported

Facility Name:

Racility Address:

Facility Address:

Facility Address 2:

Facility City:

Not reported

MORENO VALLEY

Facility County:

Facility State:

CA

Facility Zip:

92557

 K85
 SHELL SERVICE STATION
 RCRA-SQG
 1006805304

 East
 12301 HEACOCK
 LUST
 CAR000125682

1/4-1/2 MORENO VALLEY, CA 92557 FINDS 0.498 mi. ECHO

2629 ft. Site 2 of 2 in cluster K Cortese
Relative:
Lower CERS
HWTS

Actual: 1647 ft. RCRA-SQG:

Date Form Received by Agency: 20020814

Handler Name: SHELL SERVICE STATION

Handler Address: 12301 HEACOCK

Handler City, State, Zip: MORENO VALLEY, CA 92557

EPA ID: CAR000125682
Contact Name: SONDRA BIENVENU
Contact Address: P O BOX 2648

Contact City, State, Zip: HOUSTON, TX 77252-2648

Contact Telephone: 713-241-5036
Contact Fax: Not reported
Contact Email: Not reported
Contact Title: Not reported
EPA Region: 09
Land Type: Private

Federal Waste Generator Description: Small Quantity Generator

Non-Notifier:

Biennial Report Cycle:

Accessibility:

Active Site Indicator:

State District Owner:

State District:

Mot reported

Not reported

Handler Activities

Not reported

Not reported

Not reported

P O BOX 2648

Mailing City, State, Zip: HOUSTON, TX 77252-2648
Owner Name: EQUILON ENTERPRISES L L C

Owner Type: Private
Operator Name: Not reported
Operator Type: Not reported

Short-Term Generator Activity: No Importer Activity: No Mixed Waste Generator: No Transporter Activity: No Transfer Facility Activity: No Recycler Activity with Storage: Nο Small Quantity On-Site Burner Exemption: No Smelting Melting and Refining Furnace Exemption: No Underground Injection Control: No Off-Site Waste Receipt: No Universal Waste Indicator: No

EDR ID Number

Distance EDR ID Number
Elevation Site EDR ID Number
Database(s) EPA ID Number

SHELL SERVICE STATION (Continued)

1006805304

Universal Waste Destination Facility: No Federal Universal Waste: No

Active Site Fed-Reg Treatment Storage and Disposal Facility:
Active Site Converter Treatment storage and Disposal Facility:
Active Site State-Reg Treatment Storage and Disposal Facility:
Not reported
Not reported

Active Site State-Reg Handler: ---

Federal Facility Indicator:

Hazardous Secondary Material Indicator:

Not reported
N

Sub-Part K Indicator: Not reported

Commercial TSD Indicator: No

Treatment Storage and Disposal Type:

2018 GPRA Permit Baseline:

2018 GPRA Renewals Baseline:

Not on the Baseline

Permit Renewals Workload Universe:

Not reported

Not reported

Permit Workload Universe:
Permit Progress Universe:
Post-Closure Workload Universe:
Not reported
Not reported
Closure Workload Universe:
Not reported
Not reported

202 GPRA Corrective Action Baseline:

Corrective Action Workload Universe:

Subject to Corrective Action Universe:

No
Non-TSDFs Where RCRA CA has Been Imposed Universe:

TSDFs Potentially Subject to CA Under 3004 (u)/(v) Universe:

No
TSDFs Only Subject to CA under Discretionary Auth Universe:

No

Corrective Action Priority Ranking: No NCAPS ranking

Significant Non-Complier Universe: No Unaddressed Significant Non-Complier Universe: No Addressed Significant Non-Complier Universe: No Significant Non-Complier With a Compliance Schedule Universe: No

Financial Assurance Required: Not reported Handler Date of Last Change: 20021107 Recognized Trader-Importer: No Recognized Trader-Exporter: No Importer of Spent Lead Acid Batteries: No Exporter of Spent Lead Acid Batteries: No Recycler Activity Without Storage: No Manifest Broker: No

Nο

Hazardous Waste Summary:

Sub-Part P Indicator:

Waste Code: D001

Waste Description: IGNITABLE WASTE

Waste Code: D018
Waste Description: BENZENE

Handler - Owner Operator:

Owner/Operator Indicator: Owner

Owner/Operator Name: EQUILON ENTERPRISES L L C

Direction Distance

Elevation Site Database(s) EPA ID Number

SHELL SERVICE STATION (Continued)

1006805304

EDR ID Number

Legal Status: Private

Date Became Current: Not reported

Date Ended Current: Not reported

Owner/Operator Address: P O BOX 2648

Owner/Operator City, State, Zip: HOUSTON, TX 77252-2648

Owner/Operator Telephone: 713-241-5036
Owner/Operator Telephone Ext: Not reported
Owner/Operator Fax: Not reported
Owner/Operator Email: Not reported

Historic Generators:

Receive Date: 20020814

Handler Name: SHELL SERVICE STATION

Federal Waste Generator Description: Small Quantity Generator

State District Owner: Not reported

Large Quantity Handler of Universal Waste:

Recognized Trader Importer:

No
Recognized Trader Exporter:

No
Spent Lead Acid Battery Importer:

No
Spent Lead Acid Battery Exporter:

No
Current Record:

Yes

Non Storage Recycler Activity: Not reported Electronic Manifest Broker: Not reported

List of NAICS Codes and Descriptions:

NAICS Codes: No NAICS Codes Found

Facility Has Received Notices of Violations:

Violations: No Violations Found

Evaluation Action Summary:

Evaluations: No Evaluations Found

LUST:

Name: SHELL HEACOCK

Address: 12301 HEACOCK STREET
City, State, Zip: MORENO VALLEY, CA 92557
Lead Agency: RIVERSIDE COUNTY LOP

Case Type: LUST Cleanup Site

Geo Track: http://geotracker.waterboards.ca.gov/profile_report.asp?global_id=T0606526127

 Global Id:
 T0606526127

 Latitude:
 33.941812242

 Longitude:
 -117.243959667

Status: Completed - Case Closed

Status Date: 03/17/2017
Case Worker: SCB
RB Case Number: Not reported

Local Agency: RIVERSIDE COUNTY LOP File Location: Local Agency Warehouse

Local Case Number: 200319647

Potential Media Affect: Aquifer used for drinking water supply

Potential Contaminants of Concern: Gasoline

Site History: ***Data prior to 2005 does not appear in GeoTracker. Consult agency

files for all site data*** SITE HISTORY/RELEASE INFORMATION: December

Map ID MAP FINDINGS
Direction

Distance EDR ID Number Elevation Site EDR ID Number Database(s) EPA ID Number

SHELL SERVICE STATION (Continued)

1006805304

2002: Four 10,000-gal gasoline USTs and associated piping and dispensers were removed. Petroleum impacts were detected in all of the UST cavity samples (maximum 6500 ppm TPHg, ND benzene, 13 ppm MTBE, and 54 ppm TBA T3Sd at 13) and below the eastern dispenser south of the station building. Approximately 1174 tons of soil were removed from the UST cavity to 9 ft depth and from the impacted dispenser location to 8 ft depth. Two new USTs (12,000-gal and 20,000-gal) were installed in the same UST cavity/location. ASSESSMENT: Between March 2003 and May 2009, a total of 15 gw monitoring wells, 8 vapor extraction wells, 6 sparge wells, and 3 soil borings were drilled/installed on- and off-site to assess soil and gw impacts and for remedial purposes. Subsurface conditions have been determined to be adequately assessed and impacts delineated to the extent possible. (Highway 60 freeway is located directly south and downgradient of the site precluded drilling in this area) The findings of the investigations include: Subsurface Soil Types: interbedded layers of fine- to coarse-grained sands and silts to depths ranging from 25 to 40 feet below grade (ft bg) underlain by weathered tonalite bedrock. GW was encountered during drilling at approximate depths between 85 and 110 ft bg. Contaminants of Concern: MTBE and TBA have accounted for most of the contaminants detected in both the soil and gw. Results for TPHg, BTXE and other VOCs have shown very low to non-detectable concentrations. Soil Plume: The bulk of the soil plume was located in the UST area with impacts extending laterally at the capillary fringe. Excluding the UST cavity samples, the highest soil detections were 24 ppm TPHg (SVE-3d40), 0.011 ppm B (MW-17d105), 45 ppm MTBE (SB-2d40), and 39 ppm TBA (SP-8d75) with other compounds detected at significantly lower concentrations. GW Plume: The dissolved plume was present in the southern portion of the site and extended off-site to the south (downgradient) under the freeway. REMEDIATION: Excavation - 2002 - Approximately 1174 tons of soil were removed from the impacted dispenser area (to 8 ft depth) and from the UST cavity during UST replacement activities. Soil Vapor Extraction (SVE) Pilot Testing - 2006 SVE testing was conducted using multi-cased wells SVE-2 and SVE-3. Mass removal rates for SVE-3A were estimated at 5.35 lb/day for TPH and 4.35 lb/day for MTBE. The radius of influence (ROI) varied from 20 to 140 ft, depending on the permeability of soils, however, the SVE system was designed using a conservative ROI of 24 ft. Soil Vapor Extraction (SVE) Remediation Sept. 2006 to July 2010 - SVE operated nearly four years extracting from varying combination of nineteen wells (SVE-1A/B/C, SVE-2A/B/C, SVE-3A/B/C, SVE-4S/D, SVE-5S/D, SVE-6S/D, SVE-7S/D, and SVE-9S/D). SVE removed approximately 3288 lb TPHg, 3 lb B, and 1029 lb MTBE. Air Sparging (AS) & Oxygen Pulsed Injection System (OPIS) Sept. 2006 to May 2012 - AS/OPIS was conducted to address dissolved phase impacts at the site. AS operations were initiated in Sept. 2006, after SVE startup, and continued until OPIS began in Nov 2007. OPIS (and SVE) continued operating through May 2010 using wells SP-5, SP-7, SP-8, SP-14 and SP-15. Following SVE rebound testing and verification drilling. SVE operations were terminated and the OPIS continued to operate for another year (Q1-2011 through Q1-2012) to address remaining gw impacts. In-Situ Chemical Oxidation (ISCO) Pilot Test June 2011 The ISCO pilot test included injection of 900 gal persulfate solution into INJ-1 and INJ-2 and collection of pre- and post-injection gw samples. Based on the data, Wayne Perry Inc. (WPI) concluded that observed concentration changes were within historical concentration fluctuations and it was not possible to determine if

Map ID
Direction
Distance

MAP FINDINGS

Elevation

Site

Database(s)

EDR ID Number EPA ID Number

SHELL SERVICE STATION (Continued)

1006805304

decreases were due to injection or natural processes. Further, the oxidant was unable to be effectively injected into the formation due to low permeability conditions. WPI concluded ISCO is not considered a viable remedial alternative for use at this site. GROUNDWATER MONITORING: GW monitoring has been conducted at the site since 2004. Water levels have ranged from 77 to 100 ft bg with an overall rise in the water table of approximately 15 ft. GW flow has been consistently to the south/southeast. GW impacts have migrated off-site to the south under the Caltrans right-of-way and Highway 60 freeway. Five gw monitoring wells and two injection wells were installed in the right-of-way along the freeway on-ramp, however, impacts appear to have extended under the freeway, preventing further proximal assessment. Two wells were installed on the south side of Highway 60 and used to define the southern extent of the dissolved plume. Historic Trends: Historically, the highest gw concentrations have been: 81,000 ppb TPHg (MW-7 Q2-2006), 440 ppb B (MW-3 Q1-2004), 120,000 ppb MTBE (MW -6 Q1-2006), and 320,000 ppb TBA (MW-16 Q4-2012). Current Conditions: During Q1-2016 gw monitoring event, water levels were approximately 73 to 76 ft bg with a flow direction of S10E at 0.0065 ft/ft. Maximum gw concentrations were: 6,900 ppb TPHg, 130 ppb MTBE, and 170,000 ppb TBA. All samples were non-detect for B. Based on current analytical data, MW-6 is the only well with >100 ppb MTBE and MW-16 is the only well >1000 ppb TBA. Residual concentrations of dissolved phase petroleum fuel constituents remain beneath the southern portion of the Site and off-site to the south and southeast. Impacts extend beneath Highway 60 and the Caltrans right-of-way. Remedial options to mitigate off-site dissolved phase contaminants are limited as the naturally occurring properties/characteristics of the gw exceed EMWD discharge requirements. VERIFICATION: Vapor Verification- SVE Rebound Test -July 2010 - SVE rebound testing was conducted after an approximate 30-day SVE system shut down. The analytical data shows no significant rebound of concentrations in test wells when compared to concentrations reported prior to shut-down for the rebound test with maximum vapor concentrations detected during the rebound test of: 3.1 ppm TPHg, 0.0069 ppm B, 0.18 ppm MTBE and 0.089 ppm TBA. WPI concludes that the SVE system has been effective at removing TPH-q and MTBE from soil vapor and the rebound test indicated that the vapor concentrations have reached asymptotic levels. Soil Verification Confirmation Soil Borings August 2010 - Five confirmation soil borings (CB-1 through CB-5) were drilled to 110 ft bg with soil sampling at 5-foot depth intervals. GW was encountered at approximately 85 to 90 ft bg. All soil samples from all of the borings were non-detect for TPHg, BTEX, DIPE, ETBE, TAME, and ethanol except one sample with TPHg (0.59 mg/kg CB-5d105). MTBE was detected in borings CB-1 through CB-4 with a maximum concentration of 0.43 mg/kg (CB-1d95). TBA was detected in soil from borings CB-2, CB-4, and CB-5 at concentrations ranging from 0.056 mg/kg (CB-2d90) to 21 mg/kg (CB-2d100). Remaining Impacts / Beneficial Use of Local GW: Residual concentrations of dissolved phase petroleum hydrocarbons remain beneath the southern portion of the site and off-site to the south and southeast. Impacts, primarily TBA, extend beneath Highway 60 and remedial options to mitigate the remaining gw impacts are limited due to inaccessibility of the area. Further, if gw extraction wells could be appropriately located and installed, the naturally occurring properties/characteristics of the gw exceed EMWD discharge requirements. The local water purveyor, EMWD, was contacted regarding

Direction Distance

Elevation Site Database(s) **EPA ID Number**

SHELL SERVICE STATION (Continued)

1006805304

EDR ID Number

remaining impacts associated with this site. According to EMWD, there will be three production wells (Well 64, Well 65 & Well 66 - closest is approx. 950 ft), one monitoring well, and three abandoned wells within mile of the site. EMWD also stated that a Phase 1

Environmental Site Assessment (prepared by Dudek) was performed for

the use of the property in the vicinity of the three wells and it

concluded that the wells will not be affected by hydrocarbon-impacted gw generated from the site. Further, EMWD also stated that they will be using gw from within the half mile radius of the site, however, Wells 64, 65 and 66 are not anticipated to be influenced by

hydrocarbon-impacted gw generated from the site (Local Water Purveyor Information, Wayne Perry Inc., dated May 19, 2015). All wells were properly destroyed between Jan 30th and Feb 10th 2017. Site closure

letter dated 3/17/2017 was issued by RCDEH.

LUST:

Global Id: T0606526127

Contact Type: Local Agency Caseworker Contact Name: SHARON BOLTINGHOUSE Organization Name: RIVERSIDE COUNTY LOP 3880 LEMON ST SUITE 200 Address:

RIVERSIDE City: Email: sbolting@rivco.org Phone Number: 9519558980

T0606526127 Global Id:

Contact Type: Regional Board Caseworker CARL BERNHARDT Contact Name:

Organization Name: SANTA ANA RWQCB (REGION 8) Address: 3737 MAIN STREET, SUITE 500

RIVERSIDE City:

carl.bernhardt@waterboards.ca.gov Email:

Phone Number: 9517824495

LUST:

Global Id: T0606526127 Action Type: **ENFORCEMENT** Date: 04/22/2013

Notification - Public Notice of ROD/RAP/CAP - #RCDEH Pub Notice Action:

Global Id: T0606526127 **ENFORCEMENT** Action Type: Date: 06/01/2015

Action: Email Correspondence - #RCDEH email 6/1/2015

Global Id: T0606526127 Action Type: **ENFORCEMENT** Date: 08/08/2005 Action: File review

T0606526127 Global Id: Action Type: Other 03/27/2003 Date: Action: Leak Discovery

Global Id: T0606526127 Action Type: **RESPONSE**

Direction Distance

EDR ID Number Elevation Site Database(s) **EPA ID Number**

SHELL SERVICE STATION (Continued)

1006805304

Date: 06/12/2009

Well Installation Report Action:

Global Id: T0606526127 Action Type: **RESPONSE** 01/15/2009 Date:

Action: Monitoring Report - Quarterly

Global Id: T0606526127 Action Type: **RESPONSE** Date: 10/12/2007 Action: Other Workplan

Global Id: T0606526127 Action Type: **RESPONSE** Date: 10/15/2007

Action: Monitoring Report - Quarterly

Global Id: T0606526127 **RESPONSE** Action Type: Date: 04/15/2008

Monitoring Report - Quarterly Action:

Global Id: T0606526127 **RESPONSE** Action Type: 07/15/2008 Date:

Action: Monitoring Report - Quarterly

T0606526127 Global Id: **RESPONSE** Action Type: 01/15/2014 Date:

Action: Monitoring Report - Quarterly

Global Id: T0606526127 **RESPONSE** Action Type: 10/19/2016 Date: Action: Correspondence

Global Id: T0606526127 Action Type: **ENFORCEMENT** Date: 04/28/2008

Action: Staff Letter - #RCDEH042808

Global Id: T0606526127 **ENFORCEMENT** Action Type: Date: 06/07/2007

Action: Notice of Responsibility - #RCDEH 060707

Global Id: T0606526127 Action Type: **ENFORCEMENT** Date: 09/04/2007

Action: Staff Letter - #RCDEH 090407

Global Id: T0606526127 Action Type: **ENFORCEMENT** Date: 12/07/2007

Action: Staff Letter - #RCDEH120707

Direction Distance

Elevation Site Database(s) EPA ID Number

SHELL SERVICE STATION (Continued)

1006805304

EDR ID Number

 Global Id:
 T0606526127

 Action Type:
 ENFORCEMENT

 Date:
 04/15/2008

 Action:
 File review

 Global Id:
 T0606526127

 Action Type:
 ENFORCEMENT

 Date:
 02/11/2009

 Action:
 File review

Global Id: T0606526127
Action Type: ENFORCEMENT
Date: 12/12/2008

Action: Staff Letter - #RCDEH121208

 Global Id:
 T0606526127

 Action Type:
 ENFORCEMENT

 Date:
 06/19/2014

 Action:
 Meeting

Global Id: T0606526127
Action Type: RESPONSE
Date: 07/15/2015

Action: Monitoring Report - Quarterly

Global Id: T0606526127
Action Type: RESPONSE
Date: 10/15/2015

Action: Monitoring Report - Quarterly

 Global Id:
 T0606526127

 Action Type:
 RESPONSE

 Date:
 01/15/2016

Action: Monitoring Report - Quarterly

 Global Id:
 T0606526127

 Action Type:
 RESPONSE

 Date:
 08/19/2016

 Action:
 Correspondence

 Global Id:
 T0606526127

 Action Type:
 RESPONSE

 Date:
 12/22/2014

Action: Request for Closure - Regulator Responded

Global Id: T0606526127
Action Type: RESPONSE
Date: 12/30/2016

Action: Well Destruction Report - Regulator Responded

 Global Id:
 T0606526127

 Action Type:
 REMEDIATION

 Date:
 09/01/2006

Action: Soil Vapor Extraction (SVE)

Global Id: T0606526127 Action Type: REMEDIATION

Direction Distance

Elevation Site Database(s) EPA ID Number

SHELL SERVICE STATION (Continued)

1006805304

EDR ID Number

Date: 09/01/2006

Action: Other (Use Description Field)

 Global Id:
 T0606526127

 Action Type:
 REMEDIATION

 Date:
 12/01/2002

 Action:
 Excavation

 Global Id:
 T0606526127

 Action Type:
 REMEDIATION

 Date:
 06/01/2011

Action: In Situ Physical/Chemical Treatment (other than SVE)

 Global Id:
 T0606526127

 Action Type:
 ENFORCEMENT

 Date:
 12/03/2014

 Action:
 Meeting

 Global Id:
 T0606526127

 Action Type:
 ENFORCEMENT

 Date:
 12/03/2015

Action: Clean Up Fund - Case Closure Review Summary Report (RSR)

 Global Id:
 T0606526127

 Action Type:
 ENFORCEMENT

 Date:
 03/17/2017

Action: Closure/No Further Action Letter - #RCDEH site closure documents

 Global Id:
 T0606526127

 Action Type:
 ENFORCEMENT

 Date:
 07/29/2016

Action: LOP Case Closure Summary to RB - #Closure Summary

 Global Id:
 T0606526127

 Action Type:
 Other

 Date:
 03/27/2003

 Action:
 Leak Reported

 Global Id:
 T0606526127

 Action Type:
 RESPONSE

 Date:
 06/15/2015

Action: Monitoring Report - Annually

Global Id: T0606526127
Action Type: ENFORCEMENT
Date: 07/15/2010

Action: Staff Letter - #RCDEH 071510

Global Id: T0606526127
Action Type: ENFORCEMENT
Date: 03/29/2011

Action: Staff Letter - #RCDEH 032911

 Global Id:
 T0606526127

 Action Type:
 ENFORCEMENT

 Date:
 07/29/2016

Action: Technical Correspondence / Assistance / Other - #Misc site info

Direction Distance

Elevation Site Database(s) EPA ID Number

SHELL SERVICE STATION (Continued)

1006805304

EDR ID Number

 Global Id:
 T0606526127

 Action Type:
 ENFORCEMENT

 Date:
 03/16/2017

 Action:
 File review

 Global Id:
 T0606526127

 Action Type:
 ENFORCEMENT

 Date:
 08/03/2016

Action: Staff Letter - #RCDEH Letter 08_03_2016

 Global Id:
 T0606526127

 Action Type:
 RESPONSE

 Date:
 10/03/2008

 Action:
 Other Workplan

 Global Id:
 T0606526127

 Action Type:
 RESPONSE

 Date:
 04/15/2009

Action: Monitoring Report - Quarterly

 Global Id:
 T0606526127

 Action Type:
 RESPONSE

 Date:
 05/30/2008

Action: Well Installation Report

 Global Id:
 T0606526127

 Action Type:
 RESPONSE

 Date:
 10/14/2010

Action: Other Report / Document

 Global Id:
 T0606526127

 Action Type:
 RESPONSE

 Date:
 04/15/2011

Action: Monitoring Report - Annually

 Global Id:
 T0606526127

 Action Type:
 RESPONSE

 Date:
 01/15/2011

Action: Monitoring Report - Other

 Global Id:
 T0606526127

 Action Type:
 RESPONSE

 Date:
 07/15/2012

Action: Monitoring Report - Quarterly

 Global Id:
 T0606526127

 Action Type:
 ENFORCEMENT

 Date:
 05/01/2012

 Action:
 Meeting

Global Id: T0606526127
Action Type: ENFORCEMENT
Date: 04/22/2013

Action: Staff Letter - #RCDEH 04222013

Global Id: T0606526127
Action Type: ENFORCEMENT

Direction Distance

EDR ID Number Elevation Site Database(s) **EPA ID Number**

SHELL SERVICE STATION (Continued)

1006805304

Date: 08/03/2016

Action: Notification - Public Notice of Case Closure - #Public Notice

Global Id: T0606526127 Action Type: Other 12/09/2002 Date: Action: Leak Stopped

Global Id: T0606526127 Action Type: **RESPONSE** Date: 01/15/2010

Action: Monitoring Report - Quarterly

T0606526127 Global Id: Action Type: **RESPONSE** Date: 04/15/2010

Action: Monitoring Report - Quarterly

Global Id: T0606526127 **RESPONSE** Action Type: Date: 07/15/2010

Monitoring Report - Quarterly Action:

Global Id: T0606526127 **RESPONSE** Action Type: 10/15/2010 Date:

Action: Monitoring Report - Quarterly

T0606526127 Global Id: **RESPONSE** Action Type: Date: 10/15/2009

Action: Monitoring Report - Quarterly

Global Id: T0606526127 **RESPONSE** Action Type: Date: 01/15/2008

Action: Monitoring Report - Quarterly

Global Id: T0606526127 **RESPONSE** Action Type: Date: 06/27/2008

Action: Other Report / Document

Global Id: T0606526127 **RESPONSE** Action Type: Date: 10/15/2008

Action: Monitoring Report - Quarterly

Global Id: T0606526127 Action Type: **ENFORCEMENT** Date: 08/13/2009

Action: Staff Letter - #RCDEH081309

LUST:

T0606526127 Global Id:

Status: Open - Case Begin Date

12/09/2002 Status Date:

Direction Distance

Elevation Site Database(s) EPA ID Number

SHELL SERVICE STATION (Continued)

1006805304

EDR ID Number

Global Id: T0606526127

Status: Open - Site Assessment

Status Date: 03/06/2003

Global Id: T0606526127

Status: Open - Site Assessment

Status Date: 05/20/2003

Global Id: T0606526127 Status: Open - Remediation

Status Date: 09/01/2006

Global Id: T0606526127

Status: Open - Eligible for Closure

Status Date: 07/29/2016

Global Id: T0606526127

Status: Completed - Case Closed

Status Date: 03/17/2017

RIVERSIDE CO. LUST:

Name: SHELL HEACOCK
Address: 12301 HEACOCK ST
City,State,Zip: MORENO VALLEY, CA

Region: RIVERSIDE
Facility ID: 200319647
Employee: Boltinghous-LOP

Site Closed: Yes

Case Type: Drinking Water Aquifer affected

Facility Status: remedial action

Casetype Decode: An Aquifer used for Drinking Water supply has been contaminated.

Fstatus Decode: Remedial Action

FINDS:

Registry ID: 110013308722

Click Here:

Environmental Interest/Information System:

California Hazardous Waste Tracking System - Datamart (HWTS-DATAMART) provides California with information on hazardous waste shipments for generators, transporters, and treatment, storage, and disposal

facilities.

RCRAInfo is a national information system that supports the Resource Conservation and Recovery Act (RCRA) program through the tracking of events and activities related to facilities that generate, transport,

and treat, store, or dispose of hazardous waste. RCRAInfo allows RCRA

program staff to track the notification, permit, compliance, and corrective action activities required under RCRA.

·

<u>Click this hyperlink</u> while viewing on your computer to access additional FINDS: detail in the EDR Site Report.

ECHO:

Envid: 1006805304 Registry ID: 110013308722

Direction Distance

EDR ID Number Elevation Site Database(s) **EPA ID Number**

SHELL SERVICE STATION (Continued)

1006805304

DFR URL: http://echo.epa.gov/detailed-facility-report?fid=110013308722

SHELL SERVICE STATION Name:

12301 HEACOCK Address:

City,State,Zip: MORENO VALLEY, CA 92557

CORTESE:

SHELL HEACOCK Name: Address:

12301 HEACOCK STREET City, State, Zip: MORENO VALLEY, CA 92557

Region: CORTESE Envirostor Id: Not reported Global ID: T0606526127

Site/Facility Type: LUST CLEANUP SITE

COMPLETED - CASE CLOSED Cleanup Status:

Status Date: Not reported Not reported Site Code: Latitude: Not reported Longitude: Not reported Owner: Not reported Enf Type: Not reported Swat R: Not reported Flag: active Order No: Not reported Waste Discharge System No: Not reported Not reported Effective Date: Region 2: Not reported WID Id: Not reported Solid Waste Id No: Not reported

Waste Management Uit Name:

HAZNET:

File Name:

SHELL SERVICE STATION Name:

Not reported

Active Open

12301 HEACOCK Address: Address 2: Not reported

City,State,Zip: MORENO VALLEY, CA 92557

Contact: Adam Estes Telephone: 3172917007 Mailing Name: Not reported Mailing Address: PO BOX 3127

Year: 2010

CAR000125682 Gepaid: TSD EPA ID: CAD097030993

CA Waste Code: 135 - Unspecified aqueous solution

Disposal Method: H135 - Discharge To Sewer/Potw Or Npdes(With Prior Storage--With Or

Without Treatment)

Tons: 1.386

Year: 2010

CAR000125682 Gepaid: TSD EPA ID: CAD097030993

CA Waste Code: 181 - Other inorganic solid waste

Disposal Method: H141 - Storage, Bulking, And/Or Transfer Off Site--No

Treatment/Reovery (H010-H129) Or (H131-H135)

Tons: 3.8

Direction Distance

Elevation Site Database(s) EPA ID Number

SHELL SERVICE STATION (Continued)

1006805304

EDR ID Number

Year: 2005

 Gepaid:
 CAR000125682

 TSD EPA ID:
 CAT080033681

CA Waste Code: 141 - Off-specification, aged or surplus inorganics

Disposal Method: D80 - Disposal, Land Fill

Tons: 0.2085

Year: 2005

Gepaid: CAR000125682
TSD EPA ID: CAD028409019
CA Waste Code: 352 - Other organic solids
Disposal Method: H01 - Transfer Station

Tons: 0.02

Year: 2005

 Gepaid:
 CAR000125682

 TSD EPA ID:
 CAT080033681

CA Waste Code: 141 - Off-specification, aged or surplus inorganics

Disposal Method: R01 - Recycler Tons: 0.06255

Year: 2005

 Gepaid:
 CAR000125682

 TSD EPA ID:
 CAT080033681

CA Waste Code: 352 - Other organic solids
Disposal Method: D80 - Disposal, Land Fill

Tons: 0.02

Year: 2004

 Gepaid:
 CAR000125682

 TSD EPA ID:
 CAD008364432

CA Waste Code: 352 - Other organic solids

Disposal Method: R01 - Recycler

Tons: 0.01

Year: 2003

 Gepaid:
 CAR000125682

 TSD EPA ID:
 CAD028409019

CA Waste Code: 134 - Aqueous solution with total organic residues less than 10

percent

Disposal Method: T01 - Treatment, Tank

Tons: 1.848

Year: 2002

 Gepaid:
 CAR000125682

 TSD EPA ID:
 CAT080013352

CA Waste Code: 134 - Aqueous solution with total organic residues less than 10

percent

Disposal Method: R01 - Recycler

Tons: 3.36

Year: 2002

 Gepaid:
 CAR000125682

 TSD EPA ID:
 CAD982484933

CA Waste Code: 512 - Other empty containers 30 gallons or more

Disposal Method: D99 - Disposal, Other

Tons: 19

Direction Distance

Elevation Site Database(s) EPA ID Number

SHELL SERVICE STATION (Continued)

1006805304

EDR ID Number

<u>Click this hyperlink</u> while viewing on your computer to access additional CA HAZNET: detail in the EDR Site Report.

Additional Info:

Year: 2010

Gen EPA ID: CAR000125682

Shipment Date: 20100930

Creation Date: 12/16/2010 18:30:33

 Receipt Date:
 20100930

 Manifest ID:
 007010707JJK

 Trans EPA ID:
 CAR000148338

Trans Name: AMERICAN INTEGRATED SERVICES INC

Trans 2 EPA ID: Not reported
Trans 2 Name: Not reported
TSDF EPA ID: CAD097030993

Trans Name: SIEMENS WATER TECHNOLOGIES

TSDF Alt EPA ID: Not reported TSDF Alt Name: Not reported

Waste Code Description: 181 - Other inorganic solid waste Organics

RCRA Code: Not reported

Meth Code: H141 - Storage, Bulking, And/Or Transfer Off Site--No

Treatment/Reovery (H010-H129) Or (H131-H135)

Quantity Tons:0.8Waste Quantity:1600Quantity Unit:P

Additional Code 1: Not reported Additional Code 2: Not reported Additional Code 3: Not reported Additional Code 4: Not reported Additional Code 5: Not reported

Shipment Date: 20100930

Creation Date: 12/16/2010 18:30:33

 Receipt Date:
 20100930

 Manifest ID:
 007010728JJK

 Trans EPA ID:
 CAR000148338

Trans Name: AMERICAN INTEGRATED SERVICES INC

Trans 2 EPA ID: Not reported
Trans 2 Name: Not reported
TSDF EPA ID: CAD097030993

Trans Name: SIEMENS WATER TECHNOLOGIES

TSDF Alt EPA ID: Not reported TSDF Alt Name: Not reported

Waste Code Description: 181 - Other inorganic solid waste Organics

RCRA Code: Not reported

Meth Code: H141 - Storage, Bulking, And/Or Transfer Off Site--No

Treatment/Reovery (H010-H129) Or (H131-H135)

Quantity Tons:3Waste Quantity:6000Quantity Unit:P

Additional Code 1:

Additional Code 2:

Additional Code 3:

Additional Code 4:

Additional Code 4:

Additional Code 5:

Not reported

Not reported

Not reported

Not reported

Direction Distance

Elevation Site Database(s) EPA ID Number

SHELL SERVICE STATION (Continued)

1006805304

EDR ID Number

Shipment Date: 20100930

Creation Date: 12/16/2010 18:30:33

 Receipt Date:
 20100930

 Manifest ID:
 007010708JJK

 Trans EPA ID:
 CAR000148338

Trans Name: AMERICAN INTEGRATED SERVICES INC

Trans 2 EPA ID: Not reported
Trans 2 Name: Not reported
TSDF EPA ID: CAD097030993

Trans Name: SIEMENS WATER TECHNOLOGIES

TSDF Alt EPA ID: Not reported TSDF Alt Name: Not reported

Waste Code Description: 135 - Unspecified aqueous solution

RCRA Code: Not reported

Meth Code: H135 - Discharge To Sewer/Potw Or Npdes(With Prior Storage--With Or

Without Treatment)

Quantity Tons:1.386Waste Quantity:330Quantity Unit:G

Additional Code 1: Not reported Additional Code 2: Not reported Additional Code 3: Not reported Additional Code 4: Not reported Additional Code 5: Not reported

Additional Info:

Year: 2003

Gen EPA ID: CAR000125682

Shipment Date: 20030815

Creation Date: 7/29/2004 7:43:54 Receipt Date: 20030821 Manifest ID: 22730417 Trans EPA ID: CAR000118992 Trans Name: Not reported Trans 2 EPA ID: Not reported Trans 2 Name: Not reported TSDF EPA ID: CAD028409019 Trans Name: Not reported TSDF Alt EPA ID: CAD028409019 TSDF Alt Name: Not reported

Waste Code Description: 134 - Aqueous solution with <10% total organic residues

RCRA Code: D001

Meth Code: T01 - Treatment, Tank

Quantity Tons: 1.848
Waste Quantity: 440
Quantity Unit: G

Additional Code 1: Not reported
Additional Code 2: Not reported
Additional Code 3: Not reported
Additional Code 4: Not reported
Additional Code 5: Not reported

Additional Info:

Year: 2002

Gen EPA ID: CAR000125682

Direction Distance

Elevation Site Database(s) EPA ID Number

SHELL SERVICE STATION (Continued)

1006805304

EDR ID Number

Shipment Date: 20021209

Creation Date: 3/16/2007 18:30:20

Receipt Date: 20021209 Manifest ID: 22248872 Trans EPA ID: CAL922125668 Trans Name: Not reported Trans 2 EPA ID: Not reported Trans 2 Name: Not reported TSDF EPA ID: CAD982484933 Trans Name: Not reported TSDF Alt EPA ID: Not reported Not reported TSDF Alt Name:

Waste Code Description: 512 - Other empty containers 30 gallons or more

RCRA Code: Not reported

Meth Code: D99 - Disposal, Other

Quantity Tons:1.5Waste Quantity:3000Quantity Unit:P

Additional Code 1: Not reported
Additional Code 2: Not reported
Additional Code 3: Not reported
Additional Code 4: Not reported
Additional Code 5: Not reported

Shipment Date: 20021209

Creation Date: 3/16/2007 18:30:20

Receipt Date: 20021209 Manifest ID: 22248874 Trans EPA ID: CAD982030173 Not reported Trans Name: Trans 2 EPA ID: Not reported Trans 2 Name: Not reported TSDF EPA ID: CAD982484933 Trans Name: Not reported TSDF Alt EPA ID: Not reported TSDF Alt Name: Not reported

Waste Code Description: 512 - Other empty containers 30 gallons or more

RCRA Code: Not reported

Meth Code: D99 - Disposal, Other

Quantity Tons:1.5Waste Quantity:3000Quantity Unit:P

Additional Code 1: Not reported
Additional Code 2: Not reported
Additional Code 3: Not reported
Additional Code 4: Not reported
Additional Code 5: Not reported

Shipment Date: 20021209

Creation Date: 3/16/2007 18:30:20

 Receipt Date:
 20021209

 Manifest ID:
 22248875

 Trans EPA ID:
 CAD982030173

 Trans Name:
 Not reported

 Trans 2 EPA ID:
 Not reported

 Trans 2 Name:
 Not reported

 TSDF EPA ID:
 CAD982484933

Direction Distance Elevation

tance EDR ID Number evation Site Database(s) EPA ID Number

SHELL SERVICE STATION (Continued)

1006805304

Trans Name: Not reported TSDF Alt EPA ID: Not reported TSDF Alt Name: Not reported

Waste Code Description: 512 - Other empty containers 30 gallons or more

RCRA Code: Not reported
Meth Code: D99 - Disposal, Other

Quantity Tons:2Waste Quantity:4000Quantity Unit:P

Additional Code 1: Not reported Additional Code 2: Not reported Additional Code 3: Not reported Additional Code 4: Not reported Additional Code 5: Not reported Not reported

Shipment Date: 20021209

Creation Date: 3/16/2007 18:30:20

Receipt Date: 20021209 Manifest ID: 22248873 CAD982030173 Trans EPA ID: Trans Name: Not reported Trans 2 EPA ID: Not reported Trans 2 Name: Not reported TSDF EPA ID: CAD982484933 Trans Name: Not reported TSDF Alt EPA ID: Not reported TSDF Alt Name: Not reported

Waste Code Description: 512 - Other empty containers 30 gallons or more

RCRA Code: Not reported
Meth Code: D99 - Disposal, Other

Quantity Tons: 1.5
Waste Quantity: 3000
Quantity Unit: P

Additional Code 1:

Additional Code 2:

Additional Code 3:

Additional Code 4:

Additional Code 4:

Additional Code 5:

Not reported

Not reported

Not reported

Shipment Date: 20021206

Creation Date: 3/16/2007 18:30:20

Receipt Date: 20021206 Manifest ID: 22248877 Trans EPA ID: CAL922125668 Trans Name: Not reported Trans 2 EPA ID: Not reported Trans 2 Name: Not reported CAD982484933 TSDF EPA ID: Trans Name: Not reported TSDF Alt EPA ID: Not reported TSDF Alt Name: Not reported

Waste Code Description: 512 - Other empty containers 30 gallons or more

RCRA Code: Not reported
Meth Code: D99 - Disposal, Other

Quantity Tons:12.5Waste Quantity:25000Quantity Unit:P

Direction Distance Elevation

Elevation Site Database(s) EPA ID Number

SHELL SERVICE STATION (Continued)

1006805304

EDR ID Number

Additional Code 1: Not reported Additional Code 2: Not reported Additional Code 3: Not reported Additional Code 4: Not reported Additional Code 5: Not reported

Shipment Date: 20021206

Creation Date: 3/30/2003 18:31:13

Receipt Date: 20021211 Manifest ID: 22248876 CAL922125668 Trans EPA ID: Trans Name: Not reported Trans 2 EPA ID: Not reported Trans 2 Name: Not reported CAT080013352 TSDF EPA ID: Trans Name: Not reported TSDF Alt EPA ID: Not reported TSDF Alt Name: Not reported

Waste Code Description: 134 - Aqueous solution with <10% total organic residues

RCRA Code: D001

Meth Code: R01 - Recycler

Quantity Tons:3.36Waste Quantity:800Quantity Unit:G

Additional Code 1:

Additional Code 2:

Additional Code 3:

Additional Code 4:

Additional Code 4:

Additional Code 5:

Not reported

Not reported

Additional Info:

Year: 2005

Gen EPA ID: CAR000125682

Shipment Date: 20050822

Creation Date: 8/23/2006 18:32:59

 Receipt Date:
 20050829

 Manifest ID:
 24329658

 Trans EPA ID:
 CAR000152785

Trans Name: CALIFORNIA HAZARDOUS SERVICES

Trans 2 EPA ID: Not reported
Trans 2 Name: Not reported
TSDF EPA ID: CAD028409019

Trans Name: CROSBY & OVERTON INC

TSDF Alt EPA ID: CAD028409019
TSDF Alt Name: Not reported

Waste Code Description: 352 - Other organic solids

RCRA Code: D001

Meth Code: H01 - Transfer Station

Quantity Tons:0.02Waste Quantity:40Quantity Unit:P

Additional Code 1:

Additional Code 2:

Additional Code 3:

Additional Code 3:

Additional Code 4:

Additional Code 5:

Not reported

Not reported

Not reported

Direction Distance

Elevation Site Database(s) EPA ID Number

SHELL SERVICE STATION (Continued)

TSDF Alt Name:

1006805304

EDR ID Number

Shipment Date: 20050628

Creation Date: 10/11/2005 18:31:29

 Receipt Date:
 20050628

 Manifest ID:
 22495614

 Trans EPA ID:
 CAD009661844

Trans Name: HAZARDOUS TECHNOLOGIES INC

Trans 2 EPA ID:

Trans 2 Name:

TSDF EPA ID:

Trans Name:

TSDF Alt EPA ID:

CAT080033681

D/K ENVIRONMENTAL

CAT080033681

Waste Code Description: 141 - Off-specification, aged, or surplus inorganics

Not reported

RCRA Code: Not reported

Meth Code: D80 - Disposal, Land Fill

Quantity Tons:0.1251Waste Quantity:30Quantity Unit:G

Additional Code 1:

Additional Code 2:

Additional Code 3:

Additional Code 4:

Additional Code 4:

Additional Code 5:

Not reported

Not reported

Not reported

Shipment Date: 20050628

Creation Date: 10/11/2005 18:31:29

 Receipt Date:
 20050628

 Manifest ID:
 22495614

 Trans EPA ID:
 CAD009661844

Trans Name: HAZARDOUS TECHNOLOGIES INC

Trans 2 EPA ID:
Not reported
Trans 2 Name:
Not reported
TSDF EPA ID:
CAT080033681
Trans Name:
D/K ENVIRONMENTAL

TSDF Alt EPA ID: CAT080033681
TSDF Alt Name: Not reported

Waste Code Description: 141 - Off-specification, aged, or surplus inorganics

RCRA Code: Not reported

Meth Code: D80 - Disposal, Land Fill

Quantity Tons:0.0834Waste Quantity:20Quantity Unit:G

Additional Code 1:

Additional Code 2:

Additional Code 3:

Additional Code 4:

Additional Code 5:

Not reported

Not reported

Not reported

Shipment Date: 20050628

Creation Date: 10/11/2005 18:31:29

 Receipt Date:
 20050628

 Manifest ID:
 22495614

 Trans EPA ID:
 CAD009661844

Trans Name: HAZARDOUS TECHNOLOGIES INC

Trans 2 EPA ID:

Trans 2 Name:

TSDF EPA ID:

Not reported

Not reported

CAT080033681

Direction Distance

EDR ID Number Elevation Site Database(s) **EPA ID Number**

SHELL SERVICE STATION (Continued)

1006805304

Trans Name: D/K ENVIRONMENTAL

TSDF Alt EPA ID: CAT080033681 TSDF Alt Name: Not reported

Waste Code Description: 141 - Off-specification, aged, or surplus inorganics

RCRA Code: D002

Meth Code: R01 - Recycler **Quantity Tons:** 0.06255 Waste Quantity: 15 Quantity Unit: G

Additional Code 1: Not reported Additional Code 2: Not reported Additional Code 3: Not reported Additional Code 4: Not reported Additional Code 5: Not reported

Shipment Date: 20050628

Creation Date: 10/11/2005 18:31:29

Receipt Date: 20050628 Manifest ID: 22495614 CAD009661844 Trans EPA ID:

HAZARDOUS TECHNOLOGIES INC Trans Name:

Trans 2 EPA ID: Not reported Trans 2 Name: Not reported CAT080033681 TSDF EPA ID: D/K ENVIRONMENTAL Trans Name: TSDF Alt EPA ID: CAT080033681 TSDF Alt Name: Not reported

Waste Code Description: 352 - Other organic solids

RCRA Code: D018

Meth Code: D80 - Disposal, Land Fill

Quantity Tons: 0.02 Waste Quantity: 40 Quantity Unit:

Additional Code 1: Not reported Additional Code 2: Not reported Additional Code 3: Not reported Additional Code 4: Not reported Additional Code 5: Not reported

Additional Info:

2004 Year:

Gen EPA ID: CAR000125682

Shipment Date: 20040323 Creation Date: 8/23/2004 8:30:10 20040323 Receipt Date: Manifest ID: 22795198 Trans EPA ID: CAD008364432 Trans Name: **RHO-CHEM** Trans 2 EPA ID: Not reported Trans 2 Name: Not reported CAD008364432 TSDF EPA ID:

Trans Name: **RHO-CHEM CORPORATION**

TSDF Alt EPA ID: CAD008364432 TSDF Alt Name: Not reported

Waste Code Description: 352 - Other organic solids

RCRA Code: Not reported

Direction Distance

EDR ID Number Elevation Site Database(s) **EPA ID Number**

SHELL SERVICE STATION (Continued)

1006805304

Meth Code: R01 - Recycler

Quantity Tons: 0.01 Waste Quantity: 20 Quantity Unit:

Additional Code 1: Not reported Additional Code 2: Not reported Additional Code 3: Not reported Additional Code 4: Not reported Additional Code 5: Not reported

CERS:

Name: SHELL HEACOCK

12301 HEACOCK STREET Address: City,State,Zip: MORENO VALLEY, CA 92557

Site ID: 210279 T0606526127 CERS ID:

CERS Description: Leaking Underground Storage Tank Cleanup Site

Affiliation Type Desc: Local Agency Caseworker

SHARON BOLTINGHOUSE - RIVERSIDE COUNTY LOP **Entity Name:**

Entity Title: Not reported

Affiliation Address: 3880 LEMON ST SUITE 200

Affiliation City: **RIVERSIDE** Affiliation State: CA

Affiliation Country: Not reported

Affiliation Zip: Not reported Affiliation Phone: 9519558980.

Regional Board Caseworker Affiliation Type Desc:

Entity Name: CARL BERNHARDT - SANTA ANA RWQCB (REGION 8)

Entity Title: Not reported

Affiliation Address: 3737 MAIN STREET, SUITE 500

Affiliation City: **RIVERSIDE**

Affiliation State: CA

Affiliation Country: Not reported Affiliation Zip: Not reported Affiliation Phone: 9517824495,

HWTS:

Name: SHELL SERVICE STATION 12301 HEACOCK S A P 135625 Address:

Address 2: Not reported

City, State, Zip: MORENO VALLEY, CA 92557

EPA ID: CAR000125682 Inactive Date: 06/30/2021 03/04/2003 Create Date: Not reported Last Act Date: Mailing Name: Not reported Mailing Address: 7180 BROADWAY Mailing Address 2: Not reported

Mailing City, State, Zip: LEMON GROVE, CA 91945

MILAD PAUL Owner Name: Owner Address: 7180 BROADWAY Owner Address 2: Not reported

LEMON GROVE, CA 91945 Owner City, State, Zip:

Direction Distance

Distance Elevation Site EDR ID Number

EDR ID Number

EPA ID Number

SHELL SERVICE STATION (Continued)

1006805304

Contact Name: KIM KWOK

Contact Address: 6520 CORPORATE DRIVE

Contact Address 2: Not reported

City, State, Zip: INDIANAPOLIS, IN 462780000

Facility Status: Inactive
Facility Type: PERMANENT
Category: FEDERAL
Latitude: 33.942192
Longitude: -117.243727

NAICS:

EPA ID: CAR000125682

Create Date: 2003-10-23 13:13:52.000

NAICS Code: 44711

NAICS Description: Gasoline Stations with Convenience Stores

Issued EPA ID Date: 2003-03-04 14:25:35.18700

Inactive Date: Not reported

Facility Name: SHELL SERVICE STATION

Facility Address: 12301 Heacock
Facility Address 2: S A P 135625
Facility City: Moreno Valley
Facility County: Not reported

Facility State: CA Facility Zip: 92557

 L86
 CHEVRON #9-7568
 LUST
 \$103891673

 East
 12431 HEACOCK ST
 Cortese
 N/A

1/2-1 MORENO VALLEY, CA 92388 HIST CORTESE

0.503 mi.

2658 ft. Site 1 of 2 in cluster L CERS
HWTS

Relative: Lower

 Actual:
 Name:
 CHEVRON #9-7568

 1643 ft.
 Address:
 12431 HEACOCK ST

City,State,Zip: MORENO VALLEY, CA 92553
Lead Agency: RIVERSIDE COUNTY LOP

Case Type: LUST Cleanup Site

Geo Track: http://geotracker.waterboards.ca.gov/profile_report.asp?global_id=T0606500242

Global Id: T0606500242 Latitude: 33.940326 Longitude: -117.244151

Status: Completed - Case Closed

 Status Date:
 06/03/1997

 Case Worker:
 SCB

 RB Case Number:
 083301895T

Local Agency: RIVERSIDE COUNTY LOP File Location: Local Agency Warehouse

Local Case Number: 911210
Potential Media Affect: Soil
Potential Contaminants of Concern: Gasoline
Site History: Not reported

LUST:

LUST:

Global Id: T0606500242

Contact Type: Local Agency Caseworker
Contact Name: SHARON BOLTINGHOUSE
Organization Name: RIVERSIDE COUNTY LOP

Notify 65

Direction Distance

Elevation Site Database(s) EPA ID Number

CHEVRON #9-7568 (Continued)

S103891673

EDR ID Number

Address: 3880 LEMON ST SUITE 200

City: RIVERSIDE
Email: sbolting@rivco.org
Phone Number: 9519558980

Global Id: T0606500242

Contact Type: Regional Board Caseworker

Contact Name: ROSE SCOTT

Organization Name: SANTA ANA RWQCB (REGION 8)
Address: 3737 MAIN STREET, SUITE 500

City: RIVERSIDE

Email: rose.scott@waterboards.ca.gov

Phone Number: 9513206375

LUST:

Global Id: T0606500242
Action Type: ENFORCEMENT
Date: 06/02/1997

Action: File review - #RCDEH Upload Site File 4/27/2010

 Global Id:
 T0606500242

 Action Type:
 Other

 Date:
 12/20/1991

 Action:
 Leak Discovery

 Global Id:
 T0606500242

 Action Type:
 ENFORCEMENT

 Date:
 06/03/1997

Action: Closure/No Further Action Letter - #RCDEH6397

 Global Id:
 T0606500242

 Action Type:
 REMEDIATION

 Date:
 06/10/1992

Action: Other (Use Description Field)

 Global Id:
 T0606500242

 Action Type:
 Other

 Date:
 01/07/1992

 Action:
 Leak Reported

 Global Id:
 T0606500242

 Action Type:
 Other

 Date:
 12/20/1991

 Action:
 Leak Stopped

LUST:

Global Id: T0606500242

Status: Open - Case Begin Date

Status Date: 12/20/1991

Global Id: T0606500242

Status: Open - Site Assessment

Status Date: 12/20/1991

Global Id: T0606500242

Status: Open - Site Assessment

Direction Distance

Elevation Site Database(s) EPA ID Number

CHEVRON #9-7568 (Continued)

S103891673

EDR ID Number

Status Date: 01/22/1992

 Global Id:
 T0606500242

 Status:
 Open - Remediation

 Status Date:
 11/11/1994

Global Id: T0606500242

Status: Completed - Case Closed

Status Date: 06/03/1997

Name: CHEVRON #9-7568
Address: 12431 HEACOCK ST
City,State,Zip: MORENO VALLEY, CA 92553
Lead Agency: RIVERSIDE COUNTY LOP

Case Type: LUST Cleanup Site

Geo Track: http://geotracker.waterboards.ca.gov/profile_report.asp?global_id=T10000000739

 Global Id:
 T1000000739

 Latitude:
 33.9404449715635

 Longitude:
 -117.244103550911

 Status:
 Completed - Case Closed

Status Date: 11/30/2009
Case Worker: Not reported
RB Case Number: Not reported
Local Agency: Not reported

File Location: Local Agency Warehouse

Local Case Number: 200928484
Potential Media Affect: Soil
Potential Contaminants of Concern: Gasoline

Site History: Second release at this site. Previous cleanup closed 6/3/1997. Soil

samples were taken January 29, 2009 during a dispenser upgrade. Concentrations up to 8.4 ppm TPHg, 0.157 ppm T, 0.110 ppm E, 0.975 ppm X, 0.961 ppm 1,2,4-TMB, 0.254 ppm 1,3,5-TMB, and 0.279 ppm naphthalene were detected under dispenser D5. The site was placed into LOP. It should be noted that there is a Shell Station located upgradient from the Chevron station which had an unauthorized release. On- and off-site groundwater impact has been identified and is being remediated. As part of the Shell assessment, an off-site monitoring well was installed adjacent to the Chevron station and downgradient of the Shell Station. Low levels of hydrocarbon constituents have been detected in this well. Four soil borings were drilled to 60 feet May 27 through June 2, 2009. Soil samples were taken every 5 feet. No BTEX, oxygenates, or VOCs were detected. B-1 had up to 22 ppm TPHg at 10 feet. J flagged TPHg values were detected from 30 to 45 feet and non-detect values from 50 to 60 feet. B-2 was ND for TPHg. B-3 had 0.3J ppm TPHg at 5 feet. All other samples were ND for TPHg to 60 feet. B-4 had 0.7J ppm TPHg at 5 feet and 0.2J ppm TPHg at 45 and 55 feet. All other samples were ND for TPHg. The consultant requested the site be considered for low-risk case closure based on the fact that the hydrocarbons beneath the site have been delineated and do not exceed regulatory action levels. Case closed

11/18/09

LUST:

Global Id: T10000000739

Contact Type: Regional Board Caseworker

Contact Name: ROSE SCOTT

Organization Name: SANTA ANA RWQCB (REGION 8)

Direction Distance

EDR ID Number Elevation Site Database(s) **EPA ID Number**

CHEVRON #9-7568 (Continued)

S103891673

Address: 3737 MAIN STREET, SUITE 500

RIVERSIDE City:

rose.scott@waterboards.ca.gov Email:

Phone Number: 9513206375

LUST:

Global Id: T10000000739 Action Type: Other Date: 02/04/2009 Action: Leak Reported

T10000000739 Global Id: Action Type: **RESPONSE** Date: 06/30/2009

Action: Preliminary Site Assessment Report

Global Id: T10000000739 Action Type: **ENFORCEMENT** Date: 02/04/2009

Notification - Proposition 65 - #RCDEH 020409 Action:

T10000000739 Global Id: Action Type: **ENFORCEMENT** Date: 02/25/2009

Notice of Responsibility - #RCDEH 022509 Action:

Global Id: T10000000739 Action Type: **ENFORCEMENT** Date: 04/28/2009

Staff Letter - #Riv Co 042809 Action:

Global Id: T10000000739 Action Type: **RESPONSE** Date: 10/15/2009

Monitoring Report - Quarterly Action:

Global Id: T10000000739 Action Type: **RESPONSE** Date: 04/25/2009

Action: Preliminary Site Assessment Workplan

Global Id: T10000000739 Action Type: **ENFORCEMENT** Date: 11/17/2009

Action: Other Report - #UST Sample Analytical Report

T10000000739 Global Id: Action Type: Other 01/29/2009 Date: Action: Leak Stopped

Global Id: T10000000739 Action Type: Other 02/04/2009 Date: Action: Leak Discovery

Global Id: T10000000739

Direction Distance

Elevation Site Database(s) **EPA ID Number**

CHEVRON #9-7568 (Continued)

S103891673

EDR ID Number

Action Type: **ENFORCEMENT** Date: 07/29/2009

Staff Letter - #RCDEH072909 Action:

Global Id: T10000000739 **ENFORCEMENT** Action Type: Date: 11/18/2009

Action: Closure/No Further Action Letter - #RCDEH Closure Docs

LUST:

T10000000739 Global Id:

Status: Open - Case Begin Date

Status Date: 01/29/2009

Global Id: T10000000739

Open - Site Assessment Status:

02/05/2009 Status Date:

T10000000739 Global Id:

Completed - Case Closed Status:

11/30/2009 Status Date:

LUST REG 8:

Name: CHEVRON #9-7568 Address: 12431 HEACOCK ST City: MORENO VALLEY

Region:

County: Riverside

Regional Board: Santa Ana Region Facility Status: Case Closed Case Number: 083301895T Local Case Num: 911210 Case Type: Soil only

Substance: Unleaded Gasoline

Qty Leaked:

Abate Method: Vapor Extraction HWY 60 Cross Street: Enf Type: NONE Funding: Not reported

How Discovered: OM

Date Remediation Plan Submitted:

Date Remedial Action Underway:

How Stopped: Not reported Leak Cause: Overfill Leak Source: Other Source Global ID: T0606500242 How Stopped Date: 12/20/1991 Enter Date: 3/11/1992 Date Confirmation of Leak Began: 12/20/1991 Date Preliminary Assessment Began: Not reported Discover Date: 12/20/1991 **Enforcement Date:** Not reported 6/3/1997 Close Date: Date Prelim Assessment Workplan Submitted: 2/4/1992 Date Pollution Characterization Began: Not reported

1/31/1992

11/11/1994

Direction Distance

EDR ID Number Elevation Site Database(s) **EPA ID Number**

CHEVRON #9-7568 (Continued)

S103891673

Date Post Remedial Action Monitoring: 8/2/1996 3/11/1992 Enter Date: **GW Qualifies:** Not reported Soil Qualifies: Not reported Operator: Not reported Not reported Facility Contact: Not reported Interim: LUST Oversite Program: Latitude: 33.94 Longitude: -117.243878 MTBE Date: Not reported Max MTBE GW: Not reported

MTBE Concentration: 0

Max MTBE Soil: Not reported

MTBE Fuel:

MTBE Tested: Site NOT Tested for MTBE.Includes Unknown and Not Analyzed.

MTBE Class: RS Staff: Staff Initials: UNK

Local Agency Lead Agency:

33000L Local Agency:

Hydr Basin #: SAN JACINTO (8-5)

Beneficial: Not reported Priority: Not reported Cleanup Fund Id: Not reported Work Suspended: Not reported

Summary: VES DOWN 8/2/96

RIVERSIDE CO. LUST:

CHEVRON #9-7568 Name: Address: 12431 HEACOCK ST City,State,Zip: MORENO VALLEY, CA

Region: **RIVERSIDE** Facility ID: 200928484 Employee: Shurlow-LOP Site Closed: Yes Case Type: Soil only

Facility Status: closed/action completed Casetype Decode: Soil only is impacted Fstatus Decode: Closed/Action completed

Name: CHEVRON #9-7568 Address: 12431 HEACOCK ST City, State, Zip: MORENO VALLEY, CA

Region: **RIVERSIDE** Facility ID: 911210 Employee: Boltinghous-LOP

Site Closed: Yes Case Type: Soil only

closed/action completed Facility Status: Casetype Decode: Soil only is impacted Fstatus Decode: Closed/Action completed

CORTESE:

Name: CHEVRON #9-7568 Address: 12431 HEACOCK ST

Direction
Distance

Elevation Site Database(s) EPA ID Number

CHEVRON #9-7568 (Continued)

S103891673

EDR ID Number

City, State, Zip: MORENO VALLEY, CA 92553

Region: CORTESE
Envirostor Id: Not reported
Global ID: T1000000739
Site/Facility Type: LUST CLEANUP SITE

Cleanup Status: COMPLETED - CASE CLOSED

Status Date: Not reported Site Code: Not reported Latitude: Not reported Longitude: Not reported Owner: Not reported Enf Type: Not reported Swat R: Not reported Flag: active Order No: Not reported Not reported Waste Discharge System No: Effective Date: Not reported Region 2: Not reported WID Id: Not reported Solid Waste Id No: Not reported Waste Management Uit Name: Not reported File Name: Active Open

Name: CHEVRON #9-7568 Address: 12431 HEACOCK ST

City, State, Zip: MORENO VALLEY, CA 92553

Region: CORTESE
Envirostor Id: Not reported
Global ID: T0606500242

Site/Facility Type: LUST CLEANUP SITE

Cleanup Status: COMPLETED - CASE CLOSED

Status Date: Not reported Site Code: Not reported Latitude: Not reported Not reported Longitude: Owner: Not reported Enf Type: Not reported Swat R: Not reported Flag: active Order No: Not reported Not reported Waste Discharge System No: Effective Date: Not reported Region 2: Not reported WID Id: Not reported Not reported Solid Waste Id No: Waste Management Uit Name: Not reported File Name: Active Open

HIST CORTESE:

edr_fname: CHEVRON #9-7568 edr_fadd1: 12431 HEACOCK

City, State, Zip: MORENO VALLEY, CA 92388

Region: CORTESE
Facility County Code: 33
Reg By: LTNKA
Reg Id: 083301895T

Direction Distance

Elevation Site Database(s) EPA ID Number

CHEVRON #9-7568 (Continued)

S103891673

EDR ID Number

NOTIFY 65:

Name: CHEVRON #9-7568
Address: 12431 HEACOCK ST
City,State,Zip: MORENO VALLEY, CA 92553

Date Reported: Not reported Not reported Staff Initials: Not reported Board File Number: Not reported Facility Type: Discharge Date: Not reported 02/04/2009 Issue Date: Incident Description: Not reported Global ID: Not reported Not reported Status:

Name: CHEVRON #9-7568 Address: 12431 HEACOCK ST

City, State, Zip: MORENO VALLEY, CA 92553

Date Reported: Not reported Staff Initials: Not reported Board File Number: Not reported Facility Type: Not reported Not reported Discharge Date: Issue Date: Not reported Not reported Incident Description: Not reported Global ID: Status: Not reported

CERS:

Name: CHEVRON #9-7568 Address: 12431 HEACOCK ST

City,State,Zip: MORENO VALLEY, CA 92553

Site ID: 228455 CERS ID: T0606500242

CERS Description: Leaking Underground Storage Tank Cleanup Site

Affiliation:

Affiliation Type Desc: Local Agency Caseworker

Entity Name: SHARON BOLTINGHOUSE - RIVERSIDE COUNTY LOP

Entity Title: Not reported

Affiliation Address: 3880 LEMON ST SUITE 200

Affiliation City: RIVERSIDE

Affiliation State: CA

Affiliation Country: Not reported Affiliation Zip: Not reported Affiliation Phone: 9519558980,

Affiliation Type Desc: Regional Board Caseworker

Entity Name: ROSE SCOTT - SANTA ANA RWQCB (REGION 8)

Entity Title: Not reported

Affiliation Address: 3737 MAIN STREET, SUITE 500

Affiliation City: RIVERSIDE

Affiliation State: CA

Affiliation Country: Not reported
Affiliation Zip: Not reported
Affiliation Phone: 9513206375,

MAP FINDINGS Map ID

Direction Distance

EDR ID Number Elevation Site Database(s) **EPA ID Number**

CHEVRON #9-7568 (Continued)

S103891673

Name: CHEVRON #9-7568 12431 HEACOCK ST Address:

City,State,Zip: MORENO VALLEY, CA 92553

Site ID: 228455 CERS ID: T10000000739

CERS Description: Leaking Underground Storage Tank Cleanup Site

Affiliation:

Local Agency Caseworker Affiliation Type Desc:

Entity Name: SHARON BOLTINGHOUSE - RIVERSIDE COUNTY LOP

Entity Title: Not reported

Affiliation Address: 3880 LEMON ST SUITE 200

Affiliation City: **RIVERSIDE** Affiliation State: CA

Affiliation Country: Not reported Affiliation Zip: Not reported 9519558980. Affiliation Phone:

Affiliation Type Desc: Regional Board Caseworker

Entity Name: ROSE SCOTT - SANTA ANA RWQCB (REGION 8)

Entity Title: Not reported

Affiliation Address: 3737 MAIN STREET, SUITE 500

Affiliation City: **RIVERSIDE**

Affiliation State: CA

Affiliation Country: Not reported Not reported Affiliation Zip: Affiliation Phone: 9513206375,

HWTS:

CHEVRON 97568 Name: Address: 12431 HEACOCK ST

Address 2: Not reported

City, State, Zip: MORENO VALLEY, CA 92553

EPA ID: CAR000119842 Inactive Date: Not reported Create Date: 03/04/2003 Last Act Date: Not reported Mailing Name: Not reported PO BOX 6004 Mailing Address: Mailing Address 2: Not reported

Mailing City, State, Zip: SAN RAMON, CA 948012106 Owner Name: WALTRUST PROPERTIES INC

Owner Address: PO BOX 6004 Owner Address 2: Not reported

Owner City, State, Zip: SAN RAMON, CA 945830000

Contact Name: KWAME AWUKU

Contact Address: 6001 BOLLINGER CANYON RD.

Contact Address 2: Not reported

City, State, Zip: SAN RAMON, CA 94583

Facility Status: Active Facility Type: **PERMANENT**

Category: **FEDERAL** Latitude: 33.940305 Longitude: -117.24417

NAICS:

CAR000119842 EPA ID:

MAP FINDINGS Map ID

Direction Distance

L87

EDR ID Number Elevation Site Database(s) **EPA ID Number**

CHEVRON #9-7568 (Continued)

Create Date:

2003-10-23 13:13:52.000

NAICS Code: 44711

NAICS Description: Gasoline Stations with Convenience Stores

Issued EPA ID Date: 2003-03-04 14:25:35.18700

Inactive Date: Not reported CHEVRON 97568 Facility Name: Facility Address: 12431 HEACOCK ST Facility Address 2: Not reported Facility City: MORENO VALLEY Facility County: Not reported

Facility State: CA Facility Zip: 925533001

EPA ID: CAR000119842

Create Date: 2011-08-17 14:36:26.000

NAICS Code: 447110

NAICS Description: Gasoline Stations with Convenience Stores

Issued EPA ID Date: 2003-03-04 14:25:35.18700

Inactive Date: Not reported CHEVRON 97568 Facility Name: Facility Address: 12431 HEACOCK ST Facility Address 2: Not reported

Facility City: MORENO VALLEY Facility County: Not reported Facility State: CA

Facility Zip: 925533001

ARCO STATION #1807 LUST S100179164

East **12428 HEACOCK CERS HAZ WASTE** N/A

1/2-1 **MORENO VALLEY, CA 90062 CERS TANKS**

0.527 mi. Cortese 2780 ft. Site 2 of 2 in cluster L **HAZNET**

Notify 65 Relative: **CERS** Lower **HWTS** Actual:

LUST: 1643 ft. ARCO #1807 Name: Address: 12428 HEACOCK ST

City, State, Zip: MORENO VALLEY, CA 92338 Lead Agency: RIVERSIDE COUNTY LOP

Case Type: LUST Cleanup Site

Geo Track: http://geotracker.waterboards.ca.gov/profile_report.asp?global_id=T0606500117

Global Id: T0606500117 Latitude: 33.940025 Longitude: -117.2436119

Completed - Case Closed Status:

Status Date: 04/29/2005 Case Worker: SCB RB Case Number: 083301187T

Local Agency: RIVERSIDE COUNTY LOP

File Location: Not reported Local Case Number: 88075 Potential Media Affect: Soil Potential Contaminants of Concern: Gasoline Site History: Not reported S103891673

Direction Distance Elevation

vation Site Database(s) EPA ID Number

ARCO STATION #1807 (Continued)

S100179164

EDR ID Number

LUST:

Global Id: T0606500117

Contact Type: Local Agency Caseworker
Contact Name: SHARON BOLTINGHOUSE
Organization Name: RIVERSIDE COUNTY LOP
Address: 3880 LEMON ST SUITE 200

City: RIVERSIDE
Email: sbolting@rivco.org
Phone Number: 9519558980

Global Id: T0606500117

Contact Type: Regional Board Caseworker
Contact Name: VALERIE JAHN-BULL

Organization Name: SANTA ANA RWQCB (REGION 8)
Address: 3737 MAIN STREET, SUITE 500

City: RIVERSIDE

Email: valerie.jahn-bull@waterboards.ca.gov

Phone Number: 9517824903

LUST:

 Global Id:
 T0606500117

 Action Type:
 Other

 Date:
 01/13/1987

 Action:
 Leak Discovery

 Global Id:
 T0606500117

 Action Type:
 Other

 Date:
 03/01/1989

 Action:
 Leak Reported

 Global Id:
 T0606500117

 Action Type:
 ENFORCEMENT

 Date:
 04/15/2003

 Action:
 File review

 Global Id:
 T0606500117

 Action Type:
 Other

 Date:
 01/13/1987

 Action:
 Leak Stopped

LUST:

Global Id: T0606500117

Status: Open - Case Begin Date

Status Date: 01/13/1987

Global Id: T0606500117

Status: Open - Site Assessment

Status Date: 04/05/1988

Global Id: T0606500117

Status: Open - Site Assessment

Status Date: 04/07/1989

Global Id: T0606500117

Status: Open - Site Assessment

Status Date: 07/21/1989

Direction Distance

Elevation Site Database(s) EPA ID Number

ARCO STATION #1807 (Continued)

S100179164

EDR ID Number

Global Id: T0606500117
Status: Open - Remediation

Status Date: 09/12/1989

 Global Id:
 T0606500117

 Status:
 Open - Remediation

 Status Date:
 07/27/1993

Global Id: T0606500117

Status: Completed - Case Closed

Status Date: 04/29/2005

RIVERSIDE CO. LUST:

Name: ARCO #1807 Address: 12428 HEACOCK ST City,State,Zip: MORENO VALLEY, CA

Region: RIVERSIDE Facility ID: 88075

Employee: Boltinghous-LOP

Site Closed: Yes

Case Type: Drinking Water Aquifer affected Facility Status: closed/action completed

Casetype Decode: An Aquifer used for Drinking Water supply has been contaminated.

Fstatus Decode: Closed/Action completed

CERS HAZ WASTE:

Name: MORENO VALLEY ARCO
Address: 12428 HEACOCK ST
City,State,Zip: MORENO VALLEY, CA 92553

Site ID: 136329 CERS ID: 10326265

CERS Description: Hazardous Waste Generator

CERS TANKS:

Name: MORENO VALLEY ARCO
Address: 12428 HEACOCK ST
City,State,Zip: MORENO VALLEY, CA 92553

Site ID: 136329 CERS ID: 10326265

CERS Description: Underground Storage Tank

CORTESE:

Name: ARCO #1807

Address: 12428 HEACOCK ST

City, State, Zip: MORENO VALLEY, CA 92338

Region: CORTESE
Envirostor Id: Not reported
Global ID: T0606500117

Site/Facility Type: LUST CLEANUP SITE

Cleanup Status: COMPLETED - CASE CLOSED

Status Date: Not reported
Site Code: Not reported
Latitude: Not reported
Longitude: Not reported

Direction Distance

Elevation Site Database(s) EPA ID Number

ARCO STATION #1807 (Continued)

S100179164

EDR ID Number

Owner: Not reported Not reported Enf Type: Swat R: Not reported Flag: active Order No: Not reported Waste Discharge System No: Not reported Effective Date: Not reported Region 2: Not reported WID Id: Not reported Solid Waste Id No: Not reported Waste Management Uit Name: Not reported File Name: Active Open

HAZNET:

Name: MORENO VALLEY ARCO Address: 12428 HEACOCK ST

Address 2: Not reported

City,State,Zip: MORENO VALLEY, CA 925530000

Contact: MOHAMED ELTOUNSEY

Telephone: 4244214434
Mailing Name: Not reported

Mailing Address: 12428 HEACOCK ST

Year: 2019

 Gepaid:
 CAL000340649

 TSD EPA ID:
 AZR000520304

CA Waste Code: 352 - Other organic solids

Disposal Method: H141 - Storage, Bulking, And/Or Transfer Off Site--No

Treatment/Reovery (H010-H129) Or (H131-H135)

Tons: 0.07500

Year: 2015

 Gepaid:
 CAL000340649

 TSD EPA ID:
 CAD059494310

CA Waste Code: 343 - Unspecified organic liquid mixture

Disposal Method: H141 - Storage, Bulking, And/Or Transfer Off Site--No Treatment/Reovery (H010-H129) Or (H131-H135)

Tons: 0.017

Year: 2011

 Gepaid:
 CAL000340649

 TSD EPA ID:
 02-IV-99-10

CA Waste Code: 181 - Other inorganic solid waste

Disposal Method: H050 - Energy Recovery At This Site--Use As Fuel(Includes On-Site Fuel

Blending)

Tons: 0.0025

Year: 2011

 Gepaid:
 CAL000340649

 TSD EPA ID:
 02-IV-99-10

CA Waste Code: 331 - Off-specification, aged or surplus organics

Disposal Method: H020 - Solvents Recovery

Tons: 0.0165

Additional Info:

Direction Distance Elevation

Elevation Site Database(s) EPA ID Number

ARCO STATION #1807 (Continued)

S100179164

EDR ID Number

Year: 2011

Gen EPA ID: CAL000340649

Shipment Date: 20111027

Creation Date: 5/29/2013 22:15:25

 Receipt Date:
 20111111

 Manifest ID:
 008935671JJK

 Trans EPA ID:
 CAR000148296

Trans Name: STARLITE RECLAMATION ENVIRONMENTAL SERVICES

 Trans 2 EPA ID:
 CAR000163824

 Trans 2 Name:
 TRIMSA USA INC

 TSDF EPA ID:
 02-IV-99-10

Trans Name: RECICLADORA TEMARRY DE MEXICO

TSDF Alt EPA ID: Not reported TSDF Alt Name: Not reported

Waste Code Description: 181 - Other inorganic solid waste Organics

RCRA Code: D001

Meth Code: H050 - Energy Recovery At This Site--Use As Fuel(Includes On-Site Fuel

Blending)

Quantity Tons:0.0025Waste Quantity:5Quantity Unit:P

Additional Code 1:

Additional Code 2:

Additional Code 3:

Additional Code 4:

Additional Code 5:

Not reported

Not reported

Not reported

Shipment Date: 20111027

Creation Date: 5/29/2013 22:15:25

 Receipt Date:
 20111111

 Manifest ID:
 008935671JJK

 Trans EPA ID:
 CAR000148296

Trans Name: STARLITE RECLAMATION ENVIRONMENTAL SERVICES

 Trans 2 EPA ID:
 CAR000163824

 Trans 2 Name:
 TRIMSA USA INC

 TSDF EPA ID:
 02-IV-99-10

Trans Name: RECICLADORA TEMARRY DE MEXICO

TSDF Alt EPA ID: Not reported TSDF Alt Name: Not reported

Waste Code Description: 331 - Off-specification, aged, or surplus organics

RCRA Code: D001

Meth Code: H020 - Solvents Recovery

Quantity Tons:0.0165Waste Quantity:5Quantity Unit:G

Additional Code 1: Not reported Additional Code 2: Not reported Additional Code 3: Not reported Additional Code 4: Not reported Additional Code 5: Not reported Not reported

Additional Info:

Year: 2015

Gen EPA ID: CAL000340649

Shipment Date: 20150916

Direction Distance

Elevation Site Database(s) EPA ID Number

ARCO STATION #1807 (Continued)

S100179164

EDR ID Number

 Creation Date:
 1/7/2016 22:15:09

 Receipt Date:
 20151005

 Manifest ID:
 008487938FLE

 Trans EPA ID:
 CAL000344815

 Trans Name:
 STERICYCLE INC

 Trans 2 EPA ID:
 MNS000110924

Trans 2 Name: STERICYCLE SPECIALTY WASTE SOLUTIONS INC

TSDF EPA ID: CAD059494310

Trans Name: CLEAN HARBORS SAN JOSE LLC

TSDF Alt EPA ID: Not reported TSDF Alt Name: Not reported

Waste Code Description: 343 - Unspecified organic liquid mixture

RCRA Code: Not reported

Meth Code: H141 - Storage, Bulking, And/Or Transfer Off Site--No

Treatment/Reovery (H010-H129) Or (H131-H135)

Quantity Tons:0.017Waste Quantity:5Quantity Unit:G

Additional Code 1: Not reported Additional Code 2: Not reported Additional Code 3: Not reported Additional Code 4: Not reported Additional Code 5: Not reported

NOTIFY 65:

Name: ARCO STATION #1807 Address: 12428 HEACOCK

City, State, Zip: MORENO VALLEY, CA 90062

Date Reported: Not reported Not reported Staff Initials: Board File Number: Not reported Facility Type: Not reported Discharge Date: Not reported Issue Date: Not reported Incident Description: Not reported Global ID: Not reported Status: Not reported

CERS:

 Name:
 ARCO #1807

 Address:
 12428 HEACOCK ST

 City,State,Zip:
 MORENO VALLEY, CA 92338

Site ID: 236209 CERS ID: T0606500117

CERS Description: Leaking Underground Storage Tank Cleanup Site

Affiliation:

Affiliation Type Desc: Local Agency Caseworker

Entity Name: SHARON BOLTINGHOUSE - RIVERSIDE COUNTY LOP

Entity Title: Not reported

Affiliation Address: 3880 LEMON ST SUITE 200

Affiliation City: RIVERSIDE

Affiliation State: CA

Affiliation Country: Not reported Affiliation Zip: Not reported Affiliation Phone: 9519558980,

Direction Distance

Elevation Site Database(s) EPA ID Number

ARCO STATION #1807 (Continued)

S100179164

EDR ID Number

Affiliation Type Desc: Regional Board Caseworker

Entity Name: VALERIE JAHN-BULL - SANTA ANA RWQCB (REGION 8)

Entity Title: Not reported

Affiliation Address: 3737 MAIN STREET, SUITE 500

Affiliation City: RIVERSIDE

Affiliation State: CA

Affiliation Country: Not reported Affiliation Zip: Not reported Affiliation Phone: 9517824903,

Name: MORENO VALLEY ARCO Address: 12428 HEACOCK ST

City, State, Zip: MORENO VALLEY, CA 92553

 Site ID:
 136329

 CERS ID:
 10326265

CERS Description: Chemical Storage Facilities

Violations:

Site ID: 136329

Site Name: Moreno Valley Arco

Violation Date: 06-17-2019

Citation: 23 CCR 16 2712(b) - California Code of Regulations, Title 23, Chapter

16, Section(s) 2712(b)

Violation Description: Failure to maintain records of repairs and upgrades on site, or off

site if approved by the UPA, for the life of the UST.

Violation Notes: Returned to compliance on 07/30/2019. OBSERVATION: Observed that

facility has completed a SB989 and was unable to locate SB989 report. CORRECTIVE ACTION: Owner/operator shall provide all maintenance, monitoring, repair and/or upgrade records. Maintain copies on site and available for review. SUbmit missing documentation to the CUPA.

Violation Division: Riverside County Department of Env Health

Violation Program: UST Violation Source: CERS,

Site ID: 136329

Site Name: Moreno Valley Arco

Violation Date: 06-03-2020

Citation: HSC 6.95 25508(a)(1) - California Health and Safety Code, Chapter

6.95, Section(s) 25508(a)(1)

Violation Description: Failure to complete and electronically submit a site map with all

required content.

Violation Notes: Returned to compliance on 07/30/2020. OBSERVATION: Site map submitted

in CERS was missing water shut off and emergency equipment location

(fire extinguisher, spill kit, eye wash..) CORRECTIVE ACTION:

management system (e.g. CERS) at http://cers.calepa.ca.gov.

Owner/operator shall complete an annotated site map which includes all elements outlined in CA Health and Safety Code: north orientation, loading areas, internal roads, adjacent streets, storm and sewer drain, access and exit points, emergency shut offs, evacuation staging areas, hazardous material handling and storage areas, and emergency response equipment. Submit site map into the statewide information

Violation Division: Riverside County Department of Env Health

Violation Program: HMRRP Violation Source: CERS,

Site ID: 136329

Site Name: Moreno Valley Arco

Map ID MAP FINDINGS
Direction

Distance EDR ID Number Elevation Site EDR ID Number Database(s) EPA ID Number

ARCO STATION #1807 (Continued)

S100179164

Violation Date: 10-02-2019

Citation: 23 CCR 16 2712(b)(1)(G) - California Code of Regulations, Title 23,

Chapter 16, Section(s) 2712(b)(1)(G)

Violation Description: Failure to comply with one or more of the following overfill

prevention equipment requirements: Alert the transfer operator when the tank is 90 percent full by restricting the flow into the tank or triggering an audible and visual alarm; or Restrict delivery of flow to the tank at least 30 minutes before the tank overfills, provided the restriction occurs when the tank is filled to no more than 95 percent of capacity; and activate an audible alarm at least five minutes before the tank overfills; or Provide positive shut-off of flow to the tank when the tank is filled to no more than 95 percent of capacity; or Provide positive shut-off of flow to the tank so that none of the fittings located on the top of the tank are exposed to product due to overfilling. Install/retrofit overfill prevention equipment that does not use flow restrictors on vent piping to meet

overfill prevention equipment requirements when the overfill prevention equipment is installed, repaired, or replaced on and after October 1, 2018. For USTs installed before October 1, 2018, perform an inspection by October 13, 2018 and every 36 months thereafter. For USTs installed on and after October 1, 2018, perform an inspection at installation and every 36 months thereafter. Inspected within 30 days after a repair to the overfill prevention equipment. Inspected using an applicable manufacturer guidelines, industry codes, engineering standards, or a method approved by a professional engineer. Inspected

by a certified UST service technician. Maintain records of overfill prevention equipment inspection for 36 months.

Violation Notes: Returned to compliance on 04/03/2020.

Violation Division: Riverside County Department of Env Health

Violation Program: UST Violation Source: UST CERS,

Site ID: 136329

Site Name: Moreno Valley Arco Violation Date: 07-23-2019

Citation: 23 CCR 16 2665(b) - California Code of Regulations, Title 23, Chapter

16, Section(s) 2665(b)

Violation Description: "Failure to submit a copy of the overfill prevention equipment

inspection results on the Overfill Prevention Equipment Inspection Report Form to the UPA within 30 days after the inspection."

Violation Notes: Returned to compliance on 07/30/2019. Please refer to original

inspection for violation details.

Violation Division: Riverside County Department of Env Health

Violation Program: UST Violation Source: CERS,

Site ID: 136329

Site Name: Moreno Valley Arco

Violation Date: 06-03-2020

Citation: 23 CCR 16 2641(h) - California Code of Regulations, Title 23, Chapter

16, Section(s) 2641(h)

Violation Description: Failure to have an approved UST Monitoring Plan.

Violation Notes: Returned to compliance on 08/04/2020. OBSERVATION: Observed UST

Monitoring Plan(s) for all 3 UST (s) are inaccurate and/or missing information. Please refer to regulator comments in CERS for details.

UST Monitoring Plan is not approved as submitted. CORRECTIVE ACTION:

Owner/operator shall make the following corrections to the UST

Direction Distance

Elevation Site Database(s) EPA ID Number

ARCO STATION #1807 (Continued)

S100179164

EDR ID Number

Monitoring Plan(s) and submit in CERS.

Violation Division: Riverside County Department of Env Health

Violation Program: UST Violation Source: CERS,

Site ID: 136329

Site Name: Moreno Valley Arco

Violation Date: 05-31-2017

Citation: 23 CCR 16 2632(d)(1)(C), 2641(h), 2711(a)(8) - California Code of

Regulations, Title 23, Chapter 16, Section(s) 2632(d)(1)(C), 2641(h),

2711(a)(8)

Violation Description: Failure to submit or update a plot plan.
Violation Notes: Returned to compliance on 10/05/2017.
Violation Division: Riverside County Department of Env Health

Violation Program: UST Violation Source: UST CERS,

Site ID: 136329

Site Name: Moreno Valley Arco

Violation Date: 05-31-2017

Citation: 23 CCR 16 2712(i) - California Code of Regulations, Title 23, Chapter

16, Section(s) 2712(i)

Violation Description: Failure to have a UST Monitoring Plan available on site.

Violation Notes: Returned to compliance on 10/05/2017.
Violation Division: Riverside County Department of Env Health

Violation Program: UST Violation Source: CERS,

Site ID: 136329

Site Name: Moreno Valley Arco

Violation Date: 05-31-2017

Citation: 22 CCR 23 66273.31(a) - California Code of Regulations, Title 22,

Chapter 23, Section(s) 66273.31(a)

Violation Description: Failure of the universal waste handler to transfer universal waste to

the appropriate destination facility.

Violation Notes: Returned to compliance on 09/15/2017.
Violation Division: Riverside County Department of Env Health

Violation Program: HW Violation Source: CERS,

Site ID: 136329

Site Name: Moreno Valley Arco

Violation Date: 06-05-2014

Citation: HSC 6.95 Multiple - California Health and Safety Code, Chapter 6.95,

Section(s) Multiple

Violation Description:

Violation Notes:

Violation Division:

Business Plan Program - Training - General Returned to compliance on 06/30/2014.

Riverside County Department of Env Health

Violation Program: HMRRP Violation Source: CERS,

Site ID: 136329

Site Name: Moreno Valley Arco

Violation Date: 06-07-2021

Citation: 23 CCR 16 2637.1(e) - California Code of Regulations, Title 23,

Chapter 16, Section(s) 2637.1(e)

Violation Description: Failure to submit a copy of the spill containment test results on the

Map ID MAP FINDINGS
Direction

Distance EDR ID Number
Elevation Site EDR ID Number
Database(s) EPA ID Number

ARCO STATION #1807 (Continued)

S100179164

Spill Container Testing Report Form to the UPA within 30 days after

the test.

Violation Notes: Returned to compliance on 06/07/2021.
Violation Division: Riverside County Department of Env Health

Violation Program: UST Violation Source: CERS,

Site ID: 136329

Site Name: Moreno Valley Arco

Violation Date: 09-15-2017

Citation: 23 CCR 16 2712(i) - California Code of Regulations, Title 23, Chapter

16, Section(s) 2712(i)

Violation Description: Failure to have a UST Monitoring Plan available on site.

Violation Notes: Returned to compliance on 10/05/2017.
Violation Division: Riverside County Department of Env Health

Violation Program: UST Violation Source: UST CERS,

Site ID: 136329

Site Name: Moreno Valley Arco

Violation Date: 06-03-2020

Citation: HSC 6.7 25284, 25286 - California Health and Safety Code, Chapter 6.7,

Section(s) 25284, 25286

Violation Description: Failure to submit a complete and accurate application for a permit to

operate a UST, or for renewal of the permit.

Violation Notes: Returned to compliance on 08/04/2020. OBSERVATION: Observed all 3

UST(s) tank information submitted in CERS to be inaccurate and/or missing information. Please refer to comments left by the regulator in CERS for details. CORRECTIVE ACTION: Owner/operator shall make the corrections noted above to all 3 UST (s) and re-submit updated forms

in CERS.

Violation Division: Riverside County Department of Env Health

Violation Program: UST Violation Source: CERS,

Site ID: 136329

Site Name: Moreno Valley Arco

Violation Date: 06-07-2021

Citation: 23 CCR 16 2638(d) - California Code of Regulations, Title 23, Chapter

16, Section(s) 2638(d)

Violation Description: Failure to submit the Monitoring System Certification Form to the UPA

within 30 days of completion of the test. Returned to compliance on 06/07/2021.

Violation Notes: Returned to compliance on 06/07/2021.

Violation Division: Riverside County Department of Env Health

Violation Program: UST Violation Source: UST,

Site ID: 136329

Site Name: Moreno Valley Arco

Violation Date: 06-04-2015

Citation: 23 CCR 16 2665 - California Code of Regulations, Title 23, Chapter 16,

Section(s) 2665

Violation Description: Failure to comply with one or more of the following: failure to

install a spill bucket, have a functional drain valve or other method

for the removal of liquid from the spill bucket/spill container,

and/or be resistant to galvanic corrosion.

Violation Notes: Returned to compliance on 07/09/2015.

Direction Distance

Elevation Site Database(s) **EPA ID Number**

ARCO STATION #1807 (Continued)

Violation Notes:

S100179164

EDR ID Number

Violation Division: Riverside County Department of Env Health

Violation Program: UST CERS, Violation Source:

Site ID: 136329

Moreno Valley Arco Site Name:

Violation Date: 05-31-2017

Citation: 22 CCR 12 66262.40(a) - California Code of Regulations, Title 22,

Chapter 12, Section(s) 66262.40(a)

Violation Description: Failure to keep a copy of each properly signed manifest for at least

three years from the date the waste was accepted by the initial transporter. The manifest signed at the time the waste was accepted for transport shall be kept until receiving a signed copy from the

designated facility which received the waste. Returned to compliance on 10/05/2017. Riverside County Department of Env Health

Violation Division: HW Violation Program: Violation Source: CERS.

Site ID: 136329

Site Name: Moreno Valley Arco

Violation Date: 06-04-2018

23 CCR 16 2641(h) - California Code of Regulations, Title 23, Chapter Citation:

16, Section(s) 2641(h)

Failure to have an approved UST Monitoring Plan. Violation Description:

Returned to compliance on 08/15/2018. Violation Notes: Violation Division: Riverside County Department of Env Health

Violation Program: UST Violation Source: CERS,

Site ID: 136329

Site Name: Moreno Valley Arco

Violation Date: 07-23-2019

Citation: 23 CCR 16 2712(b) - California Code of Regulations, Title 23, Chapter

16, Section(s) 2712(b)

Violation Description: Failure to maintain records of repairs and upgrades on site, or off

site if approved by the UPA, for the life of the UST.

Violation Notes: Returned to compliance on 07/30/2019. Please refer to original

inspection for violation details.

Violation Division: Riverside County Department of Env Health

Violation Program: UST Violation Source: CERS.

Site ID: 136329

Moreno Valley Arco Site Name:

Violation Date: 05-31-2017

Citation: HSC 6.95 25508(a)(1) - California Health and Safety Code, Chapter

6.95, Section(s) 25508(a)(1)

Violation Description: Failure to complete and electronically submit a business plan when

storing/handling a hazardous material at or above reportable

quantities.

Violation Notes: Returned to compliance on 09/15/2017. Violation Division: Riverside County Department of Env Health

Violation Program: **HMRRP** Violation Source: CERS,

Site ID: 136329 Map ID MAP FINDINGS
Direction

Direction Distance

Elevation Site Database(s) EPA ID Number

ARCO STATION #1807 (Continued)

S100179164

EDR ID Number

Site Name: Moreno Valley Arco

Violation Date: 09-15-2017

Citation: HSC 6.5 25201(a) - California Health and Safety Code, Chapter 6.5,

Section(s) 25201(a)

Violation Description: Failure to dispose of hazardous waste at a facility which has a permit

from DTSC or disposing of hazardous waste at any point which is not

authorized according to this chapter.

Violation Notes: Returned to compliance on 10/05/2017.
Violation Division: Riverside County Department of Env Health

Violation Program: HW Violation Source: CERS,

Site ID: 136329

Site Name: Moreno Valley Arco

Violation Date: 06-03-2020

Citation: 40 CFR 1 265.33 - U.S. Code of Federal Regulations, Title 40, Chapter

1, Section(s) 265.33

Violation Description: Failure to test and maintain as necessary all facility communications

or alarm systems, fire protection equipment, spill control equipment, and decontamination equipment to assure its proper operation in time

of emergency.

Violation Notes: Returned to compliance on 06/03/2020. OBSERVATION: Observed fire

extinguisher expired and not properly maintained. CORRECTIVE ACTION:

Owner/operator shall properly test and maintain all emergency

equipment.

Violation Division: Riverside County Department of Env Health

Violation Program: HW
Violation Source: CERS,

Site ID: 136329

Site Name: Moreno Valley Arco

Violation Date: 07-23-2019

Citation: 23 CCR 16 2637(f) - California Code of Regulations, Title 23, Chapter

16, Section(s) 2637(f)

Violation Description: Failure to submit a copy of the secondary containment test results on

the Secondary Containment Testing report Form to the UPA within 30

days after the test.

Violation Notes: Returned to compliance on 07/30/2019. Please refer to original

inspection for violation details.

Violation Division: Riverside County Department of Env Health

Violation Program: UST Violation Source: UST CERS,

Site ID: 136329

Site Name: Moreno Valley Arco

Violation Date: 06-17-2019

Citation: 23 CCR 16 2637.1(e) - California Code of Regulations, Title 23,

Chapter 16, Section(s) 2637.1(e)

Violation Description: Failure to submit a copy of the spill containment test results on the

Spill Container Testing Report Form to the UPA within 30 days after

the test.

Violation Notes: Returned to compliance on 07/30/2019. OBSERVATION: A "Spill

Containment Testing Report Form" was not submitted to this Department

within 30 days after the completion of the test. For the following

years 2017 & 2018. CORRECTIVE ACTION: Owner/operator shall immediately

submit to this Department a complete and accurate copy of the Spill Containment Testing Report Form for testing completed in 2017 & 2018.

Direction Distance

Elevation Site Database(s) EPA ID Number

ARCO STATION #1807 (Continued)

S100179164

EDR ID Number

Violation Division: Riverside County Department of Env Health

Violation Program: UST Violation Source: UST CERS,

Site ID: 136329

Site Name: Moreno Valley Arco Violation Date: 06-07-2021

Citation: 23 CCR 16 2716(e) - California Code of Regulations, Title 23, Chapter

16, Section(s) 2716(e)

Violation Description: For designated operator (DO) monthly inspections conducted before

October 1, 2018, failure to comply with one or more of the following requirements: Be performed by an ICC certified DO. Inspect monthly alarm history report, check that alarms are documented and responded

to appropriately, and attach a copy. Inspect for the presence of liquid/debris in spill containers. Inspect for the presence of

liquid/debris in under dispenser containment (UDC) and ensure that the monitoring equipment is positioned correctly. Inspect for liquid or debris in containment sumps where an alarm occurred with no service visit. Check that all testing and maintenance has been completed and documented. Verify that all facility employees have been trained in accordance with 23 CCR 2715(c). For designated operator (DO) 30 day inspections conducted on and after October 1, 2018, failure to conduct the designated UST operator visual inspection at least once every 30

days.

Violation Notes: Returned to compliance on 06/09/2021.
Violation Division: Riverside County Department of Env Health

Violation Program: UST Violation Source: UST CERS,

Site ID: 136329

Site Name: Moreno Valley Arco

Violation Date: 06-07-2021

Citation: 40 CFR 1 265.173 - U.S. Code of Federal Regulations, Title 40, Chapter

1, Section(s) 265.173

Violation Description: Failure to meet the following container management requirements: (a) A

container holding hazardous waste must always be closed during storage, except when it is necessary to add or remove waste. (b) A container holding hazardous waste must not be opened, handled, or stored in a manner which may rupture the container or cause it to

leak.

Violation Notes: Returned to compliance on 06/09/2021.
Violation Division: Riverside County Department of Env Health

Violation Program: HW Violation Source: CERS,

Site ID: 136329

Site Name: Moreno Valley Arco

Violation Date: 06-07-2021

Citation: 23 CCR 16 2712(i) - California Code of Regulations, Title 23, Chapter

16, Section(s) 2712(i)

Violation Description: Failure to have current UST Monitoring Plan available on site.

Violation Notes: Returned to compliance on 06/10/2021.
Violation Division: Riverside County Department of Env Health

Violation Program: UST Violation Source: CERS,

Site ID: 136329

Direction Distance

Elevation Site Database(s) EPA ID Number

ARCO STATION #1807 (Continued)

S100179164

EDR ID Number

Site Name: Moreno Valley Arco

Violation Date: 06-04-2018

Citation: 23 CCR 16 2711(a)(8) - California Code of Regulations, Title 23,

Chapter 16, Section(s) 2711(a)(8)

Violation Description: Failure to submit or maintain a current facility plot plan.

Violation Notes: Returned to compliance on 08/15/2018.
Violation Division: Riverside County Department of Env Health

Violation Program: UST Violation Source: CERS,

Site ID: 136329

Site Name: Moreno Valley Arco

Violation Date: 06-04-2018

Citation: 23 CCR 16 2712 - California Code of Regulations, Title 23, Chapter 16,

Section(s) 2712

Violation Description: Failure to comply with any of the applicable requirements of the

permit issued for the operation of the UST system.

Violation Notes: Returned to compliance on 08/15/2018.

Violation Division: Riverside County Department of Env Health

Violation Program: UST Violation Source: CERS,

Site ID: 136329

Site Name: Moreno Valley Arco

Violation Date: 06-07-2021

Citation: 22 CCR 12 66262.12 - California Code of Regulations, Title 22, Chapter

12, Section(s) 66262.12

Violation Description: Failure to obtain an Identification Number prior to treating, storing,

disposing of, transporting or offering for transportation any

hazardous waste.

Violation Notes: Returned to compliance on 06/14/2021.
Violation Division: Riverside County Department of Env Health

Violation Program: HW Violation Source: CERS,

Site ID: 136329

Site Name: Moreno Valley Arco

Violation Date: 09-15-2017

Citation: 23 CCR 16 2632(d)(1)(C), 2641(h), 2711(a)(8) - California Code of

Regulations, Title 23, Chapter 16, Section(s) 2632(d)(1)(C), 2641(h),

2711(a)(8)

Violation Description: Failure to submit or update a plot plan.
Violation Notes: Returned to compliance on 10/05/2017.
Violation Division: Riverside County Department of Env Health

Violation Program: UST Violation Source: CERS,

Site ID: 136329

Site Name: Moreno Valley Arco

Violation Date: 06-04-2018

Citation: HSC 6.7 25284, 25286 - California Health and Safety Code, Chapter 6.7,

Section(s) 25284, 25286

Violation Description: Failure to submit a complete and accurate application for a permit to

operate a UST, or for renewal of the permit.

Violation Notes: Returned to compliance on 08/15/2018.

Violation Division: Riverside County Department of Env Health

Violation Program: UST

Direction Distance

Elevation Site Database(s) EPA ID Number

ARCO STATION #1807 (Continued)

S100179164

EDR ID Number

Violation Source: CERS,

Site ID: 136329

Site Name: Moreno Valley Arco

Violation Date: 05-31-2017

Citation: HSC 6.75 25299.30-25299.34 - California Health and Safety Code,

Chapter 6.75, Section(s) 25299.30-25299.34

Violation Description: Failure to submit and maintain complete and current Certification of

Financial Responsibility or other mechanism of financial assurance.

Violation Notes: Returned to compliance on 09/15/2017.
Violation Division: Riverside County Department of Env Health

Violation Program: UST Violation Source: CERS,

Site ID: 136329

Site Name: Moreno Valley Arco

Violation Date: 06-07-2021

Citation: HSC 6.7 25294 - California Health and Safety Code, Chapter 6.7,

Section(s) 25294

Violation Description: Failure to record any unauthorized release from the primary

containment.

Violation Notes: Returned to compliance on 06/07/2021.

Violation Division: Riverside County Department of Env Health

Violation Program: UST Violation Source: CERS,

Site ID: 136329

Site Name: Moreno Valley Arco

Violation Date: 05-31-2017

Citation: HSC 6.5 25201(a) - California Health and Safety Code, Chapter 6.5,

Section(s) 25201(a)

Violation Description: Failure to dispose of hazardous waste at a facility which has a permit

from DTSC or disposing of hazardous waste at any point which is not

authorized according to this chapter.

Violation Notes: Returned to compliance on 10/05/2017.
Violation Division: Riverside County Department of Env Health

Violation Program: HW
Violation Source: CERS,

Site ID: 136329

Site Name: Moreno Valley Arco

Violation Date: 06-17-2019

Citation: 23 CCR 16 2665(b) - California Code of Regulations, Title 23, Chapter

16, Section(s) 2665(b)

Violation Description: "Failure to submit a copy of the overfill prevention equipment

inspection results on the Overfill Prevention Equipment Inspection Report Form to the UPA within 30 days after the inspection."

Violation Notes: Returned to compliance on 07/30/2019. OBSERVATION: An "Overfill

Prevention Equipment Inspection Report Form"" was not submitted to this Department within 30 days after the completion of the test in

March 2019. CORRECTIVE ACTION: Owner/operator shall immediately submit

to this Department a complete and accurate copy of the Overfill

Prevention Equipment Inspection Report Form for inspection completed

on March 2019.

Violation Division: Riverside County Department of Env Health

Violation Program: UST Violation Source: CERS,

Direction Distance

Elevation Site Database(s) EPA ID Number

ARCO STATION #1807 (Continued)

S100179164

EDR ID Number

Site ID: 136329

Site Name: Moreno Valley Arco

Violation Date: 06-05-2014

Citation: 19 CCR 4 2729.5 - California Code of Regulations, Title 19, Chapter 4,

Section(s) 2729.5

Violation Description: Failure to submit inventory reports (Activities, Owner/Operator,

Hazardous Materials Descriptions and Map pages, if required.

Documentation must be resubmitted (for facilities which exceed EPCRA thresholds) or re-certified (for facilities which do not exceed EPCRA

thresholds) by March 1.

Violation Notes: Returned to compliance on 06/30/2014.

Violation Division: Riverside County Department of Env Health

Violation Program: HMRRP Violation Source: CERS,

Site ID: 136329

Site Name: Moreno Valley Arco

Violation Date: 07-23-2019

Citation: 23 CCR 16 2638(d) - California Code of Regulations, Title 23, Chapter

16, Section(s) 2638(d)

Violation Description: Failure to submit the Monitoring System Certification Form to the UPA

within 30 days of completion of the test.

Violation Notes: Returned to compliance on 07/30/2019. Please refer to original

inspection for violation details.

Violation Division: Riverside County Department of Env Health

Violation Program: UST Violation Source: CERS,

Site ID: 136329

Site Name: Moreno Valley Arco

Violation Date: 05-31-2017

Citation: 23 CCR 16 2641(h) - California Code of Regulations, Title 23, Chapter

16, Section(s) 2641(h)

Violation Description: Failure to have an approved UST Monitoring Plan.

Violation Notes: Returned to compliance on 10/05/2017.
Violation Division: Riverside County Department of Env Health

Violation Program: UST Violation Source: CERS,

Site ID: 136329

Site Name: Moreno Valley Arco

Violation Date: 06-17-2019

Citation: 23 CCR 16 2638(d) - California Code of Regulations, Title 23, Chapter

16, Section(s) 2638(d)

Violation Description: Failure to submit the Monitoring System Certification Form to the UPA

within 30 days of completion of the test.

Violation Notes: Returned to compliance on 07/30/2019. OBSERVATION: Owner/operator

failed to submit the annual monitoring certification forms to this Department within 30 days of testing. Results for monitoring certification conducted in 2017 and 2018 were not submitted to this

Department. CORRECTIVE ACTION: Owner/operator shall ensure 12 month

monitoring certification results are submitted to the CUPA within 30

days of testing.

Violation Division: Riverside County Department of Env Health

Violation Program: UST
Violation Source: CERS.

MAP FINDINGS Map ID Direction

Distance

Elevation Site **EPA ID Number** Database(s)

ARCO STATION #1807 (Continued)

Violation Notes:

Violation Division:

S100179164

EDR ID Number

Site ID: 136329

Site Name: Moreno Valley Arco

Violation Date: 09-15-2017

23 CCR 16 2665 - California Code of Regulations, Title 23, Chapter 16, Citation:

Section(s) 2665

Violation Description: Failure to comply with one or more of the following: Failure to

> install or maintain a liquid-tight spill bucket. Have a minimum capacity of five gallons. Have a functional drain valve or other method for the removal of liquid from the spill bucket/spill

container. Be resistant to galvanic corrosion. Returned to compliance on 10/05/2017. 87 Riverside County Department of Env Health

Violation Program: UST Violation Source: CERS,

Site ID: 136329

Moreno Valley Arco Site Name:

Violation Date: 06-04-2015

Citation: HSC 6.7 25284.2 - California Health and Safety Code, Chapter 6.7,

Section(s) 25284.2

Violation Description: Failure to test the spill bucket annually. Violation Notes: Returned to compliance on 07/09/2015. Riverside County Department of Env Health Violation Division:

Violation Program: UST Violation Source: CERS,

Site ID: 136329

Site Name: Moreno Valley Arco

Violation Date: 07-23-2019

23 CCR 16 2712 - California Code of Regulations, Title 23, Chapter 16, Citation:

Section(s) 2712

Violation Description: Failure to comply with any of the applicable requirements of the

permit issued for the operation of the UST system.

Violation Notes: Returned to compliance on 07/30/2019. Please refer to original

inspection for violation details.

Violation Division: Riverside County Department of Env Health

UST Violation Program: Violation Source: CERS,

Site ID: 136329

Site Name: Moreno Valley Arco

Violation Date: 06-03-2020

Citation: 23 CCR 16 2715(a)(2) - California Code of Regulations, Title 23,

Chapter 16, Section(s) 2715(a)(2)

Failure to submit the Underground Storage Tank Statement of Violation Description:

Understanding and Compliance Form.

Violation Notes: Returned to compliance on 07/30/2020. OBSERVATION: Observed that an "Underground Storage Tank Statement of Understanding and Compliance

Form" was not submitted electronically in CERS for the correct

facility address. CORRECTIVE ACTION: Owner/operator shall electronically submit into CERS a complete, accurate and signed

"Underground Storage Tank Statement of Understanding and Compliance

Form".

Violation Division: Riverside County Department of Env Health

Violation Program: UST Violation Source: CERS. Map ID MAP FINDINGS
Direction

Direction

Elevation Site Database(s) EPA ID Number

ARCO STATION #1807 (Continued)

S100179164

EDR ID Number

Site ID: 136329

Site Name: Moreno Valley Arco

Violation Date: 06-03-2020

Citation: HSC 6.95 25508(a)(1) - California Health and Safety Code, Chapter

6.95, Section(s) 25508(a)(1)

Violation Description: Failure to complete and electronically submit a business plan when

storing/handling a hazardous material at or above reportable

quantities.

Violation Notes: Returned to compliance on 08/04/2020. OBSERVATION: Owner/operator has

previously submitted a business plan into the statewide information management system which had one or more sections rejected. Specifically, facility site map and underground storage tank information were rejected for not meeting minimum standards.

CORRECTIVE ACTION: Owner/operator shall review the rejection comments

attached to the previously submitted business plan, make required corrections, and resubmit corrected sections into the statewide

information management system (e.g. CERS) at

http://cers.calepa.ca.gov.

Violation Division: Riverside County Department of Env Health

Violation Program: HMRRP Violation Source: CERS,

Site ID: 136329

Site Name: Moreno Valley Arco

Violation Date: 06-03-2020

Citation: 23 CCR 16 2712(i) - California Code of Regulations, Title 23, Chapter

16, Section(s) 2712(i)

Violation Description: Failure to have current UST Monitoring Plan available on site.

Violation Notes: Returned to compliance on 08/04/2020. OBSERVATION: Observed UST

Monitoring Plan on site to be outdated, inaccurate and/or missing information. Please refer to comments left by regulator in CERS for details. CORRECTIVE ACTION: Owner/operator shall maintain a current UST Monitoring Plan on site that has been accepted in CERS and make

available for review.

Violation Division: Riverside County Department of Env Health

Violation Program: UST Violation Source: CERS,

Site ID: 136329

Site Name: Moreno Valley Arco

Violation Date: 09-15-2017

Citation: 22 CCR 12 66262.40(a) - California Code of Regulations, Title 22,

Chapter 12, Section(s) 66262.40(a)

Violation Description: Failure to keep a copy of each properly signed manifest for at least

three years from the date the waste was accepted by the initial transporter. The manifest signed at the time the waste was accepted for transport shall be kept until receiving a signed copy from the

designated facility which received the waste. Returned to compliance on 10/05/2017. Riverside County Department of Env Health

Violation Program: HW Violation Source: CERS,

Violation Notes:

Violation Division:

Site ID: 136329

Site Name: Moreno Valley Arco
Violation Date: 06-03-2020
Citation: Un-Specified

Map ID MAP FINDINGS
Direction

Distance
Elevation Site [

on Site Database(s) EPA ID Number

ARCO STATION #1807 (Continued)

S100179164

EDR ID Number

Violation Description: Business Plan Program - Operations/Maintenance - General Local

Ordinance

Violation Notes: Returned to compliance on 06/03/2020. OBSERVATION: Observed fire

extinguishers on site expired with a date of April 2019. CORRECTIVE ACTION: Owner/operator shall properly maintain all emergency

equipment.

Violation Division: Riverside County Department of Env Health

Violation Program: HMRRP Violation Source: CERS,

Site ID: 136329

Site Name: Moreno Valley Arco

Violation Date: 06-17-2019

Citation: 23 CCR 16 2637(f) - California Code of Regulations, Title 23, Chapter

16, Section(s) 2637(f)

Violation Description: Failure to submit a copy of the secondary containment test results on

the Secondary Containment Testing report Form to the UPA within 30

days after the test.

Violation Notes: Returned to compliance on 07/30/2019. OBSERVATION: Secondary

containment testing was conducted in January 2019. Observed that owner/operator failed to submit test results to the CUPA within 30

days of testing. CORRECTIVE ACTION: Owner/operator shall submit test results for secondary containment testing conducted in January 2019 to the CUPA within 30 days. Documents must be provided on state-approved

forms.

Violation Division: Riverside County Department of Env Health

Violation Program: UST Violation Source: UST CERS,

Site ID: 136329

Site Name: Moreno Valley Arco

Violation Date: 06-07-2021

Citation: 40 CFR 1 265.35 - U.S. Code of Federal Regulations, Title 40, Chapter

1, Section(s) 265.35

Violation Description: Failure to maintain aisle space to allow the unobstructed movement of

personnel, fire protection equipment, spill control equipment, and decontamination equipment to any area of facility operation in an emergency, unless aisle space is not needed for any of these purposes.

Violation Notes: Returned to compliance on 06/09/2021.
Violation Division: Riverside County Department of Env Health

Violation Program: HW Violation Source: CERS,

Site ID: 136329

Site Name: Moreno Valley Arco

Violation Date: 06-17-2019

Citation: 23 CCR 16 2712 - California Code of Regulations, Title 23, Chapter 16,

Section(s) 2712

Violation Description: Failure to comply with any of the applicable requirements of the

permit issued for the operation of the UST system.

Violation Notes: Returned to compliance on 07/30/2019. OBSERVATION: Owner/operator

failed to comply with all the required operating permit conditions.

The owner/operator failed to have on site and available for review required monitoring and maintenance records as the operating permit requires. Refer to violation #'s 2010008 and 2010012 for details.

CORRECTIVE ACTION: Owner/operator shall maintain onsite all monitoring

and maintenance records as required as part of the the operating

Map ID MAP FINDINGS Direction

EDR ID Number Distance Elevation **EPA ID Number** Site Database(s)

ARCO STATION #1807 (Continued)

S100179164

permit condition.

Violation Division: Riverside County Department of Env Health

Violation Program: UST Violation Source: CERS.

Site ID: 136329

Moreno Valley Arco Site Name:

Violation Date: 06-07-2021

22 CCR 12 66262.34(f) - California Code of Regulations, Title 22, Citation:

Chapter 12, Section(s) 66262.34(f)

Violation Description: Failure to properly label hazardous waste accumulation containers and

> portable tanks with the following requirements: "Hazardous Waste", name and address of the generator, physical and chemical

characteristics of the Hazardous Waste, and starting accumulation

Returned to compliance on 06/09/2021. Violation Notes: Riverside County Department of Env Health Violation Division:

Violation Program: Violation Source: CERS,

Site ID: 136329

Site Name: Moreno Valley Arco

Violation Date: 05-31-2017

Citation: HSC 6.95 25508(a)(1) - California Health and Safety Code, Chapter

6.95, Section(s) 25508(a)(1)

Violation Description: Failure to complete and electronically submit hazardous material

inventory information for all reportable hazardous materials on site

at or above reportable quantities.

Violation Notes: Returned to compliance on 09/15/2017. Violation Division: Riverside County Department of Env Health

Violation Program: **HMRRP** Violation Source: CERS,

Site ID: 136329

Site Name: Moreno Valley Arco

Violation Date: 07-23-2019

23 CCR 16 2637.1(e) - California Code of Regulations, Title 23, Citation:

Chapter 16, Section(s) 2637.1(e)

Violation Description: Failure to submit a copy of the spill containment test results on the

Spill Container Testing Report Form to the UPA within 30 days after

the test.

Violation Notes: Returned to compliance on 07/30/2019. Please refer to original

inspection for violation details.

Violation Division: Riverside County Department of Env Health

UST Violation Program: Violation Source: CERS,

Site ID: 136329

Site Name: Moreno Valley Arco

Violation Date: 12-12-2019

23 CCR 16 2712(b)(1)(G) - California Code of Regulations, Title 23, Citation:

Chapter 16, Section(s) 2712(b)(1)(G)

Violation Description: Failure to comply with one or more of the following overfill

> prevention equipment requirements: Alert the transfer operator when the tank is 90 percent full by restricting the flow into the tank or triggering an audible and visual alarm; or Restrict delivery of flow to the tank at least 30 minutes before the tank overfills, provided

Direction Distance Elevation

vation Site Database(s) EPA ID Number

ARCO STATION #1807 (Continued)

S100179164

EDR ID Number

the restriction occurs when the tank is filled to no more than 95 percent of capacity; and activate an audible alarm at least five minutes before the tank overfills; or Provide positive shut-off of flow to the tank when the tank is filled to no more than 95 percent of capacity; or Provide positive shut-off of flow to the tank so that none of the fittings located on the top of the tank are exposed to product due to overfilling. Install/retrofit overfill prevention equipment that does not use flow restrictors on vent piping to meet overfill prevention equipment requirements when the overfill prevention equipment is installed, repaired, or replaced on and after October 1, 2018. For USTs installed before October 1, 2018, perform an inspection by October 13, 2018 and every 36 months thereafter. For USTs installed on and after October 1, 2018, perform an inspection at installation and every 36 months thereafter. Inspected within 30 days after a repair to the overfill prevention equipment. Inspected using an applicable manufacturer guidelines, industry codes, engineering standards, or a method approved by a professional engineer. Inspected by a certified UST service technician. Maintain records of overfill prevention equipment inspection for 36 months.

Violation Notes: Returned to compliance on 04/03/2020.
Violation Division: Riverside County Department of Env Health

Violation Program: UST Violation Source: CERS,

Site ID: 136329

Site Name: Moreno Valley Arco

Violation Date: 03-04-2020

Citation: 23 CCR 16 2712(b)(1)(G) - California Code of Regulations, Title 23,

Chapter 16, Section(s) 2712(b)(1)(G)

Violation Description: Failure to comply with one or more of the following overfill

prevention equipment requirements: Alert the transfer operator when the tank is 90 percent full by restricting the flow into the tank or triggering an audible and visual alarm; or Restrict delivery of flow to the tank at least 30 minutes before the tank overfills, provided the restriction occurs when the tank is filled to no more than 95 percent of capacity; and activate an audible alarm at least five minutes before the tank overfills; or Provide positive shut-off of flow to the tank when the tank is filled to no more than 95 percent of capacity; or Provide positive shut-off of flow to the tank so that none of the fittings located on the top of the tank are exposed to product due to overfilling. Install/retrofit overfill prevention equipment that does not use flow restrictors on vent piping to meet overfill prevention equipment requirements when the overfill prevention equipment is installed, repaired, or replaced on and after October 1, 2018, Perform an

inspection by October 13, 2018 and every 36 months thereafter. For USTs installed on and after October 1, 2018, perform an inspection at installation and every 36 months thereafter. Inspected within 30 days after a repair to the overfill prevention equipment. Inspected using an applicable manufacturer guidelines, industry codes, engineering standards, or a method approved by a professional engineer. Inspected by a certified UST service technician. Maintain records of overfill

prevention equipment inspection for 36 months. Returned to compliance on 04/03/2020. Riverside County Department of Env Health

Violation Division: Riversi Violation Program: UST Violation Source: CERS,

Violation Notes:

Direction Distance

Elevation Site Database(s) EPA ID Number

ARCO STATION #1807 (Continued)

S100179164

EDR ID Number

Site ID: 136329

Site Name: Moreno Valley Arco

Violation Date: 05-31-2017

Citation: 23 CCR 16 2665 - California Code of Regulations, Title 23, Chapter 16,

Section(s) 2665

Violation Description: Failure to comply with one or more of the following: Failure to

install or maintain a liquid-tight spill bucket. Have a minimum capacity of five gallons. Have a functional drain valve or other method for the removal of liquid from the spill bucket/spill

container. Be resistant to galvanic corrosion. Returned to compliance on 06/20/2017. Riverside County Department of Env Health

Violation Program: UST Violation Source: CERS,

Evaluation:

Violation Notes:

Violation Division:

Eval General Type: Compliance Evaluation Inspection

Eval Date: 05-31-2017 Violations Found: Yes

Eval Type: Routine done by local agency

Eval Notes: Not reported

Eval Division: Riverside County Department of Env Health

Eval Program: HW Eval Source: CERS,

Eval General Type: Compliance Evaluation Inspection

Eval Date: 06-03-2020 Violations Found: Yes

Eval Type: Routine done by local agency

Eval Notes: Annual Monitoring Certification today. Henderson Environmental on site

for testing. Please Note: 37,46 & 47 Unable to verify passing results

for the spill buckets and line leak detector due to testing in progress. Please submit passing results to this department.

Eval Division: Riverside County Department of Env Health

Eval Program: UST Eval Source: CERS,

Eval General Type: Compliance Evaluation Inspection

Eval Date: 06-03-2020 Violations Found: Yes

Eval Type: Routine done by local agency

Eval Notes: Facility is a gasoline station. Hazardous waste stored on site: spent

contaminated absorbent, used breakaway nozzles, spent filters and UST

test water.

Eval Division: Riverside County Department of Env Health

Eval Program: HW Eval Source: CERS,

Eval General Type: Compliance Evaluation Inspection

Eval Date: 06-04-2015 Violations Found: Yes

Eval Type: Routine done by local agency

Eval Notes: Not reported

Eval Division: Riverside County Department of Env Health

Eval Program: UST Eval Source: CERS,

Direction Distance

Elevation Site Database(s) EPA ID Number

ARCO STATION #1807 (Continued)

S100179164

EDR ID Number

Eval General Type: Other/Unknown Eval Date: 06-30-2014

Violations Found: No

Eval Type: Other, not routine, done by local agency

Eval Notes: Not reported

Eval Division: Riverside County Department of Env Health

Eval Program: HMRRP Eval Source: CERS,

Eval General Type: Compliance Evaluation Inspection

Eval Date: 05-31-2017 Violations Found: Yes

Eval Type: Routine done by local agency

Eval Notes: Not reported

Eval Division: Riverside County Department of Env Health

Eval Program: HMRRP Eval Source: CERS,

Eval General Type: Compliance Evaluation Inspection

Eval Date: 06-02-2016

Violations Found: No

Eval Type: Routine done by local agency

Eval Notes: CMD

Eval Division: Riverside County Department of Env Health

Eval Program: UST Eval Source: CERS,

Eval General Type: Compliance Evaluation Inspection

Eval Date: 06-05-2014

Violations Found: No

Eval Type: Routine done by local agency

Eval Notes: Not reported

Eval Division: Riverside County Department of Env Health

Eval Program: HW Eval Source: CERS,

Eval General Type: Other/Unknown Eval Date: 06-07-2021

Violations Found: No

Eval Type: Other, not routine, done by local agency

Eval Notes: Performed inspection

Eval Division: Riverside County Department of Env Health

Eval Program: UST Eval Source: CERS,

Eval General Type: Compliance Evaluation Inspection

Eval Date: 06-07-2021

Violations Found: Yes

Eval Type: Routine done by local agency

Eval Notes: Delivered report for signature and travel.

Eval Division: Riverside County Department of Env Health

Eval Program: HW Eval Source: CERS,

Eval General Type: Other/Unknown
Eval Date: 07-23-2019
Violations Found: Yes

MAP FINDINGS Map ID

Direction Distance

EDR ID Number Elevation Site Database(s) **EPA ID Number**

ARCO STATION #1807 (Continued)

S100179164

Eval Type: Other, not routine, done by local agency

Eval Notes: Reinspection following original inspection on 6/17/2019. Please refer

to original inspection for violation details. Left inspection fee form

with facility.

Eval Division: Riverside County Department of Env Health

UST Eval Program: Eval Source: CERS,

Eval General Type: Other/Unknown Eval Date: 09-15-2017

Violations Found: No

Eval Type: Other, not routine, done by local agency

Eval Notes: Not reported

Eval Division: Riverside County Department of Env Health

Eval Program: **HMRRP** Eval Source: CERS,

Eval General Type: Other/Unknown Eval Date: 09-15-2017 Violations Found: Yes

Eval Type: Other, not routine, done by local agency

Eval Notes: Follow up inspection

Eval Division: Riverside County Department of Env Health

Eval Program: HW**Eval Source:** CERS,

Eval General Type: Other/Unknown Eval Date: 10-05-2017

Violations Found: No

Eval Type: Other, not routine, done by local agency

Eval Notes: Not reported

Riverside County Department of Env Health **Eval Division:**

Eval Program: **Eval Source:** CERS,

Other/Unknown Eval General Type: 10-05-2017 Eval Date:

Violations Found: No

Other, not routine, done by local agency Eval Type:

Eval Notes: Not reported

Eval Division: Riverside County Department of Env Health

Eval Program: UST Eval Source: CERS,

Other/Unknown Eval General Type: 12-12-2019 Eval Date:

Violations Found: Yes

Eval Type: Other, not routine, done by local agency

Eval Notes: Not reported

Eval Division: Riverside County Department of Env Health

Eval Program: UST Eval Source: CERS,

Eval General Type: Compliance Evaluation Inspection

Eval Date: 05-31-2017 Violations Found: Yes

Eval Type: Routine done by local agency

Direction Distance

Elevation Site Database(s) EPA ID Number

ARCO STATION #1807 (Continued)

S100179164

EDR ID Number

Eval Notes: Not reported

Eval Division: Riverside County Department of Env Health

Eval Program: UST Eval Source: CERS,

Eval General Type: Compliance Evaluation Inspection

Eval Date: 06-05-2014 Violations Found: No

Eval Type: Routine done by local agency

Eval Notes: Not reported

Eval Division: Riverside County Department of Env Health

Eval Program: UST Eval Source: CERS,

Eval General Type: Other/Unknown Eval Date: 06-07-2021

Violations Found: No

Eval Type: Other, not routine, done by local agency

Eval Notes: Performed inspection

Eval Division: Riverside County Department of Env Health

Eval Program: HW Eval Source: CERS,

Eval General Type: Compliance Evaluation Inspection

Eval Date: 06-17-2019

Violations Found: Yes

Eval Type: Routine done by local agency

Eval Notes: Annual Monitoring Certification today. Henderson Environmental on site

to conduct testing.

Eval Division: Riverside County Department of Env Health

Eval Program: UST Eval Source: CERS,

Eval General Type: Other/Unknown
Eval Date: 03-02-2020
Violations Found: Yes

Eval Type: Other, not routine, done by local agency

Eval Notes: Not reported

Eval Division: Riverside County Department of Env Health

Eval Program: UST Eval Source: CERS,

Eval General Type: Compliance Evaluation Inspection

Eval Date: 06-03-2020 Violations Found: Yes

Eval Type: Routine done by local agency

Eval Notes: Facility is a gasoline station. Hazardous materials stored on site:

gasoline and carbon dioxide.

Eval Division: Riverside County Department of Env Health

Eval Program: HMRRP Eval Source: CERS,

Eval General Type: Compliance Evaluation Inspection

Eval Date: 06-04-2018 Violations Found: Yes

Eval Type: Routine done by local agency

Eval Notes: Not reported

Direction Distance

Elevation Site Database(s) EPA ID Number

ARCO STATION #1807 (Continued)

S100179164

EDR ID Number

Eval Division: Riverside County Department of Env Health

Eval Program: UST Eval Source: CERS,

Eval General Type: Compliance Evaluation Inspection

Eval Date: 06-05-2014 Violations Found: Yes

Eval Type: Routine done by local agency

Eval Notes: Not reported

Eval Division: Riverside County Department of Env Health

Eval Program: HMRRP Eval Source: CERS,

Eval General Type: Compliance Evaluation Inspection

Eval Date: 06-07-2021 Violations Found: Yes

Eval Type: Routine done by local agency

Eval Notes: Delivered report for signature and travel.
Eval Division: Riverside County Department of Env Health

Eval Program: UST Eval Source: CERS,

Eval General Type: Other/Unknown
Eval Date: 09-15-2017

Violations Found: Yes

Eval Type: Other, not routine, done by local agency

Eval Notes: Not reported

Eval Division: Riverside County Department of Env Health

Eval Program: UST Eval Source: CERS,

Eval General Type: Other/Unknown
Eval Date: 10-02-2019
Violations Founds

Violations Found: Yes

Eval Type: Other, not routine, done by local agency

Eval Notes: NOV Issued

Eval Division: Riverside County Department of Env Health

Eval Program: UST Eval Source: CERS,

Enforcement Action:

Site ID: 136329

Site Name: Moreno Valley Arco
Site Address: 12428 HEACOCK ST
Site City: MORENO VALLEY

 Site Zip:
 92553

 Enf Action Date:
 06-04-2015

Enf Action Type: Notice of Violation (Unified Program)

Enf Action Description: Notice of Violation Issued by the Inspector at the Time of Inspection

Enf Action Notes: Not reported

Enf Action Division: Riverside County Department of Env Health

Enf Action Program: UST Enf Action Source: CERS,

Site ID: 136329

Site Name: Moreno Valley Arco
Site Address: 12428 HEACOCK ST

MAP FINDINGS Map ID

Direction Distance

EDR ID Number Elevation Site Database(s) **EPA ID Number**

ARCO STATION #1807 (Continued)

S100179164

Site City: MORENO VALLEY

92553 Site Zip: Enf Action Date: 06-05-2014

Enf Action Type: Notice of Violation (Unified Program)

Enf Action Description: Notice of Violation Issued by the Inspector at the Time of Inspection

Enf Action Notes: Not reported

Enf Action Division: Riverside County Department of Env Health

HMRRP Enf Action Program: Enf Action Source: CERS.

Coordinates:

Site ID: 136329

Facility Name: Moreno Valley Arco

Env Int Type Code: **HWG** Program ID: 10326265 Coord Name: Not reported

Ref Point Type Desc: Center of a facility or station.,

Latitude: 33.940180 Longitude: -117.243740

Affiliation:

Affiliation Type Desc: **Environmental Contact** Entity Name: TONY MANSOUR Entity Title: Not reported Affiliation Address: 12428 Heacock St Affiliation City: Moreno Valley

Affiliation State: CA

Affiliation Country: Not reported Affiliation Zip: 92553 Affiliation Phone:

Affiliation Type Desc: Property Owner **Entity Name:** MOHAMMAD KASKAS

Entity Title: Not reported Affiliation Address: 12428 Heacock St Affiliation City: Moreno Valley

Affiliation State: CA

United States Affiliation Country: Affiliation Zip: 92553

(310) 948-2236, Affiliation Phone:

Affiliation Type Desc: **CUPA District**

Entity Name: Riverside Cnty Env Health

Entity Title: Not reported

Affiliation Address: 4065 County Circle Drive, Room 104

Affiliation City: Riverside Affiliation State: CA Not reported Affiliation Country: Affiliation Zip: 92503 Affiliation Phone: (951) 358-5055.

Affiliation Type Desc: Identification Signer MOHAMED ELTOUNSY Entity Name:

Entity Title: **OPERATOR** Affiliation Address: Not reported Affiliation City: Not reported

MAP FINDINGS Map ID

Direction Distance

EDR ID Number Elevation Site Database(s) **EPA ID Number**

ARCO STATION #1807 (Continued)

S100179164

Affiliation State: Not reported Not reported Affiliation Country: Affiliation Zip: Not reported

Affiliation Phone:

UST Permit Applicant Affiliation Type Desc: MOHAMED ELTOUNSY Entity Name:

Entity Title: **OPERATOR** Affiliation Address: Not reported Affiliation City: Not reported Affiliation State: Not reported Affiliation Country: Not reported Not reported Affiliation Zip: Affiliation Phone: (951) 924-6361,

Affiliation Type Desc: **UST Tank Operator Entity Name:** Mohamed Eltounsy Entity Title: Not reported

Affiliation Address: 12428 HEACOCK ST. Affiliation City: MORENO VALLEY

Affiliation State: CA

United States Affiliation Country: Affiliation Zip: 92553

Affiliation Phone: (951) 924-6361,

Affiliation Type Desc: **Document Preparer**

TONY MANSOUR, TM ENV. SVC **Entity Name:**

Entity Title: Not reported Affiliation Address: Not reported Affiliation City: Not reported Affiliation State: Not reported Affiliation Country: Not reported Affiliation Zip: Not reported

Affiliation Phone:

Affiliation Type Desc: Facility Mailing Address

Entity Name: Mailing Address **Entity Title:** Not reported Affiliation Address: 12428 Heacock St Affiliation City: Moreno Valley

Affiliation State: CA

Affiliation Country: Not reported Affiliation Zip: 92553 Affiliation Phone:

Affiliation Type Desc: Operator

Entity Name: Mohamed Eltounsy **Entity Title:** Not reported

Affiliation Address: Not reported Affiliation City: Not reported Affiliation State: Not reported Affiliation Country: Not reported Not reported Affiliation Zip: Affiliation Phone: (951) 531-7991,

Affiliation Type Desc: Parent Corporation Entity Name: Moreno Valley Arco

Direction Distance

Elevation Site Database(s) EPA ID Number

ARCO STATION #1807 (Continued)

S100179164

EDR ID Number

Entity Title: Not reported
Affiliation Address: Not reported
Affiliation City: Not reported
Affiliation State: Not reported
Affiliation Country: Not reported
Affiliation Zip: Not reported

Affiliation Phone: ,

Affiliation Type Desc: UST Property Owner Name Entity Name: MOHAMMAD KASKAS

Entity Title: Not reported

Affiliation Address: 12428 HEACOCK ST.
Affiliation City: MORENO VALLEY

Affiliation State: CA

Affiliation Country: United States Affiliation Zip: 92553

Affiliation Phone: (951) 924-6361,

Affiliation Type Desc: Legal Owner Mohamed Kaskas **Entity Name:** Entity Title: Not reported Affiliation Address: 12428 Heacock St Affiliation City: Moreno Valley Affiliation State: CA Affiliation Country: **United States** Affiliation Zip: 92553 Affiliation Phone: (951) 531-7991,

Affiliation Type Desc: UST Tank Owner Entity Name: MOHAMMAD KASKAS

Entity Title: Not reported

Affiliation Address: 12428 HEACOCK ST.
Affiliation City: MORENO VALLEY

Affiliation State: CA

Affiliation Country: United States
Affiliation Zip: 92553

Affiliation Phone: (951) 924-6361,

HWTS:

Name: MORENO VALLEY ARCO Address: 12428 HEACOCK ST

Address 2: Not reported

City, State, Zip: MORENO VALLEY, CA 92553

EPA ID: CAL000340649
Inactive Date: Not reported
Create Date: 02/18/2009
Last Act Date: Not reported
Mailing Name: Not reported
Mailing Address: 12428 HEACOCK ST

Mailing Address 2: Not reported

Mailing City,State,Zip: MORENO VALLEY, CA 92553
Owner Name: MORENO VALLEY INVESTMENT

Owner Address: 12428 HEACOCK ST

Owner Address 2: Not reported

Owner City, State, Zip: MORENO VALLEY, CA 92553
Contact Name: MOHAMED ELTOUNSEY

Direction Distance

Elevation Site Database(s) EPA ID Number

ARCO STATION #1807 (Continued)

S100179164

S118756735

N/A

ENVIROSTOR

SCH

EDR ID Number

Contact Address: 12428 HEACOCK ST

Contact Address 2: Not reported

City, State, Zip: MORENO VALLEY, CA 92553

Facility Status: Active
Facility Type: PERMANENT
Category: STATE
Latitude: 33.940105
Longitude: -117.243752

NAICS:

EPA ID: CAL000340649

Create Date: 2009-02-18 09:59:27.703

NAICS Code: 44719

NAICS Description: Other Gasoline Stations Issued EPA ID Date: 2009-02-18 09:59:27.64300

Inactive Date: Not reported

Facility Name: MORENO VALLEY ARCO Facility Address: 12428 HEACOCK ST

Facility Address 2: Not reported
Facility City: MORENO VALLEY
Facility County: Not reported

Facility State: CA Facility Zip: 92553

88 TOWNGATE ELEMENTARY SCHOOL SW ELSWORTH STREET/DRACAEA AVENUE

MORENO VALLEY, CA 92553

1/2-1 0.681 mi. 3598 ft.

Relative: ENVIROSTOR:

 Lower
 Name:
 TOWNGATE ELEMENTARY SCHOOL

 Actual:
 Address:
 ELSWORTH STREET/DRACAEA AVENUE

1572 ft. City,State,Zip: MORENO VALLEY, CA 92553

Facility ID: 33650012

Status: No Action Required

Status Date: 09/20/2002 Site Code: 404379

Site Type: School Investigation

Site Type Detailed: School
Acres: 8
NPL: NO
Regulatory Agencies: SMBRP
Lead Agency: SMBRP
Program Manager: Not reported
Supervisor: Shahir Haddad

Division Branch: Southern California Schools & Brownfields Outreach

Assembly: 61 Senate: 31

Special Program: Not reported

Restricted Use: NO

Site Mgmt Req: NONE SPECIFIED Funding: School District 1.1 School

APN: NONE SPECIFIED

Past Use: NONE

Direction Distance

Elevation Site Database(s) EPA ID Number

TOWNGATE ELEMENTARY SCHOOL (Continued)

S118756735

EDR ID Number

Potential COC: NONE SPECIFIED No Contaminants found

Confirmed COC: NONE SPECIFIED

Potential Description: NMA

Alias Name: MORENO VALLEY USD-TOWNGATE ELEM SCHOOL

Alias Type: Alternate Name

Alias Name: TOWNGATE ELEMENTARY SCHOOL

Alias Type: Alternate Name

Alias Name: 404379

Alias Type: Project Code (Site Code)

Alias Name: 33650012

Alias Type: Envirostor ID Number

Completed Info:

Completed Area Name: PROJECT WIDE Completed Sub Area Name: Not reported

Completed Document Type: Cost Recovery Closeout Memo

Completed Date: 11/25/2002 Comments: Not reported

Completed Area Name: PROJECT WIDE
Completed Sub Area Name: Not reported
Completed Document Type: Phase 1
Completed Date: 09/20/2002
Comments: Not reported

Future Area Name: Not reported Future Sub Area Name: Not reported Not reported Future Document Type: Future Due Date: Not reported Schedule Area Name: Not reported Not reported Schedule Sub Area Name: Schedule Document Type: Not reported Schedule Due Date: Not reported Schedule Revised Date: Not reported

SCH:

Name: TOWNGATE ELEMENTARY SCHOOL
Address: ELSWORTH STREET/DRACAEA AVENUE

City, State, Zip: MORENO VALLEY, CA 92553

Facility ID: 33650012

Site Type: School Investigation

Site Type Detail: School

Site Mgmt. Req.: NONE SPECIFIED

Acres: 8
National Priorities List: NO

Cleanup Oversight Agencies: SMBRP Lead Agency: SMBRP Lead Agency Description: DTSC -

Lead Agency Description: DTSC - Site Cleanup Program

Project Manager: Not reported Supervisor: Shahir Haddad

Division Branch: Southern California Schools & Brownfields Outreach

 Site Code:
 404379

 Assembly:
 61

 Senate:
 31

Special Program Status: Not reported
Status: No Action Required

MAP FINDINGS Map ID

Direction Distance

EDR ID Number Elevation Site Database(s) **EPA ID Number**

TOWNGATE ELEMENTARY SCHOOL (Continued)

S118756735

Status Date: 09/20/2002 Restricted Use: NO

Funding: School District Latitude: 33.9283 Longitude: -117.2698 APN:

NONE SPECIFIED

Past Use: NONE

Potential COC: NONE SPECIFIED, No Contaminants found

Confirmed COC: NONE SPECIFIED

Potential Description: **NMA**

MORENO VALLEY USD-TOWNGATE ELEM SCHOOL Alias Name:

Alias Type: Alternate Name

TOWNGATE ELEMENTARY SCHOOL Alias Name:

Alias Type: Alternate Name Alias Name: 404379

Alias Type: Project Code (Site Code)

Alias Name: 33650012

Envirostor ID Number Alias Type:

Completed Info:

PROJECT WIDE Completed Area Name: Completed Sub Area Name: Not reported

Completed Document Type: Cost Recovery Closeout Memo

Completed Date: 11/25/2002 Comments: Not reported

Completed Area Name: **PROJECT WIDE** Completed Sub Area Name: Not reported Completed Document Type: Phase 1 Completed Date: 09/20/2002 Comments: Not reported

Future Area Name: Not reported Future Sub Area Name: Not reported Future Document Type: Not reported Not reported Future Due Date: Not reported Schedule Area Name: Schedule Sub Area Name: Not reported Schedule Document Type: Not reported Schedule Due Date: Not reported Schedule Revised Date: Not reported

SUNNYMEAD MIDDLE SCHOOL EXPANSION

89 SE 23996 EUCALYPTUS AVENUE

1/2-1 **MORENO VALLEY, CA 92553** 0.853 mi.

4502 ft.

Relative: Lower **ENVIROSTOR:**

SUNNYMEAD MIDDLE SCHOOL EXPANSION Name: Actual:

23996 EUCALYPTUS AVENUE Address: 1618 ft. MORENO VALLEY, CA 92553 City,State,Zip:

Facility ID: 60000827 Status: No Further Action Status Date: 06/16/2008 Site Code: 404777

School Investigation Site Type:

S105671051

N/A

ENVIROSTOR

SCH

CHMIRS

HAZNET

CERS HWTS

Direction Distance

Distance Elevation Site EDR ID Number

EDR ID Number

EPA ID Number

SUNNYMEAD MIDDLE SCHOOL EXPANSION (Continued)

S105671051

Site Type Detailed: School
Acres: 0.26
NPL: NO
Regulatory Agencies: SMBRP
Lead Agency: SMBRP
Program Manager: Not reported
Supervisor: Shahir Haddad

Division Branch: Southern California Schools & Brownfields Outreach

Assembly: 61 Senate: 31

Special Program: Not reported

Restricted Use: NO

Site Mgmt Req: NONE SPECIFIED Funding: School District Latitude: 33.93298 Longitude: -117.2444

APN: NONE SPECIFIED

Past Use: AGRICULTURAL - ORCHARD, RESIDENTIAL AREA
Potential COC: Arsenic Chlordane DDD DDE DDT Endrin Lead Toxaphene

Confirmed COC: 30001-NO 30004-NO 30023-NO 30013-NO 30006-NO 30007-NO 30008-NO

30010-NO

Potential Description: SOIL
Alias Name: 404777

Alias Type: Project Code (Site Code)
Alias Name: 60000827

Alias Type: Envirostor ID Number

Completed Info:

Completed Area Name: PROJECT WIDE Completed Sub Area Name: Not reported

Completed Document Type: Environmental Oversight Agreement

Completed Date: 03/04/2008

Comments: Rec'd signed Agreement from Sharon. O/V to District.

Completed Area Name: PROJECT WIDE Completed Sub Area Name: Not reported

Completed Document Type: Cost Recovery Closeout Memo

Completed Date: 06/27/2008 Comments: Not reported

Completed Area Name: PROJECT WIDE Completed Sub Area Name: Not reported

Completed Document Type: Preliminary Endangerment Assessment Workplan

Completed Date: 03/20/2008

Comments: DTSC concurred with the proposed sampling approach.

Completed Area Name: PROJECT WIDE Completed Sub Area Name: Not reported

Completed Document Type: Preliminary Endangerment Assessment Report

Completed Date: 06/16/2008 Comments: Not reported

Future Area Name: Not reported Future Sub Area Name: Not reported Future Document Type: Not reported Future Due Date: Not reported Schedule Area Name: Not reported Schedule Sub Area Name: Not reported

Direction Distance

Elevation Site Database(s) EPA ID Number

SUNNYMEAD MIDDLE SCHOOL EXPANSION (Continued)

S105671051

EDR ID Number

Schedule Document Type: Not reported Schedule Due Date: Not reported Schedule Revised Date: Not reported

SCH:

Name: SUNNYMEAD MIDDLE SCHOOL EXPANSION

Address: 23996 EUCALYPTUS AVENUE
City,State,Zip: MORENO VALLEY, CA 92553

Facility ID: 60000827

Site Type: School Investigation

Site Type Detail: School

Site Mgmt. Req.: NONE SPECIFIED

Acres: 0.26
National Priorities List: NO
Cleanup Oversight Agencies: SMBRP
Lead Agency: SMBRP

Lead Agency Description: DTSC - Site Cleanup Program

Project Manager: Not reported Supervisor: Shahir Haddad

Division Branch: Southern California Schools & Brownfields Outreach

 Site Code:
 404777

 Assembly:
 61

 Senate:
 31

Special Program Status: Not reported
Status: No Further Action
Status Date: 06/16/2008

Restricted Use: NO

Funding: School District Latitude: 33.93298 Longitude: -117.2444

APN: NONE SPECIFIED

Past Use: AGRICULTURAL - ORCHARD, RESIDENTIAL AREA

Potential COC: Arsenic, Chlordane, DDD, DDE, DDT, Endrin, Lead, Toxaphene Confirmed COC: 30001-NO, 30004-NO, 30023-NO, 30013-NO, 30006-NO, 30007-NO,

30008-NO, 30010-NO

Potential Description: SOIL Alias Name: 404777

Alias Type: Project Code (Site Code)

Alias Name: 60000827

Alias Type: Envirostor ID Number

Completed Info:

Completed Area Name: PROJECT WIDE Completed Sub Area Name: Not reported

Completed Document Type: Environmental Oversight Agreement

Completed Date: 03/04/2008

Comments: Rec'd signed Agreement from Sharon. O/V to District.

Completed Area Name: PROJECT WIDE Completed Sub Area Name: Not reported

Completed Document Type: Cost Recovery Closeout Memo

Completed Date: 06/27/2008
Comments: Not reported

Completed Area Name: PROJECT WIDE Completed Sub Area Name: Not reported

Distance

Elevation Site Database(s) EPA ID Number

SUNNYMEAD MIDDLE SCHOOL EXPANSION (Continued)

S105671051

EDR ID Number

Completed Document Type: Preliminary Endangerment Assessment Workplan

Completed Date: 03/20/2008

Comments: DTSC concurred with the proposed sampling approach.

Completed Area Name: PROJECT WIDE Completed Sub Area Name: Not reported

Completed Document Type: Preliminary Endangerment Assessment Report

Completed Date: 06/16/2008
Comments: Not reported

Future Area Name: Not reported Future Sub Area Name: Not reported Future Document Type: Not reported Future Due Date: Not reported Schedule Area Name: Not reported Schedule Sub Area Name: Not reported Not reported Schedule Document Type: Schedule Due Date: Not reported Schedule Revised Date: Not reported

CHMIRS:

Name: Not reported Address: 23996 EUCALYPTUS AVE

City,State,Zip: MORENO VALLEY, CA 92553

OES Incident Number: 12-2208 OES notification: 04/13/2012 OES Date: Not reported **OES Time:** Not reported **Date Completed:** Not reported Property Use: Not reported Not reported Agency Id Number: Agency Incident Number: Not reported Time Notified: Not reported Time Completed: Not reported Surrounding Area: Not reported **Estimated Temperature:** Not reported Property Management: Not reported More Than Two Substances Involved?: Not reported Resp Agncy Personel # Of Decontaminated: Not reported Responding Agency Personel # Of Injuries: Not reported Responding Agency Personel # Of Fatalities: Not reported Others Number Of Decontaminated: Not reported Others Number Of Injuries: Not reported Others Number Of Fatalities: Not reported Vehicle Make/year: Not reported Vehicle License Number: Not reported Vehicle State: Not reported Vehicle Id Number: Not reported CA DOT PUC/ICC Number: Not reported Company Name: Not reported Reporting Officer Name/ID: Not reported Report Date: Not reported

Waterway Involved: No

Facility Telephone:

Waterway: Not reported Spill Site: School Cleanup By: Fire Dept.

Not reported

Direction Distance

Elevation Site Database(s) EPA ID Number

SUNNYMEAD MIDDLE SCHOOL EXPANSION (Continued)

S105671051

EDR ID Number

Containment: Not reported What Happened: Not reported Type: Not reported Measure: Oz.

 Measure:
 Oz.

 Other:
 Not reported

 Date/Time:
 1035

 Year:
 2012

Agency: Riverside Co FD Incident Date: 4/13/2012

Admin Agency: Riverside County Environmental Health

Amount: Not reported Contained: Yes Site Type: Not reported

Site Type: Not reported E Date: Not reported Substance: Muriatic Acid

Quantity Released: 6
Unknown: Not reported

Substance #2: Not reported Substance #3: Not reported Evacuations: Not reported Number of Injuries: Not reported Number of Fatalities: Not reported Not reported #1 Pipeline: #2 Pipeline: Not reported #3 Pipeline: Not reported Not reported #1 Vessel >= 300 Tons: #2 Vessel >= 300 Tons: Not reported #3 Vessel >= 300 Tons: Not reported Evacs: Not reported Injuries: Not reported Not reported Fatals: Comments: Not reported

Description: Homemade plastic muriatic acid bomb exploded at a

middle school near a classroom. This occurred during school hours but no children were near the

explosion.

Name: Not reported Address: 23996 EUCALYPTUS

City,State,Zip: MORENO VALLEY, CA

OES Incident Number: 1-6182 OES notification: 10/26/2001 OES Date: Not reported OES Time: Not reported Date Completed: Not reported Property Use: Not reported Agency Id Number: Not reported Agency Incident Number: Not reported Time Notified: Not reported Time Completed: Not reported Not reported Surrounding Area: **Estimated Temperature:** Not reported **Property Management:** Not reported More Than Two Substances Involved?: Not reported Resp Agncy Personel # Of Decontaminated: Not reported Responding Agency Personel # Of Injuries: Not reported Responding Agency Personel # Of Fatalities: Not reported

Direction Distance

EDR ID Number Elevation Site Database(s) **EPA ID Number**

SUNNYMEAD MIDDLE SCHOOL EXPANSION (Continued)

S105671051

Others Number Of Decontaminated: Not reported Others Number Of Injuries: Not reported Others Number Of Fatalities: Not reported Vehicle Make/year: Not reported Vehicle License Number: Not reported Not reported Vehicle State: Not reported Vehicle Id Number: CA DOT PUC/ICC Number: Not reported Company Name: Not reported Reporting Officer Name/ID: Not reported Report Date: Not reported Facility Telephone: Not reported Waterway Involved: No

Waterway: Not reported Spill Site: Not reported Cleanup By: Co. Health Containment: Not reported What Happened: Not reported Type: Not reported Measure: Not reported Other: Not reported Date/Time: Not reported 2001

Year:

Agency: Riverside Co Fire Dept. Incident Date: 10/26/200112:00:00 AM

Riverside County Environmental Health Admin Agency:

Amount: Not reported Contained: Yes Site Type: School E Date: Not reported

Substance: Unknown grey powder

Ounces: 16 Unknown: 0.000000 Substance #2: Not reported Not reported Substance #3:

Evacuations: 0 0 Number of Injuries: Number of Fatalities: Not reported #1 Pipeline:

#2 Pipeline: Not reported #3 Pipeline: Not reported #1 Vessel >= 300 Tons: Not reported #2 Vessel >= 300 Tons: Not reported #3 Vessel >= 300 Tons: Not reported Evacs: Not reported Injuries: Not reported Fatals: Not reported Comments: Not reported

Description: Per caller, an employee of a school located the

substance in the parking lot of a school.

HAZNET:

MVUSD-SUNNYMEAD MS Name: Address: 23996 EUCALYPTUS AVE

Address 2: Not reported

City,State,Zip: MORENO VALLEY, CA 925535509

NANCY ANDERSON Contact:

Direction Distance

Elevation Site Database(s) EPA ID Number

SUNNYMEAD MIDDLE SCHOOL EXPANSION (Continued)

S105671051

EDR ID Number

Telephone: 9515717520 Mailing Name: Not reported

Mailing Address: 25634 ALESSANDRO BLVD

Year: 2013

 Gepaid:
 CAL000330435

 TSD EPA ID:
 CAD028409019

CA Waste Code: 123 - Unspecified alkaline solution

Disposal Method: H141 - Storage, Bulking, And/Or Transfer Off Site--No

Treatment/Reovery (H010-H129) Or (H131-H135)

Tons: 0.15

Year: 2013

 Gepaid:
 CAL000330435

 TSD EPA ID:
 CAD008252405

CA Waste Code: 331 - Off-specification, aged or surplus organics

Disposal Method: H061 - Fuel Blending Prior To Energy Recovery At Another Site

Tons: 0.1

Additional Info:

Year: 2013

Gen EPA ID: CAL000330435

Shipment Date: 20130730

Creation Date: 9/27/2013 22:15:06

 Receipt Date:
 20130805

 Manifest ID:
 011873043JJK

 Trans EPA ID:
 CAD981429673

Trans Name: PHOTO WASTE RECYCLING CO INC

Trans 2 EPA ID: Not reported
Trans 2 Name: Not reported
TSDF EPA ID: CAD028409019

Trans Name: CROSBY & OVERTON INC

TSDF Alt EPA ID: Not reported TSDF Alt Name: Not reported

Waste Code Description: 123 - Unspecified alkaline solution

RCRA Code: D002

Meth Code: H141 - Storage, Bulking, And/Or Transfer Off Site--No

Treatment/Reovery (H010-H129) Or (H131-H135)

Quantity Tons:0.15Waste Quantity:300Quantity Unit:P

Additional Code 1: Not reported Additional Code 2: Not reported Additional Code 3: Not reported Additional Code 4: Not reported Additional Code 5: Not reported Not reported

 Shipment Date:
 20130730

 Creation Date:
 2/12/2014 22:15:06

 Receipt Date:
 20130808

 Manifest ID:
 009592648JJK

 Trans EPA ID:
 CAD981429673

Trans Name: PHOTO WASTE RECYCLING CO INC

Trans 2 EPA ID: Not reported Trans 2 Name: Not reported

Direction Distance

EDR ID Number Elevation Site Database(s) **EPA ID Number**

SUNNYMEAD MIDDLE SCHOOL EXPANSION (Continued)

S105671051

TSDF EPA ID: CAD008252405

PACIFIC RESOURCE RECOVERY SERVICES Trans Name:

TSDF Alt EPA ID: Not reported TSDF Alt Name: Not reported

331 - Off-specification, aged, or surplus organics Waste Code Description:

Not reported RCRA Code:

Meth Code: H061 - Fuel Blending Prior To Energy Recovery At Another Site

Quantity Tons: 0.1 Waste Quantity: 200 Quantity Unit:

Additional Code 1: Not reported Additional Code 2: Not reported Additional Code 3: Not reported Additional Code 4: Not reported Additional Code 5: Not reported

CERS:

Name: SUNNYMEAD MIDDLE SCH Address: 23996 EUCALYPTUS AVENUE MORENO VALLEY, CA 92553 City,State,Zip:

Site ID: 343612 CERS ID: 60000827

CERS Description: School Investigation

Affiliation:

Affiliation Type Desc: Supervisor SHAHIR HADDAD **Entity Name: Entity Title:** Not reported Affiliation Address: Not reported Affiliation City: Not reported Affiliation State: Not reported Affiliation Country: Not reported Affiliation Zip: Not reported

Affiliation Phone:

HWTS:

Name: MVUSD-SUNNYMEAD MS 23996 EUCALYPTUS AVE Address:

Address 2: Not reported

City,State,Zip: MORENO VALLEY, CA 92553

EPA ID: CAL000330435 Inactive Date: 06/30/2014 Create Date: 03/07/2008 Last Act Date: Not reported Mailing Name: Not reported

25634 ALESSANDRO BLVD Mailing Address:

Mailing Address 2: Not reported

Mailing City, State, Zip: MORENO VALLEY, CA 92553

Owner Name: MORENO VALLEY UNIFIED SCHOOL DISTRI

Owner Address: 25634 ALESSANDRO BLVD

Owner Address 2: Not reported

Owner City, State, Zip: MORENO VALLEY, CA 92553

Contact Name: NANCY ANDERSON Contact Address: 25634 ALESSANDRO BLVD

Contact Address 2: Not reported

MORENO VALLEY, CA 92553 City, State, Zip:

Direction Distance

Distance Elevation Site EDR ID Number Database(s) EPA ID Number

SUNNYMEAD MIDDLE SCHOOL EXPANSION (Continued)

S105671051

U000034689

Facility Status: Inactive
Facility Type: PERMANENT
Category: STATE
Latitude: 33.931791
Longitude: -117.243802

NAICS:

EPA ID: CAL000330435

Create Date: 2008-03-07 09:16:03.683

NAICS Code: 61111

NAICS Description: Elementary and Secondary Schools

 Issued EPA ID Date:
 2008-03-07 09:16:03.49700

 Inactive Date:
 2014-06-30 00:00:00

 Facility Name:
 MVUSD-SUNNYMEAD MS

 Facility Address:
 23996 EUCALYPTUS AVE

Facility Address 2: Not reported Facility City: MORENO VALLEY

Facility County: Not reported Facility State: CA

Facility Zip: 925535509

90 RIVERSIDE INTERNATIONAL RACWAY LUST

SW 22255 EUCALYPTUS Cortese N/A
1/2-1 MORENO VALLEY, CA 90062 HIST CORTESE
0.952 mi

0.862 mi. Notify 65 4550 ft. CERS

Relative: LUST:
Lower Name: RIVERSIDE INTERNATIONAL RACEWAY UNOCAL #7811

Actual:Address:22255 EUCALYPTUS AVE1563 ft.City,State,Zip:MORENO VALLEY, CA 92388Lead Agency:RIVERSIDE COUNTY LOP

Case Type: LUST Cleanup Site

Geo Track: http://geotracker.waterboards.ca.gov/profile_report.asp?global_id=T0606500153

 Global Id:
 T0606500153

 Latitude:
 33.9293316807139

 Longitude:
 -117.277333480396

 Status:
 Completed - Case Closed

 Status Date:
 12/22/1999

 Case Worker:
 SCB

 RB Case Number:
 083301318T

Local Agency: RIVERSIDE COUNTY LOP File Location: Local Agency Warehouse

Local Case Number: 89806

Potential Media Affect: Aquifer used for drinking water supply

Potential Contaminants of Concern: Gasoline Site History: Not reported

LUST:

Global Id: T0606500153

Contact Type: Local Agency Caseworker
Contact Name: SHARON BOLTINGHOUSE
Organization Name: RIVERSIDE COUNTY LOP
Address: 3880 LEMON ST SUITE 200

City: RIVERSIDE
Email: sbolting@rivco.org
Phone Number: 9519558980

Direction Distance

EDR ID Number Elevation Site Database(s) **EPA ID Number**

RIVERSIDE INTERNATIONAL RACWAY (Continued)

U000034689

Global Id: T0606500153

Contact Type: Regional Board Caseworker

Contact Name: MIGUEL OVIEDO

Organization Name: SANTA ANA RWQCB (REGION 8) Address: 3737 Main Street, Suite 500

RIVERSIDE City:

Email: miguel.oviedo@waterboards.ca.gov

Phone Number: 9517823238

LUST:

Global Id: T0606500153 Action Type: Other Date: 08/25/1989 Action: Leak Discovery

Global Id: T0606500153 Action Type: **ENFORCEMENT** Date: 12/22/1999

Action: Closure/No Further Action Letter - #Riv Co Closure

Global Id: T0606500153 Action Type: Other Date: 09/05/1989 Action: Leak Reported

Global Id: T0606500153 **ENFORCEMENT** Action Type: Date: 12/21/1999

File review - #RCDEH Upload Site File 8/19/2010 Action:

Global Id: T0606500153 Action Type: Other 08/25/1989 Date: Action: Leak Stopped

LUST:

Global Id: T0606500153

Open - Case Begin Date Status:

08/25/1989 Status Date:

Global Id: T0606500153

Status: Open - Site Assessment

09/13/1989 Status Date:

Global Id: T0606500153 Status: Open - Remediation

08/29/1990 Status Date:

Global Id: T0606500153 Status: Open - Remediation

Status Date: 11/29/1990

Global Id: T0606500153

Status: Completed - Case Closed

Status Date: 12/22/1999

Direction Distance

EDR ID Number Elevation Site Database(s) **EPA ID Number**

RIVERSIDE INTERNATIONAL RACWAY (Continued)

U000034689

RIVERSIDE CO. LUST:

RIVERSIDE INTERNATIONAL RACEWY Name:

22255 EUCALYPTUS AVE Address: City,State,Zip: MORENO VALLEY, CA

Region: **RIVERSIDE** Facility ID: 89806

Employee: Boltinghous-LOP

Site Closed: Yes

Case Type: Drinking Water Aquifer affected Facility Status: closed/action completed

An Aquifer used for Drinking Water supply has been contaminated. Casetype Decode:

Fstatus Decode: Closed/Action completed

CORTESE:

RIVERSIDE INTERNATIONAL RACEWAY UNOCAL #7811 Name:

Address: 22255 EUCALYPTUS AVE MORENO VALLEY, CA 92388 City,State,Zip:

Region: CORTESE Envirostor Id: Not reported T0606500153 Global ID:

LUST CLEANUP SITE Site/Facility Type:

Cleanup Status: **COMPLETED - CASE CLOSED**

Status Date: Not reported Not reported Site Code: Latitude: Not reported Longitude: Not reported Owner: Not reported Enf Type: Not reported Swat R: Not reported Flag: active Order No: Not reported Waste Discharge System No: Not reported Effective Date: Not reported Region 2: Not reported WID Id: Not reported Solid Waste Id No: Not reported Waste Management Uit Name: Not reported File Name: Active Open

HIST CORTESE:

edr_fname: UNOCAL #7811/RIVERSIDE IN

edr_fadd1: 22255

MORENO VALLEY, CA 92388 City,State,Zip:

Region: CORTESE Facility County Code: 33 Reg By: **LTNKA** 083301318T Reg Id:

NOTIFY 65:

RIVERSIDE INTERNATIONAL RACWAY Name:

22255 EUCALYPTUS Address: City,State,Zip: MORENO VALLEY, CA 90062

Date Reported: Not reported Staff Initials: Not reported Board File Number: Not reported

Direction Distance

EDR ID Number Elevation Site Database(s) **EPA ID Number**

RIVERSIDE INTERNATIONAL RACWAY (Continued)

U000034689

Facility Type: Not reported Discharge Date: Not reported Not reported Issue Date: Incident Description: Not reported Global ID: Not reported Status: Not reported

CERS:

Name: RIVERSIDE INTERNATIONAL RACEWAY UNOCAL #7811

Address: 22255 EUCALYPTUS AVE City, State, Zip: MORENO VALLEY, CA 92388

230172 Site ID: CERS ID: T0606500153

CERS Description: Leaking Underground Storage Tank Cleanup Site

Affiliation:

Regional Board Caseworker Affiliation Type Desc:

MIGUEL OVIEDO - SANTA ANA RWQCB (REGION 8) **Entity Name:**

Entity Title: Not reported

Affiliation Address: 3737 Main Street, Suite 500

Affiliation City: **RIVERSIDE** Affiliation State: CA Affiliation Country: Not reported

Affiliation Zip: Not reported 9517823238, Affiliation Phone:

Affiliation Type Desc: Local Agency Caseworker

Entity Name: SHARON BOLTINGHOUSE - RIVERSIDE COUNTY LOP

Entity Title: Not reported

Affiliation Address: 3880 LEMON ST SUITE 200

Affiliation City: **RIVERSIDE**

Affiliation State: CA

Affiliation Country: Not reported Affiliation Zip: Not reported 9519558980, Affiliation Phone:

91 PACIFIC WEST MAINTENANCE

24318 HEMLOCK AVE

East **MORENO VALLEY, CA 92557** 1/2-1

0.916 mi. 4835 ft.

Relative: **ENVIROSTOR:**

Lower THE FESTIVAL IN MORENO VALLEY Name:

Address: 24318 HEMLOCK AVENUE Actual: City,State,Zip: MORENO VALLEY, CA 92557 1642 ft.

> Facility ID: 60002747

Status: Inactive - Action Required

Status Date: 04/18/2019 Site Code: 401860

Site Type: Voluntary Cleanup Site Type Detailed: Voluntary Cleanup

Acres: 3.88 NPL: NO Regulatory Agencies: **SMBRP SMBRP** Lead Agency: Program Manager: Rafat Abbasi S113018040

N/A

ENVIROSTOR

VCP

HAZNET

HWTS

Direction Distance

Elevation Site Database(s) EPA ID Number

PACIFIC WEST MAINTENANCE (Continued)

S113018040

EDR ID Number

Supervisor: Shahir Haddad

Division Branch: Southern California Schools & Brownfields Outreach

Assembly: 61 Senate: 31

Special Program: Voluntary Cleanup Program

Restricted Use: NO

Site Mgmt Req: NONE SPECIFIED Responsible Party

 Latitude:
 33.94273

 Longitude:
 -117.2395

 APN:
 481-090-022

 Past Use:
 DRY CLEANING

Potential COC: Tetrachloroethylene (PCE

Confirmed COC: 30022-NO
Potential Description: IA, SOIL, SV
Alias Name: 481-090-022
Alias Type: APN
Alias Name: 401860

Alias Type: Project Code (Site Code)

Alias Name: 60002747

Alias Type: Envirostor ID Number

Completed Info:

Completed Area Name: PROJECT WIDE Completed Sub Area Name: Not reported

Completed Document Type: Site Characterization Report

Completed Date: 04/18/2019
Comments: Not reported

Completed Area Name: PROJECT WIDE Completed Sub Area Name: Not reported

Completed Document Type: Standard Voluntary Agreement

Completed Date: 12/07/2018 Comments: done

Completed Area Name: PROJECT WIDE Completed Sub Area Name: Not reported

Completed Document Type: Preliminary Endangerment Assessment Report

Completed Date: 01/14/2019

Comments: Requires SSI (one round of soil vapor smapling

Completed Area Name: PROJECT WIDE Completed Sub Area Name: Not reported

Completed Document Type: Site Characterization Workplan

Completed Date: 03/07/2019 Comments: completed

Future Area Name: Not reported Future Sub Area Name: Not reported Not reported Future Document Type: Future Due Date: Not reported Schedule Area Name: Not reported Schedule Sub Area Name: Not reported Schedule Document Type: Not reported Not reported Schedule Due Date: Schedule Revised Date: Not reported

Direction Distance

Elevation Site Database(s) EPA ID Number

PACIFIC WEST MAINTENANCE (Continued)

S113018040

EDR ID Number

VCP:

Name: THE FESTIVAL IN MORENO VALLEY

Address: 24318 HEMLOCK AVENUE City, State, Zip: MORENO VALLEY, CA 92557

Facility ID: 60002747
Site Type: Voluntary Cleanup
Site Type Detail: Voluntary Cleanup
Site Mgmt. Req.: NONE SPECIFIED

Acres: 3.88
National Priorities List: NO
Cleanup Oversight Agencies: SMBRP
Lead Agency: SMBRP

Lead Agency Description: DTSC - Site Cleanup Program

Project Manager: Rafat Abbasi Supervisor: Shahir Haddad

Division Branch: Southern California Schools & Brownfields Outreach

 Site Code:
 401860

 Assembly:
 61

 Senate:
 31

Special Programs Code: Voluntary Cleanup Program Status: Voluntary Cleanup Program Inactive - Action Required

Status Date: 04/18/2019 Restricted Use: NO

Funding: Responsible Party
Lat/Long: 33.94273 / -117.2395

APN: 481-090-022 Past Use: DRY CLEANING

Potential COC: 30022
Confirmed COC: 30022-NO
Potential Description: IA, SOIL, SV
Alias Name: 481-090-022
Alias Type: APN
Alias Name: 401860

Alias Type: Project Code (Site Code)

Alias Name: 60002747

Alias Type: Envirostor ID Number

Completed Info:

Completed Area Name: PROJECT WIDE Completed Sub Area Name: Not reported

Completed Document Type: Site Characterization Report

Completed Date: 04/18/2019
Comments: Not reported

Completed Area Name: PROJECT WIDE Completed Sub Area Name: Not reported

Completed Document Type: Standard Voluntary Agreement

Completed Date: 12/07/2018 Comments: done

Completed Area Name: PROJECT WIDE Completed Sub Area Name: Not reported

Completed Document Type: Preliminary Endangerment Assessment Report

Completed Date: 01/14/2019

Comments: Requires SSI (one round of soil vapor smapling

Completed Area Name: PROJECT WIDE

Direction Distance

Elevation Site Database(s) EPA ID Number

PACIFIC WEST MAINTENANCE (Continued)

S113018040

EDR ID Number

Completed Sub Area Name: Not reported

Completed Document Type: Site Characterization Workplan

Completed Date: 03/07/2019 Comments: completed

Future Area Name: Not reported Not reported Future Sub Area Name: Future Document Type: Not reported Future Due Date: Not reported Schedule Area Name: Not reported Not reported Schedule Sub Area Name: Not reported Schedule Document Type: Schedule Due Date: Not reported Schedule Revised Date: Not reported

HAZNET:

Name: PACIFIC WEST MAINTENANCE

Address: 24318 HEMLOCK AVE

Address 2: Not reported

City, State, Zip: MORENO VALLEY, CA 925577222

Contact: JERRI KNIP
Telephone: 9512455500
Mailing Name: Not reported

Mailing Address: 520 CRANE ST STE A

Year: 2015

 Gepaid:
 CAC002819568

 TSD EPA ID:
 CAD099452708

CA Waste Code: 221 - Waste oil and mixed oil

Disposal Method: H039 - Other Recovery Of Reclamation For Reuse Including Acid

Regeneration, Organics Recovery Ect

Tons: 0.038

Additional Info:

Year: 2015

Gen EPA ID: CAC002819568

Shipment Date: 20150709

Creation Date: 10/12/2015 22:15:20

 Receipt Date:
 20150730

 Manifest ID:
 002736835GBF

 Trans EPA ID:
 CAL000224539

Trans Name: FRS ENVIRONMENTAL INC

Trans 2 EPA ID: Not reported
Trans 2 Name: Not reported
TSDF EPA ID: CAD099452708

Trans Name: INDUSTRIAL SERVICE OIL CO INC

TSDF Alt EPA ID: Not reported TSDF Alt Name: Not reported

Waste Code Description: 221 - Waste oil and mixed oil

RCRA Code: Not reported

Meth Code: H039 - Other Recovery Of Reclamation For Reuse Including Acid

Regeneration, Organics Recovery Ect

Quantity Tons: 0.038 Waste Quantity: 10

Direction Distance

Elevation Site Database(s) EPA ID Number

PACIFIC WEST MAINTENANCE (Continued)

S113018040

EDR ID Number

Quantity Unit: G

Additional Code 1: Not reported
Additional Code 2: Not reported
Additional Code 3: Not reported
Additional Code 4: Not reported
Additional Code 5: Not reported

HWTS:

Name: PACIFIC WEST MAINTENANCE

Address: 24318 HEMLOCK AVE

Address 2: Not reported

City, State, Zip: MORENO VALLEY, CA 92557

EPA ID: CAC002819568
Inactive Date: 09/23/2015
Create Date: 06/24/2015
Last Act Date: Not reported
Mailing Name: Not reported

Mailing Address: 520 CRANE ST STE A

Mailing Address 2: Not reported

Mailing City, State, Zip: LAKE ELSINORE, CA 925302777

Owner Name: KODASH, INC

Owner Address: 1072 BRISTOL ST STE 100

Owner Address 2: Not reported

Owner City, State, Zip: COSTA MESA, CA 926268652

Contact Name: JERRI KNIP

Contact Address: 520 CRANE ST STE A

Contact Address 2: Not reported

City, State, Zip: LAKE ELSINORE, CA 925302777

Facility Status:
Inactive
Facility Type:
Category:
STATE
Latitude:
Jay 141603
Longitude:
-117.238249

NAICS:

EPA ID: CAC002819568

Create Date: 2015-06-24 13:43:03.630

NAICS Code: 99999

NAICS Description:
Issued EPA ID Date:
Inactive Date:
Facility Name:

Not Otherwise Specified
2015-06-24 13:43:03.63300
2015-09-23 13:43:03.63000
PACIFIC WEST MAINTENANCE

Facility Address: 24318 HEMLOCK AVE

Facility Address 2: Not reported
Facility City: MORENO VALLEY
Facility County: Not reported

Facility State: CA

Facility Zip: 925577222

Direction Distance

Elevation Site Database(s) EPA ID Number

92 ELEMENTARY SCHOOL NO. 26 ENVIROSTOR S118756833
SE HEACOCK STREET/ATWOOD AVENUE SCH N/A

1/2-1 MORENO VALLEY, CA 92553

0.973 mi. 5138 ft.

Relative: ENVIROSTOR:

Lower Name: ELEMENTARY SCHOOL NO. 26

Actual:Address:HEACOCK STREET/ATWOOD AVENUE1610 ft.City,State,Zip:MORENO VALLEY, CA 92553

Facility ID: 36880002

Status: No Action Required

Status Date: 10/08/2004 Site Code: 404568

Site Type: School Investigation

Site Type Detailed: School
Acres: 10.5
NPL: NO
Regulatory Agencies: DTSC
Lead Agency: DTSC
Program Manager: Amit Pathak
Supervisor: Shahir Haddad

Division Branch: Southern California Schools & Brownfields Outreach

Assembly: 61 Senate: 31

Special Program: Not reported

Restricted Use: NO

Site Mgmt Req: NONE SPECIFIED Funding: School District Latitude: 33.9289 Longitude: -117.2424

APN: NONE SPECIFIED
Past Use: RESIDENTIAL AREA

Potential COC: NONE SPECIFIED No Contaminants found

Confirmed COC: NONE SPECIFIED

Potential Description: NMA

Alias Name: MORENO VALLEY USD-PRPSD ELEM SCHOOL # 26

Alias Type: Alternate Name

Alias Name: 404568

Alias Type: Project Code (Site Code)

Alias Name: 36880002

Alias Type: Envirostor ID Number

Completed Info:

Completed Area Name: PROJECT WIDE
Completed Sub Area Name: Not reported
Completed Document Type: Phase 1
Completed Date: 10/08/2004
Comments: Not reported

Completed Area Name: PROJECT WIDE Completed Sub Area Name: Not reported

Completed Document Type: Cost Recovery Closeout Memo

Completed Date: 12/10/2004 Comments: Not reported

Future Area Name: Not reported Future Sub Area Name: Not reported Future Document Type: Not reported Future Due Date: Not reported

EDR ID Number

Direction Distance

Elevation Site Database(s) EPA ID Number

ELEMENTARY SCHOOL NO. 26 (Continued)

S118756833

EDR ID Number

Schedule Area Name: Not reported Schedule Sub Area Name: Not reported Schedule Document Type: Not reported Schedule Due Date: Not reported Schedule Revised Date: Not reported

SCH:

Name: ELEMENTARY SCHOOL NO. 26
Address: HEACOCK STREET/ATWOOD AVENUE

City, State, Zip: MORENO VALLEY, CA 92553

Facility ID: 36880002
Site Type: School Investigation

Site Type Detail: School

Site Mgmt. Req.: NONE SPECIFIED

Acres: 10.5
National Priorities List: NO
Cleanup Oversight Agencies: DTSC
Lead Agency: DTSC
Lead Agency Description: * DTSC
Project Manager: * DTSC
Amit Pathak
Supervisor: Shahir Haddad

Division Branch: Southern California Schools & Brownfields Outreach

 Site Code:
 404568

 Assembly:
 61

 Senate:
 31

Special Program Status: Not reported
Status: No Action Required

Status Date: 10/08/2004

Restricted Use: NO

Funding: School District
Latitude: 33.9289
Longitude: -117.2424

APN: NONE SPECIFIED
Past Use: RESIDENTIAL AREA

Potential COC: NONE SPECIFIED, No Contaminants found

Confirmed COC: NONE SPECIFIED

Potential Description: NMA

Alias Name: MORENO VALLEY USD-PRPSD ELEM SCHOOL # 26

Alias Type: Alternate Name
Alias Name: 404568

Alias Type: Project Code (Site Code)

Alias Name: 36880002

Alias Type: Envirostor ID Number

Completed Info:

Completed Area Name: PROJECT WIDE
Completed Sub Area Name: Not reported
Completed Document Type: Phase 1
Completed Date: 10/08/2004
Comments: Not reported

Completed Area Name: PROJECT WIDE Completed Sub Area Name: Not reported

Completed Document Type: Cost Recovery Closeout Memo

Completed Date: 12/10/2004
Comments: Not reported

Map ID MAP FINDINGS Direction

Distance Elevation Site

Database(s)

EDR ID Number EPA ID Number

ELEMENTARY SCHOOL NO. 26 (Continued)

S118756833

Not reported Future Area Name: Not reported Future Sub Area Name: Future Document Type: Not reported Future Due Date: Not reported Schedule Area Name: Not reported Not reported Schedule Sub Area Name: Schedule Document Type: Not reported Schedule Due Date: Not reported Schedule Revised Date: Not reported Count: 5 records. ORPHAN SUMMARY

City	EDR ID	Site Name	Site Address	Zip	Database(s)
MORENO VALLEY	S108985918	U.S. AIR FORCE - MARCH AFB (FORMER	N/A GRAHAM		CPS-SLIC
MORENO VALLEY	S107539188		LEGACY HOTEL 24630 SUNNYMEAD B	92553	CDL
MORENO VALLEY	S107531360		23120 SUNNYMEAD BLVD, TRAVEL I	92553	CDL
NILAND	1002850076	CHOCOLATE MOUNTAIN AERIAL GUNNERY	3 MILES EAST OF THE TOWN OF NI	92557	SEMS-ARCHIVE
RIVERSIDE	S114688929	SHELL SUNNYMEAD RANCH	23573 SUNNYMEAD RANCH P		RGA LUST

To maintain currency of the following federal and state databases, EDR contacts the appropriate governmental agency on a monthly or quarterly basis, as required.

Number of Days to Update: Provides confirmation that EDR is reporting records that have been updated within 90 days from the date the government agency made the information available to the public.

STANDARD ENVIRONMENTAL RECORDS

Lists of Federal NPL (Superfund) sites

NPL: National Priority List

National Priorities List (Superfund). The NPL is a subset of CERCLIS and identifies over 1,200 sites for priority cleanup under the Superfund Program. NPL sites may encompass relatively large areas. As such, EDR provides polygon coverage for over 1,000 NPL site boundaries produced by EPA's Environmental Photographic Interpretation Center (EPIC) and regional EPA offices.

Date of Government Version: 01/25/2022 Source: EPA
Date Data Arrived at EDR: 02/03/2022 Telephone: N/A

Number of Days to Update: 19 Next Scheduled EDR Contact: 07/11/2022
Data Release Frequency: Quarterly

NPL Site Boundaries

Sources

EPA's Environmental Photographic Interpretation Center (EPIC)

Telephone: 202-564-7333

EPA Region 1 EPA Region 6

Telephone 617-918-1143 Telephone: 214-655-6659

EPA Region 3 EPA Region 7

Telephone 215-814-5418 Telephone: 913-551-7247

EPA Region 4 EPA Region 8

Telephone 404-562-8033 Telephone: 303-312-6774

EPA Region 5 EPA Region 9

Telephone 312-886-6686 Telephone: 415-947-4246

EPA Region 10

Telephone 206-553-8665

Proposed NPL: Proposed National Priority List Sites

A site that has been proposed for listing on the National Priorities List through the issuance of a proposed rule in the Federal Register. EPA then accepts public comments on the site, responds to the comments, and places on the NPL those sites that continue to meet the requirements for listing.

Date of Government Version: 01/25/2022 Source: EPA
Date Data Arrived at EDR: 02/03/2022 Telephone: N/A

Next Scheduled EDR Contact: 07/11/2022
Data Release Frequency: Quarterly

NPL LIENS: Federal Superfund Liens

Federal Superfund Liens. Under the authority granted the USEPA by CERCLA of 1980, the USEPA has the authority to file liens against real property in order to recover remedial action expenditures or when the property owner received notification of potential liability. USEPA compiles a listing of filed notices of Superfund Liens.

Date of Government Version: 10/15/1991 Date Data Arrived at EDR: 02/02/1994 Date Made Active in Reports: 03/30/1994

Number of Days to Update: 56

Source: EPA

Telephone: 202-564-4267 Last EDR Contact: 08/15/2011

Next Scheduled EDR Contact: 11/28/2011 Data Release Frequency: No Update Planned

Lists of Federal Delisted NPL sites

Delisted NPL: National Priority List Deletions

The National Oil and Hazardous Substances Pollution Contingency Plan (NCP) establishes the criteria that the EPA uses to delete sites from the NPL. In accordance with 40 CFR 300.425.(e), sites may be deleted from the NPL where no further response is appropriate.

Source: EPA

Date of Government Version: 01/25/2022 Date Data Arrived at EDR: 02/03/2022 Date Made Active in Reports: 02/22/2022

Number of Days to Update: 19

Telephone: N/A Last EDR Contact: 05/05/2022

Next Scheduled EDR Contact: 07/11/2022

Data Release Frequency: Quarterly

Lists of Federal sites subject to CERCLA removals and CERCLA orders

FEDERAL FACILITY: Federal Facility Site Information listing

A listing of National Priority List (NPL) and Base Realignment and Closure (BRAC) sites found in the Comprehensive Environmental Response, Compensation and Liability Information System (CERCLIS) Database where EPA Federal Facilities Restoration and Reuse Office is involved in cleanup activities.

Date of Government Version: 05/25/2021 Date Data Arrived at EDR: 06/24/2021 Date Made Active in Reports: 09/20/2021

Number of Days to Update: 88

Source: Environmental Protection Agency Telephone: 703-603-8704

Last EDR Contact: 04/01/2022

Next Scheduled EDR Contact: 07/11/2022 Data Release Frequency: Varies

SEMS: Superfund Enterprise Management System

SEMS (Superfund Enterprise Management System) tracks hazardous waste sites, potentially hazardous waste sites, and remedial activities performed in support of EPA's Superfund Program across the United States. The list was formerly know as CERCLIS, renamed to SEMS by the EPA in 2015. The list contains data on potentially hazardous waste sites that have been reported to the USEPA by states, municipalities, private companies and private persons, pursuant to Section 103 of the Comprehensive Environmental Response, Compensation, and Liability Act (CERCLA). This dataset also contains sites which are either proposed to or on the National Priorities List (NPL) and the sites which are in the screening and assessment phase for possible inclusion on the NPL.

Date of Government Version: 01/25/2022 Date Data Arrived at EDR: 02/03/2022 Date Made Active in Reports: 02/22/2022

Number of Days to Update: 19

Source: EPA

Telephone: 800-424-9346 Last EDR Contact: 05/05/2022

Next Scheduled EDR Contact: 07/25/2022 Data Release Frequency: Quarterly

Lists of Federal CERCLA sites with NFRAP

SEMS-ARCHIVE: Superfund Enterprise Management System Archive

SEMS-ARCHIVE (Superfund Enterprise Management System Archive) tracks sites that have no further interest under the Federal Superfund Program based on available information. The list was formerly known as the CERCLIS-NFRAP, renamed to SEMS ARCHIVE by the EPA in 2015. EPA may perform a minimal level of assessment work at a site while it is archived if site conditions change and/or new information becomes available. Archived sites have been removed and archived from the inventory of SEMS sites. Archived status indicates that, to the best of EPA's knowledge, assessment at a site has been completed and that EPA has determined no further steps will be taken to list the site on the National Priorities List (NPL), unless information indicates this decision was not appropriate or other considerations require a recommendation for listing at a later time. The decision does not necessarily mean that there is no hazard associated with a given site; it only means that based upon available information, the location is not judged to be potential NPL site.

Date of Government Version: 01/25/2022 Date Data Arrived at EDR: 02/03/2022 Date Made Active in Reports: 02/22/2022

Number of Days to Update: 19

Source: EPA

Telephone: 800-424-9346 Last EDR Contact: 05/05/2022

Next Scheduled EDR Contact: 07/25/2022 Data Release Frequency: Quarterly

Lists of Federal RCRA facilities undergoing Corrective Action

CORRACTS: Corrective Action Report

CORRACTS identifies hazardous waste handlers with RCRA corrective action activity.

Date of Government Version: 02/28/2022 Date Data Arrived at EDR: 03/02/2022 Date Made Active in Reports: 03/17/2022

Number of Days to Update: 15

Source: EPA

Telephone: 800-424-9346 Last EDR Contact: 04/06/2022

Next Scheduled EDR Contact: 07/04/2022 Data Release Frequency: Quarterly

Lists of Federal RCRA TSD facilities

RCRA-TSDF: RCRA - Treatment, Storage and Disposal

RCRAInfo is EPA's comprehensive information system, providing access to data supporting the Resource Conservation and Recovery Act (RCRA) of 1976 and the Hazardous and Solid Waste Amendments (HSWA) of 1984. The database includes selective information on sites which generate, transport, store, treat and/or dispose of hazardous waste as defined by the Resource Conservation and Recovery Act (RCRA). Transporters are individuals or entities that move hazardous waste from the generator offsite to a facility that can recycle, treat, store, or dispose of the waste. TSDFs treat, store, or dispose of the waste.

Date of Government Version: 02/28/2022 Date Data Arrived at EDR: 03/02/2022 Date Made Active in Reports: 03/17/2022

Number of Days to Update: 15

Source: Environmental Protection Agency

Telephone: (415) 495-8895 Last EDR Contact: 04/06/2022

Next Scheduled EDR Contact: 07/04/2022 Data Release Frequency: Quarterly

Lists of Federal RCRA generators

RCRA-LQG: RCRA - Large Quantity Generators

RCRAInfo is EPA's comprehensive information system, providing access to data supporting the Resource Conservation and Recovery Act (RCRA) of 1976 and the Hazardous and Solid Waste Amendments (HSWA) of 1984. The database includes selective information on sites which generate, transport, store, treat and/or dispose of hazardous waste as defined by the Resource Conservation and Recovery Act (RCRA). Large quantity generators (LQGs) generate over 1,000 kilograms (kg) of hazardous waste, or over 1 kg of acutely hazardous waste per month.

Date of Government Version: 02/28/2022 Date Data Arrived at EDR: 03/02/2022 Date Made Active in Reports: 03/17/2022

Number of Days to Update: 15

Source: Environmental Protection Agency

Telephone: (415) 495-8895 Last EDR Contact: 04/06/2022

Next Scheduled EDR Contact: 07/04/2022 Data Release Frequency: Quarterly

RCRA-SQG: RCRA - Small Quantity Generators

RCRAInfo is EPA's comprehensive information system, providing access to data supporting the Resource Conservation and Recovery Act (RCRA) of 1976 and the Hazardous and Solid Waste Amendments (HSWA) of 1984. The database includes selective information on sites which generate, transport, store, treat and/or dispose of hazardous waste as defined by the Resource Conservation and Recovery Act (RCRA). Small quantity generators (SQGs) generate between 100 kg and 1,000 kg of hazardous waste per month.

Date of Government Version: 02/28/2022 Date Data Arrived at EDR: 03/02/2022 Date Made Active in Reports: 03/17/2022

Number of Days to Update: 15

Source: Environmental Protection Agency

Telephone: (415) 495-8895 Last EDR Contact: 04/06/2022

Next Scheduled EDR Contact: 07/04/2022 Data Release Frequency: Quarterly

RCRA-VSQG: RCRA - Very Small Quantity Generators (Formerly Conditionally Exempt Small Quantity Generators)
RCRAInfo is EPA's comprehensive information system, providing access to data supporting the Resource Conservation
and Recovery Act (RCRA) of 1976 and the Hazardous and Solid Waste Amendments (HSWA) of 1984. The database
includes selective information on sites which generate, transport, store, treat and/or dispose of hazardous waste
as defined by the Resource Conservation and Recovery Act (RCRA). Very small quantity generators (VSQGs) generate
less than 100 kg of hazardous waste, or less than 1 kg of acutely hazardous waste per month.

Date of Government Version: 02/28/2022 Date Data Arrived at EDR: 03/02/2022 Date Made Active in Reports: 03/17/2022

Number of Days to Update: 15

Source: Environmental Protection Agency

Telephone: (415) 495-8895 Last EDR Contact: 04/06/2022

Next Scheduled EDR Contact: 07/04/2022 Data Release Frequency: Quarterly

Federal institutional controls / engineering controls registries

LUCIS: Land Use Control Information System

LUCIS contains records of land use control information pertaining to the former Navy Base Realignment and Closure properties.

Date of Government Version: 02/08/2022 Date Data Arrived at EDR: 02/11/2022 Date Made Active in Reports: 05/10/2022

Number of Days to Update: 88

Source: Department of the Navy Telephone: 843-820-7326 Last EDR Contact: 05/05/2022

Next Scheduled EDR Contact: 08/22/2022 Data Release Frequency: Varies

US ENG CONTROLS: Engineering Controls Sites List

A listing of sites with engineering controls in place. Engineering controls include various forms of caps, building foundations, liners, and treatment methods to create pathway elimination for regulated substances to enter environmental media or effect human health.

Date of Government Version: 02/21/2022 Date Data Arrived at EDR: 02/23/2022 Date Made Active in Reports: 05/24/2022

Number of Days to Update: 90

Source: Environmental Protection Agency

Telephone: 703-603-0695 Last EDR Contact: 05/24/2022

Next Scheduled EDR Contact: 09/05/2022 Data Release Frequency: Varies

US INST CONTROLS: Institutional Controls Sites List

A listing of sites with institutional controls in place. Institutional controls include administrative measures, such as groundwater use restrictions, construction restrictions, property use restrictions, and post remediation care requirements intended to prevent exposure to contaminants remaining on site. Deed restrictions are generally required as part of the institutional controls.

Date of Government Version: 02/21/2022 Date Data Arrived at EDR: 02/23/2022 Date Made Active in Reports: 05/24/2022

Number of Days to Update: 90

Source: Environmental Protection Agency

Telephone: 703-603-0695 Last EDR Contact: 05/04/2022

Next Scheduled EDR Contact: 09/05/2022

Data Release Frequency: Varies

Federal ERNS list

ERNS: Emergency Response Notification System

Emergency Response Notification System. ERNS records and stores information on reported releases of oil and hazardous substances.

Date of Government Version: 12/31/2021 Date Data Arrived at EDR: 03/01/2022 Date Made Active in Reports: 03/10/2022

Number of Days to Update: 9

Source: National Response Center, United States Coast Guard

Telephone: 202-267-2180 Last EDR Contact: 03/22/2022

Next Scheduled EDR Contact: 07/04/2022 Data Release Frequency: Quarterly

Lists of state- and tribal (Superfund) equivalent sites

RESPONSE: State Response Sites

Identifies confirmed release sites where DTSC is involved in remediation, either in a lead or oversight capacity.

These confirmed release sites are generally high-priority and high potential risk.

Date of Government Version: 01/24/2022 Date Data Arrived at EDR: 01/25/2022 Date Made Active in Reports: 04/13/2022

Number of Days to Update: 78

Source: Department of Toxic Substances Control

Telephone: 916-323-3400 Last EDR Contact: 04/26/2022

Next Scheduled EDR Contact: 08/08/2022 Data Release Frequency: Quarterly

Lists of state- and tribal hazardous waste facilities

ENVIROSTOR: EnviroStor Database

The Department of Toxic Substances Control's (DTSC's) Site Mitigation and Brownfields Reuse Program's (SMBRP's) EnviroStor database identifes sites that have known contamination or sites for which there may be reasons to investigate further. The database includes the following site types: Federal Superfund sites (National Priorities List (NPL)); State Response, including Military Facilities and State Superfund; Voluntary Cleanup; and School sites. EnviroStor provides similar information to the information that was available in CalSites, and provides additional site information, including, but not limited to, identification of formerly-contaminated properties that have been released for reuse, properties where environmental deed restrictions have been recorded to prevent inappropriate land uses, and risk characterization information that is used to assess potential impacts to public health and the environment at contaminated sites.

Date of Government Version: 01/24/2022 Date Data Arrived at EDR: 01/25/2022 Date Made Active in Reports: 04/13/2022

Number of Days to Update: 78

Source: Department of Toxic Substances Control

Telephone: 916-323-3400 Last EDR Contact: 04/26/2022

Next Scheduled EDR Contact: 08/08/2022 Data Release Frequency: Quarterly

Lists of state and tribal landfills and solid waste disposal facilities

SWF/LF (SWIS): Solid Waste Information System

Active, Closed and Inactive Landfills. SWF/LF records typically contain an inventory of solid waste disposal facilities or landfills. These may be active or i nactive facilities or open dumps that failed to meet RCRA Section 4004 criteria for solid waste landfills or disposal sites.

Date of Government Version: 02/07/2022 Date Data Arrived at EDR: 02/08/2022 Date Made Active in Reports: 05/05/2022

Number of Days to Update: 86

Source: Department of Resources Recycling and Recovery

Telephone: 916-341-6320 Last EDR Contact: 05/09/2022

Next Scheduled EDR Contact: 08/22/2022 Data Release Frequency: Quarterly

Lists of state and tribal leaking storage tanks

LUST REG 4: Underground Storage Tank Leak List

Los Angeles, Ventura counties. For more current information, please refer to the State Water Resources Control Board's LUST database.

Date of Government Version: 09/07/2004 Date Data Arrived at EDR: 09/07/2004 Date Made Active in Reports: 10/12/2004

Number of Days to Update: 35

Source: California Regional Water Quality Control Board Los Angeles Region (4)

Telephone: 213-576-6710 Last EDR Contact: 09/06/2011

Next Scheduled EDR Contact: 12/19/2011 Data Release Frequency: No Update Planned

LUST REG 7: Leaking Underground Storage Tank Case Listing

Leaking Underground Storage Tank locations. Imperial, Riverside, San Diego, Santa Barbara counties.

Date of Government Version: 02/26/2004 Date Data Arrived at EDR: 02/26/2004 Date Made Active in Reports: 03/24/2004

Number of Days to Update: 27

Source: California Regional Water Quality Control Board Colorado River Basin Region (7)

Telephone: 760-776-8943 Last EDR Contact: 08/01/2011

Next Scheduled EDR Contact: 11/14/2011
Data Release Frequency: No Update Planned

LUST REG 8: Leaking Underground Storage Tanks

California Regional Water Quality Control Board Santa Ana Region (8). For more current information, please refer to the State Water Resources Control Board's LUST database.

Date of Government Version: 02/14/2005 Date Data Arrived at EDR: 02/15/2005 Date Made Active in Reports: 03/28/2005

Number of Days to Update: 41

Source: California Regional Water Quality Control Board Santa Ana Region (8)

Telephone: 909-782-4496 Last EDR Contact: 08/15/2011

Next Scheduled EDR Contact: 11/28/2011 Data Release Frequency: No Update Planned

LUST REG 2: Fuel Leak List

Leaking Underground Storage Tank locations. Alameda, Contra Costa, Marin, Napa, San Francisco, San Mateo, Santa Clara, Solano, Sonoma counties.

Date of Government Version: 09/30/2004 Date Data Arrived at EDR: 10/20/2004 Date Made Active in Reports: 11/19/2004

Number of Days to Update: 30

Source: California Regional Water Quality Control Board San Francisco Bay Region (2)

Telephone: 510-622-2433 Last EDR Contact: 09/19/2011

Next Scheduled EDR Contact: 01/02/2012 Data Release Frequency: No Update Planned

LUST REG 1: Active Toxic Site Investigation

Del Norte, Humboldt, Lake, Mendocino, Modoc, Siskiyou, Sonoma, Trinity counties. For more current information, please refer to the State Water Resources Control Board's LUST database.

Date of Government Version: 02/01/2001
Date Data Arrived at EDR: 02/28/2001
Date Made Active in Reports: 03/29/2001

Number of Days to Update: 29

Source: California Regional Water Quality Control Board North Coast (1)

Telephone: 707-570-3769 Last EDR Contact: 08/01/2011

Next Scheduled EDR Contact: 11/14/2011 Data Release Frequency: No Update Planned

LUST REG 9: Leaking Underground Storage Tank Report

Orange, Riverside, San Diego counties. For more current information, please refer to the State Water Resources Control Board's LUST database.

Date of Government Version: 03/01/2001 Date Data Arrived at EDR: 04/23/2001 Date Made Active in Reports: 05/21/2001

Number of Days to Update: 28

Source: California Regional Water Quality Control Board San Diego Region (9)

Telephone: 858-637-5595 Last EDR Contact: 09/26/2011

Next Scheduled EDR Contact: 01/09/2012 Data Release Frequency: No Update Planned

LUST REG 6V: Leaking Underground Storage Tank Case Listing

Leaking Underground Storage Tank locations. Inyo, Kern, Los Angeles, Mono, San Bernardino counties.

Date of Government Version: 06/07/2005 Date Data Arrived at EDR: 06/07/2005 Date Made Active in Reports: 06/29/2005

Number of Days to Update: 22

Source: California Regional Water Quality Control Board Victorville Branch Office (6)

Telephone: 760-241-7365 Last EDR Contact: 09/12/2011

Next Scheduled EDR Contact: 12/26/2011 Data Release Frequency: No Update Planned

LUST: Leaking Underground Fuel Tank Report (GEOTRACKER)

Leaking Underground Storage Tank (LUST) Sites included in GeoTracker. GeoTracker is the Water Boards data management system for sites that impact, or have the potential to impact, water quality in California, with emphasis on groundwater.

Date of Government Version: 05/23/2022 Date Data Arrived at EDR: 05/23/2022 Date Made Active in Reports: 05/24/2022

Number of Days to Update: 1

Source: State Water Resources Control Board

Telephone: see region list Last EDR Contact: 05/23/2022

Next Scheduled EDR Contact: 06/20/2022 Data Release Frequency: Quarterly

LUST REG 3: Leaking Underground Storage Tank Database

Leaking Underground Storage Tank locations. Monterey, San Benito, San Luis Obispo, Santa Barbara, Santa Cruz counties.

Date of Government Version: 05/19/2003 Date Data Arrived at EDR: 05/19/2003 Date Made Active in Reports: 06/02/2003

Number of Days to Update: 14

Source: California Regional Water Quality Control Board Central Coast Region (3)

Telephone: 805-542-4786 Last EDR Contact: 07/18/2011

Next Scheduled EDR Contact: 10/31/2011 Data Release Frequency: No Update Planned

LUST REG 6L: Leaking Underground Storage Tank Case Listing

For more current information, please refer to the State Water Resources Control Board's LUST database.

Date of Government Version: 09/09/2003 Date Data Arrived at EDR: 09/10/2003 Date Made Active in Reports: 10/07/2003

Number of Days to Update: 27

Source: California Regional Water Quality Control Board Lahontan Region (6)

Telephone: 530-542-5572 Last EDR Contact: 09/12/2011

Next Scheduled EDR Contact: 12/26/2011 Data Release Frequency: No Update Planned

LUST REG 5: Leaking Underground Storage Tank Database

Leaking Underground Storage Tank locations. Alameda, Alpine, Amador, Butte, Colusa, Contra Costa, Calveras, El Dorado, Fresno, Glenn, Kern, Kings, Lake, Lassen, Madera, Mariposa, Merced, Modoc, Napa, Nevada, Placer, Plumas, Sacramento, San Joaquin, Shasta, Solano, Stanislaus, Sutter, Tehama, Tulare, Tuolumne, Yolo, Yuba counties.

Date of Government Version: 07/01/2008 Date Data Arrived at EDR: 07/22/2008 Date Made Active in Reports: 07/31/2008

Number of Days to Update: 9

Source: California Regional Water Quality Control Board Central Valley Region (5)

Telephone: 916-464-4834 Last EDR Contact: 07/01/2011

Next Scheduled EDR Contact: 10/17/2011 Data Release Frequency: No Update Planned

INDIAN LUST R4: Leaking Underground Storage Tanks on Indian Land LUSTs on Indian land in Florida, Mississippi and North Carolina.

Date of Government Version: 05/28/2021 Date Data Arrived at EDR: 06/22/2021 Date Made Active in Reports: 09/20/2021

Number of Days to Update: 90

Source: EPA Region 4 Telephone: 404-562-8677 Last EDR Contact: 04/21/2022

Next Scheduled EDR Contact: 08/01/2022 Data Release Frequency: Varies

INDIAN LUST R10: Leaking Underground Storage Tanks on Indian Land LUSTs on Indian land in Alaska, Idaho, Oregon and Washington.

Date of Government Version: 10/12/2021 Date Data Arrived at EDR: 11/15/2021 Date Made Active in Reports: 02/08/2022

Number of Days to Update: 85

Source: EPA Region 10 Telephone: 206-553-2857 Last EDR Contact: 04/21/2022

Next Scheduled EDR Contact: 08/01/2022 Data Release Frequency: Varies

INDIAN LUST R6: Leaking Underground Storage Tanks on Indian Land

LUSTs on Indian land in New Mexico and Oklahoma.

Date of Government Version: 10/12/2021 Date Data Arrived at EDR: 11/15/2021 Date Made Active in Reports: 02/08/2022

Number of Days to Update: 85

Source: EPA Region 6 Telephone: 214-665-6597 Last EDR Contact: 04/21/2022

Next Scheduled EDR Contact: 08/01/2022 Data Release Frequency: Varies

INDIAN LUST R5: Leaking Underground Storage Tanks on Indian Land

Leaking underground storage tanks located on Indian Land in Michigan, Minnesota and Wisconsin.

Date of Government Version: 10/12/2021 Date Data Arrived at EDR: 11/15/2021 Date Made Active in Reports: 02/08/2022

Number of Days to Update: 85

Source: EPA, Region 5 Telephone: 312-886-7439 Last EDR Contact: 04/21/2022

Next Scheduled EDR Contact: 08/01/2022 Data Release Frequency: Varies

INDIAN LUST R9: Leaking Underground Storage Tanks on Indian Land LUSTs on Indian land in Arizona, California, New Mexico and Nevada

Date of Government Version: 10/12/2021 Date Data Arrived at EDR: 11/15/2021 Date Made Active in Reports: 02/08/2022

Number of Days to Update: 85

Source: Environmental Protection Agency

Telephone: 415-972-3372 Last EDR Contact: 04/21/2022

Next Scheduled EDR Contact: 08/01/2022 Data Release Frequency: Varies

INDIAN LUST R8: Leaking Underground Storage Tanks on Indian Land

LUSTs on Indian land in Colorado, Montana, North Dakota, South Dakota, Utah and Wyoming.

Date of Government Version: 10/12/2021 Date Data Arrived at EDR: 11/15/2021 Date Made Active in Reports: 02/08/2022

Number of Days to Update: 85

Source: EPA Region 8 Telephone: 303-312-6271 Last EDR Contact: 04/21/2022

Next Scheduled EDR Contact: 08/01/2022 Data Release Frequency: Varies

INDIAN LUST R7: Leaking Underground Storage Tanks on Indian Land LUSTs on Indian land in Iowa, Kansas, and Nebraska

Date of Government Version: 10/12/2021 Date Data Arrived at EDR: 11/15/2021 Date Made Active in Reports: 02/08/2022

Number of Days to Update: 85

Source: EPA Region 7 Telephone: 913-551-7003 Last EDR Contact: 04/21/2022

Next Scheduled EDR Contact: 08/01/2022 Data Release Frequency: Varies

INDIAN LUST R1: Leaking Underground Storage Tanks on Indian Land
A listing of leaking underground storage tank locations on Indian Land.

Date of Government Version: 04/28/2021 Date Data Arrived at EDR: 06/11/2021 Date Made Active in Reports: 09/07/2021

Number of Days to Update: 88

Source: EPA Region 1 Telephone: 617-918-1313 Last EDR Contact: 04/21/2022

Next Scheduled EDR Contact: 08/01/2022

Data Release Frequency: Varies

CPS-SLIC: Statewide SLIC Cases (GEOTRACKER)

Cleanup Program Sites (CPS; also known as Site Cleanups [SC] and formerly known as Spills, Leaks, Investigations, and Cleanups [SLIC] sites) included in GeoTracker. GeoTracker is the Water Boards data management system for sites that impact, or have the potential to impact, water quality in California, with emphasis on groundwater.

Date of Government Version: 05/23/2022 Date Data Arrived at EDR: 05/23/2022 Date Made Active in Reports: 05/24/2022

Number of Days to Update: 1

Source: State Water Resources Control Board

Telephone: 866-480-1028 Last EDR Contact: 05/23/2022

Next Scheduled EDR Contact: 06/20/2022 Data Release Frequency: Varies

SLIC REG 1: Active Toxic Site Investigations

The SLIC (Spills, Leaks, Investigations and Cleanup) program is designed to protect and restore water quality

from spills, leaks, and similar discharges.

Date of Government Version: 04/03/2003 Date Data Arrived at EDR: 04/07/2003 Date Made Active in Reports: 04/25/2003

Number of Days to Update: 18

Source: California Regional Water Quality Control Board, North Coast Region (1)

Telephone: 707-576-2220 Last EDR Contact: 08/01/2011

Next Scheduled EDR Contact: 11/14/2011 Data Release Frequency: No Update Planned

SLIC REG 2: Spills, Leaks, Investigation & Cleanup Cost Recovery Listing

The SLIC (Spills, Leaks, Investigations and Cleanup) program is designed to protect and restore water quality

from spills, leaks, and similar discharges.

Date of Government Version: 09/30/2004 Date Data Arrived at EDR: 10/20/2004 Date Made Active in Reports: 11/19/2004

Number of Days to Update: 30

Source: Regional Water Quality Control Board San Francisco Bay Region (2)

Telephone: 510-286-0457 Last EDR Contact: 09/19/2011

Next Scheduled EDR Contact: 01/02/2012 Data Release Frequency: No Update Planned

SLIC REG 3: Spills, Leaks, Investigation & Cleanup Cost Recovery Listing

The SLIC (Spills, Leaks, Investigations and Cleanup) program is designed to protect and restore water quality

from spills, leaks, and similar discharges.

Date of Government Version: 05/18/2006 Date Data Arrived at EDR: 05/18/2006 Date Made Active in Reports: 06/15/2006

Number of Days to Update: 28

Source: California Regional Water Quality Control Board Central Coast Region (3)

Telephone: 805-549-3147 Last EDR Contact: 07/18/2011

Next Scheduled EDR Contact: 10/31/2011 Data Release Frequency: No Update Planned

SLIC REG 4: Spills, Leaks, Investigation & Cleanup Cost Recovery Listing

The SLIC (Spills, Leaks, Investigations and Cleanup) program is designed to protect and restore water quality

from spills, leaks, and similar discharges.

Date of Government Version: 11/17/2004 Date Data Arrived at EDR: 11/18/2004 Date Made Active in Reports: 01/04/2005

Number of Days to Update: 47

Source: Region Water Quality Control Board Los Angeles Region (4)

Telephone: 213-576-6600 Last EDR Contact: 07/01/2011

Next Scheduled EDR Contact: 10/17/2011
Data Release Frequency: No Update Planned

SLIC REG 5: Spills, Leaks, Investigation & Cleanup Cost Recovery Listing

The SLIC (Spills, Leaks, Investigations and Cleanup) program is designed to protect and restore water quality

from spills, leaks, and similar discharges.

Date of Government Version: 04/01/2005 Date Data Arrived at EDR: 04/05/2005 Date Made Active in Reports: 04/21/2005

Number of Days to Update: 16

Source: Regional Water Quality Control Board Central Valley Region (5)

Telephone: 916-464-3291 Last EDR Contact: 09/12/2011

Next Scheduled EDR Contact: 12/26/2011 Data Release Frequency: No Update Planned

SLIC REG 6V: Spills, Leaks, Investigation & Cleanup Cost Recovery Listing

The SLIC (Spills, Leaks, Investigations and Cleanup) program is designed to protect and restore water quality

from spills, leaks, and similar discharges.

Date of Government Version: 05/24/2005 Date Data Arrived at EDR: 05/25/2005 Date Made Active in Reports: 06/16/2005

Number of Days to Update: 22

Source: Regional Water Quality Control Board, Victorville Branch

Telephone: 619-241-6583 Last EDR Contact: 08/15/2011

Next Scheduled EDR Contact: 11/28/2011 Data Release Frequency: No Update Planned

SLIC REG 6L: SLIC Sites

The SLIC (Spills, Leaks, Investigations and Cleanup) program is designed to protect and restore water quality

from spills, leaks, and similar discharges.

Date of Government Version: 09/07/2004 Date Data Arrived at EDR: 09/07/2004 Date Made Active in Reports: 10/12/2004

Number of Days to Update: 35

Source: California Regional Water Quality Control Board, Lahontan Region

Telephone: 530-542-5574 Last EDR Contact: 08/15/2011

Next Scheduled EDR Contact: 11/28/2011 Data Release Frequency: No Update Planned

SLIC REG 7: SLIC List

The SLIC (Spills, Leaks, Investigations and Cleanup) program is designed to protect and restore water quality

from spills, leaks, and similar discharges.

Date of Government Version: 11/24/2004 Date Data Arrived at EDR: 11/29/2004 Date Made Active in Reports: 01/04/2005

Number of Days to Update: 36

Source: California Regional Quality Control Board, Colorado River Basin Region

Telephone: 760-346-7491 Last EDR Contact: 08/01/2011

Next Scheduled EDR Contact: 11/14/2011 Data Release Frequency: No Update Planned

SLIC REG 8: Spills, Leaks, Investigation & Cleanup Cost Recovery Listing

The SLIC (Spills, Leaks, Investigations and Cleanup) program is designed to protect and restore water quality

from spills, leaks, and similar discharges.

Date of Government Version: 04/03/2008 Date Data Arrived at EDR: 04/03/2008 Date Made Active in Reports: 04/14/2008

Number of Days to Update: 11

Source: California Region Water Quality Control Board Santa Ana Region (8)

Telephone: 951-782-3298 Last EDR Contact: 09/12/2011

Next Scheduled EDR Contact: 12/26/2011
Data Release Frequency: No Update Planned

SLIC REG 9: Spills, Leaks, Investigation & Cleanup Cost Recovery Listing

The SLIC (Spills, Leaks, Investigations and Cleanup) program is designed to protect and restore water quality

from spills, leaks, and similar discharges.

Date of Government Version: 09/10/2007 Date Data Arrived at EDR: 09/11/2007 Date Made Active in Reports: 09/28/2007

Number of Days to Update: 17

Source: California Regional Water Quality Control Board San Diego Region (9)

Telephone: 858-467-2980 Last EDR Contact: 08/08/2011

Next Scheduled EDR Contact: 11/21/2011 Data Release Frequency: No Update Planned

Lists of state and tribal registered storage tanks

FEMA UST: Underground Storage Tank Listing

A listing of all FEMA owned underground storage tanks.

Date of Government Version: 10/14/2021 Date Data Arrived at EDR: 11/05/2021 Date Made Active in Reports: 02/01/2022

Number of Days to Update: 88

Source: FEMA

Telephone: 202-646-5797 Last EDR Contact: 04/04/2022

Next Scheduled EDR Contact: 07/18/2022 Data Release Frequency: Varies

UST CLOSURE: Proposed Closure of Underground Storage Tank (UST) Cases

UST cases that are being considered for closure by either the State Water Resources Control Board or the Executive Director have been posted for a 60-day public comment period. UST Case Closures being proposed for consideration by the State Water Resources Control Board. These are primarily UST cases that meet closure criteria under the decisional framework in State Water Board Resolution No. 92-49 and other Board orders. UST Case Closures proposed for consideration by the Executive Director pursuant to State Water Board Resolution No. 2012-0061. These are cases that meet the criteria of the Low-Threat UST Case Closure Policy. UST Case Closure Review Denials and Approved Orders.

Date of Government Version: 12/01/2021 Date Data Arrived at EDR: 12/07/2021 Date Made Active in Reports: 03/02/2022

Number of Days to Update: 85

Source: State Water Resources Control Board

Telephone: 916-327-7844 Last EDR Contact: 03/08/2022

Next Scheduled EDR Contact: 06/20/2022 Data Release Frequency: Varies

MILITARY UST SITES: Military UST Sites (GEOTRACKER)

Military ust sites

Date of Government Version: 12/06/2021 Date Data Arrived at EDR: 12/07/2021 Date Made Active in Reports: 02/23/2022

Number of Days to Update: 78

Source: State Water Resources Control Board

Telephone: 866-480-1028 Last EDR Contact: 05/23/2022

Next Scheduled EDR Contact: 06/20/2022 Data Release Frequency: Varies

UST: Active UST Facilities

Active UST facilities gathered from the local regulatory agencies

Date of Government Version: 12/06/2021 Date Data Arrived at EDR: 12/07/2021 Date Made Active in Reports: 02/23/2022

Number of Days to Update: 78

Source: SWRCB Telephone: 916-341-5851 Last EDR Contact: 03/08/2022

Next Scheduled EDR Contact: 06/20/2022 Data Release Frequency: Semi-Annually

AST: Aboveground Petroleum Storage Tank Facilities

A listing of aboveground storage tank petroleum storage tank locations.

Date of Government Version: 07/06/2016 Date Data Arrived at EDR: 07/12/2016 Date Made Active in Reports: 09/19/2016

Number of Days to Update: 69

Source: California Environmental Protection Agency

Telephone: 916-327-5092 Last EDR Contact: 03/10/2022

Next Scheduled EDR Contact: 06/27/2022

Data Release Frequency: Varies

INDIAN UST R4: Underground Storage Tanks on Indian Land

The Indian Underground Storage Tank (UST) database provides information about underground storage tanks on Indian land in EPA Region 4 (Alabama, Florida, Georgia, Kentucky, Mississippi, North Carolina, South Carolina, Tennessee and Tribal Nations)

Date of Government Version: 05/28/2021 Date Data Arrived at EDR: 06/22/2021 Date Made Active in Reports: 09/20/2021

Number of Days to Update: 90

Source: EPA Region 4 Telephone: 404-562-9424 Last EDR Contact: 04/21/2022

Next Scheduled EDR Contact: 08/01/2022 Data Release Frequency: Varies

INDIAN UST R6: Underground Storage Tanks on Indian Land

The Indian Underground Storage Tank (UST) database provides information about underground storage tanks on Indian land in EPA Region 6 (Louisiana, Arkansas, Oklahoma, New Mexico, Texas and 65 Tribes).

Date of Government Version: 10/12/2021 Date Data Arrived at EDR: 11/15/2021 Date Made Active in Reports: 02/08/2022

Number of Days to Update: 85

Source: EPA Region 6 Telephone: 214-665-7591 Last EDR Contact: 04/21/2022

Next Scheduled EDR Contact: 08/01/2022 Data Release Frequency: Varies

INDIAN UST R5: Underground Storage Tanks on Indian Land

The Indian Underground Storage Tank (UST) database provides information about underground storage tanks on Indian land in EPA Region 5 (Michigan, Minnesota and Wisconsin and Tribal Nations).

Date of Government Version: 04/06/2021 Date Data Arrived at EDR: 06/11/2021 Date Made Active in Reports: 09/07/2021

Number of Days to Update: 88

Source: EPA Region 5 Telephone: 312-886-6136 Last EDR Contact: 04/21/2022

Next Scheduled EDR Contact: 08/01/2022 Data Release Frequency: Varies

INDIAN UST R10: Underground Storage Tanks on Indian Land

The Indian Underground Storage Tank (UST) database provides information about underground storage tanks on Indian land in EPA Region 10 (Alaska, Idaho, Oregon, Washington, and Tribal Nations).

Date of Government Version: 10/12/2021 Date Data Arrived at EDR: 11/15/2021 Date Made Active in Reports: 02/08/2022

Number of Days to Update: 85

Source: EPA Region 10 Telephone: 206-553-2857 Last EDR Contact: 04/21/2022

Next Scheduled EDR Contact: 08/01/2022 Data Release Frequency: Varies

INDIAN UST R7: Underground Storage Tanks on Indian Land

The Indian Underground Storage Tank (UST) database provides information about underground storage tanks on Indian land in EPA Region 7 (Iowa, Kansas, Missouri, Nebraska, and 9 Tribal Nations).

Date of Government Version: 10/12/2021 Date Data Arrived at EDR: 11/15/2021 Date Made Active in Reports: 02/08/2022

Number of Days to Update: 85

Source: EPA Region 7 Telephone: 913-551-7003 Last EDR Contact: 04/21/2022

Next Scheduled EDR Contact: 08/01/2022

Data Release Frequency: Varies

INDIAN UST R8: Underground Storage Tanks on Indian Land

The Indian Underground Storage Tank (UST) database provides information about underground storage tanks on Indian land in EPA Region 8 (Colorado, Montana, North Dakota, South Dakota, Utah, Wyoming and 27 Tribal Nations).

Date of Government Version: 10/12/2021 Date Data Arrived at EDR: 11/15/2021 Date Made Active in Reports: 02/08/2022

Number of Days to Update: 85

Source: EPA Region 8 Telephone: 303-312-6137 Last EDR Contact: 04/21/2022

Next Scheduled EDR Contact: 08/01/2022

Data Release Frequency: Varies

INDIAN UST R9: Underground Storage Tanks on Indian Land

The Indian Underground Storage Tank (UST) database provides information about underground storage tanks on Indian land in EPA Region 9 (Arizona, California, Hawaii, Nevada, the Pacific Islands, and Tribal Nations).

Date of Government Version: 10/12/2021 Date Data Arrived at EDR: 11/15/2021 Date Made Active in Reports: 02/08/2022

Number of Days to Update: 85

Source: EPA Region 9 Telephone: 415-972-3368 Last EDR Contact: 04/21/2022

Next Scheduled EDR Contact: 08/01/2022 Data Release Frequency: Varies

INDIAN UST R1: Underground Storage Tanks on Indian Land

The Indian Underground Storage Tank (UST) database provides information about underground storage tanks on Indian land in EPA Region 1 (Connecticut, Maine, Massachusetts, New Hampshire, Rhode Island, Vermont and ten Tribal Nations).

Date of Government Version: 10/14/2021 Date Data Arrived at EDR: 11/15/2021 Date Made Active in Reports: 02/08/2022

Number of Days to Update: 85

Source: EPA, Region 1 Telephone: 617-918-1313 Last EDR Contact: 04/21/2022

Next Scheduled EDR Contact: 08/01/2022 Data Release Frequency: Varies

Lists of state and tribal voluntary cleanup sites

INDIAN VCP R7: Voluntary Cleanup Priority Lisitng

A listing of voluntary cleanup priority sites located on Indian Land located in Region 7.

Date of Government Version: 03/20/2008 Date Data Arrived at EDR: 04/22/2008 Date Made Active in Reports: 05/19/2008

Number of Days to Update: 27

Source: EPA, Region 7 Telephone: 913-551-7365 Last EDR Contact: 07/08/2021

Next Scheduled EDR Contact: 07/20/2009 Data Release Frequency: Varies

VCP: Voluntary Cleanup Program Properties

Contains low threat level properties with either confirmed or unconfirmed releases and the project proponents have request that DTSC oversee investigation and/or cleanup activities and have agreed to provide coverage for DTSC's costs.

Date of Government Version: 01/24/2022 Date Data Arrived at EDR: 01/25/2022 Date Made Active in Reports: 04/13/2022

Number of Days to Update: 78

Source: Department of Toxic Substances Control

Telephone: 916-323-3400 Last EDR Contact: 04/26/2022

Next Scheduled EDR Contact: 08/08/2022 Data Release Frequency: Quarterly

INDIAN VCP R1: Voluntary Cleanup Priority Listing

A listing of voluntary cleanup priority sites located on Indian Land located in Region 1.

Date of Government Version: 07/27/2015 Date Data Arrived at EDR: 09/29/2015 Date Made Active in Reports: 02/18/2016

Number of Days to Update: 142

Source: EPA, Region 1 Telephone: 617-918-1102 Last EDR Contact: 03/16/2022

Next Scheduled EDR Contact: 07/04/2022

Data Release Frequency: Varies

Lists of state and tribal brownfield sites

BROWNFIELDS: Considered Brownfieds Sites Listing

A listing of sites the SWRCB considers to be Brownfields since these are sites have come to them through the MOA Process.

Date of Government Version: 12/15/2021 Date Data Arrived at EDR: 12/16/2021 Date Made Active in Reports: 03/03/2022

Number of Days to Update: 77

Source: State Water Resources Control Board

Telephone: 916-323-7905 Last EDR Contact: 03/21/2022

Next Scheduled EDR Contact: 07/04/2022 Data Release Frequency: Quarterly

ADDITIONAL ENVIRONMENTAL RECORDS

Local Brownfield lists

US BROWNFIELDS: A Listing of Brownfields Sites

Brownfields are real property, the expansion, redevelopment, or reuse of which may be complicated by the presence or potential presence of a hazardous substance, pollutant, or contaminant. Cleaning up and reinvesting in these properties takes development pressures off of undeveloped, open land, and both improves and protects the environment. Assessment, Cleanup and Redevelopment Exchange System (ACRES) stores information reported by EPA Brownfields grant recipients on brownfields properties assessed or cleaned up with grant funding as well as information on Targeted Brownfields Assessments performed by EPA Regions. A listing of ACRES Brownfield sites is obtained from Cleanups in My Community. Cleanups in My Community provides information on Brownfields properties for which information is reported back to EPA, as well as areas served by Brownfields grant programs.

Date of Government Version: 02/23/2022 Date Data Arrived at EDR: 03/10/2022 Date Made Active in Reports: 03/10/2022

Number of Days to Update: 0

Source: Environmental Protection Agency

Telephone: 202-566-2777 Last EDR Contact: 03/15/2022

Next Scheduled EDR Contact: 06/27/2022 Data Release Frequency: Semi-Annually

Local Lists of Landfill / Solid Waste Disposal Sites

WMUDS/SWAT: Waste Management Unit Database

Waste Management Unit Database System. WMUDS is used by the State Water Resources Control Board staff and the Regional Water Quality Control Boards for program tracking and inventory of waste management units. WMUDS is composed of the following databases: Facility Information, Scheduled Inspections Information, Waste Management Unit Information, SWAT Program Information, SWAT Report Summary Information, SWAT Report Summary Data, Chapter 15 (formerly Subchapter 15) Information, Chapter 15 Monitoring Parameters, TPCA Program Information, RCRA Program Information, Closure Information, and Interested Parties Information.

Date of Government Version: 04/01/2000 Date Data Arrived at EDR: 04/10/2000 Date Made Active in Reports: 05/10/2000

Number of Days to Update: 30

Source: State Water Resources Control Board

Telephone: 916-227-4448 Last EDR Contact: 04/21/2022

Next Scheduled EDR Contact: 08/08/2022 Data Release Frequency: No Update Planned

SWRCY: Recycler Database

A listing of recycling facilities in California.

Date of Government Version: 12/06/2021 Date Data Arrived at EDR: 12/07/2021 Date Made Active in Reports: 02/23/2022

Number of Days to Update: 78

Source: Department of Conservation

Telephone: 916-323-3836 Last EDR Contact: 03/08/2022

Next Scheduled EDR Contact: 06/20/2022 Data Release Frequency: Quarterly

HAULERS: Registered Waste Tire Haulers Listing A listing of registered waste tire haulers.

Date of Government Version: 09/14/2021 Date Data Arrived at EDR: 11/11/2021 Date Made Active in Reports: 11/23/2021

Number of Days to Update: 12

Source: Integrated Waste Management Board

Telephone: 916-341-6422 Last EDR Contact: 05/19/2022

Next Scheduled EDR Contact: 08/22/2022 Data Release Frequency: Varies

INDIAN ODI: Report on the Status of Open Dumps on Indian Lands

Location of open dumps on Indian land.

Date of Government Version: 12/31/1998 Date Data Arrived at EDR: 12/03/2007 Date Made Active in Reports: 01/24/2008

Number of Days to Update: 52

Source: Environmental Protection Agency

Telephone: 703-308-8245 Last EDR Contact: 04/21/2022

Next Scheduled EDR Contact: 08/08/2022 Data Release Frequency: Varies

DEBRIS REGION 9: Torres Martinez Reservation Illegal Dump Site Locations

A listing of illegal dump sites location on the Torres Martinez Indian Reservation located in eastern Riverside County and northern Imperial County, California.

Date of Government Version: 01/12/2009 Date Data Arrived at EDR: 05/07/2009 Date Made Active in Reports: 09/21/2009

Number of Days to Update: 137

Source: EPA, Region 9 Telephone: 415-947-4219 Last EDR Contact: 04/14/2022

Next Scheduled EDR Contact: 08/01/2022 Data Release Frequency: No Update Planned

ODI: Open Dump Inventory

An open dump is defined as a disposal facility that does not comply with one or more of the Part 257 or Part 258 Subtitle D Criteria.

Date of Government Version: 06/30/1985 Date Data Arrived at EDR: 08/09/2004 Date Made Active in Reports: 09/17/2004

Number of Days to Update: 39

Source: Environmental Protection Agency

Telephone: 800-424-9346 Last EDR Contact: 06/09/2004 Next Scheduled EDR Contact: N/A

Data Release Frequency: No Update Planned

Telephone: 301-443-1452

IHS OPEN DUMPS: Open Dumps on Indian Land

A listing of all open dumps located on Indian Land in the United States

Date of Government Version: 04/01/2014 Date Data Arrived at EDR: 08/06/2014 Date Made Active in Reports: 01/29/2015

Made Active in Reports: 01/29/2015 Last EDR Contact: 04/28/2022

Number of Days to Update: 176 Next Scheduled EDR Contact: 08/08/2022
Data Release Frequency: Varies

Local Lists of Hazardous waste / Contaminated Sites

US HIST CDL: National Clandestine Laboratory Register

A listing of clandestine drug lab locations that have been removed from the DEAs National Clandestine Laboratory Register.

Date of Government Version: 02/22/2022 Date Data Arrived at EDR: 02/23/2022 Date Made Active in Reports: 05/10/2022

Number of Days to Update: 76

Telephone: 202-307-1000 Last EDR Contact: 05/24/2022

Next Scheduled EDR Contact: 09/05/2022 Data Release Frequency: No Update Planned

Source: Drug Enforcement Administration

Source: Department of Health & Human Serivces, Indian Health Service

HIST CAL-SITES: Calsites Database

The Calsites database contains potential or confirmed hazardous substance release properties. In 1996, California EPA reevaluated and significantly reduced the number of sites in the Calsites database. No longer updated by the state agency. It has been replaced by ENVIROSTOR.

Date of Government Version: 08/08/2005 Date Data Arrived at EDR: 08/03/2006 Date Made Active in Reports: 08/24/2006

Number of Days to Update: 21

Source: Department of Toxic Substance Control

Telephone: 916-323-3400 Last EDR Contact: 02/23/2009

Next Scheduled EDR Contact: 05/25/2009 Data Release Frequency: No Update Planned

SCH: School Property Evaluation Program

This category contains proposed and existing school sites that are being evaluated by DTSC for possible hazardous materials contamination. In some cases, these properties may be listed in the CalSites category depending on the level of threat to public health and safety or the environment they pose.

Date of Government Version: 01/24/2022 Date Data Arrived at EDR: 01/25/2022 Date Made Active in Reports: 04/13/2022

Number of Days to Update: 78

Source: Department of Toxic Substances Control

Telephone: 916-323-3400 Last EDR Contact: 04/26/2022

Next Scheduled EDR Contact: 08/08/2022 Data Release Frequency: Quarterly

CDL: Clandestine Drug Labs

A listing of drug lab locations. Listing of a location in this database does not indicate that any illegal drug lab materials were or were not present there, and does not constitute a determination that the location either requires or does not require additional cleanup work.

Date of Government Version: 12/31/2019 Date Data Arrived at EDR: 01/20/2021 Date Made Active in Reports: 04/08/2021

Number of Days to Update: 78

Source: Department of Toxic Substances Control

Telephone: 916-255-6504 Last EDR Contact: 05/12/2022

Next Scheduled EDR Contact: 07/18/2022

Data Release Frequency: Varies

CERS HAZ WASTE: CERS HAZ WASTE

List of sites in the California Environmental Protection Agency (CalEPA) Regulated Site Portal which fall under the Hazardous Chemical Management, Hazardous Waste Onsite Treatment, Household Hazardous Waste Collection, Hazardous Waste Generator, and RCRA LQ HW Generator programs.

Date of Government Version: 01/18/2022 Date Data Arrived at EDR: 01/19/2022 Date Made Active in Reports: 04/11/2022

Number of Days to Update: 82

Source: CalEPA

Telephone: 916-323-2514 Last EDR Contact: 04/19/2022

Next Scheduled EDR Contact: 08/01/2022 Data Release Frequency: Quarterly

TOXIC PITS: Toxic Pits Cleanup Act Sites

Toxic PITS Cleanup Act Sites. TOXIC PITS identifies sites suspected of containing hazardous substances where cleanup

has not yet been completed.

Date of Government Version: 07/01/1995 Date Data Arrived at EDR: 08/30/1995 Date Made Active in Reports: 09/26/1995

Number of Days to Update: 27

Source: State Water Resources Control Board

Telephone: 916-227-4364 Last EDR Contact: 01/26/2009

Next Scheduled EDR Contact: 04/27/2009

Data Release Frequency: No Update Planned

US CDL: Clandestine Drug Labs

A listing of clandestine drug lab locations. The U.S. Department of Justice ("the Department") provides this web site as a public service. It contains addresses of some locations where law enforcement agencies reported they found chemicals or other items that indicated the presence of either clandestine drug laboratories or dumpsites. In most cases, the source of the entries is not the Department, and the Department has not verified the entry and does not guarantee its accuracy. Members of the public must verify the accuracy of all entries by, for example, contacting local law enforcement and local health departments.

Date of Government Version: 02/22/2022 Date Data Arrived at EDR: 02/23/2022 Date Made Active in Reports: 05/10/2022

Number of Days to Update: 76

Source: Drug Enforcement Administration

Telephone: 202-307-1000 Last EDR Contact: 05/24/2022

Next Scheduled EDR Contact: 09/05/2022 Data Release Frequency: Quarterly

AQUEOUS FOAM: Former Fire Training Facility Assessments Listing

Airports shown on this list are those believed to use Aqueous Film Forming Foam (AFFF), and certified by the Federal Aviation Administration (FAA) under Title 14, Code of Federal Regulations (CFR), Part 139 (14 CFR Part 139). This list was created by SWRCB using information available from the FAA. Location points shown are from the latitude and longitude listed on the FAA airport master record.

Date of Government Version: 02/20/2020 Date Data Arrived at EDR: 12/10/2021 Date Made Active in Reports: 02/25/2022

Number of Days to Update: 77

Source: State Water Resources Control Board

Telephone: 916-341-5455 Last EDR Contact: 03/11/2022

Next Scheduled EDR Contact: 06/20/2022 Data Release Frequency: Varies

PFAS: PFAS Contamination Site Location Listing

A listing of PFAS contaminated sites included in the GeoTracker database.

Date of Government Version: 12/06/2021 Date Data Arrived at EDR: 12/07/2021 Date Made Active in Reports: 02/23/2022

Number of Days to Update: 78

Source: State Water Resources Control Board

Telephone: 866-480-1028 Last EDR Contact: 03/08/2022

Next Scheduled EDR Contact: 06/20/2022 Data Release Frequency: Varies

Local Lists of Registered Storage Tanks

SWEEPS UST: SWEEPS UST Listing

Statewide Environmental Evaluation and Planning System. This underground storage tank listing was updated and maintained by a company contacted by the SWRCB in the early 1990's. The listing is no longer updated or maintained. The local agency is the contact for more information on a site on the SWEEPS list.

Date of Government Version: 06/01/1994 Date Data Arrived at EDR: 07/07/2005 Date Made Active in Reports: 08/11/2005

Number of Days to Update: 35

Source: State Water Resources Control Board

Telephone: N/A

Last EDR Contact: 06/03/2005 Next Scheduled EDR Contact: N/A

Data Release Frequency: No Update Planned

HIST UST: Hazardous Substance Storage Container Database

The Hazardous Substance Storage Container Database is a historical listing of UST sites. Refer to local/county source for current data.

Date of Government Version: 10/15/1990 Date Data Arrived at EDR: 01/25/1991 Date Made Active in Reports: 02/12/1991

Number of Days to Update: 18

Source: State Water Resources Control Board

Telephone: 916-341-5851 Last EDR Contact: 07/26/2001 Next Scheduled EDR Contact: N/A

Data Release Frequency: No Update Planned

SAN FRANCISCO AST: Aboveground Storage Tank Site Listing

Aboveground storage tank sites

Date of Government Version: 02/03/2022 Date Data Arrived at EDR: 02/04/2022 Date Made Active in Reports: 05/02/2022

Number of Days to Update: 87

Source: San Francisco County Department of Public Health

Telephone: 415-252-3896 Last EDR Contact: 04/28/2022

Next Scheduled EDR Contact: 08/15/2022

Data Release Frequency: Varies

CA FID UST: Facility Inventory Database

The Facility Inventory Database (FID) contains a historical listing of active and inactive underground storage tank locations from the State Water Resource Control Board. Refer to local/county source for current data.

Date of Government Version: 10/31/1994 Date Data Arrived at EDR: 09/05/1995 Date Made Active in Reports: 09/29/1995

Number of Days to Update: 24

Source: California Environmental Protection Agency

Telephone: 916-341-5851 Last EDR Contact: 12/28/1998 Next Scheduled EDR Contact: N/A

Data Release Frequency: No Update Planned

CERS TANKS: California Environmental Reporting System (CERS) Tanks

List of sites in the California Environmental Protection Agency (CalEPA) Regulated Site Portal which fall under the Aboveground Petroleum Storage and Underground Storage Tank regulatory programs.

Date of Government Version: 01/18/2022 Date Data Arrived at EDR: 01/19/2022 Date Made Active in Reports: 04/11/2022

Number of Days to Update: 82

Source: California Environmental Protection Agency

Telephone: 916-323-2514 Last EDR Contact: 04/19/2022

Next Scheduled EDR Contact: 08/01/2022 Data Release Frequency: Quarterly

Local Land Records

LIENS: Environmental Liens Listing

A listing of property locations with environmental liens for California where DTSC is a lien holder.

Date of Government Version: 02/24/2022 Date Data Arrived at EDR: 02/25/2022 Date Made Active in Reports: 03/09/2022

Number of Days to Update: 12

Source: Department of Toxic Substances Control

Telephone: 916-323-3400 Last EDR Contact: 02/24/2022

Next Scheduled EDR Contact: 06/13/2022 Data Release Frequency: Varies

LIENS 2: CERCLA Lien Information

A Federal CERCLA ('Superfund') lien can exist by operation of law at any site or property at which EPA has spent Superfund monies. These monies are spent to investigate and address releases and threatened releases of contamination. CERCLIS provides information as to the identity of these sites and properties.

Date of Government Version: 01/25/2022 Date Data Arrived at EDR: 02/03/2022 Date Made Active in Reports: 02/22/2022

Number of Days to Update: 19

Source: Environmental Protection Agency Telephone: 202-564-6023

Last EDR Contact: 05/05/2022

Next Scheduled EDR Contact: 07/11/2022 Data Release Frequency: Semi-Annually

DEED: Deed Restriction Listing

Site Mitigation and Brownfields Reuse Program Facility Sites with Deed Restrictions & Hazardous Waste Management Program Facility Sites with Deed / Land Use Restriction. The DTSC Site Mitigation and Brownfields Reuse Program (SMBRP) list includes sites cleaned up under the program's oversight and generally does not include current or former hazardous waste facilities that required a hazardous waste facility permit. The list represents deed restrictions that are active. Some sites have multiple deed restrictions. The DTSC Hazardous Waste Management Program (HWMP) has developed a list of current or former hazardous waste facilities that have a recorded land use restriction at the local county recorder's office. The land use restrictions on this list were required by the DTSC HWMP as a result of the presence of hazardous substances that remain on site after the facility (or part of the facility) has been closed or cleaned up. The types of land use restriction include deed notice, deed restriction, or a land use restriction that binds current and future owners.

Date of Government Version: 11/30/2021 Date Data Arrived at EDR: 11/30/2021 Date Made Active in Reports: 02/16/2022

Number of Days to Update: 78

Source: DTSC and SWRCB Telephone: 916-323-3400 Last EDR Contact: 02/28/2022

Next Scheduled EDR Contact: 06/13/2022 Data Release Frequency: Semi-Annually

Records of Emergency Release Reports

HMIRS: Hazardous Materials Information Reporting System

Hazardous Materials Incident Report System. HMIRS contains hazardous material spill incidents reported to DOT.

Date of Government Version: 12/15/2021 Date Data Arrived at EDR: 12/16/2021 Date Made Active in Reports: 03/10/2022

Number of Days to Update: 84

Source: U.S. Department of Transportation

Telephone: 202-366-4555 Last EDR Contact: 03/21/2022

Next Scheduled EDR Contact: 07/04/2022 Data Release Frequency: Quarterly

CHMIRS: California Hazardous Material Incident Report System

California Hazardous Material Incident Reporting System. CHMIRS contains information on reported hazardous material incidents (accidental releases or spills).

Date of Government Version: 12/31/2021 Date Data Arrived at EDR: 01/19/2022 Date Made Active in Reports: 04/08/2022

Number of Days to Update: 79

Source: Office of Emergency Services

Telephone: 916-845-8400 Last EDR Contact: 04/19/2022

Next Scheduled EDR Contact: 08/01/2022 Data Release Frequency: Semi-Annually

LDS: Land Disposal Sites Listing (GEOTRACKER)

Land Disposal sites (Landfills) included in GeoTracker. GeoTracker is the Water Boards data management system for sites that impact, or have the potential to impact, water quality in California, with emphasis on groundwater.

Date of Government Version: 05/23/2022 Date Data Arrived at EDR: 05/23/2022 Date Made Active in Reports: 05/24/2022

Number of Days to Update: 1

Source: State Water Quality Control Board

Telephone: 866-480-1028 Last EDR Contact: 05/23/2022

Next Scheduled EDR Contact: 06/20/2022 Data Release Frequency: Quarterly

MCS: Military Cleanup Sites Listing (GEOTRACKER)

Military sites (consisting of: Military UST sites; Military Privatized sites; and Military Cleanup sites [formerly known as DoD non UST]) included in GeoTracker. GeoTracker is the Water Boards data management system for sites that impact, or have the potential to impact, water quality in California, with emphasis on groundwater.

Date of Government Version: 05/23/2022 Date Data Arrived at EDR: 05/23/2022 Date Made Active in Reports: 05/24/2022

Number of Days to Update: 1

Source: State Water Resources Control Board

Telephone: 866-480-1028 Last EDR Contact: 05/23/2022

Next Scheduled EDR Contact: 06/20/2022 Data Release Frequency: Quarterly

SPILLS 90: SPILLS90 data from FirstSearch

Spills 90 includes those spill and release records available exclusively from FirstSearch databases. Typically, they may include chemical, oil and/or hazardous substance spills recorded after 1990. Duplicate records that are already included in EDR incident and release records are not included in Spills 90.

Date of Government Version: 06/06/2012 Date Data Arrived at EDR: 01/03/2013 Date Made Active in Reports: 02/22/2013

Number of Days to Update: 50

Source: FirstSearch Telephone: N/A

Last EDR Contact: 01/03/2013 Next Scheduled EDR Contact: N/A

Data Release Frequency: No Update Planned

Other Ascertainable Records

RCRA NonGen / NLR: RCRA - Non Generators / No Longer Regulated

RCRAInfo is EPA's comprehensive information system, providing access to data supporting the Resource Conservation and Recovery Act (RCRA) of 1976 and the Hazardous and Solid Waste Amendments (HSWA) of 1984. The database includes selective information on sites which generate, transport, store, treat and/or dispose of hazardous waste as defined by the Resource Conservation and Recovery Act (RCRA). Non-Generators do not presently generate hazardous waste.

Date of Government Version: 02/28/2022 Date Data Arrived at EDR: 03/02/2022 Date Made Active in Reports: 03/17/2022

Number of Days to Update: 15

Source: Environmental Protection Agency

Telephone: (415) 495-8895 Last EDR Contact: 04/06/2022

Next Scheduled EDR Contact: 07/04/2022 Data Release Frequency: Quarterly

FUDS: Formerly Used Defense Sites

The listing includes locations of Formerly Used Defense Sites properties where the US Army Corps of Engineers is actively working or will take necessary cleanup actions.

Date of Government Version: 12/01/2021 Date Data Arrived at EDR: 02/15/2022 Date Made Active in Reports: 05/10/2022

Number of Days to Update: 84

Source: U.S. Army Corps of Engineers

Telephone: 202-528-4285 Last EDR Contact: 05/17/2022

Next Scheduled EDR Contact: 08/29/2022 Data Release Frequency: Varies

DOD: Department of Defense Sites

This data set consists of federally owned or administered lands, administered by the Department of Defense, that have any area equal to or greater than 640 acres of the United States, Puerto Rico, and the U.S. Virgin Islands.

Date of Government Version: 06/07/2021 Date Data Arrived at EDR: 07/13/2021 Date Made Active in Reports: 03/09/2022

Number of Days to Update: 239

Source: USGS

Telephone: 888-275-8747 Last EDR Contact: 04/12/2022

Next Scheduled EDR Contact: 07/25/2022 Data Release Frequency: Varies

FEDLAND: Federal and Indian Lands

Federally and Indian administrated lands of the United States. Lands included are administrated by: Army Corps of Engineers, Bureau of Reclamation, National Wild and Scenic River, National Wildlife Refuge, Public Domain Land, Wilderness, Wilderness Study Area, Wildlife Management Area, Bureau of Indian Affairs, Bureau of Land Management, Department of Justice, Forest Service, Fish and Wildlife Service, National Park Service.

Date of Government Version: 04/02/2018
Date Data Arrived at EDR: 04/11/2018
Date Made Active in Reports: 11/06/2019

Number of Days to Update: 574

Source: U.S. Geological Survey Telephone: 888-275-8747 Last EDR Contact: 04/05/2022

Next Scheduled EDR Contact: 07/18/2022

Data Release Frequency: N/A

SCRD DRYCLEANERS: State Coalition for Remediation of Drycleaners Listing

The State Coalition for Remediation of Drycleaners was established in 1998, with support from the U.S. EPA Office of Superfund Remediation and Technology Innovation. It is comprised of representatives of states with established drycleaner remediation programs. Currently the member states are Alabama, Connecticut, Florida, Illinois, Kansas, Minnesota, Missouri, North Carolina, Oregon, South Carolina, Tennessee, Texas, and Wisconsin.

Date of Government Version: 01/01/2017 Date Data Arrived at EDR: 02/03/2017 Date Made Active in Reports: 04/07/2017

Number of Days to Update: 63

Source: Environmental Protection Agency

Telephone: 615-532-8599 Last EDR Contact: 05/06/2022

Next Scheduled EDR Contact: 08/22/2022 Data Release Frequency: Varies

US FIN ASSUR: Financial Assurance Information

All owners and operators of facilities that treat, store, or dispose of hazardous waste are required to provide proof that they will have sufficient funds to pay for the clean up, closure, and post-closure care of their facilities.

Date of Government Version: 12/13/2021 Date Data Arrived at EDR: 12/17/2021 Date Made Active in Reports: 03/17/2022

Number of Days to Update: 90

Source: Environmental Protection Agency

Telephone: 202-566-1917 Last EDR Contact: 03/21/2022

Next Scheduled EDR Contact: 07/04/2022 Data Release Frequency: Quarterly

EPA WATCH LIST: EPA WATCH LIST

EPA maintains a "Watch List" to facilitate dialogue between EPA, state and local environmental agencies on enforcement matters relating to facilities with alleged violations identified as either significant or high priority. Being on the Watch List does not mean that the facility has actually violated the law only that an investigation by EPA or a state or local environmental agency has led those organizations to allege that an unproven violation has in fact occurred. Being on the Watch List does not represent a higher level of concern regarding the alleged violations that were detected, but instead indicates cases requiring additional dialogue between EPA, state and local agencies - primarily because of the length of time the alleged violation has gone unaddressed or unresolved.

Date of Government Version: 08/30/2013 Date Data Arrived at EDR: 03/21/2014 Date Made Active in Reports: 06/17/2014

Number of Days to Update: 88

Source: Environmental Protection Agency

Telephone: 617-520-3000 Last EDR Contact: 04/28/2022

Next Scheduled EDR Contact: 08/15/2022 Data Release Frequency: Quarterly

2020 COR ACTION: 2020 Corrective Action Program List

The EPA has set ambitious goals for the RCRA Corrective Action program by creating the 2020 Corrective Action Universe. This RCRA cleanup baseline includes facilities expected to need corrective action. The 2020 universe contains a wide variety of sites. Some properties are heavily contaminated while others were contaminated but have since been cleaned up. Still others have not been fully investigated yet, and may require little or no remediation. Inclusion in the 2020 Universe does not necessarily imply failure on the part of a facility to meet its RCRA obligations.

Date of Government Version: 09/30/2017 Date Data Arrived at EDR: 05/08/2018 Date Made Active in Reports: 07/20/2018

Number of Days to Update: 73

Source: Environmental Protection Agency

Telephone: 703-308-4044 Last EDR Contact: 05/06/2022

Next Scheduled EDR Contact: 08/15/2022 Data Release Frequency: Varies

TSCA: Toxic Substances Control Act

Toxic Substances Control Act. TSCA identifies manufacturers and importers of chemical substances included on the TSCA Chemical Substance Inventory list. It includes data on the production volume of these substances by plant site.

Date of Government Version: 12/31/2016 Date Data Arrived at EDR: 06/17/2020 Date Made Active in Reports: 09/10/2020

Number of Days to Update: 85

Source: EPA

Telephone: 202-260-5521 Last EDR Contact: 03/18/2022

Next Scheduled EDR Contact: 06/27/2022 Data Release Frequency: Every 4 Years

TRIS: Toxic Chemical Release Inventory System

Toxic Release Inventory System. TRIS identifies facilities which release toxic chemicals to the air, water and land in reportable quantities under SARA Title III Section 313.

Date of Government Version: 12/31/2018 Date Data Arrived at EDR: 08/14/2020 Date Made Active in Reports: 11/04/2020

Number of Days to Update: 82

Source: EPA

Telephone: 202-566-0250 Last EDR Contact: 05/20/2022

Next Scheduled EDR Contact: 08/29/2022 Data Release Frequency: Annually

SSTS: Section 7 Tracking Systems

Section 7 of the Federal Insecticide, Fungicide and Rodenticide Act, as amended (92 Stat. 829) requires all registered pesticide-producing establishments to submit a report to the Environmental Protection Agency by March 1st each year. Each establishment must report the types and amounts of pesticides, active ingredients and devices being produced, and those having been produced and sold or distributed in the past year.

Date of Government Version: 01/19/2022 Date Data Arrived at EDR: 01/19/2022 Date Made Active in Reports: 04/11/2022

Number of Days to Update: 82

Source: EPA

Telephone: 202-564-4203 Last EDR Contact: 04/20/2022

Next Scheduled EDR Contact: 08/01/2022 Data Release Frequency: Annually

ROD: Records Of Decision

Record of Decision. ROD documents mandate a permanent remedy at an NPL (Superfund) site containing technical and health information to aid in the cleanup.

Date of Government Version: 01/25/2022 Date Data Arrived at EDR: 02/03/2022 Date Made Active in Reports: 02/22/2022

Number of Days to Update: 19

Source: EPA

Telephone: 703-416-0223 Last EDR Contact: 05/05/2022

Next Scheduled EDR Contact: 06/13/2022 Data Release Frequency: Annually

RMP: Risk Management Plans

When Congress passed the Clean Air Act Amendments of 1990, it required EPA to publish regulations and guidance for chemical accident prevention at facilities using extremely hazardous substances. The Risk Management Program Rule (RMP Rule) was written to implement Section 112(r) of these amendments. The rule, which built upon existing industry codes and standards, requires companies of all sizes that use certain flammable and toxic substances to develop a Risk Management Program, which includes a(n): Hazard assessment that details the potential effects of an accidental release, an accident history of the last five years, and an evaluation of worst-case and alternative accidental releases; Prevention program that includes safety precautions and maintenance, monitoring, and employee training measures; and Emergency response program that spells out emergency health care, employee training measures and procedures for informing the public and response agencies (e.g the fire department) should an accident occur.

Date of Government Version: 04/27/2022 Date Data Arrived at EDR: 05/04/2022 Date Made Active in Reports: 05/10/2022

Number of Days to Update: 6

Source: Environmental Protection Agency

Telephone: 202-564-8600 Last EDR Contact: 04/18/2022

Next Scheduled EDR Contact: 08/01/2022 Data Release Frequency: Varies

RAATS: RCRA Administrative Action Tracking System

RCRA Administration Action Tracking System. RAATS contains records based on enforcement actions issued under RCRA pertaining to major violators and includes administrative and civil actions brought by the EPA. For administration actions after September 30, 1995, data entry in the RAATS database was discontinued. EPA will retain a copy of the database for historical records. It was necessary to terminate RAATS because a decrease in agency resources made it impossible to continue to update the information contained in the database.

Date of Government Version: 04/17/1995 Date Data Arrived at EDR: 07/03/1995 Date Made Active in Reports: 08/07/1995

Number of Days to Update: 35

Source: EPA

Telephone: 202-564-4104 Last EDR Contact: 06/02/2008

Next Scheduled EDR Contact: 09/01/2008 Data Release Frequency: No Update Planned

PRP: Potentially Responsible Parties

A listing of verified Potentially Responsible Parties

Date of Government Version: 01/25/2022 Date Data Arrived at EDR: 02/03/2022 Date Made Active in Reports: 02/25/2022

Number of Days to Update: 22

Source: EPA

Telephone: 202-564-6023 Last EDR Contact: 05/05/2022

Next Scheduled EDR Contact: 08/15/2022 Data Release Frequency: Quarterly

PADS: PCB Activity Database System

PCB Activity Database. PADS Identifies generators, transporters, commercial storers and/or brokers and disposers of PCB's who are required to notify the EPA of such activities.

Date of Government Version: 01/20/2022 Date Data Arrived at EDR: 01/20/2022 Date Made Active in Reports: 03/25/2022

Number of Days to Update: 64

Source: EPA

Telephone: 202-566-0500 Last EDR Contact: 04/08/2022

Next Scheduled EDR Contact: 07/18/2022 Data Release Frequency: Annually

ICIS: Integrated Compliance Information System

The Integrated Compliance Information System (ICIS) supports the information needs of the national enforcement and compliance program as well as the unique needs of the National Pollutant Discharge Elimination System (NPDES) program.

Date of Government Version: 11/18/2016 Date Data Arrived at EDR: 11/23/2016 Date Made Active in Reports: 02/10/2017

Number of Days to Update: 79

Source: Environmental Protection Agency

Telephone: 202-564-2501 Last EDR Contact: 03/31/2022

Next Scheduled EDR Contact: 07/18/2022 Data Release Frequency: Quarterly

FTTS: FIFRA/ TSCA Tracking System - FIFRA (Federal Insecticide, Fungicide, & Rodenticide Act)/TSCA (Toxic Substances Control Act)

FTTS tracks administrative cases and pesticide enforcement actions and compliance activities related to FIFRA, TSCA and EPCRA (Emergency Planning and Community Right-to-Know Act). To maintain currency, EDR contacts the Agency on a quarterly basis.

Date of Government Version: 04/09/2009 Date Data Arrived at EDR: 04/16/2009 Date Made Active in Reports: 05/11/2009

Number of Days to Update: 25

Source: EPA/Office of Prevention, Pesticides and Toxic Substances

Telephone: 202-566-1667 Last EDR Contact: 08/18/2017

Next Scheduled EDR Contact: 12/04/2017 Data Release Frequency: No Update Planned

FTTS INSP: FIFRA/ TSCA Tracking System - FIFRA (Federal Insecticide, Fungicide, & Rodenticide Act)/TSCA (Toxic Substances Control Act) A listing of FIFRA/TSCA Tracking System (FTTS) inspections and enforcements.

Date of Government Version: 04/09/2009 Date Data Arrived at EDR: 04/16/2009 Date Made Active in Reports: 05/11/2009

Number of Days to Update: 25

Source: EPA

Telephone: 202-566-1667 Last EDR Contact: 08/18/2017

Next Scheduled EDR Contact: 12/04/2017 Data Release Frequency: No Update Planned

MLTS: Material Licensing Tracking System

MLTS is maintained by the Nuclear Regulatory Commission and contains a list of approximately 8,100 sites which possess or use radioactive materials and which are subject to NRC licensing requirements. To maintain currency, EDR contacts the Agency on a quarterly basis.

Date of Government Version: 07/29/2021 Date Data Arrived at EDR: 08/24/2021 Date Made Active in Reports: 11/19/2021

Number of Days to Update: 87

Source: Nuclear Regulatory Commission

Telephone: 301-415-7169 Last EDR Contact: 04/18/2022

Next Scheduled EDR Contact: 08/01/2022 Data Release Frequency: Quarterly

COAL ASH DOE: Steam-Electric Plant Operation Data
A listing of power plants that store ash in surface ponds.

Date of Government Version: 12/31/2020 Date Data Arrived at EDR: 11/30/2021 Date Made Active in Reports: 02/22/2022

Number of Days to Update: 84

Source: Department of Energy Telephone: 202-586-8719 Last EDR Contact: 02/28/2022

Next Scheduled EDR Contact: 06/13/2022 Data Release Frequency: Varies

COAL ASH EPA: Coal Combustion Residues Surface Impoundments List

A listing of coal combustion residues surface impoundments with high hazard potential ratings.

Date of Government Version: 01/12/2017
Date Data Arrived at EDR: 03/05/2019
Date Made Active in Reports: 11/11/2019

Number of Days to Update: 251

Source: Environmental Protection Agency

Telephone: N/A

Last EDR Contact: 02/28/2022

Next Scheduled EDR Contact: 06/13/2022 Data Release Frequency: Varies

PCB TRANSFORMER: PCB Transformer Registration Database

The database of PCB transformer registrations that includes all PCB registration submittals.

Date of Government Version: 09/13/2019 Date Data Arrived at EDR: 11/06/2019 Date Made Active in Reports: 02/10/2020

Number of Days to Update: 96

Source: Environmental Protection Agency

Telephone: 202-566-0517 Last EDR Contact: 05/06/2022

Next Scheduled EDR Contact: 08/15/2022

Data Release Frequency: Varies

RADINFO: Radiation Information Database

The Radiation Information Database (RADINFO) contains information about facilities that are regulated by U.S. Environmental Protection Agency (EPA) regulations for radiation and radioactivity.

Date of Government Version: 07/01/2019 Date Data Arrived at EDR: 07/01/2019 Date Made Active in Reports: 09/23/2019

Number of Days to Update: 84

Source: Environmental Protection Agency

Telephone: 202-343-9775 Last EDR Contact: 03/28/2022

Next Scheduled EDR Contact: 07/11/2022 Data Release Frequency: Quarterly

HIST FTTS: FIFRA/TSCA Tracking System Administrative Case Listing

A complete administrative case listing from the FIFRA/TSCA Tracking System (FTTS) for all ten EPA regions. The information was obtained from the National Compliance Database (NCDB). NCDB supports the implementation of FIFRA (Federal Insecticide, Fungicide, and Rodenticide Act) and TSCA (Toxic Substances Control Act). Some EPA regions are now closing out records. Because of that, and the fact that some EPA regions are not providing EPA Headquarters with updated records, it was decided to create a HIST FTTS database. It included records that may not be included in the newer FTTS database updates. This database is no longer updated.

Date of Government Version: 10/19/2006 Date Data Arrived at EDR: 03/01/2007 Date Made Active in Reports: 04/10/2007

Number of Days to Update: 40

Source: Environmental Protection Agency

Telephone: 202-564-2501 Last EDR Contact: 12/17/2007

Next Scheduled EDR Contact: 03/17/2008

Data Release Frequency: No Update Planned

HIST FTTS INSP: FIFRA/TSCA Tracking System Inspection & Enforcement Case Listing

A complete inspection and enforcement case listing from the FIFRA/TSCA Tracking System (FTTS) for all ten EPA regions. The information was obtained from the National Compliance Database (NCDB). NCDB supports the implementation of FIFRA (Federal Insecticide, Fungicide, and Rodenticide Act) and TSCA (Toxic Substances Control Act). Some EPA regions are now closing out records. Because of that, and the fact that some EPA regions are not providing EPA Headquarters with updated records, it was decided to create a HIST FTTS database. It included records that may not be included in the newer FTTS database updates. This database is no longer updated.

Date of Government Version: 10/19/2006 Date Data Arrived at EDR: 03/01/2007 Date Made Active in Reports: 04/10/2007

Number of Days to Update: 40

Source: Environmental Protection Agency

Telephone: 202-564-2501 Last EDR Contact: 12/17/2008

Next Scheduled EDR Contact: 03/17/2008 Data Release Frequency: No Update Planned

DOT OPS: Incident and Accident Data

Department of Transporation, Office of Pipeline Safety Incident and Accident data.

Date of Government Version: 01/02/2020 Date Data Arrived at EDR: 01/28/2020 Date Made Active in Reports: 04/17/2020

Number of Days to Update: 80

Source: Department of Transporation, Office of Pipeline Safety

Telephone: 202-366-4595 Last EDR Contact: 04/26/2022

Next Scheduled EDR Contact: 08/08/2022 Data Release Frequency: Quarterly

CONSENT: Superfund (CERCLA) Consent Decrees

Major legal settlements that establish responsibility and standards for cleanup at NPL (Superfund) sites. Released periodically by United States District Courts after settlement by parties to litigation matters.

Date of Government Version: 12/31/2021 Date Data Arrived at EDR: 01/14/2022 Date Made Active in Reports: 03/25/2022

Number of Days to Update: 70

Source: Department of Justice, Consent Decree Library

Telephone: Varies

Last EDR Contact: 04/04/2022

Next Scheduled EDR Contact: 07/18/2022

Data Release Frequency: Varies

BRS: Biennial Reporting System

The Biennial Reporting System is a national system administered by the EPA that collects data on the generation and management of hazardous waste. BRS captures detailed data from two groups: Large Quantity Generators (LQG) and Treatment, Storage, and Disposal Facilities.

Date of Government Version: 12/31/2019 Date Data Arrived at EDR: 03/02/2022 Date Made Active in Reports: 03/25/2022

Number of Days to Update: 23

Source: EPA/NTIS Telephone: 800-424-9346 Last EDR Contact: 03/02/2022

Next Scheduled EDR Contact: 07/04/2022 Data Release Frequency: Biennially

INDIAN RESERV: Indian Reservations

This map layer portrays Indian administered lands of the United States that have any area equal to or greater than 640 acres.

Date of Government Version: 12/31/2014 Date Data Arrived at EDR: 07/14/2015 Date Made Active in Reports: 01/10/2017

Number of Days to Update: 546

Source: USGS

Telephone: 202-208-3710 Last EDR Contact: 04/05/2022

Next Scheduled EDR Contact: 07/18/2022 Data Release Frequency: Semi-Annually

FUSRAP: Formerly Utilized Sites Remedial Action Program

DOE established the Formerly Utilized Sites Remedial Action Program (FUSRAP) in 1974 to remediate sites where radioactive contamination remained from Manhattan Project and early U.S. Atomic Energy Commission (AEC) operations.

Date of Government Version: 07/26/2021 Date Data Arrived at EDR: 07/27/2021 Date Made Active in Reports: 10/22/2021

Number of Days to Update: 87

Source: Department of Energy Telephone: 202-586-3559 Last EDR Contact: 04/28/2022

Next Scheduled EDR Contact: 08/15/2022 Data Release Frequency: Varies

UMTRA: Uranium Mill Tailings Sites

Uranium ore was mined by private companies for federal government use in national defense programs. When the mills shut down, large piles of the sand-like material (mill tailings) remain after uranium has been extracted from the ore. Levels of human exposure to radioactive materials from the piles are low; however, in some cases tailings were used as construction materials before the potential health hazards of the tailings were recognized.

Date of Government Version: 08/30/2019 Date Data Arrived at EDR: 11/15/2019 Date Made Active in Reports: 01/28/2020

Number of Days to Update: 74

Source: Department of Energy Telephone: 505-845-0011 Last EDR Contact: 05/16/2022

Next Scheduled EDR Contact: 08/29/2022 Data Release Frequency: Varies

LEAD SMELTER 1: Lead Smelter Sites

A listing of former lead smelter site locations.

Date of Government Version: 01/25/2022 Date Data Arrived at EDR: 02/03/2022 Date Made Active in Reports: 02/22/2022

Number of Days to Update: 19

Source: Environmental Protection Agency

Telephone: 703-603-8787 Last EDR Contact: 05/05/2022

Next Scheduled EDR Contact: 07/11/2022 Data Release Frequency: Varies

LEAD SMELTER 2: Lead Smelter Sites

A list of several hundred sites in the U.S. where secondary lead smelting was done from 1931and 1964. These sites

may pose a threat to public health through ingestion or inhalation of contaminated soil or dust

Date of Government Version: 04/05/2001 Date Data Arrived at EDR: 10/27/2010 Date Made Active in Reports: 12/02/2010

Number of Days to Update: 36

Source: American Journal of Public Health

Telephone: 703-305-6451 Last EDR Contact: 12/02/2009 Next Scheduled EDR Contact: N/A

Data Release Frequency: No Update Planned

US AIRS (AFS): Aerometric Information Retrieval System Facility Subsystem (AFS)

The database is a sub-system of Aerometric Information Retrieval System (AIRS). AFS contains compliance data on air pollution point sources regulated by the U.S. EPA and/or state and local air regulatory agencies. This information comes from source reports by various stationary sources of air pollution, such as electric power plants, steel mills, factories, and universities, and provides information about the air pollutants they produce. Action, air program, air program pollutant, and general level plant data. It is used to track emissions and compliance data from industrial plants.

Date of Government Version: 10/12/2016 Date Data Arrived at EDR: 10/26/2016 Date Made Active in Reports: 02/03/2017

Number of Days to Update: 100

Source: EPA

Telephone: 202-564-2496 Last EDR Contact: 09/26/2017

Next Scheduled EDR Contact: 01/08/2018 Data Release Frequency: Annually

US AIRS MINOR: Air Facility System Data A listing of minor source facilities.

Date of Government Version: 10/12/2016 Date Data Arrived at EDR: 10/26/2016 Date Made Active in Reports: 02/03/2017

Number of Days to Update: 100

Source: EPA

Telephone: 202-564-2496 Last EDR Contact: 09/26/2017

Next Scheduled EDR Contact: 01/08/2018 Data Release Frequency: Annually

US MINES: Mines Master Index File

Contains all mine identification numbers issued for mines active or opened since 1971. The data also includes violation information.

Date of Government Version: 02/01/2022 Date Data Arrived at EDR: 02/23/2022 Date Made Active in Reports: 05/24/2022

Number of Days to Update: 90

Source: Department of Labor, Mine Safety and Health Administration

Telephone: 303-231-5959 Last EDR Contact: 02/23/2022

Next Scheduled EDR Contact: 06/06/2022 Data Release Frequency: Semi-Annually

MINES VIOLATIONS: MSHA Violation Assessment Data

Mines violation and assessment information. Department of Labor, Mine Safety & Health Administration.

Date of Government Version: 03/21/2022 Date Data Arrived at EDR: 03/22/2022 Date Made Active in Reports: 03/25/2022

Number of Days to Update: 3

Source: DOL, Mine Safety & Health Admi

Telephone: 202-693-9424 Last EDR Contact: 03/14/2022

Next Scheduled EDR Contact: 06/13/2022 Data Release Frequency: Quarterly

US MINES 2: Ferrous and Nonferrous Metal Mines Database Listing

This map layer includes ferrous (ferrous metal mines are facilities that extract ferrous metals, such as iron ore or molybdenum) and nonferrous (Nonferrous metal mines are facilities that extract nonferrous metals, such as gold, silver, copper, zinc, and lead) metal mines in the United States.

Date of Government Version: 05/06/2020 Date Data Arrived at EDR: 05/27/2020 Date Made Active in Reports: 08/13/2020

Number of Days to Update: 78

Source: USGS

Telephone: 703-648-7709 Last EDR Contact: 02/24/2022

Next Scheduled EDR Contact: 06/06/2022 Data Release Frequency: Varies

US MINES 3: Active Mines & Mineral Plants Database Listing

Active Mines and Mineral Processing Plant operations for commodities monitored by the Minerals Information Team of the USGS.

Date of Government Version: 04/14/2011 Date Data Arrived at EDR: 06/08/2011 Date Made Active in Reports: 09/13/2011

Number of Days to Update: 97

Source: USGS

Telephone: 703-648-7709 Last EDR Contact: 02/24/2022

Next Scheduled EDR Contact: 06/06/2022 Data Release Frequency: Varies

ABANDONED MINES: Abandoned Mines

An inventory of land and water impacted by past mining (primarily coal mining) is maintained by OSMRE to provide information needed to implement the Surface Mining Control and Reclamation Act of 1977 (SMCRA). The inventory contains information on the location, type, and extent of AML impacts, as well as, information on the cost associated with the reclamation of those problems. The inventory is based upon field surveys by State, Tribal, and OSMRE program officials. It is dynamic to the extent that it is modified as new problems are identified and existing problems are reclaimed.

Date of Government Version: 12/14/2021 Date Data Arrived at EDR: 12/15/2021 Date Made Active in Reports: 03/10/2022

Number of Days to Update: 85

Source: Department of Interior Telephone: 202-208-2609 Last EDR Contact: 03/04/2022

Next Scheduled EDR Contact: 06/20/2022 Data Release Frequency: Quarterly

FINDS: Facility Index System/Facility Registry System

Facility Index System. FINDS contains both facility information and 'pointers' to other sources that contain more detail. EDR includes the following FINDS databases in this report: PCS (Permit Compliance System), AIRS (Aerometric Information Retrieval System), DOCKET (Enforcement Docket used to manage and track information on civil judicial enforcement cases for all environmental statutes), FURS (Federal Underground Injection Control), C-DOCKET (Criminal Docket System used to track criminal enforcement actions for all environmental statutes), FFIS (Federal Facilities Information System), STATE (State Environmental Laws and Statutes), and PADS (PCB Activity Data System).

Date of Government Version: 11/04/2021 Date Data Arrived at EDR: 11/22/2021 Date Made Active in Reports: 02/25/2022

Number of Days to Update: 95

Source: EPA

Telephone: (415) 947-8000 Last EDR Contact: 05/18/2022

Next Scheduled EDR Contact: 06/13/2022 Data Release Frequency: Quarterly

DOCKET HWC: Hazardous Waste Compliance Docket Listing

A complete list of the Federal Agency Hazardous Waste Compliance Docket Facilities.

Date of Government Version: 05/06/2021 Date Data Arrived at EDR: 05/21/2021 Date Made Active in Reports: 08/11/2021

Number of Days to Update: 82

Source: Environmental Protection Agency

Telephone: 202-564-0527 Last EDR Contact: 05/19/2022

Next Scheduled EDR Contact: 09/05/2022 Data Release Frequency: Varies

ECHO: Enforcement & Compliance History Information

ECHO provides integrated compliance and enforcement information for about 800,000 regulated facilities nationwide.

Date of Government Version: 01/01/2022 Date Data Arrived at EDR: 01/04/2022 Date Made Active in Reports: 01/10/2022

Number of Days to Update: 6

Source: Environmental Protection Agency

Telephone: 202-564-2280 Last EDR Contact: 04/05/2022

Next Scheduled EDR Contact: 07/18/2022 Data Release Frequency: Quarterly

UXO: Unexploded Ordnance Sites

A listing of unexploded ordnance site locations

Date of Government Version: 12/31/2020 Date Data Arrived at EDR: 01/11/2022 Date Made Active in Reports: 02/14/2022

Number of Days to Update: 34

Source: Department of Defense Telephone: 703-704-1564 Last EDR Contact: 04/12/2022

Next Scheduled EDR Contact: 07/25/2022 Data Release Frequency: Varies

FUELS PROGRAM: EPA Fuels Program Registered Listing

This listing includes facilities that are registered under the Part 80 (Code of Federal Regulations) EPA Fuels

Programs. All companies now are required to submit new and updated registrations.

Date of Government Version: 02/17/2022 Date Data Arrived at EDR: 02/17/2022 Date Made Active in Reports: 05/10/2022

Number of Days to Update: 82

Source: EPA

Telephone: 800-385-6164 Last EDR Contact: 05/17/2022

Next Scheduled EDR Contact: 08/29/2022 Data Release Frequency: Quarterly

CA BOND EXP. PLAN: Bond Expenditure Plan

Department of Health Services developed a site-specific expenditure plan as the basis for an appropriation of

Hazardous Substance Cleanup Bond Act funds. It is not updated.

Date of Government Version: 01/01/1989 Date Data Arrived at EDR: 07/27/1994 Date Made Active in Reports: 08/02/1994

Number of Days to Update: 6

Source: Department of Health Services

Telephone: 916-255-2118 Last EDR Contact: 05/31/1994 Next Scheduled EDR Contact: N/A

Data Release Frequency: No Update Planned

CORTESE: "Cortese" Hazardous Waste & Substances Sites List

The sites for the list are designated by the State Water Resource Control Board (LUST), the Integrated Waste

Board (SWF/LS), and the Department of Toxic Substances Control (Cal-Sites).

Date of Government Version: 12/16/2021 Date Data Arrived at EDR: 12/16/2021 Date Made Active in Reports: 03/03/2022

Number of Days to Update: 77

Source: CAL EPA/Office of Emergency Information

Telephone: 916-323-3400 Last EDR Contact: 03/21/2022

Next Scheduled EDR Contact: 07/04/2022 Data Release Frequency: Quarterly

CUPA LIVERMORE-PLEASANTON: CUPA Facility Listing

list of facilities associated with the various CUPA programs in Livermore-Pleasanton

Date of Government Version: 12/07/2021 Date Data Arrived at EDR: 05/09/2022 Date Made Active in Reports: 05/17/2022

Number of Days to Update: 8

Source: Livermore-Pleasanton Fire Department

Telephone: 925-454-2361 Last EDR Contact: 05/09/2022

Next Scheduled EDR Contact: 08/22/2022 Data Release Frequency: Varies

DRYCLEAN AVAQMD: Antelope Valley Air Quality Management District Drycleaner Listing A listing of dry cleaners in the Antelope Valley Air Quality Management District.

Date of Government Version: 02/24/2022 Date Data Arrived at EDR: 02/25/2022 Date Made Active in Reports: 05/18/2022

Number of Days to Update: 82

Source: Antelope Valley Air Quality Management District

Telephone: 661-723-8070 Last EDR Contact: 02/24/2022

Next Scheduled EDR Contact: 06/13/2022 Data Release Frequency: Varies

DRYCLEANERS: Cleaner Facilities

A list of drycleaner related facilities that have EPA ID numbers. These are facilities with certain SIC codes: power laundries, family and commercial; garment pressing and cleaner's agents; linen supply; coin-operated laundries and cleaning; drycleaning plants, except rugs; carpet and upholster cleaning; industrial launderers; laundry and garment services.

Date of Government Version: 08/27/2021 Date Data Arrived at EDR: 09/01/2021 Date Made Active in Reports: 11/19/2021

Number of Days to Update: 79

Source: Department of Toxic Substance Control

Telephone: 916-327-4498 Last EDR Contact: 02/07/2022

Next Scheduled EDR Contact: 06/13/2022 Data Release Frequency: Annually

DRYCLEAN SOUTH COAST: South Coast Air Quality Management District Drycleaner Listing

A listing of dry cleaners in the South Coast Air Quality Management District

Date of Government Version: 02/17/2022 Date Data Arrived at EDR: 02/24/2022 Date Made Active in Reports: 05/18/2022

Number of Days to Update: 83

Source: South Coast Air Quality Management District

Telephone: 909-396-3211 Last EDR Contact: 05/19/2022

Next Scheduled EDR Contact: 09/05/2022

Data Release Frequency: Varies

EMI: Emissions Inventory Data

Toxics and criteria pollutant emissions data collected by the ARB and local air pollution agencies.

Date of Government Version: 12/31/2019 Date Data Arrived at EDR: 06/10/2021 Date Made Active in Reports: 08/27/2021

Number of Days to Update: 78

Source: California Air Resources Board

Telephone: 916-322-2990 Last EDR Contact: 03/18/2022

Next Scheduled EDR Contact: 06/27/2022 Data Release Frequency: Varies

ENF: Enforcement Action Listing

A listing of Water Board Enforcement Actions. Formal is everything except Oral/Verbal Communication, Notice of Violation, Expedited Payment Letter, and Staff Enforcement Letter.

Date of Government Version: 11/10/2021 Date Data Arrived at EDR: 11/11/2021 Date Made Active in Reports: 02/03/2022

Number of Days to Update: 84

Source: State Water Resoruces Control Board

Telephone: 916-445-9379 Last EDR Contact: 04/19/2022

Next Scheduled EDR Contact: 08/01/2022 Data Release Frequency: Varies

Financial Assurance 1: Financial Assurance Information Listing

Financial Assurance information

Date of Government Version: 01/13/2022 Date Data Arrived at EDR: 01/14/2022 Date Made Active in Reports: 04/08/2022

Number of Days to Update: 84

Source: Department of Toxic Substances Control

Telephone: 916-255-3628 Last EDR Contact: 04/28/2022

Next Scheduled EDR Contact: 08/01/2022 Data Release Frequency: Varies

Financial Assurance 2: Financial Assurance Information Listing

A listing of financial assurance information for solid waste facilities. Financial assurance is intended to ensure that resources are available to pay for the cost of closure, post-closure care, and corrective measures if the owner or operator of a regulated facility is unable or unwilling to pay.

Date of Government Version: 02/23/2022 Date Data Arrived at EDR: 02/24/2022 Date Made Active in Reports: 05/18/2022

Number of Days to Update: 83

Source: California Integrated Waste Management Board

Telephone: 916-341-6066 Last EDR Contact: 05/19/2022

Next Scheduled EDR Contact: 08/22/2022 Data Release Frequency: Varies

HAZNET: Facility and Manifest Data

Facility and Manifest Data. The data is extracted from the copies of hazardous waste manifests received each year by the DTSC. The annual volume of manifests is typically 700,000 - 1,000,000 annually, representing approximately 350,000 - 500,000 shipments. Data are from the manifests submitted without correction, and therefore many contain some invalid values for data elements such as generator ID, TSD ID, waste category, and disposal method. This database begins with calendar year 1993.

Date of Government Version: 12/31/2019 Date Data Arrived at EDR: 04/15/2020 Date Made Active in Reports: 07/02/2020

Number of Days to Update: 78

Source: California Environmental Protection Agency

Telephone: 916-255-1136 Last EDR Contact: 04/08/2022

Next Scheduled EDR Contact: 07/18/2022 Data Release Frequency: Annually

ICE: ICE

Contains data pertaining to the Permitted Facilities with Inspections / Enforcements sites tracked in Envirostor.

Date of Government Version: 02/14/2022 Date Data Arrived at EDR: 02/15/2022 Date Made Active in Reports: 05/12/2022

Number of Days to Update: 86

Source: Department of Toxic Subsances Control

Telephone: 877-786-9427 Last EDR Contact: 05/17/2022

Next Scheduled EDR Contact: 08/29/2022 Data Release Frequency: Quarterly

HIST CORTESE: Hazardous Waste & Substance Site List

The sites for the list are designated by the State Water Resource Control Board [LUST], the Integrated Waste Board [SWF/LS], and the Department of Toxic Substances Control [CALSITES]. This listing is no longer updated by the state agency.

Date of Government Version: 04/01/2001 Date Data Arrived at EDR: 01/22/2009 Date Made Active in Reports: 04/08/2009

Number of Days to Update: 76

Source: Department of Toxic Substances Control

Telephone: 916-323-3400 Last EDR Contact: 01/22/2009 Next Scheduled EDR Contact: N/A

Data Release Frequency: No Update Planned

HWP: EnviroStor Permitted Facilities Listing

Detailed information on permitted hazardous waste facilities and corrective action ("cleanups") tracked in EnviroStor.

Date of Government Version: 02/14/2022 Date Data Arrived at EDR: 02/15/2022 Date Made Active in Reports: 05/12/2022

Number of Days to Update: 86

Source: Department of Toxic Substances Control

Telephone: 916-323-3400 Last EDR Contact: 05/17/2022

Next Scheduled EDR Contact: 08/29/2022 Data Release Frequency: Quarterly

HWT: Registered Hazardous Waste Transporter Database

A listing of hazardous waste transporters. In California, unless specifically exempted, it is unlawful for any person to transport hazardous wastes unless the person holds a valid registration issued by DTSC. A hazardous waste transporter registration is valid for one year and is assigned a unique registration number.

Date of Government Version: 01/03/2022 Date Data Arrived at EDR: 01/04/2022 Date Made Active in Reports: 03/18/2022

Number of Days to Update: 73

Source: Department of Toxic Substances Control

Telephone: 916-440-7145 Last EDR Contact: 04/05/2022

Next Scheduled EDR Contact: 07/18/2022 Data Release Frequency: Quarterly

MINES: Mines Site Location Listing

A listing of mine site locations from the Office of Mine Reclamation.

Date of Government Version: 12/06/2021 Date Data Arrived at EDR: 12/07/2021 Date Made Active in Reports: 02/23/2022

Number of Days to Update: 78

Source: Department of Conservation Telephone: 916-322-1080

Last EDR Contact: 03/08/2022

Next Scheduled EDR Contact: 06/20/2022 Data Release Frequency: Quarterly

MWMP: Medical Waste Management Program Listing

The Medical Waste Management Program (MWMP) ensures the proper handling and disposal of medical waste by permitting and inspecting medical waste Offsite Treatment Facilities (PDF) and Transfer Stations (PDF) throughout the

state. MWMP also oversees all Medical Waste Transporters.

Date of Government Version: 11/18/2021 Date Data Arrived at EDR: 11/30/2021 Date Made Active in Reports: 02/17/2022

Number of Days to Update: 79

Source: Department of Public Health

Telephone: 916-558-1784 Last EDR Contact: 02/28/2022

Next Scheduled EDR Contact: 06/13/2022 Data Release Frequency: Varies

NPDES: NPDES Permits Listing

A listing of NPDES permits, including stormwater.

Date of Government Version: 02/07/2022 Date Data Arrived at EDR: 02/08/2022 Date Made Active in Reports: 05/05/2022

Number of Days to Update: 86

Source: State Water Resources Control Board

Telephone: 916-445-9379 Last EDR Contact: 05/09/2022

Next Scheduled EDR Contact: 08/22/2022 Data Release Frequency: Quarterly

PEST LIC: Pesticide Regulation Licenses Listing

A listing of licenses and certificates issued by the Department of Pesticide Regulation. The DPR issues licenses and/or certificates to: Persons and businesses that apply or sell pesticides; Pest control dealers and brokers; Persons who advise on agricultural pesticide applications.

Date of Government Version: 11/30/2021 Date Data Arrived at EDR: 11/30/2021 Date Made Active in Reports: 02/17/2022

Number of Days to Update: 79

Source: Department of Pesticide Regulation

Telephone: 916-445-4038 Last EDR Contact: 02/28/2022

Next Scheduled EDR Contact: 06/13/2022 Data Release Frequency: Quarterly

PROC: Certified Processors Database A listing of certified processors.

> Date of Government Version: 11/29/2021 Date Data Arrived at EDR: 11/29/2021 Date Made Active in Reports: 02/11/2022

Number of Days to Update: 74

Source: Department of Conservation

Telephone: 916-323-3836 Last EDR Contact: 03/08/2022

Next Scheduled EDR Contact: 06/20/2022 Data Release Frequency: Quarterly

NOTIFY 65: Proposition 65 Records

Listings of all Proposition 65 incidents reported to counties by the State Water Resources Control Board and the Regional Water Quality Control Board. This database is no longer updated by the reporting agency.

Date of Government Version: 12/13/2021 Date Data Arrived at EDR: 12/14/2021 Date Made Active in Reports: 03/03/2022

Number of Days to Update: 79

Source: State Water Resources Control Board

Telephone: 916-445-3846 Last EDR Contact: 03/09/2022

Next Scheduled EDR Contact: 06/26/2022 Data Release Frequency: No Update Planned

UIC: UIC Listing

A listing of wells identified as underground injection wells, in the California Oil and Gas Wells database.

Date of Government Version: 12/03/2021 Date Data Arrived at EDR: 12/07/2021 Date Made Active in Reports: 02/24/2022

Number of Days to Update: 79

Source: Deaprtment of Conservation

Telephone: 916-445-2408 Last EDR Contact: 03/08/2022

Next Scheduled EDR Contact: 06/20/2022 Data Release Frequency: Varies

UIC GEO: Underground Injection Control Sites (GEOTRACKER)

Underground control injection sites

Date of Government Version: 12/06/2021 Date Data Arrived at EDR: 12/07/2021 Date Made Active in Reports: 02/23/2022

Number of Days to Update: 78

Source: State Water Resource Control Board

Telephone: 866-480-1028 Last EDR Contact: 05/23/2022

Next Scheduled EDR Contact: 06/20/2022

Data Release Frequency: Varies

WASTEWATER PITS: Oil Wastewater Pits Listing

Water officials discovered that oil producers have been dumping chemical-laden wastewater into hundreds of unlined pits that are operating without proper permits. Inspections completed by the Central Valley Regional Water Quality Control Board revealed the existence of previously unidentified waste sites. The water boards review found that more than one-third of the region's active disposal pits are operating without permission.

Date of Government Version: 02/11/2021 Date Data Arrived at EDR: 07/01/2021 Date Made Active in Reports: 09/29/2021

Number of Days to Update: 90

Source: RWQCB, Central Valley Region

Telephone: 559-445-5577 Last EDR Contact: 04/08/2022

Next Scheduled EDR Contact: 07/18/2022

Data Release Frequency: Varies

WDS: Waste Discharge System

Sites which have been issued waste discharge requirements.

Date of Government Version: 06/19/2007 Date Data Arrived at EDR: 06/20/2007 Date Made Active in Reports: 06/29/2007

Number of Days to Update: 9

Source: State Water Resources Control Board

Telephone: 916-341-5227 Last EDR Contact: 05/12/2022

Next Scheduled EDR Contact: 08/29/2022 Data Release Frequency: No Update Planned

WIP: Well Investigation Program Case List

Well Investigation Program case in the San Gabriel and San Fernando Valley area.

Date of Government Version: 07/03/2009 Date Data Arrived at EDR: 07/21/2009 Date Made Active in Reports: 08/03/2009

Number of Days to Update: 13

Source: Los Angeles Water Quality Control Board

Telephone: 213-576-6726 Last EDR Contact: 03/16/2022

Next Scheduled EDR Contact: 07/04/2022 Data Release Frequency: No Update Planned

MILITARY PRIV SITES: Military Privatized Sites (GEOTRACKER)

Military privatized sites

Date of Government Version: 12/06/2021 Date Data Arrived at EDR: 12/07/2021 Date Made Active in Reports: 02/23/2022

Number of Days to Update: 78

Source: State Water Resources Control Board

Telephone: 866-480-1028 Last EDR Contact: 05/23/2022

Next Scheduled EDR Contact: 06/20/2022

Data Release Frequency: Varies

PROJECT: Project Sites (GEOTRACKER)

Projects sites

Date of Government Version: 12/06/2021 Date Data Arrived at EDR: 12/07/2021 Date Made Active in Reports: 02/23/2022

Number of Days to Update: 78

Source: State Water Resources Control Board

Telephone: 866-480-1028 Last EDR Contact: 05/23/2022

Next Scheduled EDR Contact: 06/20/2022 Data Release Frequency: Varies

WDR: Waste Discharge Requirements Listing

In general, the Waste Discharge Requirements (WDRs) Program (sometimes also referred to as the "Non Chapter 15 (Non 15) Program") regulates point discharges that are exempt pursuant to Subsection 20090 of Title 27 and not subject to the Federal Water Pollution Control Act. Exemptions from Title 27 may be granted for nine categories of discharges (e.g., sewage, wastewater, etc.) that meet, and continue to meet, the preconditions listed for each specific exemption. The scope of the WDRs Program also includes the discharge of wastes classified as inert, pursuant to section 20230 of Title 27.

Date of Government Version: 12/06/2021 Date Data Arrived at EDR: 12/07/2021 Date Made Active in Reports: 02/23/2022

Number of Days to Update: 78

Source: State Water Resources Control Board

Telephone: 916-341-5810 Last EDR Contact: 03/08/2022

Next Scheduled EDR Contact: 06/20/2022 Data Release Frequency: Quarterly

CIWQS: California Integrated Water Quality System

The California Integrated Water Quality System (CIWQS) is a computer system used by the State and Regional Water Quality Control Boards to track information about places of environmental interest, manage permits and other orders, track inspections, and manage violations and enforcement activities.

Date of Government Version: 11/30/2021 Date Data Arrived at EDR: 11/30/2021 Date Made Active in Reports: 02/16/2022

Number of Days to Update: 78

Source: State Water Resources Control Board

Telephone: 866-794-4977 Last EDR Contact: 02/28/2022

Next Scheduled EDR Contact: 06/13/2022

Data Release Frequency: Varies

CERS: CalEPA Regulated Site Portal Data

The CalEPA Regulated Site Portal database combines data about environmentally regulated sites and facilities in California into a single database. It combines data from a variety of state and federal databases, and provides an overview of regulated activities across the spectrum of environmental programs for any given location in California. These activities include hazardous materials and waste, state and federal cleanups, impacted ground and surface waters, and toxic materials

Date of Government Version: 01/18/2022 Date Data Arrived at EDR: 01/19/2022 Date Made Active in Reports: 04/08/2022

Number of Days to Update: 79

Source: California Environmental Protection Agency

Telephone: 916-323-2514 Last EDR Contact: 04/19/2022

Next Scheduled EDR Contact: 08/01/2022 Data Release Frequency: Varies

NON-CASE INFO: Non-Case Information Sites (GEOTRACKER)

Non-Case Information sites

Date of Government Version: 12/06/2021 Date Data Arrived at EDR: 12/07/2021 Date Made Active in Reports: 02/23/2022

Number of Days to Update: 78

Source: State Water Resources Control Board

Telephone: 866-480-1028 Last EDR Contact: 05/23/2022

Next Scheduled EDR Contact: 06/20/2022 Data Release Frequency: Varies

OTHER OIL GAS: Other Oil & Gas Projects Sites (GEOTRACKER)

Other Oil & Gas Projects sites

Date of Government Version: 12/06/2021 Date Data Arrived at EDR: 12/07/2021 Date Made Active in Reports: 02/23/2022

Number of Days to Update: 78

Source: State Water Resources Control Board

Telephone: 866-480-1028 Last EDR Contact: 05/23/2022

Next Scheduled EDR Contact: 06/20/2022

Data Release Frequency: Varies

PROD WATER PONDS: Produced Water Ponds Sites (GEOTRACKER)

Produced water ponds sites

Date of Government Version: 12/06/2021 Date Data Arrived at EDR: 12/07/2021 Date Made Active in Reports: 02/23/2022

Number of Days to Update: 78

Source: State Water Resources Control Board

Telephone: 866-480-1028 Last EDR Contact: 05/23/2022

Next Scheduled EDR Contact: 06/20/2022 Data Release Frequency: Varies

SAMPLING POINT: Sampling Point? Public Sites (GEOTRACKER)

Sampling point - public sites

Date of Government Version: 12/06/2021 Date Data Arrived at EDR: 12/07/2021 Date Made Active in Reports: 02/23/2022

Number of Days to Update: 78

Source: State Water Resources Control Board

Telephone: 866-480-1028 Last EDR Contact: 05/23/2022

Next Scheduled EDR Contact: 06/20/2022

Data Release Frequency: Varies

WELL STIM PROJ: Well Stimulation Project (GEOTRACKER)

Includes areas of groundwater monitoring plans, a depiction of the monitoring network, and the facilities, boundaries, and subsurface characteristics of the oilfield and the features (oil and gas wells, produced water ponds, UIC

wells, water supply wells, etc?) being monitored

Date of Government Version: 12/06/2021 Date Data Arrived at EDR: 12/07/2021 Date Made Active in Reports: 02/23/2022

Number of Days to Update: 78

Source: State Water Resources Control Board

Telephone: 866-480-1028 Last EDR Contact: 05/23/2022

Next Scheduled EDR Contact: 06/20/2022

Data Release Frequency: Varies

PCS: Permit Compliance System

PCS is a computerized management information system that contains data on National Pollutant Discharge Elimination System (NPDES) permit holding facilities. PCS tracks the permit, compliance, and enforcement status of NPDES

facilities.

Date of Government Version: 07/14/2011 Date Data Arrived at EDR: 08/05/2011 Date Made Active in Reports: 09/29/2011

Number of Days to Update: 55

Source: EPA, Office of Water Telephone: 202-564-2496 Last EDR Contact: 03/31/2022

Next Scheduled EDR Contact: 07/18/2022 Data Release Frequency: Semi-Annually

HWTS: Hazardous Waste Tracking System

DTSC maintains the Hazardous Waste Tracking System that stores ID number information since the early 1980s and manifest data since 1993. The system collects both manifest copies from the generator and destination facility.

Date of Government Version: 04/05/2022 Date Data Arrived at EDR: 04/05/2022 Date Made Active in Reports: 04/26/2022

Number of Days to Update: 21

Source: Department of Toxic Substances Control

Telephone: 916-324-2444 Last EDR Contact: 04/05/2022

Next Scheduled EDR Contact: 07/18/2022 Data Release Frequency: Varies

MINES MRDS: Mineral Resources Data System

Mineral Resources Data System

Date of Government Version: 04/06/2018 Date Data Arrived at EDR: 10/21/2019 Date Made Active in Reports: 10/24/2019

Number of Days to Update: 3

Source: USGS

Telephone: 703-648-6533 Last EDR Contact: 02/24/2022

Next Scheduled EDR Contact: 06/06/2022

Data Release Frequency: Varies

PCS ENF: Enforcement data

No description is available for this data

Date of Government Version: 12/31/2014 Date Data Arrived at EDR: 02/05/2015 Date Made Active in Reports: 03/06/2015

Number of Days to Update: 29

Source: EPA

Telephone: 202-564-2497 Last EDR Contact: 03/31/2022

Next Scheduled EDR Contact: 07/18/2022 Data Release Frequency: Varies

PCS INACTIVE: Listing of Inactive PCS Permits

An inactive permit is a facility that has shut down or is no longer discharging.

Date of Government Version: 11/05/2014 Date Data Arrived at EDR: 01/06/2015 Date Made Active in Reports: 05/06/2015

Number of Days to Update: 120

Source: EPA

Telephone: 202-564-2496 Last EDR Contact: 03/31/2022

Next Scheduled EDR Contact: 07/18/2022 Data Release Frequency: Semi-Annually

EDR HIGH RISK HISTORICAL RECORDS

EDR Exclusive Records

EDR MGP: EDR Proprietary Manufactured Gas Plants

The EDR Proprietary Manufactured Gas Plant Database includes records of coal gas plants (manufactured gas plants) compiled by EDR's researchers. Manufactured gas sites were used in the United States from the 1800's to 1950's to produce a gas that could be distributed and used as fuel. These plants used whale oil, rosin, coal, or a mixture of coal, oil, and water that also produced a significant amount of waste. Many of the byproducts of the gas production, such as coal tar (oily waste containing volatile and non-volatile chemicals), sludges, oils and other compounds are potentially hazardous to human health and the environment. The byproduct from this process was frequently disposed of directly at the plant site and can remain or spread slowly, serving as a continuous source of soil and groundwater contamination.

Date of Government Version: N/A Source: EDR, Inc.
Date Data Arrived at EDR: N/A Telephone: N/A
Date Made Active in Reports: N/A Last EDR Contact: N/A

Number of Days to Update: N/A Next Scheduled EDR Contact: N/A

Data Release Frequency: No Update Planned

EDR Hist Auto: EDR Exclusive Historical Auto Stations

EDR has searched selected national collections of business directories and has collected listings of potential gas station/filling station/service station sites that were available to EDR researchers. EDR's review was limited to those categories of sources that might, in EDR's opinion, include gas station/filling station/service station establishments. The categories reviewed included, but were not limited to gas, gas station, gasoline station, filling station, auto, automobile repair, auto service station, service station, etc. This database falls within a category of information EDR classifies as "High Risk Historical Records", or HRHR. EDR's HRHR effort presents unique and sometimes proprietary data about past sites and operations that typically create environmental concerns, but may not show up in current government records searches.

Date of Government Version: N/A Source: EDR, Inc.

Date Data Arrived at EDR: N/A Telephone: N/A

Date Made Active in Reports: N/A Last EDR Contact: N/A

Number of Days to Update: N/A Next Scheduled EDR Contact: N/A Data Release Frequency: Varies

EDR Hist Cleaner: EDR Exclusive Historical Cleaners

EDR has searched selected national collections of business directories and has collected listings of potential dry cleaner sites that were available to EDR researchers. EDR's review was limited to those categories of sources that might, in EDR's opinion, include dry cleaning establishments. The categories reviewed included, but were not limited to dry cleaners, cleaners, laundry, laundromat, cleaning/laundry, wash & dry etc. This database falls within a category of information EDR classifies as "High Risk Historical Records", or HRHR. EDR's HRHR effort presents unique and sometimes proprietary data about past sites and operations that typically create environmental concerns, but may not show up in current government records searches.

Date of Government Version: N/A
Date Data Arrived at EDR: N/A
Date Made Active in Reports: N/A
Number of Days to Update: N/A

Source: EDR, Inc.
Telephone: N/A
Last EDR Contact: N/A

Next Scheduled EDR Contact: N/A Data Release Frequency: Varies

EDR RECOVERED GOVERNMENT ARCHIVES

Exclusive Recovered Govt. Archives

RGA LF: Recovered Government Archive Solid Waste Facilities List

The EDR Recovered Government Archive Landfill database provides a list of landfills derived from historical databases and includes many records that no longer appear in current government lists. Compiled from Records formerly available from the Department of Resources Recycling and Recovery in California.

Date of Government Version: N/A
Date Data Arrived at EDR: 07/01/2013
Date Made Active in Reports: 01/13/2014
Number of Days to Update: 196

Source: Department of Resources Recycling and Recovery Telephone: N/A Last EDR Contact: 06/01/2012

Next Scheduled EDR Contact: N/A
Data Release Frequency: Varies

RGA LUST: Recovered Government Archive Leaking Underground Storage Tank

The EDR Recovered Government Archive Leaking Underground Storage Tank database provides a list of LUST incidents derived from historical databases and includes many records that no longer appear in current government lists. Compiled from Records formerly available from the State Water Resources Control Board in California.

Date of Government Version: N/A
Date Data Arrived at EDR: 07/01/2013
Date Made Active in Reports: 12/30/2013
Number of Days to Update: 182

Source: State Water Resources Control Board

Telephone: N/A

Last EDR Contact: 06/01/2012 Next Scheduled EDR Contact: N/A Data Release Frequency: Varies

COUNTY RECORDS

ALAMEDA COUNTY:

CS ALAMEDA: Contaminated Sites

A listing of contaminated sites overseen by the Toxic Release Program (oil and groundwater contamination from chemical releases and spills) and the Leaking Underground Storage Tank Program (soil and ground water contamination from leaking petroleum USTs).

Date of Government Version: 01/09/2019 Date Data Arrived at EDR: 01/11/2019 Date Made Active in Reports: 03/05/2019

Source: Alameda County Environmental Health Services

Telephone: 510-567-6700 Last EDR Contact: 03/31/2022

Number of Days to Update: 53 Next Scheduled EDR Contact: 07/18/2022
Data Release Frequency: Semi-Annually

UST ALAMEDA: Underground Tanks

Underground storage tank sites located in Alameda county.

Date of Government Version: 12/28/2021 Date Data Arrived at EDR: 12/28/2021 Date Made Active in Reports: 03/18/2022 Number of Days to Update: 80 Source: Alameda County Environmental Health Services

Telephone: 510-567-6700 Last EDR Contact: 04/28/2022

Next Scheduled EDR Contact: 07/18/2022 Data Release Frequency: Semi-Annually

AMADOR COUNTY:

CUPA AMADOR: CUPA Facility List

Cupa Facility List

Date of Government Version: 02/04/2022 Date Data Arrived at EDR: 02/04/2022 Date Made Active in Reports: 05/02/2022

Number of Days to Update: 87

Source: Amador County Environmental Health

Telephone: 209-223-6439 Last EDR Contact: 05/12/2022

Next Scheduled EDR Contact: 08/15/2022

Data Release Frequency: Varies

BUTTE COUNTY:

CUPA BUTTE: CUPA Facility Listing

Cupa facility list.

Date of Government Version: 04/21/2017 Date Data Arrived at EDR: 04/25/2017 Date Made Active in Reports: 08/09/2017

Number of Days to Update: 106

Source: Public Health Department Telephone: 530-538-7149 Last EDR Contact: 03/31/2022

Next Scheduled EDR Contact: 07/18/2022 Data Release Frequency: No Update Planned

CALVERAS COUNTY:

CUPA CALVERAS: CUPA Facility Listing

Cupa Facility Listing

Date of Government Version: 12/28/2021 Date Data Arrived at EDR: 12/28/2021 Date Made Active in Reports: 03/18/2022

Number of Days to Update: 80

Source: Calveras County Environmental Health

Telephone: 209-754-6399 Last EDR Contact: 03/17/2022

Next Scheduled EDR Contact: 07/04/2022 Data Release Frequency: Quarterly

COLUSA COUNTY:

CUPA COLUSA: CUPA Facility List

Cupa facility list.

Date of Government Version: 04/06/2020 Date Data Arrived at EDR: 04/23/2020 Date Made Active in Reports: 07/10/2020

Number of Days to Update: 78

Source: Health & Human Services Telephone: 530-458-0396 Last EDR Contact: 04/28/2022

Next Scheduled EDR Contact: 08/15/2022 Data Release Frequency: Semi-Annually

CONTRA COSTA COUNTY:

SL CONTRA COSTA: Site List

List includes sites from the underground tank, hazardous waste generator and business plan/2185 programs.

Date of Government Version: 01/24/2022 Date Data Arrived at EDR: 01/25/2022 Date Made Active in Reports: 04/14/2022

Number of Days to Update: 79

Source: Contra Costa Health Services Department

Telephone: 925-646-2286 Last EDR Contact: 04/21/2022

Next Scheduled EDR Contact: 08/08/2022 Data Release Frequency: Semi-Annually

DEL NORTE COUNTY:

CUPA DEL NORTE: CUPA Facility List

Cupa Facility list

Date of Government Version: 01/10/2022 Date Data Arrived at EDR: 01/26/2022 Date Made Active in Reports: 04/14/2022

Number of Days to Update: 78

Source: Del Norte County Environmental Health Division

Telephone: 707-465-0426 Last EDR Contact: 05/04/2022

Next Scheduled EDR Contact: 08/08/2022 Data Release Frequency: Varies

EL DORADO COUNTY:

CUPA EL DORADO: CUPA Facility List

CUPA facility list.

Date of Government Version: 02/16/2022 Date Data Arrived at EDR: 02/17/2022 Date Made Active in Reports: 05/10/2022

Number of Days to Update: 82

Source: El Dorado County Environmental Management Department

Telephone: 530-621-6623 Last EDR Contact: 05/19/2022

Next Scheduled EDR Contact: 08/08/2022

Data Release Frequency: Varies

FRESNO COUNTY:

CUPA FRESNO: CUPA Resources List

Certified Unified Program Agency. CUPA's are responsible for implementing a unified hazardous materials and hazardous waste management regulatory program. The agency provides oversight of businesses that deal with hazardous materials, operate underground storage tanks or aboveground storage tanks.

Date of Government Version: 06/28/2021 Date Data Arrived at EDR: 12/21/2021 Date Made Active in Reports: 03/03/2022

Number of Days to Update: 72

Source: Dept. of Community Health Telephone: 559-445-3271 Last EDR Contact: 03/31/2022

Next Scheduled EDR Contact: 07/11/2022 Data Release Frequency: Semi-Annually

GLENN COUNTY:

CUPA GLENN: CUPA Facility List

Cupa facility list

Date of Government Version: 01/22/2018 Date Data Arrived at EDR: 01/24/2018 Date Made Active in Reports: 03/14/2018

Number of Days to Update: 49

Source: Glenn County Air Pollution Control District

Telephone: 830-934-6500 Last EDR Contact: 04/14/2022

Next Scheduled EDR Contact: 08/01/2022 Data Release Frequency: No Update Planned

HUMBOLDT COUNTY:

CUPA HUMBOLDT: CUPA Facility List

CUPA facility list.

Date of Government Version: 08/12/2021 Date Data Arrived at EDR: 08/12/2021 Date Made Active in Reports: 11/08/2021

Number of Days to Update: 88

Source: Humboldt County Environmental Health

Telephone: N/A

Last EDR Contact: 05/12/2022

Next Scheduled EDR Contact: 08/29/2022 Data Release Frequency: Semi-Annually

IMPERIAL COUNTY:

CUPA IMPERIAL: CUPA Facility List

Cupa facility list.

Date of Government Version: 01/13/2022 Date Data Arrived at EDR: 01/14/2022 Date Made Active in Reports: 04/06/2022

Number of Days to Update: 82

Source: San Diego Border Field Office

Telephone: 760-339-2777 Last EDR Contact: 04/18/2022

Next Scheduled EDR Contact: 08/01/2022

Data Release Frequency: Varies

INYO COUNTY:

CUPA INYO: CUPA Facility List

Cupa facility list.

Date of Government Version: 04/02/2018 Date Data Arrived at EDR: 04/03/2018 Date Made Active in Reports: 06/14/2018

Number of Days to Update: 72

Source: Inyo County Environmental Health Services

Telephone: 760-878-0238 Last EDR Contact: 05/12/2022

Next Scheduled EDR Contact: 08/29/2022

Data Release Frequency: Varies

KERN COUNTY:

CUPA KERN: CUPA Facility List

A listing of sites included in the Kern County Hazardous Material Business Plan.

Date of Government Version: 02/10/2022 Date Data Arrived at EDR: 02/11/2022 Date Made Active in Reports: 05/04/2022

Number of Days to Update: 82

Source: Kern County Public Health Telephone: 661-321-3000 Last EDR Contact: 04/28/2022

Next Scheduled EDR Contact: 08/15/2022 Data Release Frequency: Varies

UST KERN: Underground Storage Tank Sites & Tank Listing

Kern County Sites and Tanks Listing.

Date of Government Version: 02/10/2022 Date Data Arrived at EDR: 02/11/2022 Date Made Active in Reports: 05/04/2022

Number of Days to Update: 82

Source: Kern County Environment Health Services Department

Telephone: 661-862-8700 Last EDR Contact: 04/28/2022

Next Scheduled EDR Contact: 08/15/2022 Data Release Frequency: Quarterly

KINGS COUNTY:

CUPA KINGS: CUPA Facility List

A listing of sites included in the county's Certified Unified Program Agency database. California's Secretary for Environmental Protection established the unified hazardous materials and hazardous waste regulatory program as required by chapter 6.11 of the California Health and Safety Code. The Unified Program consolidates the administration, permits, inspections, and enforcement activities.

Date of Government Version: 12/03/2020 Date Data Arrived at EDR: 01/26/2021 Date Made Active in Reports: 04/14/2021

Number of Days to Update: 78

Source: Kings County Department of Public Health

Telephone: 559-584-1411 Last EDR Contact: 05/12/2022

Next Scheduled EDR Contact: 08/29/2022

Data Release Frequency: Varies

LAKE COUNTY:

CUPA LAKE: CUPA Facility List

Cupa facility list

Date of Government Version: 02/10/2022 Date Data Arrived at EDR: 02/11/2022 Date Made Active in Reports: 05/04/2022

Number of Days to Update: 82

Source: Lake County Environmental Health

Telephone: 707-263-1164 Last EDR Contact: 04/11/2022

Next Scheduled EDR Contact: 07/25/2022 Data Release Frequency: Varies

LASSEN COUNTY:

CUPA LASSEN: CUPA Facility List

Cupa facility list

Date of Government Version: 07/31/2020 Date Data Arrived at EDR: 08/21/2020 Date Made Active in Reports: 11/09/2020

Number of Days to Update: 80

Source: Lassen County Environmental Health

Telephone: 530-251-8528 Last EDR Contact: 04/14/2022

Next Scheduled EDR Contact: 08/01/2022

Data Release Frequency: Varies

LOS ANGELES COUNTY:

AOCONCERN: Key Areas of Concerns in Los Angeles County

San Gabriel Valley areas where VOC contamination is at or above the MCL as designated by region 9 EPA office. Date of Government Version: 3/30/2009 Exide Site area is a cleanup plan of lead-impacted soil surrounding the former

Exide Facility as designated by the DTSC. Date of Government Version: 7/17/2017

Date of Government Version: 03/30/2009 Date Data Arrived at EDR: 03/31/2009 Date Made Active in Reports: 10/23/2009

Number of Days to Update: 206

Source: N/A Telephone: N/A

Last EDR Contact: 03/10/2022

Next Scheduled EDR Contact: 06/27/2022 Data Release Frequency: No Update Planned

HMS LOS ANGELES: HMS: Street Number List

Industrial Waste and Underground Storage Tank Sites.

Date of Government Version: 04/04/2022 Date Data Arrived at EDR: 04/05/2022 Date Made Active in Reports: 04/13/2022

Number of Days to Update: 8

Source: Department of Public Works

Telephone: 626-458-3517 Last EDR Contact: 04/04/2022

Next Scheduled EDR Contact: 07/18/2022 Data Release Frequency: Semi-Annually

LF LOS ANGELES: List of Solid Waste Facilities Solid Waste Facilities in Los Angeles County.

> Date of Government Version: 01/10/2022 Date Data Arrived at EDR: 01/11/2022 Date Made Active in Reports: 04/04/2022

Number of Days to Update: 83

Source: La County Department of Public Works

Telephone: 818-458-5185 Last EDR Contact: 04/12/2022

Next Scheduled EDR Contact: 07/25/2022

Data Release Frequency: Varies

LF LOS ANGELES CITY: City of Los Angeles Landfills

Landfills owned and maintained by the City of Los Angeles.

Date of Government Version: 01/01/2022 Date Data Arrived at EDR: 01/21/2022 Date Made Active in Reports: 04/11/2022

Number of Days to Update: 80

Source: Engineering & Construction Division

Telephone: 213-473-7869 Last EDR Contact: 04/08/2022

Next Scheduled EDR Contact: 07/25/2022

Data Release Frequency: Varies

LOS ANGELES AST: Active & Inactive AST Inventory

A listing of active & inactive above ground petroleum storage tank site locations, located in the City of Los Angeles.

Date of Government Version: 06/01/2019 Date Data Arrived at EDR: 06/25/2019 Date Made Active in Reports: 08/22/2019

Number of Days to Update: 58

Source: Los Angeles Fire Department

Telephone: 213-978-3800 Last EDR Contact: 03/23/2022

Next Scheduled EDR Contact: 07/04/2022 Data Release Frequency: Varies

LOS ANGELES CO LF METHANE: Methane Producing Landfills

This data was created on April 30, 2012 to represent known disposal sites in Los Angeles County that may produce and emanate methane gas. The shapefile contains disposal sites within Los Angeles County that once accepted degradable refuse material. Information used to create this data was extracted from a landfill survey performed by County Engineers (Major Waste System Map, 1973) as well as historical records from CalRecycle, Regional Water Quality Control Board, and Los Angeles County Department of Public Health

Date of Government Version: 01/10/2022 Date Data Arrived at EDR: 01/12/2022 Date Made Active in Reports: 04/04/2022

Number of Days to Update: 82

Source: Los Angeles County Department of Public Works

Telephone: 626-458-6973 Last EDR Contact: 04/13/2022

Next Scheduled EDR Contact: 07/25/2022 Data Release Frequency: No Update Planned

LOS ANGELES HM: Active & Inactive Hazardous Materials Inventory

A listing of active & inactive hazardous materials facility locations, located in the City of Los Angeles.

Date of Government Version: 04/19/2021 Date Data Arrived at EDR: 06/17/2021 Date Made Active in Reports: 06/28/2021

Number of Days to Update: 11

Source: Los Angeles Fire Department

Telephone: 213-978-3800 Last EDR Contact: 03/21/2022

Next Scheduled EDR Contact: 07/04/2022 Data Release Frequency: Varies

LOS ANGELES UST: Active & Inactive UST Inventory

A listing of active & inactive underground storage tank site locations and underground storage tank historical sites, located in the City of Los Angeles.

Date of Government Version: 04/19/2021 Date Data Arrived at EDR: 06/17/2021 Date Made Active in Reports: 09/14/2021

Number of Days to Update: 89

Source: Los Angeles Fire Department

Telephone: 213-978-3800 Last EDR Contact: 03/21/2022

Next Scheduled EDR Contact: 07/04/2022

Data Release Frequency: Varies

SITE MIT LOS ANGELES: Site Mitigation List

Industrial sites that have had some sort of spill or complaint.

Date of Government Version: 05/26/2021 Date Data Arrived at EDR: 07/09/2021 Date Made Active in Reports: 09/29/2021

Number of Days to Update: 82

Source: Community Health Services

Telephone: 323-890-7806 Last EDR Contact: 04/14/2022

Next Scheduled EDR Contact: 07/25/2022 Data Release Frequency: Annually

UST EL SEGUNDO: City of El Segundo Underground Storage Tank

Underground storage tank sites located in El Segundo city.

Date of Government Version: 01/21/2017 Date Data Arrived at EDR: 04/19/2017 Date Made Active in Reports: 05/10/2017

Number of Days to Update: 21

Source: City of El Segundo Fire Department

Telephone: 310-524-2236 Last EDR Contact: 04/08/2022

Next Scheduled EDR Contact: 07/25/2022 Data Release Frequency: No Update Planned

UST LONG BEACH: City of Long Beach Underground Storage Tank
Underground storage tank sites located in the city of Long Beach.

Date of Government Version: 04/22/2019 Date Data Arrived at EDR: 04/23/2019 Date Made Active in Reports: 06/27/2019

Number of Days to Update: 65

Source: City of Long Beach Fire Department

Telephone: 562-570-2563 Last EDR Contact: 04/14/2022

Next Scheduled EDR Contact: 08/01/2022 Data Release Frequency: Varies

UST TORRANCE: City of Torrance Underground Storage Tank
Underground storage tank sites located in the city of Torrance.

Date of Government Version: 02/02/2021 Date Data Arrived at EDR: 04/28/2021 Date Made Active in Reports: 07/13/2021

Number of Days to Update: 76

Source: City of Torrance Fire Department

Telephone: 310-618-2973 Last EDR Contact: 04/18/2022

Next Scheduled EDR Contact: 08/01/2022 Data Release Frequency: Semi-Annually

MADERA COUNTY:

CUPA MADERA: CUPA Facility List

A listing of sites included in the county's Certified Unified Program Agency database. California's Secretary for Environmental Protection established the unified hazardous materials and hazardous waste regulatory program as required by chapter 6.11 of the California Health and Safety Code. The Unified Program consolidates the administration, permits, inspections, and enforcement activities.

Date of Government Version: 08/10/2020 Date Data Arrived at EDR: 08/12/2020 Date Made Active in Reports: 10/23/2020

Number of Days to Update: 72

Source: Madera County Environmental Health

Telephone: 559-675-7823 Last EDR Contact: 05/12/2022

Next Scheduled EDR Contact: 08/29/2022

Data Release Frequency: Varies

MARIN COUNTY:

UST MARIN: Underground Storage Tank Sites Currently permitted USTs in Marin County.

> Date of Government Version: 09/26/2018 Date Data Arrived at EDR: 10/04/2018 Date Made Active in Reports: 11/02/2018

Number of Days to Update: 29

Source: Public Works Department Waste Management

Telephone: 415-473-6647 Last EDR Contact: 03/23/2022

Next Scheduled EDR Contact: 07/11/2022 Data Release Frequency: Semi-Annually

MENDOCINO COUNTY:

UST MENDOCINO: Mendocino County UST Database

A listing of underground storage tank locations in Mendocino County.

Date of Government Version: 09/22/2021 Date Data Arrived at EDR: 11/18/2021 Date Made Active in Reports: 11/22/2021

Number of Days to Update: 4

Source: Department of Public Health

Telephone: 707-463-4466 Last EDR Contact: 05/19/2022

Next Scheduled EDR Contact: 09/05/2022 Data Release Frequency: Annually

MERCED COUNTY:

CUPA MERCED: CUPA Facility List

CUPA facility list.

Date of Government Version: 02/15/2022 Date Data Arrived at EDR: 02/17/2022 Date Made Active in Reports: 05/11/2022

Number of Days to Update: 83

Source: Merced County Environmental Health

Telephone: 209-381-1094 Last EDR Contact: 05/12/2022

Next Scheduled EDR Contact: 08/29/2022

Data Release Frequency: Varies

MONO COUNTY:

CUPA MONO: CUPA Facility List

CUPA Facility List

Date of Government Version: 02/22/2021 Date Data Arrived at EDR: 03/02/2021 Date Made Active in Reports: 05/19/2021

Number of Days to Update: 78

Source: Mono County Health Department

Telephone: 760-932-5580 Last EDR Contact: 05/19/2022

Next Scheduled EDR Contact: 09/05/2022

Data Release Frequency: Varies

MONTEREY COUNTY:

CUPA MONTEREY: CUPA Facility Listing

CUPA Program listing from the Environmental Health Division.

Date of Government Version: 10/04/2021 Date Data Arrived at EDR: 10/06/2021 Date Made Active in Reports: 12/29/2021

Number of Days to Update: 84

Source: Monterey County Health Department

Telephone: 831-796-1297 Last EDR Contact: 04/04/2022

Next Scheduled EDR Contact: 07/11/2022

Data Release Frequency: Varies

NAPA COUNTY:

LUST NAPA: Sites With Reported Contamination

A listing of leaking underground storage tank sites located in Napa county.

Date of Government Version: 01/09/2017 Date Data Arrived at EDR: 01/11/2017 Date Made Active in Reports: 03/02/2017

Number of Days to Update: 50

Source: Napa County Department of Environmental Management

Telephone: 707-253-4269 Last EDR Contact: 05/19/2022

Next Scheduled EDR Contact: 09/05/2022 Data Release Frequency: No Update Planned

UST NAPA: Closed and Operating Underground Storage Tank Sites Underground storage tank sites located in Napa county.

Date of Government Version: 09/05/2019 Sou

Date of Government Version: 09/05/2019 Date Data Arrived at EDR: 09/09/2019 Date Made Active in Reports: 10/31/2019

Number of Days to Update: 52

Source: Napa County Department of Environmental Management

Telephone: 707-253-4269 Last EDR Contact: 05/19/2022

Next Scheduled EDR Contact: 09/05/2022 Data Release Frequency: No Update Planned

NEVADA COUNTY:

CUPA NEVADA: CUPA Facility List CUPA facility list.

Date of Government Version: 01/25/2022 Date Data Arrived at EDR: 01/26/2022 Date Made Active in Reports: 04/14/2022

Number of Days to Update: 78

Source: Community Development Agency

Telephone: 530-265-1467 Last EDR Contact: 04/21/2022

Next Scheduled EDR Contact: 08/08/2022 Data Release Frequency: Varies

ORANGE COUNTY:

IND_SITE ORANGE: List of Industrial Site Cleanups

Petroleum and non-petroleum spills.

Date of Government Version: 01/14/2022 Date Data Arrived at EDR: 02/03/2022 Date Made Active in Reports: 04/14/2022

Number of Days to Update: 70

Source: Health Care Agency Telephone: 714-834-3446 Last EDR Contact: 05/02/2022

Next Scheduled EDR Contact: 08/15/2022 Data Release Frequency: Annually

LUST ORANGE: List of Underground Storage Tank Cleanups Orange County Underground Storage Tank Cleanups (LUST).

Date of Government Version: 01/14/2022 Date Data Arrived at EDR: 02/04/2022 Date Made Active in Reports: 05/02/2022

Number of Days to Update: 87

Source: Health Care Agency Telephone: 714-834-3446 Last EDR Contact: 05/02/2022

Next Scheduled EDR Contact: 08/15/2022 Data Release Frequency: Quarterly

UST ORANGE: List of Underground Storage Tank Facilities Orange County Underground Storage Tank Facilities (UST).

Date of Government Version: 01/14/2022 Date Data Arrived at EDR: 02/01/2022 Date Made Active in Reports: 04/18/2022

Number of Days to Update: 76

Source: Health Care Agency Telephone: 714-834-3446 Last EDR Contact: 05/03/2022

Next Scheduled EDR Contact: 08/15/2022 Data Release Frequency: Quarterly

PLACER COUNTY:

MS PLACER: Master List of Facilities

List includes aboveground tanks, underground tanks and cleanup sites.

Date of Government Version: 12/01/2021 Date Data Arrived at EDR: 12/02/2021 Date Made Active in Reports: 02/25/2022

Number of Days to Update: 85

Source: Placer County Health and Human Services

Telephone: 530-745-2363 Last EDR Contact: 02/24/2022

Next Scheduled EDR Contact: 06/13/2022 Data Release Frequency: Semi-Annually

PLUMAS COUNTY:

CUPA PLUMAS: CUPA Facility List

Plumas County CUPA Program facilities.

Date of Government Version: 03/31/2019 Date Data Arrived at EDR: 04/23/2019 Date Made Active in Reports: 06/26/2019

Number of Days to Update: 64

Source: Plumas County Environmental Health

Telephone: 530-283-6355 Last EDR Contact: 04/14/2022

Next Scheduled EDR Contact: 08/01/2022

Data Release Frequency: Varies

RIVERSIDE COUNTY:

LUST RIVERSIDE: Listing of Underground Tank Cleanup Sites

Riverside County Underground Storage Tank Cleanup Sites (LUST).

Date of Government Version: 03/31/2022 Date Data Arrived at EDR: 03/31/2022 Date Made Active in Reports: 04/08/2022

Number of Days to Update: 8

Source: Department of Environmental Health

Telephone: 951-358-5055 Last EDR Contact: 03/14/2022

Next Scheduled EDR Contact: 06/27/2022 Data Release Frequency: Quarterly

UST RIVERSIDE: Underground Storage Tank Tank List

Underground storage tank sites located in Riverside county.

Date of Government Version: 03/31/2022 Date Data Arrived at EDR: 03/31/2022 Date Made Active in Reports: 04/08/2022

Number of Days to Update: 8

Source: Department of Environmental Health

Telephone: 951-358-5055 Last EDR Contact: 03/14/2022

Next Scheduled EDR Contact: 06/27/2022 Data Release Frequency: Quarterly

SACRAMENTO COUNTY:

CS SACRAMENTO: Toxic Site Clean-Up List

List of sites where unauthorized releases of potentially hazardous materials have occurred.

Date of Government Version: 06/18/2021 Date Data Arrived at EDR: 09/28/2021 Date Made Active in Reports: 12/14/2021

Number of Days to Update: 77

Source: Sacramento County Environmental Management

Telephone: 916-875-8406 Last EDR Contact: 03/31/2022

Next Scheduled EDR Contact: 07/11/2022 Data Release Frequency: Quarterly

ML SACRAMENTO: Master Hazardous Materials Facility List

Any business that has hazardous materials on site - hazardous material storage sites, underground storage tanks, waste generators.

Date of Government Version: 08/02/2021 Date Data Arrived at EDR: 08/04/2021 Date Made Active in Reports: 11/02/2021

Number of Days to Update: 90

Source: Sacramento County Environmental Management

Telephone: 916-875-8406 Last EDR Contact: 03/31/2022

Next Scheduled EDR Contact: 07/11/2022 Data Release Frequency: Quarterly

SAN BENITO COUNTY:

CUPA SAN BENITO: CUPA Facility List

Cupa facility list

Date of Government Version: 04/29/2022 Date Data Arrived at EDR: 04/29/2022 Date Made Active in Reports: 05/05/2022

Number of Days to Update: 6

Source: San Benito County Environmental Health

Telephone: N/A

Last EDR Contact: 04/28/2022

Next Scheduled EDR Contact: 08/15/2022 Data Release Frequency: Varies

SAN BERNARDINO COUNTY:

PERMITS SAN BERNARDINO: Hazardous Material Permits

This listing includes underground storage tanks, medical waste handlers/generators, hazardous materials handlers, hazardous waste generators, and waste oil generators/handlers.

Date of Government Version: 05/12/2022 Date Data Arrived at EDR: 05/12/2022 Date Made Active in Reports: 05/18/2022

Number of Days to Update: 6

Source: San Bernardino County Fire Department Hazardous Materials Division

Telephone: 909-387-3041 Last EDR Contact: 04/28/2022

Next Scheduled EDR Contact: 08/15/2022 Data Release Frequency: Quarterly

SAN DIEGO COUNTY:

HMMD SAN DIEGO: Hazardous Materials Management Division Database

The database includes: HE58 - This report contains the business name, site address, business phone number, establishment 'H' permit number, type of permit, and the business status. HE17 - In addition to providing the same information provided in the HE58 listing, HE17 provides inspection dates, violations received by the establishment, hazardous waste generated, the quantity, method of storage, treatment/disposal of waste and the hauler, and information on underground storage tanks. Unauthorized Release List - Includes a summary of environmental contamination cases in San Diego County (underground tank cases, non-tank cases, groundwater contamination, and soil contamination are included.)

Date of Government Version: 11/30/2021 Date Data Arrived at EDR: 11/30/2021 Date Made Active in Reports: 02/16/2022

Number of Days to Update: 78

Source: Hazardous Materials Management Division

Telephone: 619-338-2268 Last EDR Contact: 02/28/2022

Next Scheduled EDR Contact: 06/13/2022 Data Release Frequency: Quarterly

LF SAN DIEGO: Solid Waste Facilities

San Diego County Solid Waste Facilities.

Date of Government Version: 10/01/2020 Date Data Arrived at EDR: 11/23/2020 Date Made Active in Reports: 02/08/2021

Number of Days to Update: 77

Source: Department of Health Services

Telephone: 619-338-2209 Last EDR Contact: 04/14/2022

Next Scheduled EDR Contact: 08/01/2022 Data Release Frequency: Varies

SAN DIEGO CO LOP: Local Oversight Program Listing

A listing of all LOP release sites that are or were under the County of San Diego's jurisdiction. Included are closed or transferred cases, open cases, and cases that did not have a case type indicated. The cases without a case type are mostly complaints; however, some of them could be LOP cases.

Date of Government Version: 07/22/2021 Date Data Arrived at EDR: 10/19/2021 Date Made Active in Reports: 01/13/2022

Number of Days to Update: 86

Source: Department of Environmental Health

Telephone: 858-505-6874 Last EDR Contact: 04/18/2022

Next Scheduled EDR Contact: 08/01/2022 Data Release Frequency: Varies

SAN DIEGO CO SAM: Environmental Case Listing

The listing contains all underground tank release cases and projects pertaining to properties contaminated with hazardous substances that are actively under review by the Site Assessment and Mitigation Program.

Date of Government Version: 03/23/2010 Date Data Arrived at EDR: 06/15/2010 Date Made Active in Reports: 07/09/2010

Number of Days to Update: 24

Source: San Diego County Department of Environmental Health

Telephone: 619-338-2371 Last EDR Contact: 02/24/2022

Next Scheduled EDR Contact: 06/13/2022 Data Release Frequency: No Update Planned

SAN FRANCISCO COUNTY:

CUPA SAN FRANCISCO CO: CUPA Facility Listing

Cupa facilities

Date of Government Version: 02/03/2022 Date Data Arrived at EDR: 02/04/2022 Date Made Active in Reports: 02/11/2022

Number of Days to Update: 7

Source: San Francisco County Department of Environmental Health

Telephone: 415-252-3896 Last EDR Contact: 04/28/2022

Next Scheduled EDR Contact: 08/15/2022 Data Release Frequency: Varies

LUST SAN FRANCISCO: Local Oversite Facilities

A listing of leaking underground storage tank sites located in San Francisco county.

Date of Government Version: 09/19/2008 Date Data Arrived at EDR: 09/19/2008 Date Made Active in Reports: 09/29/2008

Number of Days to Update: 10

Source: Department Of Public Health San Francisco County

Telephone: 415-252-3920 Last EDR Contact: 04/28/2022

Next Scheduled EDR Contact: 08/15/2022 Data Release Frequency: No Update Planned

UST SAN FRANCISCO: Underground Storage Tank Information
Underground storage tank sites located in San Francisco county.

Date of Government Version: 02/03/2022 Date Data Arrived at EDR: 02/04/2022 Date Made Active in Reports: 05/02/2022

Number of Days to Update: 87

Source: Department of Public Health

Telephone: 415-252-3920 Last EDR Contact: 04/28/2022

Next Scheduled EDR Contact: 08/15/2022 Data Release Frequency: Quarterly

SAN FRANCISO COUNTY:

SAN FRANCISCO MAHER: Maher Ordinance Property Listing

a listing of properties that fall within a Maher Ordinance, for all of San Francisco

Date of Government Version: 01/18/2022 Date Data Arrived at EDR: 01/20/2022 Date Made Active in Reports: 04/27/2022

Number of Days to Update: 97

Source: San Francisco Planning Telephone: 628-652-7483 Last EDR Contact: 05/06/2022

Next Scheduled EDR Contact: 08/01/2022 Data Release Frequency: Varies

SAN JOAQUIN COUNTY:

UST SAN JOAQUIN: San Joaquin Co. UST

A listing of underground storage tank locations in San Joaquin county.

Date of Government Version: 06/22/2018 Date Data Arrived at EDR: 06/26/2018 Date Made Active in Reports: 07/11/2018

Number of Days to Update: 15

Source: Environmental Health Department

Telephone: N/A

Last EDR Contact: 03/10/2022

Next Scheduled EDR Contact: 06/27/2022 Data Release Frequency: Semi-Annually

SAN LUIS OBISPO COUNTY:

CUPA SAN LUIS OBISPO: CUPA Facility List Cupa Facility List.

Date of Government Version: 02/15/2022 Date Data Arrived at EDR: 02/16/2022 Date Made Active in Reports: 05/13/2022

Number of Days to Update: 86

Source: San Luis Obispo County Public Health Department

Telephone: 805-781-5596 Last EDR Contact: 05/12/2022

Next Scheduled EDR Contact: 08/29/2022

Data Release Frequency: Varies

SAN MATEO COUNTY:

BI SAN MATEO: Business Inventory

List includes Hazardous Materials Business Plan, hazardous waste generators, and underground storage tanks.

Date of Government Version: 02/20/2020 Date Data Arrived at EDR: 02/20/2020 Date Made Active in Reports: 04/24/2020

Number of Days to Update: 64

Source: San Mateo County Environmental Health Services Division

Telephone: 650-363-1921 Last EDR Contact: 03/11/2022

Next Scheduled EDR Contact: 06/20/2022 Data Release Frequency: Annually

LUST SAN MATEO: Fuel Leak List

A listing of leaking underground storage tank sites located in San Mateo county.

Date of Government Version: 03/29/2019 Date Data Arrived at EDR: 03/29/2019 Date Made Active in Reports: 05/29/2019

Number of Days to Update: 61

Source: San Mateo County Environmental Health Services Division

Telephone: 650-363-1921 Last EDR Contact: 03/02/2022

Next Scheduled EDR Contact: 06/20/2022 Data Release Frequency: Semi-Annually

SANTA BARBARA COUNTY:

CUPA SANTA BARBARA: CUPA Facility Listing

CUPA Program Listing from the Environmental Health Services division.

Date of Government Version: 09/08/2011 Date Data Arrived at EDR: 09/09/2011 Date Made Active in Reports: 10/07/2011

Number of Days to Update: 28

Source: Santa Barbara County Public Health Department

Telephone: 805-686-8167 Last EDR Contact: 05/12/2022

Next Scheduled EDR Contact: 08/29/2022 Data Release Frequency: No Update Planned

SANTA CLARA COUNTY:

CUPA SANTA CLARA: Cupa Facility List

Cupa facility list

Date of Government Version: 02/14/2022 Date Data Arrived at EDR: 02/16/2022 Date Made Active in Reports: 05/12/2022

Number of Days to Update: 85

Source: Department of Environmental Health

Telephone: 408-918-1973 Last EDR Contact: 05/12/2022

Next Scheduled EDR Contact: 08/29/2022

Data Release Frequency: Varies

HIST LUST SANTA CLARA: HIST LUST - Fuel Leak Site Activity Report

A listing of open and closed leaking underground storage tanks. This listing is no longer updated by the county.

Leaking underground storage tanks are now handled by the Department of Environmental Health.

Date of Government Version: 03/29/2005 Date Data Arrived at EDR: 03/30/2005 Date Made Active in Reports: 04/21/2005

Number of Days to Update: 22

Source: Santa Clara Valley Water District

Telephone: 408-265-2600 Last EDR Contact: 03/23/2009

Next Scheduled EDR Contact: 06/22/2009 Data Release Frequency: No Update Planned

LUST SANTA CLARA: LOP Listing

A listing of leaking underground storage tanks located in Santa Clara county.

Date of Government Version: 03/03/2014 Date Data Arrived at EDR: 03/05/2014 Date Made Active in Reports: 03/18/2014

Number of Days to Update: 13

Source: Department of Environmental Health

Telephone: 408-918-3417 Last EDR Contact: 05/19/2022

Next Scheduled EDR Contact: 09/05/2022 Data Release Frequency: No Update Planned

SAN JOSE HAZMAT: Hazardous Material Facilities

Hazardous material facilities, including underground storage tank sites.

Date of Government Version: 11/03/2020 Date Data Arrived at EDR: 11/05/2020 Date Made Active in Reports: 01/26/2021

Number of Days to Update: 82

Source: City of San Jose Fire Department

Telephone: 408-535-7694 Last EDR Contact: 04/28/2022

Next Scheduled EDR Contact: 08/15/2022 Data Release Frequency: Annually

SANTA CRUZ COUNTY:

CUPA SANTA CRUZ: CUPA Facility List

CUPA facility listing.

Date of Government Version: 01/21/2017 Date Data Arrived at EDR: 02/22/2017 Date Made Active in Reports: 05/23/2017

Number of Days to Update: 90

Source: Santa Cruz County Environmental Health

Telephone: 831-464-2761 Last EDR Contact: 05/12/2022

Next Scheduled EDR Contact: 08/29/2022

Data Release Frequency: Varies

SHASTA COUNTY:

CUPA SHASTA: CUPA Facility List

Cupa Facility List.

Date of Government Version: 06/15/2017 Date Data Arrived at EDR: 06/19/2017 Date Made Active in Reports: 08/09/2017

Number of Days to Update: 51

Source: Shasta County Department of Resource Management

Telephone: 530-225-5789 Last EDR Contact: 05/12/2022

Next Scheduled EDR Contact: 08/29/2022

Data Release Frequency: Varies

SOLANO COUNTY:

LUST SOLANO: Leaking Underground Storage Tanks

A listing of leaking underground storage tank sites located in Solano county.

Date of Government Version: 06/04/2019 Date Data Arrived at EDR: 06/06/2019 Date Made Active in Reports: 08/13/2019

Number of Days to Update: 68

Source: Solano County Department of Environmental Management

Telephone: 707-784-6770 Last EDR Contact: 02/24/2022

Next Scheduled EDR Contact: 06/13/2022 Data Release Frequency: Quarterly

UST SOLANO: Underground Storage Tanks

Underground storage tank sites located in Solano county.

Date of Government Version: 09/15/2021 Date Data Arrived at EDR: 09/16/2021 Date Made Active in Reports: 12/09/2021

Number of Days to Update: 84

Source: Solano County Department of Environmental Management

Telephone: 707-784-6770 Last EDR Contact: 02/24/2022

Next Scheduled EDR Contact: 06/13/2022 Data Release Frequency: Quarterly

SONOMA COUNTY:

CUPA SONOMA: Cupa Facility List

Cupa Facility list

Date of Government Version: 07/02/2021 Date Data Arrived at EDR: 07/06/2021 Date Made Active in Reports: 07/14/2021

Number of Days to Update: 8

Source: County of Sonoma Fire & Emergency Services Department

Telephone: 707-565-1174 Last EDR Contact: 03/16/2022

Next Scheduled EDR Contact: 07/04/2022 Data Release Frequency: Varies

LUST SONOMA: Leaking Underground Storage Tank Sites

A listing of leaking underground storage tank sites located in Sonoma county.

Date of Government Version: 06/30/2021 Date Data Arrived at EDR: 06/30/2021 Date Made Active in Reports: 09/24/2021

Number of Days to Update: 86

Source: Department of Health Services

Telephone: 707-565-6565 Last EDR Contact: 03/16/2022

Next Scheduled EDR Contact: 07/04/2022 Data Release Frequency: Quarterly

STANISLAUS COUNTY:

CUPA STANISLAUS: CUPA Facility List

Cupa facility list

Date of Government Version: 02/08/2022 Date Data Arrived at EDR: 02/10/2022 Date Made Active in Reports: 05/04/2022

Number of Days to Update: 83

Source: Stanislaus County Department of Ennvironmental Protection

Telephone: 209-525-6751 Last EDR Contact: 04/11/2022

Next Scheduled EDR Contact: 07/25/2022

Data Release Frequency: Varies

SUTTER COUNTY:

UST SUTTER: Underground Storage Tanks

Underground storage tank sites located in Sutter county.

Date of Government Version: 11/23/2021 Date Data Arrived at EDR: 11/29/2021 Date Made Active in Reports: 02/11/2022

Number of Days to Update: 74

Source: Sutter County Environmental Health Services

Telephone: 530-822-7500 Last EDR Contact: 02/24/2022

Next Scheduled EDR Contact: 06/13/2022 Data Release Frequency: Semi-Annually

TEHAMA COUNTY:

CUPA TEHAMA: CUPA Facility List

Cupa facilities

Date of Government Version: 01/13/2021 Date Data Arrived at EDR: 01/14/2021 Date Made Active in Reports: 04/06/2021

Number of Days to Update: 82

Source: Tehama County Department of Environmental Health

Telephone: 530-527-8020 Last EDR Contact: 04/28/2022

Next Scheduled EDR Contact: 08/15/2022 Data Release Frequency: Varies

TRINITY COUNTY:

CUPA TRINITY: CUPA Facility List

Cupa facility list

Date of Government Version: 01/13/2022 Date Data Arrived at EDR: 01/14/2022 Date Made Active in Reports: 04/06/2022

Number of Days to Update: 82

Source: Department of Toxic Substances Control

Telephone: 760-352-0381 Last EDR Contact: 04/18/2022

Next Scheduled EDR Contact: 08/01/2022

Data Release Frequency: Varies

TULARE COUNTY:

CUPA TULARE: CUPA Facility List Cupa program facilities

Date of Government Version: 04/26/2021 Date Data Arrived at EDR: 04/28/2021 Date Made Active in Reports: 07/13/2021

Number of Days to Update: 76

Source: Tulare County Environmental Health Services Division

Telephone: 559-624-7400 Last EDR Contact: 04/14/2022

Next Scheduled EDR Contact: 08/15/2022

Data Release Frequency: Varies

TUOLUMNE COUNTY:

CUPA TUOLUMNE: CUPA Facility List

Cupa facility list

Date of Government Version: 04/23/2018 Date Data Arrived at EDR: 04/25/2018 Date Made Active in Reports: 06/25/2018

Number of Days to Update: 61

Source: Divison of Environmental Health

Telephone: 209-533-5633 Last EDR Contact: 04/14/2022

Next Scheduled EDR Contact: 08/01/2022 Data Release Frequency: Varies

VENTURA COUNTY:

BWT VENTURA: Business Plan, Hazardous Waste Producers, and Operating Underground Tanks

The BWT list indicates by site address whether the Environmental Health Division has Business Plan (B), Waste

Producer (W), and/or Underground Tank (T) information.

Date of Government Version: 12/27/2021 Date Data Arrived at EDR: 01/20/2022 Date Made Active in Reports: 04/08/2022

Number of Days to Update: 78

Source: Ventura County Environmental Health Division

Telephone: 805-654-2813 Last EDR Contact: 04/18/2022

Next Scheduled EDR Contact: 08/01/2022 Data Release Frequency: Quarterly

LF VENTURA: Inventory of Illegal Abandoned and Inactive Sites

Ventura County Inventory of Closed, Illegal Abandoned, and Inactive Sites.

Date of Government Version: 12/01/2011 Date Data Arrived at EDR: 12/01/2011 Date Made Active in Reports: 01/19/2012

Number of Days to Update: 49

Source: Environmental Health Division

Telephone: 805-654-2813 Last EDR Contact: 03/23/2022

Next Scheduled EDR Contact: 07/11/2022 Data Release Frequency: No Update Planned

LUST VENTURA: Listing of Underground Tank Cleanup Sites

Ventura County Underground Storage Tank Cleanup Sites (LUST).

Date of Government Version: 05/29/2008 Date Data Arrived at EDR: 06/24/2008 Date Made Active in Reports: 07/31/2008

Number of Days to Update: 37

Source: Environmental Health Division

Telephone: 805-654-2813 Last EDR Contact: 05/04/2022

Next Scheduled EDR Contact: 08/22/2022 Data Release Frequency: No Update Planned

MED WASTE VENTURA: Medical Waste Program List

To protect public health and safety and the environment from potential exposure to disease causing agents, the Environmental Health Division Medical Waste Program regulates the generation, handling, storage, treatment and disposal of medical waste throughout the County.

Date of Government Version: 12/27/2021 Date Data Arrived at EDR: 01/20/2022 Date Made Active in Reports: 04/11/2022

Number of Days to Update: 81

Source: Ventura County Resource Management Agency

Telephone: 805-654-2813 Last EDR Contact: 04/18/2022

Next Scheduled EDR Contact: 08/01/2022 Data Release Frequency: Quarterly

UST VENTURA: Underground Tank Closed Sites List

Ventura County Operating Underground Storage Tank Sites (UST)/Underground Tank Closed Sites List.

Date of Government Version: 11/29/2021 Date Data Arrived at EDR: 12/07/2021 Date Made Active in Reports: 02/24/2022

Number of Days to Update: 79

Source: Environmental Health Division

Telephone: 805-654-2813 Last EDR Contact: 03/08/2022

Next Scheduled EDR Contact: 06/20/2022 Data Release Frequency: Quarterly

YOLO COUNTY:

UST YOLO: Underground Storage Tank Comprehensive Facility Report Underground storage tank sites located in Yolo county.

Date of Government Version: 12/27/2021 Date Data Arrived at EDR: 01/04/2022 Date Made Active in Reports: 03/18/2022

Number of Days to Update: 73

Source: Yolo County Department of Health

Telephone: 530-666-8646 Last EDR Contact: 03/24/2022

Next Scheduled EDR Contact: 07/11/2022 Data Release Frequency: Annually

YUBA COUNTY:

CUPA YUBA: CUPA Facility List

CUPA facility listing for Yuba County.

Date of Government Version: 01/26/2022 Date Data Arrived at EDR: 01/27/2022 Date Made Active in Reports: 04/14/2022

Number of Days to Update: 77

Source: Yuba County Environmental Health Department

Telephone: 530-749-7523 Last EDR Contact: 04/21/2022

Next Scheduled EDR Contact: 08/08/2022

Data Release Frequency: Varies

OTHER DATABASE(S)

Depending on the geographic area covered by this report, the data provided in these specialty databases may or may not be complete. For example, the existence of wetlands information data in a specific report does not mean that all wetlands in the area covered by the report are included. Moreover, the absence of any reported wetlands information does not necessarily mean that wetlands do not exist in the area covered by the report.

CT MANIFEST: Hazardous Waste Manifest Data

Facility and manifest data. Manifest is a document that lists and tracks hazardous waste from the generator through transporters to a tsd facility.

Date of Government Version: 12/03/2021 Date Data Arrived at EDR: 02/11/2022 Date Made Active in Reports: 05/06/2022

Number of Days to Update: 84

Source: Department of Energy & Environmental Protection

Telephone: 860-424-3375 Last EDR Contact: 05/09/2022

Next Scheduled EDR Contact: 08/22/2022 Data Release Frequency: No Update Planned

NJ MANIFEST: Manifest Information
Hazardous waste manifest information.

Date of Government Version: 12/31/2018 Date Data Arrived at EDR: 04/10/2019 Date Made Active in Reports: 05/16/2019

Number of Days to Update: 36

Source: Department of Environmental Protection

Telephone: N/A

Last EDR Contact: 04/07/2022

Next Scheduled EDR Contact: 07/18/2022 Data Release Frequency: Annually

NY MANIFEST: Facility and Manifest Data

Manifest is a document that lists and tracks hazardous waste from the generator through transporters to a TSD

acility.

Date of Government Version: 01/01/2019 Date Data Arrived at EDR: 10/29/2021 Date Made Active in Reports: 01/19/2022

Number of Days to Update: 82

Source: Department of Environmental Conservation

Telephone: 518-402-8651 Last EDR Contact: 04/28/2022

Next Scheduled EDR Contact: 08/08/2022 Data Release Frequency: Quarterly

PA MANIFEST: Manifest Information
Hazardous waste manifest information.

Date of Government Version: 06/30/2018 Date Data Arrived at EDR: 07/19/2019 Date Made Active in Reports: 09/10/2019

Number of Days to Update: 53

Source: Department of Environmental Protection

Telephone: 717-783-8990 Last EDR Contact: 04/08/2022

Next Scheduled EDR Contact: 07/25/2022 Data Release Frequency: Annually

RI MANIFEST: Manifest information Hazardous waste manifest information

> Date of Government Version: 12/31/2020 Date Data Arrived at EDR: 11/30/2021 Date Made Active in Reports: 02/18/2022

Number of Days to Update: 80

Source: Department of Environmental Management

Telephone: 401-222-2797 Last EDR Contact: 05/16/2022

Next Scheduled EDR Contact: 08/29/2022 Data Release Frequency: Annually

WI MANIFEST: Manifest Information
Hazardous waste manifest information.

Date of Government Version: 05/31/2018 Date Data Arrived at EDR: 06/19/2019 Date Made Active in Reports: 09/03/2019

Number of Days to Update: 76

Source: Department of Natural Resources

Telephone: N/A

Last EDR Contact: 03/02/2022

Next Scheduled EDR Contact: 06/20/2022 Data Release Frequency: Annually

Oil/Gas Pipelines

Source: Endeavor Business Media

Petroleum Bundle (Crude Oil, Refined Products, Petrochemicals, Gas Liquids (LPG/NGL), and Specialty Gases (Miscellaneous)) N = Natural Gas Bundle (Natural Gas, Gas Liquids (LPG/NGL), and Specialty Gases (Miscellaneous)). This map includes information copyrighted by Endeavor Business Media. This information is provided on a best effort basis and Endeavor Business Media does not guarantee its accuracy nor warrant its fitness for any particular purpose. Such information has been reprinted with the permission of Endeavor Business Media.

Electric Power Transmission Line Data

Source: Endeavor Business Media

This map includes information copyrighted by Endeavor Business Media. This information is provided on a best effort basis and Endeavor Business Media does not guarantee its accuracy nor warrant its fitness for any particular purpose. Such information has been reprinted with the permission of Endeavor Business Media.

Sensitive Receptors: There are individuals deemed sensitive receptors due to their fragile immune systems and special sensitivity to environmental discharges. These sensitive receptors typically include the elderly, the sick, and children. While the location of all sensitive receptors cannot be determined, EDR indicates those buildings and facilities - schools, daycares, hospitals, medical centers, and nursing homes - where individuals who are sensitive receptors are likely to be located.

AHA Hospitals:

Source: American Hospital Association, Inc.

Telephone: 312-280-5991

The database includes a listing of hospitals based on the American Hospital Association's annual survey of hospitals.

Medical Centers: Provider of Services Listing

Source: Centers for Medicare & Medicaid Services

Telephone: 410-786-3000

A listing of hospitals with Medicare provider number, produced by Centers of Medicare & Medicaid Services,

a federal agency within the U.S. Department of Health and Human Services.

Nursing Homes

Source: National Institutes of Health

Telephone: 301-594-6248

Information on Medicare and Medicaid certified nursing homes in the United States.

Public Schools

Source: National Center for Education Statistics

Telephone: 202-502-7300

The National Center for Education Statistics' primary database on elementary

and secondary public education in the United States. It is a comprehensive, annual, national statistical database of all public elementary and secondary schools and school districts, which contains data that are

comparable across all states.

Private Schools

Source: National Center for Education Statistics

Telephone: 202-502-7300

The National Center for Education Statistics' primary database on private school locations in the United States.

Daycare Centers: Licensed Facilities Source: Department of Social Services

Telephone: 916-657-4041

Flood Zone Data: This data was obtained from the Federal Emergency Management Agency (FEMA). It depicts 100-year and 500-year flood zones as defined by FEMA. It includes the National Flood Hazard Layer (NFHL) which incorporates Flood Insurance Rate Map (FIRM) data and Q3 data from FEMA in areas not covered by NFHL.

Source: FEMA

Telephone: 877-336-2627

Date of Government Version: 2003, 2015

NWI: National Wetlands Inventory. This data, available in select counties across the country, was obtained by EDR in 2002, 2005 and 2010 from the U.S. Fish and Wildlife Service.

State Wetlands Data: Wetland Inventory
Source: Department of Fish and Wildlife

Telephone: 916-445-0411

Current USGS 7.5 Minute Topographic Map Source: U.S. Geological Survey

STREET AND ADDRESS INFORMATION

© 2015 TomTom North America, Inc. All rights reserved. This material is proprietary and the subject of copyright protection and other intellectual property rights owned by or licensed to Tele Atlas North America, Inc. The use of this material is subject to the terms of a license agreement. You will be held liable for any unauthorized copying or disclosure of this material.

GEOCHECK®-PHYSICAL SETTING SOURCE ADDENDUM

TARGET PROPERTY ADDRESS

SUNNYMEAD GRAHAM/HEMLOCK MORENO VALLEY, CA 92557

TARGET PROPERTY COORDINATES

Latitude (North): 33.9425 - 33 ^ 56' 33.00" Longitude (West): 117.258217 - 117 ^ 15' 29.58"

Universal Tranverse Mercator: Zone 11 UTM X (Meters): 476137.6 UTM Y (Meters): 3755616.2

Elevation: 1663 ft. above sea level

USGS TOPOGRAPHIC MAP

Target Property Map: 12014858 RIVERSIDE EAST, CA

Version Date: 2018

East Map: 12015927 SUNNYMEAD, CA

Version Date: 2018

EDR's GeoCheck Physical Setting Source Addendum is provided to assist the environmental professional in forming an opinion about the impact of potential contaminant migration.

Assessment of the impact of contaminant migration generally has two principle investigative components:

- 1. Groundwater flow direction, and
- 2. Groundwater flow velocity.

Groundwater flow direction may be impacted by surface topography, hydrology, hydrogeology, characteristics of the soil, and nearby wells. Groundwater flow velocity is generally impacted by the nature of the geologic strata.

GEOCHECK® - PHYSICAL SETTING SOURCE SUMMARY

GROUNDWATER FLOW DIRECTION INFORMATION

Groundwater flow direction for a particular site is best determined by a qualified environmental professional using site-specific well data. If such data is not reasonably ascertainable, it may be necessary to rely on other sources of information, such as surface topographic information, hydrologic information, hydrogeologic data collected on nearby properties, and regional groundwater flow information (from deep aquifers).

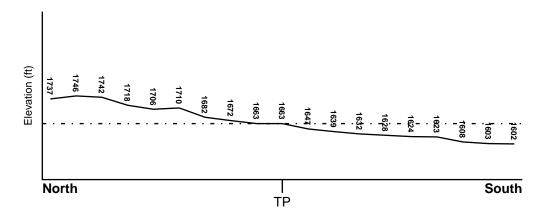
TOPOGRAPHIC INFORMATION

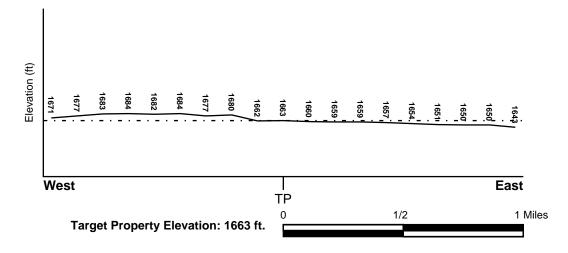
Surface topography may be indicative of the direction of surficial groundwater flow. This information can be used to assist the environmental professional in forming an opinion about the impact of nearby contaminated properties or, should contamination exist on the target property, what downgradient sites might be impacted.

TARGET PROPERTY TOPOGRAPHY

General Topographic Gradient: General SSE

SURROUNDING TOPOGRAPHY: ELEVATION PROFILES





Source: Topography has been determined from the USGS 7.5' Digital Elevation Model and should be evaluated on a relative (not an absolute) basis. Relative elevation information between sites of close proximity should be field verified.

GEOCHECK® - PHYSICAL SETTING SOURCE SUMMARY

HYDROLOGIC INFORMATION

Surface water can act as a hydrologic barrier to groundwater flow. Such hydrologic information can be used to assist the environmental professional in forming an opinion about the impact of nearby contaminated properties or, should contamination exist on the target property, what downgradient sites might be impacted.

Refer to the Physical Setting Source Map following this summary for hydrologic information (major waterways and bodies of water).

FEMA FLOOD ZONE

Flood Plain Panel at Target Property **FEMA Source Type** 0650740005A FEMA Q3 Flood data Additional Panels in search area: **FEMA Source Type** 0602450735A FEMA Q3 Flood data 0650740010B FEMA Q3 Flood data 06065C0753G FEMA FIRM Flood data 0650740025B FEMA Q3 Flood data 0650740020B FEMA Q3 Flood data 06065C0745G FEMA FIRM Flood data 06065C0761G FEMA FIRM Flood data

NATIONAL WETLAND INVENTORY

NWI Quad at Target Property Data Coverage

NOT AVAILABLE YES - refer to the Overview Map and Detail Map

HYDROGEOLOGIC INFORMATION

Hydrogeologic information obtained by installation of wells on a specific site can often be an indicator of groundwater flow direction in the immediate area. Such hydrogeologic information can be used to assist the environmental professional in forming an opinion about the impact of nearby contaminated properties or, should contamination exist on the target property, what downgradient sites might be impacted.

Site-Specific Hydrogeological Data*:

Search Radius: 1.25 miles Status: Not found

AQUIFLOW®

Search Radius: 1.000 Mile.

EDR has developed the AQUIFLOW Information System to provide data on the general direction of groundwater flow at specific points. EDR has reviewed reports submitted by environmental professionals to regulatory authorities at select sites and has extracted the date of the report, groundwater flow direction as determined hydrogeologically, and the depth to water table.

	LOCATION	GENERAL DIRECTION
MAP ID	FROM TP	GROUNDWATER FLOW
31	1/2 - 1 Mile East	S
B33	1/2 - 1 Mile East	S

	LOCATION	GENERAL DIRECTION
MAP ID	FROM TP	GROUNDWATER FLOW
D36	1/2 - 1 Mile ESE	Not Reported
D37	1/2 - 1 Mile ESE	Not Reported
1G	1/2 - 1 Mile East	S
2G	1/2 - 1 Mile East	S
3G	1/2 - 1 Mile ESE	Not Reported
4G	1/2 - 1 Mile ESE	Not Reported

For additional site information, refer to Physical Setting Source Map Findings.

GROUNDWATER FLOW VELOCITY INFORMATION

Groundwater flow velocity information for a particular site is best determined by a qualified environmental professional using site specific geologic and soil strata data. If such data are not reasonably ascertainable, it may be necessary to rely on other sources of information, including geologic age identification, rock stratigraphic unit and soil characteristics data collected on nearby properties and regional soil information. In general, contaminant plumes move more quickly through sandy-gravelly types of soils than silty-clayey types of soils.

GEOLOGIC INFORMATION IN GENERAL AREA OF TARGET PROPERTY

Geologic information can be used by the environmental professional in forming an opinion about the relative speed at which contaminant migration may be occurring.

ROCK STRATIGRAPHIC UNIT

GEOLOGIC AGE IDENTIFICATION

Era: Mesozoic Category: Plutonic and Intrusive Rocks

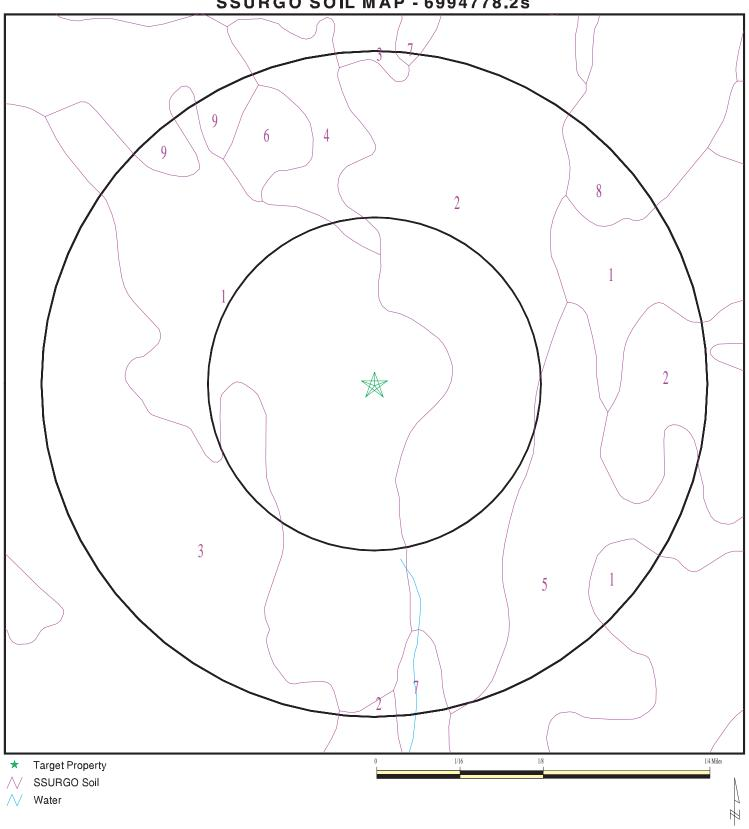
System: Cretaceous

Series: Cretaceous granitic rocks

Code: Kg (decoded above as Era, System & Series)

Geologic Age and Rock Stratigraphic Unit Source: P.G. Schruben, R.E. Arndt and W.J. Bawiec, Geology of the Conterminous U.S. at 1:2,500,000 Scale - a digital representation of the 1974 P.B. King and H.M. Beikman Map, USGS Digital Data Series DDS - 11 (1994).

SSURGO SOIL MAP - 6994778.2s



SITE NAME: Sunnymead ADDRESS: Graham/Hemlock

Moreno Valley CA 92557 33.9425 / 117.258217 LAT/LONG:

CLIENT: WSP USA Inc. CONTACT: Becky Sundilson INQUIRY#: 6994778.2s

DATE: May 25, 2022 1:49 pm

DOMINANT SOIL COMPOSITION IN GENERAL AREA OF TARGET PROPERTY

The U.S. Department of Agriculture's (USDA) Soil Conservation Service (SCS) leads the National Cooperative Soil Survey (NCSS) and is responsible for collecting, storing, maintaining and distributing soil survey information for privately owned lands in the United States. A soil map in a soil survey is a representation of soil patterns in a landscape. The following information is based on Soil Conservation Service SSURGO data.

Soil Map ID: 1

Soil Component Name: RAMONA

Soil Surface Texture: sandy loam

Hydrologic Group: Class B - Moderate infiltration rates. Deep and moderately deep,

moderately well and well drained soils with moderately coarse

textures.

Soil Drainage Class: Well drained

Hydric Status: Not hydric

Corrosion Potential - Uncoated Steel: Moderate

Depth to Bedrock Min: > 0 inches

Depth to Watertable Min: > 0 inches

			Soil Layer	r Information			
	Воц	ındary		Classit	fication	Saturated hydraulic conductivity micro m/sec	
Layer	Upper	Lower	Soil Texture Class	AASHTO Group	Unified Soil		Soil Reaction (pH)
1	0 inches	14 inches	sandy loam	Granular materials (35 pct. or less passing No. 200), Silty, or Clayey Gravel and Sand.	COARSE-GRAINED SOILS, Sands, Sands with fines, Clayey sand. COARSE-GRAINED SOILS, Sands, Sands with fines, Silty Sand.	Max: 4 Min: 1.4	Max: 8.4 Min: 6.6
2	14 inches	22 inches	fine sandy loam	Granular materials (35 pct. or less passing No. 200), Silty, or Clayey Gravel and Sand.	COARSE-GRAINED SOILS, Sands, Sands with fines, Clayey sand. COARSE-GRAINED SOILS, Sands, Sands with fines, Silty Sand.	Max: 4 Min: 1.4	Max: 8.4 Min: 6.6
3	22 inches	68 inches	sandy clay loam	Granular materials (35 pct. or less passing No. 200), Silty, or Clayey Gravel and Sand.	COARSE-GRAINED SOILS, Sands, Sands with fines, Clayey sand. COARSE-GRAINED SOILS, Sands, Sands with fines, Silty Sand.	Max: 4 Min: 1.4	Max: 8.4 Min: 6.6

	Soil Layer Information									
	Bou	ndary		Classif	ication	Saturated hydraulic				
Layer	Upper	Lower	Soil Texture Class	AASHTO Group	Unified Soil	conductivity micro m/sec				
4	68 inches	74 inches	gravelly sandy loam	Granular materials (35 pct. or less passing No. 200), Silty, or Clayey Gravel and Sand.	COARSE-GRAINED SOILS, Sands, Sands with fines, Clayey sand. COARSE-GRAINED SOILS, Sands, Sands with fines, Silty Sand.	Max: 4 Min: 1.4	Max: 8.4 Min: 6.6			

Soil Map ID: 2

Soil Component Name: GREENFIELD

Soil Surface Texture: sandy loam

Hydrologic Group: Class B - Moderate infiltration rates. Deep and moderately deep,

moderately well and well drained soils with moderately coarse

textures.

Soil Drainage Class: Well drained

Hydric Status: Not hydric

Corrosion Potential - Uncoated Steel: Low

Depth to Bedrock Min: > 0 inches

Depth to Watertable Min: > 0 inches

Soil Layer Information										
	Βοι	undary		Classi	Classification					
Layer	ayer Upper Lower	Lower	Soil Texture Class	AASHTO Group	Unified Soil	hydraulic conductivity micro m/sec	Soil Reaction (pH)			
1	0 inches	25 inches	sandy loam	Granular materials (35 pct. or less passing No. 200), Silty, or Clayey Gravel and Sand.	COARSE-GRAINED SOILS, Sands, Sands with fines, Silty Sand.	Max: 42 Min: 14	Max: 8.4 Min: 6.6			

			Soil Layer	r Information			
	Bou	ındary	Soil Texture Class	Classi	fication	Saturated hydraulic	
Layer	Upper	Lower		AASHTO Group	Unified Soil	conductivity micro m/sec	Soil Reaction (pH)
2	25 inches	42 inches	fine sandy loam	Granular materials (35 pct. or less passing No. 200), Silty, or Clayey Gravel and Sand.	COARSE-GRAINED SOILS, Sands, Sands with fines, Silty Sand.	Max: 42 Min: 14	Max: 8.4 Min: 6.6
3	42 inches	59 inches	loam	Granular materials (35 pct. or less passing No. 200), Silty, or Clayey Gravel and Sand.	COARSE-GRAINED SOILS, Sands, Sands with fines, Silty Sand.	Max: 42 Min: 14	Max: 8.4 Min: 6.6
4	59 inches	72 inches	stratified loamy sand to sandy loam	Granular materials (35 pct. or less passing No. 200), Silty, or Clayey Gravel and Sand.	COARSE-GRAINED SOILS, Sands, Sands with fines, Silty Sand.	Max: 42 Min: 14	Max: 8.4 Min: 6.6

Soil Map ID: 3

Soil Component Name: MONSERATE

Soil Surface Texture: sandy loam

Hydrologic Group: Class C - Slow infiltration rates. Soils with layers impeding downward

movement of water, or soils with moderately fine or fine textures.

Soil Drainage Class: Well drained

Hydric Status: Not hydric

Corrosion Potential - Uncoated Steel: Low

Depth to Bedrock Min: > 0 inches

Depth to Watertable Min: > 0 inches

			Soil Layer	Information			
	Bou	ındary	Soil Texture Class	Classi	fication	Saturated hydraulic	
Layer	Upper	Lower		AASHTO Group	Unified Soil	conductivity micro m/sec	Soil Reaction (pH)
1	0 inches	9 inches	sandy loam	Silt-Clay Materials (more than 35 pct. passing No. 200), Silty Soils.	COARSE-GRAINED SOILS, Sands, Sands with fines, Silty Sand.	Max: 14 Min: 4	Max: 8.4 Min: 6.6
2	9 inches	27 inches	sandy clay loam	Silt-Clay Materials (more than 35 pct. passing No. 200), Silty Soils.	COARSE-GRAINED SOILS, Sands, Sands with fines, Silty Sand.	Max: 14 Min: 4	Max: 8.4 Min: 6.6
3	27 inches	44 inches	indurated	Silt-Clay Materials (more than 35 pct. passing No. 200), Silty Soils.	COARSE-GRAINED SOILS, Sands, Sands with fines, Silty Sand.	Max: 14 Min: 4	Max: 8.4 Min: 6.6
4	44 inches	57 inches	cemented	Silt-Clay Materials (more than 35 pct. passing No. 200), Silty Soils.	COARSE-GRAINED SOILS, Sands, Sands with fines, Silty Sand.	Max: 14 Min: 4	Max: 8.4 Min: 6.6
5	57 inches	70 inches	loamy coarse sand	Silt-Clay Materials (more than 35 pct. passing No. 200), Silty Soils.	COARSE-GRAINED SOILS, Sands, Sands with fines, Silty Sand.	Max: 14 Min: 4	Max: 8.4 Min: 6.6

Soil Map ID: 4

Soil Component Name: MONSERATE
Soil Surface Texture: sandy loam

Hydrologic Group: Class D - Very slow infiltration rates. Soils are clayey, have a high

water table, or are shallow to an impervious layer.

Soil Drainage Class: Well drained

Hydric Status: Not hydric

Corrosion Potential - Uncoated Steel: Low

Depth to Bedrock Min: > 0 inches

Depth to Watertable Min: > 0 inches

				Information		Catumatad	
	Bou	ındary		Classi	fication	Saturated hydraulic	
Layer	Upper	Lower	Soil Texture Class	AASHTO Group	Unified Soil	conductivity micro m/sec	Soil Reaction (pH)
1	0 inches	9 inches	sandy loam	Silt-Clay Materials (more than 35 pct. passing No. 200), Silty Soils.	COARSE-GRAINED SOILS, Sands, Sands with fines, Silty Sand.	Max: 14 Min: 4	Max: 8.4 Min: 6.6
2	9 inches	18 inches	sandy clay loam	Silt-Clay Materials (more than 35 pct. passing No. 200), Silty Soils.	COARSE-GRAINED SOILS, Sands, Sands with fines, Silty Sand.	Max: 14 Min: 4	Max: 8.4 Min: 6.6
3	18 inches	44 inches	indurated	Silt-Clay Materials (more than 35 pct. passing No. 200), Silty Soils.	COARSE-GRAINED SOILS, Sands, Sands with fines, Silty Sand.	Max: 14 Min: 4	Max: 8.4 Min: 6.6
4	44 inches	57 inches	cemented	Silt-Clay Materials (more than 35 pct. passing No. 200), Silty Soils.	COARSE-GRAINED SOILS, Sands, Sands with fines, Silty Sand.	Max: 14 Min: 4	Max: 8.4 Min: 6.6
5	57 inches	70 inches	loamy coarse sand	Silt-Clay Materials (more than 35 pct. passing No. 200), Silty Soils.	COARSE-GRAINED SOILS, Sands, Sands with fines, Silty Sand.	Max: 14 Min: 4	Max: 8.4 Min: 6.6

Soil Map ID: 5

Soil Component Name: MONSERATE
Soil Surface Texture: sandy loam

Hydrologic Group: Class C - Slow infiltration rates. Soils with layers impeding downward

movement of water, or soils with moderately fine or fine textures.

Soil Drainage Class: Well drained

Hydric Status: Not hydric

Corrosion Potential - Uncoated Steel: Low

Depth to Bedrock Min: > 0 inches

Depth to Watertable Min: > 0 inches

			Soil Layer	Information			
	Bou	ındary	Soil Texture Class	Classi	fication	Saturated hydraulic	
Layer	Upper	Lower		AASHTO Group	Unified Soil	conductivity micro m/sec	Soil Reaction (pH)
1	0 inches	9 inches	sandy loam	Silt-Clay Materials (more than 35 pct. passing No. 200), Silty Soils.	COARSE-GRAINED SOILS, Sands, Sands with fines, Silty Sand.	Max: 14 Min: 4	Max: 8.4 Min: 6.6
2	9 inches	27 inches	sandy clay loam	Silt-Clay Materials (more than 35 pct. passing No. 200), Silty Soils.	COARSE-GRAINED SOILS, Sands, Sands with fines, Silty Sand.	Max: 14 Min: 4	Max: 8.4 Min: 6.6
3	27 inches	44 inches	indurated	Silt-Clay Materials (more than 35 pct. passing No. 200), Silty Soils.	COARSE-GRAINED SOILS, Sands, Sands with fines, Silty Sand.	Max: 14 Min: 4	Max: 8.4 Min: 6.6
4	44 inches	57 inches	cemented	Silt-Clay Materials (more than 35 pct. passing No. 200), Silty Soils.	COARSE-GRAINED SOILS, Sands, Sands with fines, Silty Sand.	Max: 14 Min: 4	Max: 8.4 Min: 6.6
5	57 inches	70 inches	loamy coarse sand	Silt-Clay Materials (more than 35 pct. passing No. 200), Silty Soils.	COARSE-GRAINED SOILS, Sands, Sands with fines, Silty Sand.	Max: 14 Min: 4	Max: 8.4 Min: 6.6

Soil Map ID: 6

Soil Component Name: RAMONA

Soil Surface Texture: sandy loam

Hydrologic Group: Class B - Moderate infiltration rates. Deep and moderately deep,

moderately well and well drained soils with moderately coarse

textures.

Soil Drainage Class: Well drained

Hydric Status: Not hydric

Corrosion Potential - Uncoated Steel: Moderate

Depth to Bedrock Min: > 0 inches

Depth to Watertable Min: > 0 inches

			Soil Layer	Information			
	Bou	ındary	Soil Texture Class	Classification		Saturated hydraulic	
Layer	Upper	Lower		AASHTO Group	Unified Soil	conductivity micro m/sec	Soil Reaction (pH)
1	0 inches	14 inches	sandy loam	Granular materials (35 pct. or less passing No. 200), Silty, or Clayey Gravel and Sand.	COARSE-GRAINED SOILS, Sands, Sands with fines, Clayey sand. COARSE-GRAINED SOILS, Sands, Sands with fines, Silty Sand.	Max: 4 Min: 1.4	Max: 8.4 Min: 6.6
2	14 inches	22 inches	fine sandy loam	Granular materials (35 pct. or less passing No. 200), Silty, or Clayey Gravel and Sand.	COARSE-GRAINED SOILS, Sands, Sands with fines, Clayey sand. COARSE-GRAINED SOILS, Sands, Sands with fines, Silty Sand.	Max: 4 Min: 1.4	Max: 8.4 Min: 6.6
3	22 inches	68 inches	sandy clay loam	Granular materials (35 pct. or less passing No. 200), Silty, or Clayey Gravel and Sand.	COARSE-GRAINED SOILS, Sands, Sands with fines, Clayey sand. COARSE-GRAINED SOILS, Sands, Sands with fines, Silty Sand.	Max: 4 Min: 1.4	Max: 8.4 Min: 6.6
4	68 inches	74 inches	gravelly sandy loam	Granular materials (35 pct. or less passing No. 200), Silty, or Clayey Gravel and Sand.	COARSE-GRAINED SOILS, Sands, Sands with fines, Clayey sand. COARSE-GRAINED SOILS, Sands, Sands with fines, Silty Sand.	Max: 4 Min: 1.4	Max: 8.4 Min: 6.6

Soil Map ID: 7

Soil Component Name: **HANFORD**

Soil Surface Texture: coarse sandy loam

Class B - Moderate infiltration rates. Deep and moderately deep, moderately well and well drained soils with moderately coarse Hydrologic Group:

textures.

Soil Drainage Class: Well drained

Hydric Status: Not hydric

Corrosion Potential - Uncoated Steel: Low

Depth to Bedrock Min: > 0 inches

Depth to Watertable Min: > 0 inches

			Soil Layer	r Information			
	Bou	ındary		Classi	fication	Saturated hydraulic conductivity micro m/sec	
Layer	Upper	Lower	Soil Texture Class	AASHTO Group	Unified Soil		
1	0 inches	7 inches	coarse sandy loam	Silt-Clay Materials (more than 35 pct. passing No. 200), Silty Soils.	COARSE-GRAINED SOILS, Sands, Sands with fines, Silty Sand.	Max: 141 Min: 42	Max: 7.8 Min: 5.6
2	7 inches	40 inches	fine sandy loam	Silt-Clay Materials (more than 35 pct. passing No. 200), Silty Soils.	COARSE-GRAINED SOILS, Sands, Sands with fines, Silty Sand.	Max: 141 Min: 42	Max: 7.8 Min: 5.6
3	40 inches	59 inches	stratified loamy sand to coarse sandy loam	Silt-Clay Materials (more than 35 pct. passing No. 200), Silty Soils.	COARSE-GRAINED SOILS, Sands, Sands with fines, Silty Sand.	Max: 141 Min: 42	Max: 7.8 Min: 5.6

Soil Map ID: 8

Soil Component Name: RAMONA

Soil Surface Texture: sandy loam

Hydrologic Group: Class B - Moderate infiltration rates. Deep and moderately deep,

moderately well and well drained soils with moderately coarse

textures.

Soil Drainage Class: Well drained

Hydric Status: Not hydric

Corrosion Potential - Uncoated Steel: Moderate

Depth to Bedrock Min: > 0 inches

Depth to Watertable Min: > 0 inches

			Soil Layer	r Information			
	Bou	ındary		Classi	fication	Saturated hydraulic	
Layer	Upper	Lower	Soil Texture Class	AASHTO Group	Unified Soil	conductivity micro m/sec	
1	0 inches	14 inches	sandy loam	Granular materials (35 pct. or less passing No. 200), Silty, or Clayey Gravel and Sand.	COARSE-GRAINED SOILS, Sands, Sands with fines, Clayey sand. COARSE-GRAINED SOILS, Sands, Sands with fines, Silty Sand.	Max: 4 Min: 1.4	Max: 8.4 Min: 6.6
2	14 inches	22 inches	fine sandy loam	Granular materials (35 pct. or less passing No. 200), Silty, or Clayey Gravel and Sand.	COARSE-GRAINED SOILS, Sands, Sands with fines, Clayey sand. COARSE-GRAINED SOILS, Sands, Sands with fines, Silty Sand.	Max: 4 Min: 1.4	Max: 8.4 Min: 6.6
3	22 inches	68 inches	sandy clay loam	Granular materials (35 pct. or less passing No. 200), Silty, or Clayey Gravel and Sand.	COARSE-GRAINED SOILS, Sands, Sands with fines, Clayey sand. COARSE-GRAINED SOILS, Sands, Sands with fines, Silty Sand.	Max: 4 Min: 1.4	Max: 8.4 Min: 6.6
4	68 inches	74 inches	gravelly sandy loam	Granular materials (35 pct. or less passing No. 200), Silty, or Clayey Gravel and Sand.	COARSE-GRAINED SOILS, Sands, Sands with fines, Clayey sand. COARSE-GRAINED SOILS, Sands, Sands with fines, Silty Sand.	Max: 4 Min: 1.4	Max: 8.4 Min: 6.6

Soil Map ID: 9

Soil Component Name: MONSERATE Soil Surface Texture: sandy loam

Class C - Slow infiltration rates. Soils with layers impeding downward movement of water, or soils with moderately fine or fine textures. Hydrologic Group:

Soil Drainage Class: Well drained

Hydric Status: Not hydric

Corrosion Potential - Uncoated Steel: Low

Depth to Bedrock Min: > 0 inches

Depth to Watertable Min: > 0 inches

	Bou	ındary		Classif	fication	Saturated hydraulic	
Layer	Upper	Lower	Soil Texture Class	AASHTO Group	Unified Soil	conductivity micro m/sec	
1	0 inches	9 inches	sandy loam	Silt-Clay Materials (more than 35 pct. passing No. 200), Silty Soils.	COARSE-GRAINED SOILS, Sands, Sands with fines, Silty Sand.	Max: 14 Min: 4	Max: 8.4 Min: 6.6
2	9 inches	27 inches	sandy clay loam	Silt-Clay Materials (more than 35 pct. passing No. 200), Silty Soils.	COARSE-GRAINED SOILS, Sands, Sands with fines, Silty Sand.	Max: 14 Min: 4	Max: 8.4 Min: 6.6
3	27 inches	44 inches	indurated	Silt-Clay Materials (more than 35 pct. passing No. 200), Silty Soils.	COARSE-GRAINED SOILS, Sands, Sands with fines, Silty Sand.	Max: 14 Min: 4	Max: 8.4 Min: 6.6
4	44 inches	57 inches	cemented	Silt-Clay Materials (more than 35 pct. passing No. 200), Silty Soils.	COARSE-GRAINED SOILS, Sands, Sands with fines, Silty Sand.	Max: 14 Min: 4	Max: 8.4 Min: 6.6
5	57 inches	70 inches	loamy coarse sand	Silt-Clay Materials (more than 35 pct. passing No. 200), Silty Soils.	COARSE-GRAINED SOILS, Sands, Sands with fines, Silty Sand.	Max: 14 Min: 4	Max: 8.4 Min: 6.6

LOCAL / REGIONAL WATER AGENCY RECORDS

EDR Local/Regional Water Agency records provide water well information to assist the environmental professional in assessing sources that may impact ground water flow direction, and in forming an opinion about the impact of contaminant migration on nearby drinking water wells.

WELL SEARCH DISTANCE INFORMATION

DATABASE SEARCH DISTANCE (miles)

Federal USGS 1.000

Federal FRDS PWS Nearest PWS within 1 mile

State Database 1.000

FEDERAL USGS WELL INFORMATION

MAP ID	WELL ID	FROM TP	
F47	USGS40000139215	1/2 - 1 Mile ENE	
F48	USGS40000139202	1/2 - 1 Mile ENE	
F52	USGS40000139210	1/2 - 1 Mile ENE	

FEDERAL FRDS PUBLIC WATER SUPPLY SYSTEM INFORMATION

Note: PWS System location is not always the same as well location.

STATE DATABASE WELL INFORMATION

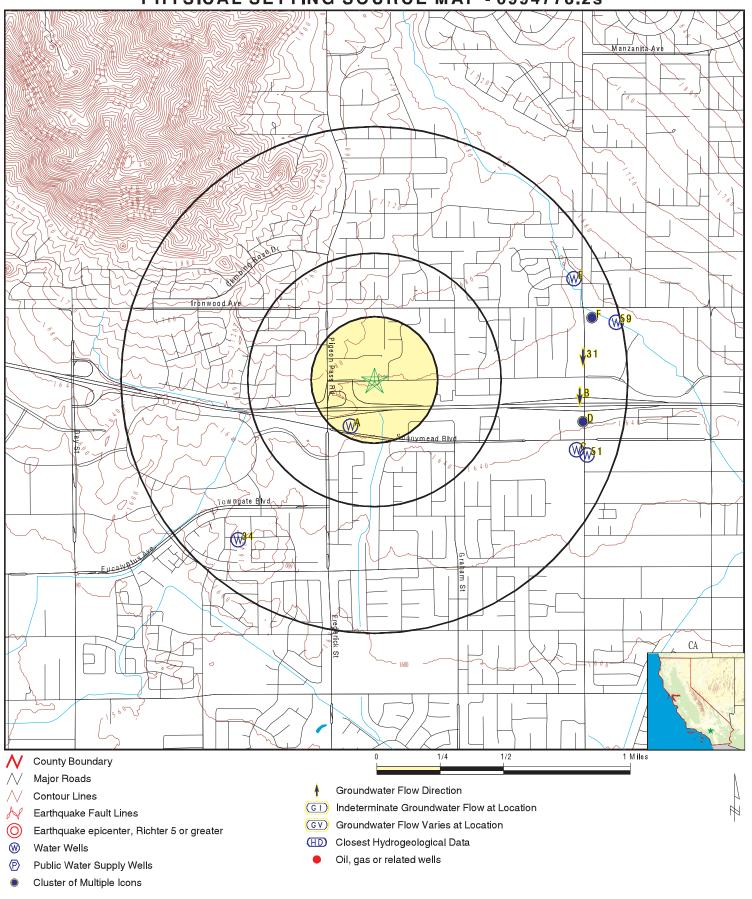
MAP ID	WELL ID	LOCATION FROM TP
A1	CAEDF0000001997	1/8 - 1/4 Mile SSW
A2	CAEDF0000142481	1/8 - 1/4 Mile SSW
A3	CAEDF0000119446	1/8 - 1/4 Mile SSW
A4	CAEDF0000124667	1/8 - 1/4 Mile SSW
A5	CAEDF0000066900	1/8 - 1/4 Mile SSW
A6	CAEDF0000034371	1/8 - 1/4 Mile SSW
A7	CAEDF0000086542	1/8 - 1/4 Mile SSW
A8	CAEDF0000103975	1/8 - 1/4 Mile SSW
A9	CAEDF0000043233	1/8 - 1/4 Mile SSW
A10	CAEDF0000009262	1/8 - 1/4 Mile SSW
A11	CAEDF0000053465	1/8 - 1/4 Mile SSW
B12	CAEDF0000054043	1/2 - 1 Mile East
B13	CAEDF0000134754	1/2 - 1 Mile East
B14	CAEDF0000070814	1/2 - 1 Mile East
B15	CAEDF0000096711	1/2 - 1 Mile East
B16	CAEDF0000012686	1/2 - 1 Mile East
B17	CAEDF0000117001	1/2 - 1 Mile East
C18	CADWR900006186	1/2 - 1 Mile ESE
B19	CAEDF0000016713	1/2 - 1 Mile East
B20	CAEDF0000086260	1/2 - 1 Mile East
C21	CAEDF0000017664	1/2 - 1 Mile ESE
B22	CAEDF0000064545	1/2 - 1 Mile East
B23	CAEDF0000055985	1/2 - 1 Mile East

GEOCHECK[®] - PHYSICAL SETTING SOURCE SUMMARY

STATE DATABASE WELL INFORMATION

MAP ID	WELL ID	LOCATION FROM TP
B24	CAEDF0000108070	1/2 - 1 Mile East
B25	CAEDF0000087676	1/2 - 1 Mile East
B27	CAEDF0000017502	1/2 - 1 Mile East
B28	CAEDF0000084339	1/2 - 1 Mile East
B29	CAEDF0000003393	1/2 - 1 Mile East
C30	CAEDF0000089389	1/2 - 1 Mile ESE
C32	CADWR0000004643	1/2 - 1 Mile ESE
34	3521	1/2 - 1 Mile SW
C35	CAEDF0000085056	1/2 - 1 Mile ESE
B38	CAEDF0000065964	1/2 - 1 Mile East
C39	CAEDF0000065182	1/2 - 1 Mile ESE
D40	CAEDF0000132270	1/2 - 1 Mile East
C41	CAEDF0000114546	1/2 - 1 Mile ESE
C42	CAEDF0000102968	1/2 - 1 Mile ESE
C43	CAEDF0000053600	1/2 - 1 Mile ESE
C44	CAEDF0000071848	1/2 - 1 Mile ESE
E45	CADWR0000025048	1/2 - 1 Mile ENE
F46	CALLNL000001411	1/2 - 1 Mile ENE
C49	CAEDF0000096883	1/2 - 1 Mile ESE
F50	2438	1/2 - 1 Mile ENE
51	CAEDF0000119144	1/2 - 1 Mile ESE
F53	CAUSGSN00016661	1/2 - 1 Mile ENE
F54	CAUSGS000001969	1/2 - 1 Mile ENE
F55	CADWR900006201	1/2 - 1 Mile ENE
E56	CADWR900006207	1/2 - 1 Mile ENE
F57	CADWR900006202	1/2 - 1 Mile ENE
F58	3495	1/2 - 1 Mile ENE
59	CADDW000004016	1/2 - 1 Mile ENE

PHYSICAL SETTING SOURCE MAP - 6994778.2s



SITE NAME: Sunnymead
ADDRESS: Graham/Hemlock
Moreno Valley CA 92557
LAT/LONG: 33.9425 / 117.258217

CLIENT: WSP USA Inc.
CONTACT: Becky Sundilson
INQUIRY#: 6994778.2s
DATE: May 25, 2022 1:49 pm

Map ID Direction Distance

Elevation Database EDR ID Number

A1 SSW

1/8 - 1/4 Mile Lower

Well ID: T0606500557-MW-7 Well Type: MONITORING

Source: EDF Other Name: MW-7

GAMA PFAS Testing: Not Reported

Groundwater Quality Data: https://gamagroundwater.waterboards.ca.gov/gama/gamamap/public/GamaDataDisplay.asp?dataset=EDF&samp_

date=&global_id=T0606500557&assigned_name=MW-7&store_num=

GeoTracker Data: https://geotracker.waterboards.ca.gov/profile_report.asp?cmd=MWEDFResults&global_id=T0606500557&assi

gned_name=MW-7

A2 SSW 1/8 - 1/4 Mile Lower

CA WELLS CAEDF0000142481

MONITORING

MW-3

 Well ID:
 T0606500557-MW-3
 Well Type:

 Source:
 EDF
 Other Name:

GAMA PFAS Testing: Not Reported

Groundwater Quality Data: https://gamagroundwater.waterboards.ca.gov/gama/gamamap/public/GamaDataDisplay.asp?dataset=EDF&samp_

date=&global_id=T0606500557&assigned_name=MW-3&store_num=

GeoTracker Data: https://geotracker.waterboards.ca.gov/profile_report.asp?cmd=MWEDFResults&global_id=T0606500557&assi

gned_name=MW-3

A3 SSW 1/8 - 1/4 Mile Lower

Well ID:

CA WELLS CAEDF0000119446

Source: GAMA PFAS Testing: T0606500557-MW-6 Well Type: MONITORING

EDF Other Name: MW-6

GAMA PFAS Testing: Not Reported Groundwater Quality Data: https://gamag

https://gamagroundwater.waterboards.ca.gov/gama/gamamap/public/GamaDataDisplay.asp?dataset=EDF&samp_

date=&global_id=T0606500557&assigned_name=MW-6&store_num=

GeoTracker Data: https://geotracker.waterboards.ca.gov/profile_report.asp?cmd=MWEDFResults&global_id=T0606500557&assi

gned_name=MW-6

A4 SSW 1/8 - 1/4 Mile Lower

CA WELLS CAEDF0000124667

 Well ID:
 T0606500557-MW-10
 Well Type:
 MONITORING

 Source:
 EDF
 Other Name:
 MW-10

GAMA PFAS Testing: Not Reported

Groundwater Quality Data: https://gamagroundwater.waterboards.ca.gov/gama/gamamap/public/GamaDataDisplay.asp?dataset=EDF&samp_

date=&global_id=T0606500557&assigned_name=MW-10&store_num=

GeoTracker Data: https://geotracker.waterboards.ca.gov/profile_report.asp?cmd=MWEDFResults&global_id=T0606500557&assi

Map ID Direction Distance

EDR ID Number Elevation Database

SSW

CA WELLS CAEDF0000066900

1/8 - 1/4 Mile Lower

> Well ID: T0606500557-MW-4 Well Type: MONITORING

EDF Other Name: Source: MW-4

GAMA PFAS Testing: Not Reported

Groundwater Quality Data: https://gamagroundwater.waterboards.ca.gov/gama/gamamap/public/GamaDataDisplay.asp?dataset=EDF&samp_

date=&global_id=T0606500557&assigned_name=MW-4&store_num=

GeoTracker Data: https://geotracker.waterboards.ca.gov/profile_report.asp?cmd=MWEDFResults&global_id=T0606500557&assi

gned_name=MW-4

SSW **CA WELLS** CAEDF0000034371

1/8 - 1/4 Mile Lower

> Well ID: T0606500557-MW-1 Well Type: MONITORING

Source: **EDF** Other Name: MW-1

GAMA PFAS Testing: Not Reported

Groundwater Quality Data: https://gamagroundwater.waterboards.ca.gov/gama/gamamap/public/GamaDataDisplay.asp?dataset=EDF&samp_

date=&global_id=T0606500557&assigned_name=MW-1&store_num=

https://geotracker.waterboards.ca.gov/profile_report.asp?cmd=MWEDFResults&global_id=T0606500557&assi GeoTracker Data:

gned_name=MW-1

SSW **CA WELLS** CAEDF0000086542

1/8 - 1/4 Mile Lower

> **MONITORING** Well ID: T0606500557-MW-2 Well Type:

Source: **EDF** Other Name: MW-2

GAMA PFAS Testing: Not Reported Groundwater Quality Data: https://gamagroundwater.waterboards.ca.gov/gama/gamamap/public/GamaDataDisplay.asp?dataset=EDF&samp_

date=&global_id=T0606500557&assigned_name=MW-2&store_num=

GeoTracker Data: https://geotracker.waterboards.ca.gov/profile_report.asp?cmd=MWEDFResults&global_id=T0606500557&assi

gned_name=MW-2

CAEDF0000103975 SSW **CA WELLS** 1/8 - 1/4 Mile

Lower

Well Type: Well ID: T0606500557-MW-9 **MONITORING EDF** Other Name: MW-9 Source:

GAMA PFAS Testing:

Groundwater Quality Data: https://gamagroundwater.waterboards.ca.gov/gama/gamamap/public/GamaDataDisplay.asp?dataset=EDF&samp_

date=&global_id=T0606500557&assigned_name=MW-9&store_num=

GeoTracker Data: https://geotracker.waterboards.ca.gov/profile_report.asp?cmd=MWEDFResults&global_id=T0606500557&assi

Map ID Direction Distance

Elevation Database EDR ID Number

SSW

1/8 - 1/4 Mile Lower

 Well ID:
 T0606500557-MW-11
 Well Type:
 MONITORING

 Source:
 EDF
 Other Name:
 MW-11

GAMA PFAS Testing: Not Reported

Groundwater Quality Data: https://gamagroundwater.waterboards.ca.gov/gama/gamamap/public/GamaDataDisplay.asp?dataset=EDF&samp_

date=&global_id=T0606500557&assigned_name=MW-11&store_num=

GeoTracker Data: https://geotracker.waterboards.ca.gov/profile_report.asp?cmd=MWEDFResults&global_id=T0606500557&assi

gned_name=MW-11

A10 SSW 1/8 - 1/4 Mile

CA WELLS CAEDF0000009262

Lower

 Well ID:
 T0606500557-MW-5
 Well Type:
 MONITORING

 Source:
 EDF
 Other Name:
 MW-5

GAMA PFAS Testing: Not Reported

Groundwater Quality Data: https://gamagroundwater.waterboards.ca.gov/gama/gamamap/public/GamaDataDisplay.asp?dataset=EDF&samp_

date=&global_id=T0606500557&assigned_name=MW-5&store_num=

GeoTracker Data: https://geotracker.waterboards.ca.gov/profile_report.asp?cmd=MWEDFResults&global_id=T0606500557&assi

gned_name=MW-5

A11 SSW 1/8 - 1/4 Mile

CA WELLS CAEDF0000053465

1/8 - 1/4 Mil Lower

 Well ID:
 T0606500557-MW-8
 Well Type:
 MONITORING

 Source:
 EDF
 Other Name:
 MW-8

GAMA PFAS Testing: Not Reported

Groundwater Quality Data: https://gamagroundwater.waterboards.ca.gov/gama/gamamap/public/GamaDataDisplay.asp?dataset=EDF&samp_

date=&global_id=T0606500557&assigned_name=MW-8&store_num=

GeoTracker Data: https://geotracker.waterboards.ca.gov/profile_report.asp?cmd=MWEDFResults&global_id=T0606500557&assi

gned_name=MW-8

B12 East 1/2 - 1 Mile Lower

CA WELLS CAEDF0000054043

 Well ID:
 T0606526127-MW-4
 Well Type:
 MONITORING

 Source:
 EDF
 Other Name:
 MW-4

GAMA PFAS Testing: Not Reported

Groundwater Quality Data: https://gamagroundwater.waterboards.ca.gov/gama/gamamap/public/GamaDataDisplay.asp?dataset=EDF&samp_

date=&global_id=T0606526127&assigned_name=MW-4&store_num=

GeoTracker Data: https://geotracker.waterboards.ca.gov/profile_report.asp?cmd=MWEDFResults&global_id=T0606526127&assi

Map ID Direction Distance

Elevation Database EDR ID Number

B13

CA WELLS CAEDF0000134754

CAEDF0000070814

CA WELLS

1/2 - 1 Mile Lower

 Well ID:
 T0606526127-MW-13
 Well Type:
 MONITORING

 Source:
 EDF
 Other Name:
 MW-13

GAMA PFAS Testing: Not Reported

Groundwater Quality Data: https://gamagroundwater.waterboards.ca.gov/gama/gamamap/public/GamaDataDisplay.asp?dataset=EDF&samp_

date=&global_id=T0606526127&assigned_name=MW-13&store_num=

GeoTracker Data: https://geotracker.waterboards.ca.gov/profile_report.asp?cmd=MWEDFResults&global_id=T0606526127&assi

gned_name=MW-13

B14

East 1/2 - 1 Mile Lower

wer

 Well ID:
 T0606526127-MW-5
 Well Type:
 MONITORING

 Source:
 EDF
 Other Name:
 MW-5

GAMA PFAS Testing: Not Reported

Groundwater Quality Data: https://gamagroundwater.waterboards.ca.gov/gama/gamamap/public/GamaDataDisplay.asp?dataset=EDF&samp_

date=&global_id=T0606526127&assigned_name=MW-5&store_num=

GeoTracker Data: https://geotracker.waterboards.ca.gov/profile_report.asp?cmd=MWEDFResults&global_id=T0606526127&assi

gned_name=MW-5

B15
East CA WELLS CAEDF0000096711

1/2 - 1 Mile Lower

Well ID: T0606526127-SVE-4 Well Type: MONITORING

Source: EDF Other Name: SVE-4

GAMA PFAS Testing: Not Reported

Groundwater Quality Data: https://gamagroundwater.waterboards.ca.gov/gama/gamamap/public/GamaDataDisplay.asp?dataset=EDF&samp_date=&qlobal_id=T0606526127&assigned_name=SVE-4&store_num=

GeoTracker Data: https://geotracker.waterboards.ca.gov/profile_report.asp?cmd=MWEDFResults&global_id=T0606526127&assi

gned_name=SVE-4

1/2 - 1 Mile Lower

 Well ID:
 T0606526127-MW-1
 Well Type:
 MONITORING

 Source:
 EDF
 Other Name:
 MW-1

GAMA PFAS Testing: Not Reported

Groundwater Quality Data: https://gamagroundwater.waterboards.ca.gov/gama/gamamap/public/GamaDataDisplay.asp?dataset=EDF&samp_

date=&global_id=T0606526127&assigned_name=MW-1&store_num=

GeoTracker Data: https://geotracker.waterboards.ca.gov/profile_report.asp?cmd=MWEDFResults&global_id=T0606526127&assi

Map ID Direction Distance

Elevation Database EDR ID Number

B17 East

CA WELLS CAEDF0000117001

1/2 - 1 Mile Lower

Well ID: T0606526127-MW-7 Well Type: MONITORING

Source: EDF Other Name: MW-7

GAMA PFAS Testing: Not Reported

Groundwater Quality Data: https://gamagroundwater.waterboards.ca.gov/gama/gamamap/public/GamaDataDisplay.asp?dataset=EDF&samp_

date=&global_id=T0606526127&assigned_name=MW-7&store_num=

GeoTracker Data: https://geotracker.waterboards.ca.gov/profile_report.asp?cmd=MWEDFResults&global_id=T0606526127&assi

gned_name=MW-7

C18
ESE
CA WELLS CADWR9000006186
1/2 - 1 Mile

Lower

State Well #: 03S04W01J001S Station ID: 48127 EMWD12089 Well Name: Basin Name: San Jacinto Well Use: Observation Well Type: Single Well Well Depth: 328 Well Completion Rpt #: Not Reported

B19 East 1/2 - 1 Mile

CA WELLS CAEDF0000016713

Lower

 Well ID:
 T0606526127-MW-15
 Well Type:
 MONITORING

 Source:
 EDF
 Other Name:
 MW-15

GAMA PFAS Testing: Not Reported

Groundwater Quality Data: https://gamagroundwater.waterboards.ca.gov/gama/gamamap/public/GamaDataDisplay.asp?dataset=EDF&samp_

date=&global_id=T0606526127&assigned_name=MW-15&store_num=

GeoTracker Data: https://geotracker.waterboards.ca.gov/profile_report.asp?cmd=MWEDFResults&global_id=T0606526127&assi

gned_name=MW-15

1/2 - 1 Mile Lower

 Well ID:
 T0606526127-MW-3
 Well Type:
 MONITORING

 Source:
 EDF
 Other Name:
 MW-3

GAMA PFAS Testing: Not Reported

Groundwater Quality Data: https://gamagroundwater.waterboards.ca.gov/gama/gamamap/public/GamaDataDisplay.asp?dataset=EDF&samp_

date=&global_id=T0606526127&assigned_name=MW-3&store_num=

GeoTracker Data: https://geotracker.waterboards.ca.gov/profile_report.asp?cmd=MWEDFResults&global_id=T0606526127&assi

Map ID Direction Distance

Elevation Database EDR ID Number

C21 ESE

CA WELLS CAEDF0000017664

1/2 - 1 Mile Lower

Well ID: T0606500482-IJI 5 Well Type: MONITORING

Source: EDF Other Name: IJI 5

GAMA PFAS Testing: Not Reported

Groundwater Quality Data: https://gamagroundwater.waterboards.ca.gov/gama/gamamap/public/GamaDataDisplay.asp?dataset=EDF&samp_

date=&global_id=T0606500482&assigned_name=IJI 5&store_num=

GeoTracker Data: https://geotracker.waterboards.ca.gov/profile_report.asp?cmd=MWEDFResults&global_id=T0606500482&assi

gned_name=IJI 5

B22
East CA WELLS CAEDF0000064545

East 1/2 - 1 Mile Lower

Well ID: T0606526127-MW-2 Well Type: MONITORING

Source: EDF Other Name: MW-2

GAMA PFAS Testing: Not Reported

Groundwater Quality Data: https://gamagroundwater.waterboards.ca.gov/gama/gamamap/public/GamaDataDisplay.asp?dataset=EDF&samp_

date=&global_id=T0606526127&assigned_name=MW-2&store_num=

GeoTracker Data: https://geotracker.waterboards.ca.gov/profile_report.asp?cmd=MWEDFResults&global_id=T0606526127&assi

gned_name=MW-2

B23
East CA WELLS CAEDF0000055985

1/2 - 1 Mile Lower

Well ID: T0606526127-MW-6 Well Type: MONITORING

Source: EDF Other Name: MW-6

GAMA PFAS Testing: Not Reported

Groundwater Quality Data: https://gamagroundwater.waterboards.ca.gov/gama/gamamap/public/GamaDataDisplay.asp?dataset=EDF&samp_

date=&global_id=T0606526127&assigned_name=MW-6&store_num=

GeoTracker Data: https://geotracker.waterboards.ca.gov/profile_report.asp?cmd=MWEDFResults&global_id=T0606526127&assi

gned_name=MW-6

B24
East CA WELLS CAEDF0000108070

1/2 - 1 Mile Lower

 Well ID:
 T0606526127-SVE-3
 Well Type:
 MONITORING

 Source:
 EDF
 Other Name:
 SVE-3

GAMA PFAS Testing: Not Reported

Gama PFAS Testing: Not Reported

Groundwater Quality Data: https://gamagroundwater.waterboards.ca.gov/gama/gamamap/public/GamaDataDisplay.asp?dataset=EDF&samp_

date=&global_id=T0606526127&assigned_name=SVE-3&store_num=

GeoTracker Data: https://geotracker.waterboards.ca.gov/profile_report.asp?cmd=MWEDFResults&global_id=T0606526127&assi

gned_name=SVE-3

Map ID Direction Distance

Elevation Database EDR ID Number

B25 East

CA WELLS CAEDF0000087676

1/2 - 1 Mile Lower

 Well ID:
 T0606526127-MW-11
 Well Type:
 MONITORING

 Source:
 EDF
 Other Name:
 MW-11

GAMA PFAS Testing: Not Reported

Groundwater Quality Data: https://gamagroundwater.waterboards.ca.gov/gama/gamamap/public/GamaDataDisplay.asp?dataset=EDF&samp_

date=&global_id=T0606526127&assigned_name=MW-11&store_num=

GeoTracker Data: https://geotracker.waterboards.ca.gov/profile_report.asp?cmd=MWEDFResults&global_id=T0606526127&assi

gned_name=MW-11

D26 ESE FRDS PWS CA3310010

1/2 - 1 Mile Lower

Epa region: 09 State: CA

Pwsid: CA3310010 Pwsname: MORENO VALLEY MUTUAL WC

Cityserved:Not ReportedStateserved:CAZipserved:Not ReportedFipscounty:06065Status:ClosedRetpopsrvd:0

Groundwater Pwssvcconn: 850 Psource longname: Pwstype: **CWS** Owner: Private MORENO VALLEY M W C Contact: Contactorgname: Not Reported Contactphone: Not Reported Contactaddress1: Not Reported

Contactaddress2: Not Reported Contactcity: MORENO VALLEY Contactstate: CA Contactzip: 92553

Pwsactivitycode: N

PWS ID: CA3310010 PWS name: MORENO VALLEY M W C

Address: Not Reported Care of: Not Reported

City: MORENO VALLEY State: CA

Zip: 92553 Owner: MORENO VALLEY M W C

Source code: Ground water Population: 3000

PWS ID: CA3310010 PWS type: Not Reported PWS name: Not Reported PWS address: Not Reported PWS city: Not Reported PWS state: Not Reported PWS zip: Not Reported PWS ID: CA3310010 Activity status: Active Date system activated: 7706 Date system deactivated: Not Reported Retail population: 00003500

System name: EDGEMONT GARDENS MWC System address: Not Reported
System address: System city: MORENO VALLEY

System state: CA System zip: 92553

County FIPS: Not Reported City served: SUNNYMEAD & VIC

County FIPS: 065 City served: SUNNYMEAD & VIC

Population served: 3,301 - 5,000 Persons Treatment: Mixed (treated and untreated)

Latitude: 335624 Longitude: 1171436

PWS currently has or had major violation(s) or enforcement:Yes

Violation ID: 9314001 Violation source ID: Not Reported

PWS telephone: Not Reported Contaminant: COLIFORM (TCR)

Violation type: Max Contaminant Level, Monthly (TCR)

Violation start date: 110192 Violation end date: 113092 Violation period (months): 001 Violation awareness date: 113092 Major violator: Not Reported Maximum contaminant level: Not Reported Number of required samples: Not Reported Number of samples taken: Not Reported Analysis method: Not Reported Analysis result: Not Reported

Violation ID: Not Reported Orig Code: F

Enforcement FY: 2000 Enforcement Action: 03/01/2000 Enforcement Detail: Fed Compliance achieved Enforcement Category: Not Reported

B27
East CA WELLS CAEDF0000017502

1/2 - 1 Mile Lower

 Well ID:
 T0606526127-MW-10
 Well Type:
 MONITORING

 Source:
 EDF
 Other Name:
 MW-10

GAMA PFAS Testing: Not Reported

Groundwater Quality Data: https://gamagroundwater.waterboards.ca.gov/gama/gamamap/public/GamaDataDisplay.asp?dataset=EDF&samp_

date=&global_id=T0606526127&assigned_name=MW-10&store_num=

GeoTracker Data: https://geotracker.waterboards.ca.gov/profile_report.asp?cmd=MWEDFResults&global_id=T0606526127&assi

gned_name=MW-10

1/2 - 1 Mile Lower

 Well ID:
 T0606526127-SVE-2
 Well Type:
 MONITORING

 Source:
 EDF
 Other Name:
 SVE-2

GAMA PFAS Testing: Not Reported

Groundwater Quality Data: https://gamagroundwater.waterboards.ca.gov/gama/gamamap/public/GamaDataDisplay.asp?dataset=EDF&samp_

date=&global_id=T0606526127&assigned_name=SVE-2&store_num=

GeoTracker Data: https://geotracker.waterboards.ca.gov/profile_report.asp?cmd=MWEDFResults&global_id=T0606526127&assi

gned_name=SVE-2

B29
East CA WELLS CAEDF0000003393

1/2 - 1 Mile Lower

 Well ID:
 T0606526127-SVE-1
 Well Type:
 MONITORING

 Source:
 EDF
 Other Name:
 SVE-1

GAMA PFAS Testing: Not Reported

Groundwater Quality Data: https://gamagroundwater.waterboards.ca.gov/gama/gamamap/public/GamaDataDisplay.asp?dataset=EDF&samp_

date=&global_id=T0606526127&assigned_name=SVE-1&store_num=

GeoTracker Data: https://geotracker.waterboards.ca.gov/profile_report.asp?cmd=MWEDFResults&global_id=T0606526127&assi

gned_name=SVE-1

Map ID Direction Distance

EDR ID Number Elevation Database

C30 **ESE**

CA WELLS CAEDF0000089389

1/2 - 1 Mile Lower

> Well ID: T0606500482-MW 9 Well Type: MONITORING

EDF Other Name: MW 9 Source:

GAMA PFAS Testing: Not Reported

Groundwater Quality Data: https://gamagroundwater.waterboards.ca.gov/gama/gamamap/public/GamaDataDisplay.asp?dataset=EDF&samp_

date=&global_id=T0606500482&assigned_name=MW 9&store_num=

GeoTracker Data: https://geotracker.waterboards.ca.gov/profile_report.asp?cmd=MWEDFResults&global_id=T0606500482&assi

gned_name=MW 9

Site ID: East 1/2 - 1 Mile

Shallow Water Depth:

Groundwater Flow: S

083302975T

Not Reported

Deep Water Depth: Not Reported

Average Water Depth: 135 06/16/1995 Date:

1/2 - 1 Mile

Lower

CADWR0000004643 **CA WELLS**

37875

37876

AQUIFLOW

Lower

Well ID: 03S04W01J001S Well Type: UNK

Source: Department of Water Resources

03S04W01J001S Other Name: GAMA PFAS Testing: Not Reported

Groundwater Quality Data: https://gamagroundwater.waterboards.ca.gov/gama/gamamap/public/GamaDataDisplay.asp?dataset=DWR&samp_

date=&global_id=&assigned_name=03S04W01J001S&store_num=

GeoTracker Data: Not Reported

B33 Site ID: 083302975T

East Groundwater Flow: 1/2 - 1 Mile

Lower

Shallow Water Depth: Not Reported Deep Water Depth: Not Reported

S

Average Water Depth: 135 Date: 06/16/1995

1/2 - 1 Mile Lower

CA WELLS 3521

AQUIFLOW

Seq: 3521 Prim sta c: 03S/04W-10A01 S 3310004002 Frds no: County: 33 District: User id: WAT 14

System no: 3310004 Water type: G WELL/AMBNT Source nam: WELL 17 Station ty: Latitude: 335600.0 1171600.0

Longitude: Precision: Status: AR

Comment 1: Not Reported Comment 2: Not Reported Comment 3: Not Reported Comment 4: Not Reported Comment 5: Not Reported Comment 6: Not Reported

Comment 7: Not Reported

Area serve:

System no: 3310004 System nam: Box Springs Mutual Wc Hqname: Not Reported Address: 21740 Dracaea Ave.

City: Moreno Valley State: CA

Zip: 92553 Zip ext: Not Reported

Pop serv: 2043 Connection: 598

EDGEMONT TRACT

Sample date: 05-MAR-18 Finding: 11.

Chemical: NITRATE (AS N) Report units: MG/L DIr: 0.4

Sample date: 02-FEB-18 Finding: 13.

Chemical: NITRATE (AS N) Report units: MG/L
DIr: 0.4

Sample date: 09-JAN-18 Finding: 8.5

Chemical: NITRATE (AS N) Report units: MG/L DIr: 0.4

Sample date: 02-JAN-18 Finding: 10.

Chemical: NITRATE (AS N) Report units: MG/L DIr: 0.4

Sample date: 19-DEC-17 Finding: 8.8

Chemical: NITRATE (AS N) Report units: MG/L DIr: 0.4

Sample date: 06-DEC-17 Finding: 9.8

Chemical: NITRATE (AS N) Report units: MG/L
DIr: 0.4

Sample date: 06-NOV-17 Finding: 9.7

Chemical: NITRATE (AS N) Report units: MG/L DIr: 0.4

Sample date: 30-OCT-17 Finding: 10.

Chemical: NITRATE (AS N) Report units: MG/L DIr: 0.4

 Sample date:
 23-OCT-17
 Finding:
 9.4

 Chemical:
 NITRATE (AS N)
 Report units:
 MG/L

Chemical: NTRATE (AS N) Report units: MG/L
Dir: 0.4

Sample date: 03-OCT-17 Finding: 9.9
Chemical: NITRATE (AS N) Report units: MG/L

Dir: NTRATE (AS N) Report units: MG/L

Sample date: 06-SEP-17 Finding: 7.4

Chemical: PH, LABORATORY Report units: Not Reported

Dir: 0.

Sample date: 06-SEP-17 Finding: 0.64

Chemical: TURBIDITY, LABORATORY Report units: NTU DIr: 0.1

Sample date: 06-SEP-17 Finding: 11.

 Sample date:
 06-SEP-17
 Finding:
 11.

 Chemical:
 NITRATE (AS N)
 Report units:
 MG/L

Dir: 0.4

Sample date: 28-AUG-17 Finding: 9.5

Chemical: Dlr:	NITRATE (AS N) 0.4	Report units:	MG/L
Sample date: Chemical: Dlr:	07-AUG-17 NITRATE (AS N) 0.4	Finding: Report units:	10. MG/L
Sample date: Chemical: Dlr:	03-JUL-17 NITRATE (AS N) 0.4	Finding: Report units:	11. MG/L
Sample date: Chemical: Dlr:	01-JUN-17 NITRATE (AS N) 0.4	Finding: Report units:	10. MG/L
Sample date: Chemical: Dlr:	01-MAY-17 NITRATE (AS N) 0.4	Finding: Report units:	11. MG/L
Sample date: Chemical: Dlr:	04-APR-17 NITRATE (AS N) 0.4	Finding: Report units:	10. MG/L
Sample date: Chemical: Dlr:	01-MAR-17 NITRATE (AS N) 0.4	Finding: Report units:	9.9 MG/L
Sample date: Chemical: Dlr:	04-JAN-17 NITRATE (AS N) 0.4	Finding: Report units:	11. MG/L
Sample date: Chemical: Dlr:	07-DEC-16 NITRATE (AS N) 0.4	Finding: Report units:	10. MG/L
Sample date: Chemical: Dlr:	02-NOV-16 NITRATE (AS N) 0.4	Finding: Report units:	0.55 MG/L
Sample date: Chemical: Dlr:	04-OCT-16 NITRATE (AS N) 0.4	Finding: Report units:	9.4 MG/L
Sample date: Chemical: Dlr:	01-SEP-16 NITRATE (AS N) 0.4	Finding: Report units:	10. MG/L
Sample date: Chemical: Dlr:	02-AUG-16 NITRATE (AS N) 0.4	Finding: Report units:	9.5 MG/L
Sample date: Chemical: Dlr:	05-JUL-16 NITRATE (AS N) 0.4	Finding: Report units:	11. MG/L
Sample date: Chemical: Dlr:	29-JUN-16 ALKALINITY (TOTAL) AS CACO3 0.	Finding: Report units:	94. MG/L
Sample date: Chemical: Dlr:	29-JUN-16 BICARBONATE ALKALINITY 0.	Finding: Report units:	120. MG/L

29-JUN-16 Sample date: Finding: 11. Chemical: NITRATE (AS N) Report units: MG/L DIr: Sample date: 29-JUN-16 Finding: 290. HARDNESS (TOTAL) AS CACO3 Chemical: Report units: MG/L DIr: Finding: Sample date: 29-JUN-16 68. CALCIUM Chemical: Report units: MG/L DIr: Sample date: 29-JUN-16 Finding: Chemical: PH, LABORATORY Report units: Not Reported DIr: Sample date: 29-JUN-16 Finding: 1000. SPECIFIC CONDUCTANCE Report units: Chemical: US DIr: Sample date: 29-JUN-16 27. Finding: Chemical: MAGNESIUM Report units: MG/L DIr: 0. Finding: Sample date: 29-JUN-16 1.31 Chemical: **GROSS ALPHA MDA95** Report units: PCI/L DIr: Sample date: 29-JUN-16 Finding: 1.33 Chemical: GROSS ALPHA COUNTING ERROR Report units: PCI/L DIr: 29-JUN-16 Sample date: 730. Finding: Chemical: TOTAL DISSOLVED SOLIDS Report units: MG/L DIr: Sample date: 29-JUN-16 Finding: 74. SODIUM Report units: Chemical: MG/L DIr: 0. Sample date: 29-JUN-16 Finding: 3.1 Chemical: **POTASSIUM** Report units: MG/L DIr: 0. Sample date: 29-JUN-16 Finding: 180. Chemical: **CHLORIDE** Report units: MG/L DIr: 29-JUN-16 Sample date: Finding: 58. Chemical: SULFATE Report units: MG/L 0.5 DIr: Sample date: 29-JUN-16 Finding: 0.4 Chemical: FLUORIDE (F) (NATURAL-SOURCE) Report units: MG/L 0.1 29-JUN-16 Sample date: Finding: 110. **BARIUM** Chemical: Report units: UG/L 100. 02-JUN-16 Sample date: Finding: 9.8

Chemical:

NITRATE (AS N)

MG/L

Report units:

Dlr: 0.4 Sample date: 03-MAY-16 Finding: 9.9 NITRATE (AS N) Chemical: Report units: MG/L DIr: 0.4 Sample date: 05-APR-16 Finding: 9.6 Chemical: NITRATE (AS N) Report units: MG/L DIr: 0.4 01-MAR-16 Sample date: Finding: 9.1 Chemical: NITRATE (AS N) Report units: MG/L DIr: 0.4 Sample date: 02-FEB-16 10. Finding: Chemical: NITRATE (AS N) Report units: MG/L DIr: 0.4 05-JAN-16 Sample date: Finding: 9.3 Chemical: NITRATE (AS N) Report units: MG/L DIr: 0.4 01-DEC-15 Sample date: Finding: 40. Chemical: NITRATE (AS NO3) Report units: MG/L DIr: 03-NOV-15 Sample date: Finding: 44. Chemical: NITRATE (AS NO3) Report units: MG/L DIr: Sample date: 01-OCT-15 Finding: 46. Chemical: NITRATE (AS NO3) Report units: MG/L DIr: Sample date: 02-SEP-15 Finding: 47. Chemical: NITRATE (AS NO3) Report units: MG/L DIr: 04-AUG-15 Sample date: Finding: 44. NITRATE (AS NO3) Chemical: Report units: MG/L DIr: Sample date: 01-JUL-15 43. Finding: NITRATE (AS NO3) Report units: MG/L Chemical: DIr: Sample date: 02-JUN-15 Finding: 43. Chemical: NITRATE (AS NO3) Report units: MG/L DIr: Sample date: 05-MAY-15 Finding: 42. Chemical: NITRATE (AS NO3) Report units: MG/L DIr: Sample date: 02-APR-15 Finding: 43. Chemical: NITRATE (AS NO3) Report units: MG/L DIr: Sample date: 02-MAR-15 Finding: 44. Chemical: NITRATE (AS NO3) Report units: MG/L

DIr:

2.

Sample date: Chemical: Dlr:	03-FEB-15 NITRATE (AS NO3) 2.	Finding: Report units:	44. MG/L
Sample date: Chemical: Dlr:	07-JAN-15 NITRATE (AS NO3) 2.	Finding: Report units:	45. MG/L
Sample date: Chemical: Dlr:	05-JAN-15 NITRATE (AS NO3) 2.	Finding: Report units:	46. MG/L
Sample date: Chemical: Dlr:	01-DEC-14 NITRATE (AS NO3) 2.	Finding: Report units:	44. MG/L
Sample date: Chemical: Dlr:	01-OCT-14 NITRATE (AS NO3) 2.	Finding: Report units:	45. MG/L
Sample date: Chemical: Dlr:	03-SEP-14 NITRATE (AS NO3) 2.	Finding: Report units:	48. MG/L
Sample date: Chemical: Dlr:	05-AUG-14 NITRATE (AS NO3) 2.	Finding: Report units:	41. MG/L
Sample date: Chemical: Dlr:	01-JUL-14 NITRATE (AS NO3) 2.	Finding: Report units:	51. MG/L
Sample date: Chemical: Dlr:	11-JUN-14 NITRATE (AS NO3) 2.	Finding: Report units:	45. MG/L
Sample date: Chemical: Dlr:	10-JUN-14 NITRATE (AS NO3) 2.	Finding: Report units:	51. MG/L
Sample date: Chemical: Dlr:	03-JUN-14 NITRATE (AS NO3) 2.	Finding: Report units:	48. MG/L
Sample date: Chemical: Dlr:	14-MAY-14 NITRATE (AS NO3) 2.	Finding: Report units:	44. MG/L
Sample date: Chemical: Dlr:	01-MAY-14 NITRATE (AS NO3) 2.	Finding: Report units:	52. MG/L
Sample date: Chemical: Dlr:	01-APR-14 NITRATE (AS NO3) 2.	Finding: Report units:	44. MG/L
Sample date: Chemical: Dlr:	10-MAR-14 NITRATE (AS NO3) 2.	Finding: Report units:	43. MG/L
Sample date: Chemical:	06-MAR-14 NITRATE (AS NO3)	Finding: Report units:	45. MG/L

Dlr: 2. Sample date: 03-FEB-14 Finding: 39. Chemical: NITRATE (AS NO3) Report units: MG/L DIr: Sample date: 02-JAN-14 Finding: 44. Chemical: NITRATE (AS NO3) Report units: MG/L DIr: 24-DEC-13 42. Sample date: Finding: Chemical: NITRATE (AS NO3) Report units: MG/L DIr: Sample date: 16-DEC-13 38. Finding: Chemical: NITRATE (AS NO3) Report units: MG/L DIr: 02-DEC-13 Sample date: Finding: 42. Chemical: NITRATE (AS NO3) Report units: MG/L DIr: 05-NOV-13 Sample date: Finding: 41. Chemical: NITRATE (AS NO3) Report units: MG/L DIr: 01-OCT-13 Sample date: Finding: 45. Chemical: NITRATE (AS NO3) Report units: MG/L DIr: Sample date: 23-SEP-13 Finding: 43. Chemical: NITRATE (AS NO3) Report units: MG/L DIr: Sample date: 03-SEP-13 Finding: 49. Chemical: NITRATE (AS NO3) Report units: MG/L DIr: 07-AUG-13 Finding: Sample date: 51. NITRATE (AS NO3) Chemical: Report units: MG/L DIr: 31-JUL-13 Sample date: 76. Finding: SODIUM Report units: MG/L Chemical: DIr: 0. Sample date: 31-JUL-13 Finding: 1.43 Chemical: **GROSS ALPHA MDA95** Report units: PCI/L DIr: Sample date: 31-JUL-13 Finding: 1.54 Chemical: **GROSS ALPHA COUNTING ERROR** Report units: PCI/L DIr: Sample date: 31-JUL-13 Finding: 3.25 Chemical: **GROSS ALPHA** Report units: PCI/L DIr: 3. Sample date: 31-JUL-13 Finding: 52. Chemical: NITRATE (AS NO3) Report units: MG/L DIr: 2.

Sample date: Chemical: Dlr:	31-JUL-13 TOTAL DISSOLVED SOLIDS 0.	Finding: Report units:	660. MG/L
Sample date: Chemical: Dlr:	31-JUL-13 FLUORIDE (F) (NATURAL-SOURCE) 0.1	Finding: Report units:	0.9 MG/L
Sample date: Chemical: Dlr:	31-JUL-13 SULFATE 0.5	Finding: Report units:	53. MG/L
Sample date: Chemical: Dlr:	31-JUL-13 CHLORIDE 0.	Finding: Report units:	170. MG/L
Sample date: Chemical: Dlr:	31-JUL-13 SPECIFIC CONDUCTANCE 0.	Finding: Report units:	1000. US
Sample date: Chemical: Dlr:	31-JUL-13 PH, LABORATORY 0.	Finding: Report units:	6.9 Not Reported
Sample date: Chemical: Dlr:	31-JUL-13 ALKALINITY (TOTAL) AS CACO3 0.	Finding: Report units:	87. MG/L
Sample date: Chemical: Dlr:	31-JUL-13 BICARBONATE ALKALINITY 0.	Finding: Report units:	110. MG/L
Sample date: Chemical: Dlr:	31-JUL-13 HARDNESS (TOTAL) AS CACO3 0.	Finding: Report units:	280. MG/L
Sample date: Chemical: Dlr:	31-JUL-13 CALCIUM 0.	Finding: Report units:	66. MG/L
Sample date: Chemical: Dlr:	31-JUL-13 MAGNESIUM 0.	Finding: Report units:	26. MG/L
Sample date: Chemical: Dlr:	03-JUL-13 NITRATE (AS NO3) 2.	Finding: Report units:	49. MG/L
Sample date: Chemical: Dlr:	03-JUN-13 NITRATE (AS NO3) 2.	Finding: Report units:	48. MG/L
Sample date: Chemical: Dlr:	01-MAY-13 NITRATE (AS NO3) 2.	Finding: Report units:	43. MG/L
Sample date: Chemical: Dlr:	18-APR-13 NITRATE (AS NO3) 2.	Finding: Report units:	46. MG/L
Sample date: Chemical:	01-APR-13 NITRATE (AS NO3)	Finding: Report units:	45. MG/L

Dlr: 2. Sample date: 28-MAR-13 Finding: 43. NITRATE (AS NO3) MG/L Chemical: Report units: DIr: Sample date: 14-MAR-13 Finding: 46. Chemical: NITRATE (AS NO3) Report units: MG/L DIr: 04-MAR-13 Sample date: Finding: 43. Chemical: NITRATE (AS NO3) Report units: MG/L DIr: Sample date: 05-FEB-13 45. Finding: Chemical: NITRATE (AS NO3) Report units: MG/L DIr: 03-JAN-13 Sample date: Finding: 44. Chemical: NITRATE (AS NO3) Report units: MG/L DIr: 04-DEC-12 Sample date: Finding: 46. Chemical: NITRATE (AS NO3) Report units: MG/L DIr: 15-NOV-12 42. Sample date: Finding: Chemical: NITRATE (AS NO3) Report units: MG/L DIr: Sample date: 01-NOV-12 Finding: 49. Chemical: NITRATE (AS NO3) Report units: MG/L DIr: Sample date: 04-OCT-12 Finding: 44. Chemical: NITRATE (AS NO3) Report units: MG/L DIr: 11-SEP-12 Sample date: Finding: 48. NITRATE (AS NO3) Chemical: Report units: MG/L DIr: 06-SEP-12 Sample date: 48. Finding: Report units: MG/L Chemical: NITRATE (AS NO3) DIr: Sample date: 07-AUG-12 Finding: 44. Chemical: NITRATE (AS NO3) Report units: MG/L DIr: 2. Sample date: 05-JUL-12 Finding: 46. Chemical: NITRATE (AS NO3) Report units: MG/L DIr: Sample date: 06-JUN-12 Finding: 45. Chemical: NITRATE (AS NO3) Report units: MG/L DIr: Sample date: 07-MAY-12 Finding: 43. NITRATE (AS NO3) Chemical: Report units: MG/L DIr: 2.

Sample date: 03-APR-12 Finding: 45. Chemical: NITRATE (AS NO3) Report units: MG/L

Dlr: 2.

Sample date: 05-MAR-12 Finding: 41. Chemical: NITRATE (AS NO3) Report units: MG/L

Dlr: 2.

Sample date: 06-FEB-12 Finding: 45.
Chemical: NITRATE (AS NO3) Report units: MG/L

Dlr: 2.

Sample date: 03-JAN-12 Finding: 43.
Chemical: NITRATE (AS NO3) Report units: MG/L

Dir: 2.

C35

ESE 1/2 - 1 Mile Lower

 Well ID:
 T0606500482-MW 3
 Well Type:
 MONITORING

 Source:
 EDF
 Other Name:
 MW 3

GAMA PFAS Testing: Not Reported

Groundwater Quality Data: https://gamagroundwater.waterboards.ca.gov/gama/gamamap/public/GamaDataDisplay.asp?dataset=EDF&samp_

date=&global_id=T0606500482&assigned_name=MW 3&store_num=

GeoTracker Data: https://geotracker.waterboards.ca.gov/profile_report.asp?cmd=MWEDFResults&global_id=T0606500482&assi

gned_name=MW 3

 D36
 Site ID:
 083301895T

 ESE
 Groundwater Flow:
 Not Reported
 AQUIFLOW
 37832

ESE Groundwater Flow: Not Reported
1/2 - 1 Mile Shallow Water Depth: Not Reported
Lower Shallow Water Depth: Not Reported

Deep Water Depth: Not Reported Average Water Depth: <110 Date: 02/27/1997

 D37
 Site ID:
 083301895T

 ESE
 Groundwater Flow:
 Not Reported
 AQUIFLOW
 37831

Average Water Depth: <110
Date: 02/27/1997

B38
East CA WELLS CAEDF0000065964
1/2 - 1 Mile

Lower

 Well ID:
 T0606526127-MW-12
 Well Type:
 MONITORING

 Source:
 EDF
 Other Name:
 MW-12

GAMA PFAS Testing: Not Reported

Groundwater Quality Data: https://gamagroundwater.waterboards.ca.gov/gama/gamamap/public/GamaDataDisplay.asp?dataset=EDF&samp_

date=&global_id=T0606526127&assigned_name=MW-12&store_num=

GeoTracker Data: https://geotracker.waterboards.ca.gov/profile_report.asp?cmd=MWEDFResults&global_id=T0606526127&assi

gned_name=MW-12

CA WELLS

CAEDF0000085056

Map ID Direction Distance

Elevation Database EDR ID Number

C39 ESE

1/2 - 1 Mile Lower

Well ID:

CA WELLS CAEDF0000065182

MONITORING

Source: EDF Other Name: MW 4

GAMA PFAS Testing: Not Reported

Groundwater Quality Data: https://gamagroundwater.waterboards.ca.gov/gama/gamamap/public/GamaDataDisplay.asp?dataset=EDF&samp_

Well Type:

date=&global_id=T0606500482&assigned_name=MW 4&store_num=

GeoTracker Data: https://geotracker.waterboards.ca.gov/profile_report.asp?cmd=MWEDFResults&global_id=T0606500482&assi

gned_name=MW 4

T0606500482-MW 4

D40
East CA WELLS CAEDF0000132270

1/2 - 1 Mile Lower

 Well ID:
 T0606526127-MW-14
 Well Type:
 MONITORING

 Source:
 EDF
 Other Name:
 MW-14

GAMA PFAS Testing: Not Reported

Groundwater Quality Data: https://gamagroundwater.waterboards.ca.gov/gama/gamamap/public/GamaDataDisplay.asp?dataset=EDF&samp_

date=&global_id=T0606526127&assigned_name=MW-14&store_num=

GeoTracker Data: https://geotracker.waterboards.ca.gov/profile_report.asp?cmd=MWEDFResults&global_id=T0606526127&assi

gned_name=MW-14

1/2 - 1 Mile Lower

Well ID: T0606500482-MW 8 Well Type: MONITORING

Source: EDF Other Name: MW 8

GAMA PFAS Testing: Not Reported

Groundwater Quality Data: https://gamagroundwater.waterboards.ca.gov/gama/gamamap/public/GamaDataDisplay.asp?dataset=EDF&samp_

date=&global_id=T0606500482&assigned_name=MW 8&store_num=

GeoTracker Data: https://geotracker.waterboards.ca.gov/profile_report.asp?cmd=MWEDFResults&global_id=T0606500482&assi

gned_name=MW 8

C42
ESE CA WELLS CAEDF0000102968

1/2 - 1 Mile Lower

 Well ID:
 T0606500482-MW 5
 Well Type:
 MONITORING

 Source:
 EDF
 Other Name:
 MW 5

GAMA PFAS Testing: Not Reported

Gama PFAS Testing: Not Reported

Groundwater Quality Data: https://gamagroundwater.waterboards.ca.gov/gama/gamamap/public/GamaDataDisplay.asp?dataset=EDF&samp_

date=&global_id=T0606500482&assigned_name=MW 5&store_num=

GeoTracker Data: https://geotracker.waterboards.ca.gov/profile_report.asp?cmd=MWEDFResults&global_id=T0606500482&assi

Map ID Direction Distance

EDR ID Number Elevation Database

C43 **ESE**

CA WELLS CAEDF0000053600 1/2 - 1 Mile

Lower

Well ID: T0606500482-MW 1 Well Type: MONITORING

EDF Other Name: Source: MW 1

GAMA PFAS Testing: Not Reported

Groundwater Quality Data: https://gamagroundwater.waterboards.ca.gov/gama/gamamap/public/GamaDataDisplay.asp?dataset=EDF&samp_

date=&global_id=T0606500482&assigned_name=MW 1&store_num=

GeoTracker Data: https://geotracker.waterboards.ca.gov/profile_report.asp?cmd=MWEDFResults&global_id=T0606500482&assi

gned_name=MW 1

C44 **CA WELLS** CAEDF0000071848

ESE 1/2 - 1 Mile Lower

> Well ID: T0606500482-MW 2 Well Type: MONITORING

Source: **EDF** Other Name: MW 2

GAMA PFAS Testing: Not Reported

Groundwater Quality Data: https://gamagroundwater.waterboards.ca.gov/gama/gamamap/public/GamaDataDisplay.asp?dataset=EDF&samp

date=&global_id=T0606500482&assigned_name=MW 2&store_num=

https://geotracker.waterboards.ca.gov/profile_report.asp?cmd=MWEDFResults&global_id=T0606500482&assi GeoTracker Data:

gned_name=MW 2

ENE **CA WELLS** CADWR0000025048

1/2 - 1 Mile Lower

> Well ID: 02S04W36R001S Well Type: UNK

Source: Department of Water Resources

Other Name: 02S04W36R001S **GAMA PFAS Testing:** Not Reported

Groundwater Quality Data: https://gamagroundwater.waterboards.ca.gov/gama/gamamap/public/GamaDataDisplay.asp?dataset=DWR&samp_

date=&global_id=&assigned_name=02S04W36R001S&store_num=

GeoTracker Data: Not Reported

F46 **CA WELLS** CALLNL000001411

FNF 1/2 - 1 Mile Lower

> Well ID: 100820 Well Type: MUNICIPAL

Source: Lawrence Livermore National Laboratory

03S/03W-06D04 S GAMA PFAS Testing: Other Name: Not Reported

Groundwater Quality Data: Not Reported GeoTracker Data: Not Reported

Chemical: Xenon Results: .0000000103378 Units: cm3STP/g Date: 09/10/2001

 Chemical:
 Helium-4
 Results:
 .000000125592

 Units:
 cm3STP/g
 Date:
 09/10/2001

 Chemical:
 Neon
 Results:
 .000000497959

 Units:
 cm3STP/g
 Date:
 09/10/2001

 Chemical:
 Krypton
 Results:
 .000000103113

 Units:
 cm3STP/g
 Date:
 09/10/2001

 Chemical:
 Argon
 Results:
 .000515577

 Units:
 cm3STP/g
 Date:
 09/10/2001

 Chemical:
 Helium-3/Helium-4
 Results:
 .00000136778

 Units:
 atom ratio
 Date:
 09/10/2001

F47

ENE 1/2 - 1 Mile Lower

Organization ID: USGS-CA

Organization Name: USGS California Water Science Center
Monitor Location: 002S003W31N001S Type:

Description: Not Reported HUC: 18070202
Drainage Area: Not Reported Drainage Area Units: Not Reported
Contrib Drainage Area: Not Reported Contrib Drainage Area Units: Not Reported

Aquifer: California Coastal Basin aquifers

Formation Type: Not Reported Aquifer Type: Not Reported Construction Date: Not Reported Well Depth: Not Reported Well Depth Units: Not Reported Well Hole Depth: Not Reported

Well Hole Depth Units: Not Reported

1/2 - 1 Mile Lower

Organization ID: USGS-CA

Organization Name: USGS California Water Science Center Monitor Location: 003S003W06D003S Well Type: Description: Not Reported HUC: 18070202 Drainage Area: Not Reported **Drainage Area Units:** Not Reported Contrib Drainage Area: Not Reported Contrib Drainage Area Unts: Not Reported

Aquifer: California Coastal Basin aquifers

Formation Type: Not Reported Aquifer Type: Not Reported Construction Date: Not Reported Well Depth: Not Reported Well Depth Units: Not Reported Well Hole Depth: Not Reported

Well Hole Depth Units: Not Reported

FED USGS

Well

USGS40000139215

Map ID Direction Distance

Elevation Database EDR ID Number

C49 ESE

CA WELLS CAEDF0000096883

1/2 - 1 Mile Lower

Well ID: T0606500482-MW 6 Well Type: MONITORING

Source: EDF Other Name: MW 6

GAMA PFAS Testing: Not Reported

Groundwater Quality Data: https://gamagroundwater.waterboards.ca.gov/gama/gamamap/public/GamaDataDisplay.asp?dataset=EDF&samp_

date=&global_id=T0606500482&assigned_name=MW 6&store_num=

GeoTracker Data: https://geotracker.waterboards.ca.gov/profile_report.asp?cmd=MWEDFResults&global_id=T0606500482&assi

gned_name=MW 6

F50
ENE CA WELLS 2438

1/2 - 1 Mile Lower

Seq: 2438 Prim sta c: 02S/03W-31N01 S

 Frds no:
 3310009002
 County:
 33

 District:
 14
 User id:
 WAT

 System no:
 3310009
 Water type:
 G

Source nam: MAXWELL ELECTRIC - ABANDONED Station ty: WELL/AMBNT Latitude: 335649.0 Longitude: 1171434.0 Precision: 2 Status: AB

Comment 1: Not Reported Comment 2: Not Reported Comment 3: Not Reported Comment 4: Not Reported

Comment 7: Not Reported

System no: 3310009 System nam: Eastern Municipal Wd

 Hqname:
 EASTERN MUNICIPAL WATER DIST
 Address:
 P.O. Box 8300

 City:
 San Jacinto
 State:
 CA

 Zip:
 92381
 Zip ext:
 1300

Pop serv: 253705 Connection: Area serve: HEMET-SAN JACINTO-SUN CITY

Not Reported

ESE 1/2 - 1 Mile

Lower

Comment 5:

Well ID: T0606500482-MW 7 Well Type: MONITORING

Source: EDF Other Name: MW 7

GAMA PFAS Testing: Not Reported

Groundwater Quality Data: https://gamagroundwater.waterboards.ca.gov/gama/gamamap/public/GamaDataDisplay.asp?dataset=EDF&samp_

Comment 6:

date=&global_id=T0606500482&assigned_name=MW 7&store_num=

GeoTracker Data: https://geotracker.waterboards.ca.gov/profile_report.asp?cmd=MWEDFResults&global_id=T0606500482&assi

gned_name=MW 7

Not Reported

84839

CA WELLS

CAEDF0000119144

Map ID Direction Distance

Elevation Database EDR ID Number

ENE

FED USGS USGS40000139210

1/2 - 1 Mile Lower

> Organization ID: **USGS-CA**

Organization Name: USGS California Water Science Center

Monitor Location: 003S003W06D004S Well Type: 18070202 Description: Not Reported HUC: Drainage Area: Not Reported Drainage Area Units: Not Reported Contrib Drainage Area: Not Reported Contrib Drainage Area Unts: Not Reported California Coastal Basin aquifers

Aquifer:

Formation Type: Unconfined single aquifer Not Reported Aquifer Type:

Construction Date: 19830222 Well Depth: 428 Well Depth Units: ft Well Hole Depth: 450

Well Hole Depth Units: ft

Ground water levels, Number of Measurements: Level reading date: 2001-03-11 1 Feet below surface: 111.2 Feet to sea level: Not Reported

Note: Not Reported

ENE 1/2 - 1 Mile Lower

Well ID:

Source: United States Geological Survey

USGS-335646117143201

USGS-335646117143201 GAMA PFAS Testing: Not Reported Other Name:

Groundwater Quality Data: https://gamagroundwater.waterboards.ca.gov/gama/gamamap/public/GamaDataDisplay.asp?dataset=USGSNEW&s

amp_date=&global_id=&assigned_name=USGS-335646117143201&store_num=

Well Type:

GeoTracker Data: Not Reported

ENE CA WELLS CAUSGS000001969 1/2 - 1 Mile

CA WELLS CADWR9000006201 **ENE** 1/2 - 1 Mile

Lower

Lower

State Well #: Not Reported Station ID: 48114 Basin Name: Well Name: EMWD12050 San Jacinto Well Use: Observation Well Type: Single Well Well Depth: 370 Well Completion Rpt #: Not Reported

CA WELLS

UNK

CAUSGSN00016661

Map ID Direction Distance

Elevation Database EDR ID Number

E56 **ENE**

1/2 - 1 Mile

Lower

State Well #: 02S04W36R002S Station ID: 46607 Well Name: EMWD10081 San Jacinto Basin Name: Well Type: Well Use: Observation Single Well Well Depth: 351655 436 Well Completion Rpt #:

ENE 1/2 - 1 Mile

CA WELLS CADWR900006202

Lower

State Well #: Not Reported Station ID: 48115 Well Name: EMWD10123 Basin Name: San Jacinto Well Use: Observation Well Type: Single Well Well Depth: 428 Well Completion Rpt #: Not Reported

CA WELLS 3495 **ENE**

1/2 - 1 Mile Lower

Comment 5:

Seq: 3495 Prim sta c: 03S/03W-06D04 S

3310009042 Frds no: County: 33 User id: WAT District: 14 Water type: System no: 3310009 G

WELL 0004 (1980-04 SUNNYMEAD 04) Source nam: Station ty: WELL/AMBNT 335645.0 1171430.0 Latitude: Longitude: Precision: 2 Status: AR Comment 1: Not Reported Comment 2: Not Reported Not Reported Comment 3: Comment 4: Not Reported

Not Reported Comment 7:

Eastern Municipal Wd System no: 3310009 System nam:

Hqname: EASTERN MUNICIPAL WATER DIST Address: P.O. Box 8300

City: San Jacinto State: CA 92381 Zip ext: 1300 Zip: 253705 84839 Pop serv: Connection:

Area serve: HEMET-SAN JACINTO-SUN CITY

Not Reported

59

ENE 1/2 - 1 Mile Lower

> Well ID: MUNICIPAL 3310009-042 Well Type:

Source: Department of Health Services Other Name: WELL 44 - SUNNYMEAD 4 - INACTIVE

GAMA PFAS Testing: Not Reported

https://gamagroundwater.waterboards.ca.gov/gama/gamamap/public/GamaDataDisplay.asp?dataset=DHS&samp_ Groundwater Quality Data:

Comment 6:

date=&global_id=&assigned_name=3310009-042&store_num=

CA WELLS

CADDW0000004016

Not Reported

CA WELLS

CADWR9000006207

GeoTracker Data: Not Reported

1G East 1/2 - 1 Mile Lower	Site ID: Groundwater Flow: Shallow Water Depth: Deep Water Depth: Average Water Depth: Date:	083302975T S Not Reported Not Reported 135 06/16/1995	AQUIFLOW	37876
2G East 1/2 - 1 Mile Lower	Site ID: Groundwater Flow: Shallow Water Depth: Deep Water Depth: Average Water Depth: Date:	083302975T S Not Reported Not Reported 135 06/16/1995	AQUIFLOW	37875
3G ESE 1/2 - 1 Mile Lower	Site ID: Groundwater Flow: Shallow Water Depth: Deep Water Depth: Average Water Depth: Date:	083301895T Not Reported Not Reported Not Reported <110 02/27/1997	AQUIFLOW	37832
4G ESE 1/2 - 1 Mile Lower	Site ID: Groundwater Flow: Shallow Water Depth: Deep Water Depth: Average Water Depth: Date:	083301895T Not Reported Not Reported Not Reported <110 02/27/1997	AQUIFLOW	37831

AREA RADON INFORMATION

State Database: CA Radon

Radon Test Results

Zipcode	Num Tests	> 4 pCi/L
92557	8	0

Federal EPA Radon Zone for RIVERSIDE County: 2

Note: Zone 1 indoor average level > 4 pCi/L.

: Zone 2 indoor average level >= 2 pCi/L and <= 4 pCi/L.

: Zone 3 indoor average level < 2 pCi/L.

Federal Area Radon Information for RIVERSIDE COUNTY, CA

Number of sites tested: 12

Area	Average Activity	% <4 pCi/L	% 4-20 pCi/L	% >20 pCi/L
Living Area - 1st Floor Living Area - 2nd Floor	0.117 pCi/L 0.450 pCi/L	100% 100%	0% 0%	0% 0%
Basement	1.700 pCi/L	100%	0%	0%

PHYSICAL SETTING SOURCE RECORDS SEARCHED

TOPOGRAPHIC INFORMATION

USGS 7.5' Digital Elevation Model (DEM)

Source: United States Geologic Survey

EDR acquired the USGS 7.5' Digital Elevation Model in 2002 and updated it in 2006. The 7.5 minute DEM corresponds to the USGS 1:24,000- and 1:25,000-scale topographic quadrangle maps. The DEM provides elevation data with consistent elevation units and projection.

Current USGS 7.5 Minute Topographic Map Source: U.S. Geological Survey

HYDROLOGIC INFORMATION

Flood Zone Data: This data was obtained from the Federal Emergency Management Agency (FEMA). It depicts 100-year and 500-year flood zones as defined by FEMA. It includes the National Flood Hazard Layer (NFHL) which incorporates Flood Insurance Rate Map (FIRM) data and Q3 data from FEMA in areas not covered by NFHL.

Source: FEMA

Telephone: 877-336-2627

Date of Government Version: 2003, 2015

NWI: National Wetlands Inventory. This data, available in select counties across the country, was obtained by EDR in 2002, 2005 and 2010 from the U.S. Fish and Wildlife Service.

State Wetlands Data: Wetland Inventory Source: Department of Fish and Wildlife

Telephone: 916-445-0411

HYDROGEOLOGIC INFORMATION

AQUIFLOW^R Information System

Source: EDR proprietary database of groundwater flow information

EDR has developed the AQUIFLOW Information System (AIS) to provide data on the general direction of groundwater flow at specific points. EDR has reviewed reports submitted to regulatory authorities at select sites and has extracted the date of the report, hydrogeologically determined groundwater flow direction and depth to water table information.

GEOLOGIC INFORMATION

Geologic Age and Rock Stratigraphic Unit

Source: P.G. Schruben, R.E. Arndt and W.J. Bawiec, Geology of the Conterminous U.S. at 1:2,500,000 Scale - A digital representation of the 1974 P.B. King and H.M. Beikman Map, USGS Digital Data Series DDS - 11 (1994).

STATSGO: State Soil Geographic Database

Source: Department of Agriculture, Natural Resources Conservation Service (NRCS)

The U.S. Department of Agriculture's (USDA) Natural Resources Conservation Service (NRCS) leads the national Conservation Soil Survey (NCSS) and is responsible for collecting, storing, maintaining and distributing soil survey information for privately owned lands in the United States. A soil map in a soil survey is a representation of soil patterns in a landscape. Soil maps for STATSGO are compiled by generalizing more detailed (SSURGO) soil survey maps.

SSURGO: Soil Survey Geographic Database

Source: Department of Agriculture, Natural Resources Conservation Service (NRCS)

Telephone: 800-672-5559

SSURGO is the most detailed level of mapping done by the Natural Resources Conservation Service, mapping scales generally range from 1:12,000 to 1:63,360. Field mapping methods using national standards are used to construct the soil maps in the Soil Survey Geographic (SSURGO) database. SSURGO digitizing duplicates the original soil survey maps. This level of mapping is designed for use by landowners, townships and county natural resource planning and management.

PHYSICAL SETTING SOURCE RECORDS SEARCHED

LOCAL / REGIONAL WATER AGENCY RECORDS

FEDERAL WATER WELLS

PWS: Public Water Systems

Source: EPA/Office of Drinking Water

Telephone: 202-564-3750

Public Water System data from the Federal Reporting Data System. A PWS is any water system which provides water to at least 25 people for at least 60 days annually. PWSs provide water from wells, rivers and other sources.

PWS ENF: Public Water Systems Violation and Enforcement Data

Source: EPA/Office of Drinking Water

Telephone: 202-564-3750

Violation and Enforcement data for Public Water Systems from the Safe Drinking Water Information System (SDWIS) after August 1995. Prior to August 1995, the data came from the Federal Reporting Data System (FRDS).

USGS Water Wells: USGS National Water Inventory System (NWIS)

This database contains descriptive information on sites where the USGS collects or has collected data on surface water and/or groundwater. The groundwater data includes information on wells, springs, and other sources of groundwater.

OTHER STATE DATABASE INFORMATION

Groundwater Ambient Monitoring & Assessment Program

State Water Resources Control Board

Telephone: 916-341-5577

The GAMA Program is Californias comprehensive groundwater quality monitoring program. GAMA collects data by testing the untreated, raw water in different types of wells for naturally-occurring and man-made chemicals. The GAMA data includes Domestic, Monitoring and Municipal well types from the following sources, Department of Water Resources, Department of Heath Services, EDF, Agricultural Lands, Lawrence Livermore National Laboratory, Department of Pesticide Regulation, United States Geological Survey, Groundwater Ambient Monitoring and Assessment Program and Local Groundwater Projects.

Water Well Database

Source: Department of Water Resources

Telephone: 916-651-9648

California Drinking Water Quality Database Source: Department of Public Health

Telephone: 916-324-2319

The database includes all drinking water compliance and special studies monitoring for the state of California since 1984. It consists of over 3,200,000 individual analyses along with well and water system information.

California Oil and Gas Well Locations

Source: Dept of Conservation, Geologic Energy Management Division

Telephone: 916-323-1779

Oil and Gas well locations in the state.

California Earthquake Fault Lines

Source: California Division of Mines and Geology

The fault lines displayed on EDR's Topographic map are digitized quaternary fault lines prepared in 1975 by the United State Geological Survey. Additional information (also from 1975) regarding activity at specific fault lines comes from California's Preliminary Fault Activity Map prepared by the California Division of Mines and Geology.

RADON

State Database: CA Radon

Source: Department of Public Health

Telephone: 916-210-8558 Radon Database for California

PHYSICAL SETTING SOURCE RECORDS SEARCHED

Area Radon Information

Source: USGS

Telephone: 703-356-4020

The National Radon Database has been developed by the U.S. Environmental Protection Agency

(USEPA) and is a compilation of the EPA/State Residential Radon Survey and the National Residential Radon Survey. The study covers the years 1986 - 1992. Where necessary data has been supplemented by information collected at

private sources such as universities and research institutions.

EPA Radon Zones Source: EPA

Telephone: 703-356-4020

Sections 307 & 309 of IRAA directed EPA to list and identify areas of U.S. with the potential for elevated indoor

radon levels.

OTHER

Airport Landing Facilities: Private and public use landing facilities

Source: Federal Aviation Administration, 800-457-6656

Epicenters: World earthquake epicenters, Richter 5 or greater

Source: Department of Commerce, National Oceanic and Atmospheric Administration

California Earthquake Fault Lines: The fault lines displayed on EDR's Topographic map are digitized quaternary fault lines, prepared in 1975 by the United State Geological Survey. Additional information (also from 1975) regarding activity at specific fault lines comes from California's Preliminary Fault Activity Map prepared by the California Division of Mines and Geology.

STREET AND ADDRESS INFORMATION

© 2015 TomTom North America, Inc. All rights reserved. This material is proprietary and the subject of copyright protection and other intellectual property rights owned by or licensed to Tele Atlas North America, Inc. The use of this material is subject to the terms of a license agreement. You will be held liable for any unauthorized copying or disclosure of this material.

Photographs Recorded During the Subject Property Inspection



Photo 1: (Parcel A) View facing north of first entry/exit gate, carport, and parking areas.



Photo 2: (Parcel A) View facing north of second entry/exit gate and carport areas.

November 9, 2022





Photo 3: (Parcel A) View facing south of third entry/exit gate, carport, and parking areas.



Photo 4: (Parcel A) View facing west at fourth entry/exit gate along Sunnymead Blvd.

November 9, 2022





Photo 5: View facing north of culvert entering Parcel A from beneath Hemlock St.



Photo 6: View facing north from southwest corner of Parcel A of drainage area.

November 9, 2022





Photo 7: View facing west from the southeasternmost interior road (Parcel A).



Photo 8: View facing west along the southern most street along the tennis courts. View of ponded stormwater typically observed throughout Parcel A from recent storm event.

November 9, 2022





Photo 9: View facing north of the interior portion of Parcel A.



Photo 10: View facing east along south boundary of Parcel A. View of ponded stormwater from recent storm event.

November 9, 2022





Photo 11: View facing east at northern portion of Parcel A of ponded stormwater from recent storm event.



Photo 12: View facing south property boundary of Parcel A of what appeared to be a sand box play area with ponded stormwater from recent event.

November 9, 2022





Photo 13: Close up view of a hole in ground/void in the vegetation adjacent to stormwater drainage culvert (see next photo) at north part of Parcel A.



Photo 14: View facing north of two culverts that run underneath Hemlock Ave at north/northwest property boundary of Parcel A.

November 9, 2022





Photo 15: View facing north from southwest corner of Parcel A facing entrance/exit.



Photo 16: View facing south of the culvert along southeast corner of Parcel A that extends underneath the 60 freeway.

November 9, 2022





Photo 17: View of stormwater drain inlet located near the westernmost tennis court at Parcel A.



Photo 18: View of two black PVC pipes with rubber caps, likely sewer cleanouts, located at the south central boarder of Parcel A.

November 9, 2022





Photo 19: View facing south of marked gas line at Parcel A south boundary.



Photo 20: View of north adjoining property (La Pacifica Apartments) from Parcel A at Hemlock Ave.

November 9, 2022





Photo 21: View of north/northwest adjoining properties (A&S Smog, Pengson Professional Building, and America's Tire) from Parcel A at Hemlock Ave.



Photo 22: View looking southeast of multipurpose building at west adjoining property (Massage, Jazzy's hair, and Western Dental + Orthodontics) to Parcel A.

November 9, 2022





Photo 23: View looking northeast to adjoining property (Western States Self Storage) from Parcel A at Hemlock Ave.



Photo 24: View looking southeast of west adjoining properties (ARCO, AMPM, Tires Choice) of Parcel A.

November 9, 2022





Photo 25: View of the west adjoining properties (Valvoline and ARCO) from Parcel A.



Photo 26: View of north adjoining property (apartments) from Parcel A.

November 9, 2022





Photo 27: View looking north at America's Tire. North of Parcel A and Hemlock Ave.



Photo 28: View looking east down Hemlock Ave. at northern side of Parcel A.

November 9, 2022






Photo 29: View looking west down Hemlock Ave. of east adjoining properties (Ashwood Apartments) for Parcel A.



Photo 30: View of the church located on the corner of Graham St. and Hemlock Ave. east adjoining to Subject Property at northeast.

November 9, 2022





Photo 31: View of north adjoining property (Child Development Center) from Parcel A at Hemlock Ave.




Photo 32: View looking north down Graham St at Hemlock Ave.

November 9, 2022





Photo 33: View looking south towards Parcel G from Sunnymead Blvd. of an assumed pump house on west adjoining property to Parcel E and north adjoining to Parcel G.



Photo 34: View facing Parcel E from west adjoining property looking at what appeared to be a control box associated with the pump house.

November 9, 2022





Photo 35: View of door on Eastern Municipal Water District's pump house.



Photo 36: View looking south from Sunnymead Blvd. of the multi-unit building (Units are Fast Signs, Veterans Benefit Administration, and Image Dentistry) located in Parcel E.

November 9, 2022





Photo 37: View of Parcel E looking east along Sunnymead Blvd.



Photo 38: View from Parcel E looking north across Sunnymead Blvd. at northwest adjoining property (Chuck E Cheese's).

November 9, 2022





Photo 39: View of pad mounted transformer located in parking lot in Parcel E.



Photo 40: View of locked pad mounted transformer at Parcel E.

November 9, 2022





Photo 41: View of what appeared to be non-operational truck located in parking lot of Parcel E. Note minor staining beneath truck.



Photo 42: View from Parcel E facing northeast adjoining property (Castaneda's Restaurant) across Sunnymead Blvd.

November 9, 2022





Photo 43: View from east corner of Parcel E looking west down Sunnymead Blvd.



Photo 44: View from east corner of parking lot in Parcel E facing multi-unit building.

November 9, 2022





Photo 45: View from west property boundary facing east of Parcel F and part of Parcel G



Photo 46: View of homeless belongings along the fence between Parcel E and Parcel F/G.

November 9, 2022





Photo 47: View of from east side of Parcel F looking towards Parcel G



Photo 48: View of culvert located below Parcel E from Parcel F.

November 9, 2022





Photo 49: View of typical vegetation and trash/debris along flooded area at Parcel F.



Photo 50: View facing north in Parcel G. Note collection of stormwater from recent event.

November 9, 2022





Photo 51: View of typical vegetation facing south at Parcel G.



Photo 52: View facing south of Parcel G with continuation of collected stormwater.

November 9, 2022





Photo 53: View of sewer manhole along the eastern boundary of Parcel G.



Photo 54: View facing north along west boundary of Parcel G.

November 9, 2022





Photo 55: View of Parcel Q looking south and the ponded water.



Photo 56: View of broken piping found in stormwater in Parcel Q.

November 9, 2022





Photo 57: View of additional sewer manhole located along west boundary of Parcel Q.



Photo 58: View of additional sewer manhole located along west boundary of Parcel Q.

November 9, 2022





Photo 59: View facing north from southeast corner of Parcel P.



Photo 60: View facing east/southeast opening of culvert located in the west portion of Parcel P.

November 9, 2022





Photo 61: View facing west from southeast corner of Parcel P looking towards Parcel O.



Photo 62: View facing south of water from culvert at Parcel P looking towards Parcel O.

November 9, 2022





Photo 63: View of Parcel O looking north towards Parcel P.



Photo 64: View of Parcel O looking south at concrete paved channel.

November 9, 2022





Photo 65: View of termination of Parcel O with water in paved channel.



Photo 66: View of Parcel O looking north along concrete paved channel from south border fencing.

November 9, 2022





Photo 67: View facing west of multi-use buildings from Parcel O.



Photo 68: View facing north of Parcel C from Sunnymead Blvd.

November 9, 2022





Photo 69: View of facing west of Parcel C from Sunnymead Blvd at west adjoining property (Chuck E. Cheese's).



Photo 70: View facing north of Parcel C and Parcel B from across Sunnymead Blvd.

November 9, 2022





Photo 71: View of Parcel B/Parcel E west/northwest adjoining property (Castenada's Mexican food).



Photo 72: View of Parcel B/Parcel S west/south adjoining property (Olive Wood Child Development Center).

November 9, 2022





Photo 73: View of Parcel U east adjoining property (MNT Professional Building).



Photo 74: View of Parcel S/Parcel T/Parcel U south adjoining properties (Kinder Care and Comfort Suites) facing east down Olive Wood Plaza Dr.

November 9, 2022





Photo 75: View of Parcel S/Parcel T/Parcel U south adjoining property (Kinder Care facility) facing east from Olive Wood Plaza Dr.



Photo 76: View facing west from Parcel U along Olive Wood Plaza Dr.

November 9, 2022





Photo 77: View facing north towards 60 Freeway from Parcel U at Olive Wood Plaza Dr.



Photo 78: View of gate associated with T-Mobile cell tower enclosure located at northeast corner of Parcel U.

November 9, 2022





Photo 79: View facing west from northeast corner of Parcel U. View of Parcel T, Parcel S, and Parcel B.



Photo 80: View facing west of Parcel U and Parcel T and ponded stormwater from recent event.

November 9, 2022





Photo 81: View facing north of Parcel S towards the 60 freeway.



Photo 82: View facing west of Parcel T at Parcel U.

November 9, 2022





Photo 83: View facing south/southwest from north boundary of Parcel T and Parcel S. View of Parcel S south adjoining property (Olive Wood Child Development Center).



Photo 84: View facing east towards Parcel B and Parcel S.

November 9, 2022





Photo 85: View facing west towards Parcel S and Parcel B.



Photo 86: View facing south at Parcel B towards Sunnymead Blvd.

November 9, 2022





Photo 87: Ponded water in parcel B.



Photo 88: View of Parcel B facing towards east adjoining property (Olive Wood Child Development Center). Note presence of cement, brick, and gravel debris throughout the parcel.

November 9, 2022



User Questionnaire



Phase I Environmental Assessment User (i.e. "City") Questionnaire

In order to qualify for one of the Landowner Liability Protections (LLPs) offered by the Small Business Liability Relief and Brownfields Revitalization Act of 2001 (the "Brownfields Amendments"), the user must provide the following information (if available) to the environmental professional conducting the Phase I Environmental Site Assessment (ESA). Failure to provide this information could result in a determination that "all appropriate inquiries" is not complete.

1 Environmental cleanup liens that are filed or recorded against the site (40 CFR 312.25).

Are you aware of any environmental cleanup liens against the property that are recorded under federal, tribal, state, or local law? If the answer is « yes », please provide the available documentation.

No

Activity and land use limitations (AULs) that are in place on the site or that have been filed or recorded in a registry (40 CFR 312.26).

Are you aware of any AULs, such as engineering controls, land use restrictions, or institutional controls that are in place at the site and/or have been filed or recorded in a registry under federal, tribal, state, or local law? If the answer is « yes », please provide the available documentation.

No

3 Specialized knowledge or experience of the person seeking to qualify for the LLP (40 CFR 312.28).

As the user of this ESA do you have any specialized knowledge or experience related to the property or nearby properties? For example, are you involved in the same line of business as the current or former occupants of the property or an adjoining property so that you would have specialized knowledge of the chemicals or processes used by this type of business?

No

4 Commonly known or reasonably ascertainable information about the property (40 CFR 312.30).

Are you aware of commonly known or reasonably ascertainable information about the property that would help the environmental professional to identify conditions indicative of releases or threatened releases? For example, as user,

- a. Do you know the past uses of the property?
- b. Do you know of specific chemicals that were present or once were present at the property?
- c. Do you know of spills or other chemical releases that have taken place at the property?
- d. Do you know of any environmental cleanups that have taken place at the property?

No to a through d

WSP USA Suite 348 2025 Gateway Place San Jose, CA 95110



5 The degree of obviousness of the presence or likely presence of contamination at the property, and the ability to detect the contamination by appropriate investigation (40 CFR 312.31).

As the user of this ESA, based on your knowledge and experience related to the property are there any obvious indicators that point to the presence or likely presence of contamination at the property?

No - there is no obvious indicators on any of the listed parcels.

This questionnaire was completed by:		
Claudia Manrique		
Printed Name	*	
Associate Planner		
Title		
City of Moreno Valley		
Organization		
the "user"/on behalf of the "user" (circle one) of this ESA.		
Signature	Date	

Sunnymead MDP Lines F and F-7 City of Moreno Valley Project No. 804 0008 WSP USA Inc. Project No. 12804B Chris Turnage, PE 4-Jan-23

Phase I Environmental Assessment User Questionnaire

C	T	S	Q	P	0	ଦ	т	ľπ	С	8	Þ	Map ID	
292-241-006	292-241-015	292-241-003	292-032-011	292-061-010	292-072-031	292-022-011	292-022-002	292-250-020	292-250-012	292-250-013	292-250-005	APN	
NA	NA	23278 OLIVEWOOD PLAZA DR	NA	NA	NA	NA	12751 SUNNYMEADOWS DR	292-250-020 23205-23209 SUNNYMEAD BLVD	NA	NA	23195 HEMLOCK AVE	ADDRESS	Questions
	C	K	C		C			2		K		(Yes/No)	Question #1 Environmental cleanup liens
1	7	7	KI	2	17	2		C	Z	E		(Yes/No)	Question #2 Activity and land use limitations (AULs)
2			2	2	U	7	7	_	Z	2		(Yes/No)	Question #3 Specialized knowledge or experience related to the property or nearby properties
N.				Z.		2:	\ \ !	~		C -		(Yes/No)	Question #4 Commonly known or reasonably ascertainable information about the property
0		C						7	, U		N/	(Yes/No)	Question #5 Obvious indicators that point to the presence or likely presence of contamination at the property
												Comments / Available Documentation	

Resumes of Environmental Professionals



Assistant Vice President, Geologist

Years with the firm

Years total

30

Professional registrations

Professional Geologist, California, No. 6027

Certified Hydrogeologist,

California, No. HG 400

Registered Geologist, State of Arizona, No. 34764

Certified Environmental Manager, Nevada, No. 1784X

Trainings

Hazardous Waste Operations and **Emergency Response**

Languages

English

Office location

Orange, California

CAREER SUMMARY

Jeffrey Dale (Jeff) Bennett is a professional geologist and certified hydrogeologist in California, registered geologist in Arizona, and certified environmental manager in Nevada. He has more than 30 years of experience providing detailed environmental assessments, regulatory analyses, and remedial solutions for sites with impacted air, soil, soil vapor, surface water, and groundwater. His clients include a variety of industrial facilities including mines, manufacturers, refineries, bulk petroleum storage, and metals recyclers. He addresses contaminants such as metals, volatile organic compounds, polychlorinated biphenyls, and fuels.

EDUCATION

BS, Geology, California State University Fullerton

MS, Geology, Western Washington University

1989

1987

PROFESSIONAL EXPERIENCE

- **Petroleum Pipeline, New Mexico:** Field Geologist; assessed a crude oil release from a pipeline station. Jeff provided borehole logging and on-site well design to delineate the oil plume in the unconfined and confined portions of the aquifer. The release occurred from the bottom of a storage tank on the property and the oil had migrated into a complex aguifer composed of soil and fractured bedrock under both unconfined and confined conditions.
- Mining Compliance Audits, Eastern California: Lead Auditor and Principal Author; analyzed sitewide implementation of the health environment and safety management system policies and procedures for a facility that mines and upgrades ores yielding lanthanide series elements. Jeff identified inconsistencies in the preventive maintenance and management of change programs that could lead to equipment failures and costly downtime or releases. He recommended enforcement of preventive maintenance and management of change programs during a major facility upgrade to increase productivity and reduce operating costs. The high-level audit was requested by the board of directors to identify strengths and weaknesses of the current system and provide recommendations for management system improvements to be implemented during the facility expansion. Jeff's audit observations regarding the facility's emergency medical services were evaluated against the basic elements of the International Organization for Standardization 14001:2004 standards. He presented the findings to the board of directors in written form and as a follow-on presentation during a regular board meeting.
- Assessment, Remediation and Decommissioning: Project Manager and Chief Regulatory Liaison; analyzed sitewide implementation of the health environment and safety management system policies and procedures for a facility that mines and upgrades ores yielding lanthanide series elements. Jeff identified inconsistencies in preventive maintenance and management of change programs that could lead to equipment failures and costly downtime or releases. He recommended enforcement of preventive maintenance and management of change programs during a major facility upgrade to increase productivity and reduce operating costs. The high-level audit was requested by the board of directors to identify strengths and weaknesses of the current system and provide recommendations for management system improvements to be implemented during the facility expansion. Jeff's audit observations regarding the facility's emergency medical services were evaluated against the basic elements of the International Organization for



Assistant Vice President, Geologist

Standardization 14001:2004 standards. He presented the findings to the board of directors in written form and as a follow-on presentation during a regular board meeting.

- Automotive Recycling Shredding Evaluation, California,: Project Manager; assisted the California auto shredding industry in negotiations with the Department of Toxic Substances Control. Jeff summarized potential economic effects, which were tabled pending further analysis. He managed a study of alternatives related to non-metallic residue from automobile shredding that was funded by a California industry group. He evaluated the Department of Toxic Substances Control recommendations and developed a matrix of regulatory requirements and associated costs for various scenarios that complied with the recommended approach. This document was forwarded to the Department of Toxic Substances Control to aid in their determination of the future regulation of automobile shredder waste. Automobile shredder waste contains significant quantities of various metals, including lead and zinc at levels that exceed regulatory thresholds. The Department of Toxic Substances Control allows in-line fixation of this material to stabilize the soluble component of the metals. Although the total metal concentrations exceed state-defined total threshold limit concentrations, which would normally require management of the automobile shredder waste as hazardous waste, the Department of Toxic Substances Control grants facility-specific declassifications based on the self-mitigating properties of the fixated material. The Department of Toxic Substances Control considered revising the regulation of this material and published their recommendations in 2002.
- Dry Cleaner Remediation, Southern California: Project Manager; developed and implemented a remedial solution that allowed a dry cleaner's retail space to be rapidly remediated and placed back into productive use. Jeff worked with the facility operator, property owner, and insurance claim administrator to develop an innovative remedial approach to close the site. He concluded that the tetrachloroethylene impact at the site was limited to the upper 5 feet of the soil profile. The facility machinery was temporarily relocated and the impacted soil was removed and disposed of offsite, rather than attempting an in situ remediation at an operating business. During removal activities, he documented physical appurtenances such as floor drain locations, materials of construction, and equipment footprints for reconstructing the release history. Jeff worked with the Orange County Health Care Agency during the project and when the agency granted closure.
- Metal Recycling, Southern California: Project Manager; completed a multimedia assessment of potential impacts on soil, groundwater, and soil vapor related to a former secondary lead smelter where lead acid batteries were recycled. Residual materials contained elevated levels of lead that ranged to over 80,000 milligrams per kilogram. Jeff utilized site data to develop a comprehensive remediation program that addressed on-site and off-site impacts. The project goal was to achieve unrestricted release for off-site impacts and obtain deed-restricted status for on-site impacts, consistent with the planned industrial and commercial redevelopment of the property. Remedial activities were supervised by the Department of Toxic Substances Control under a voluntary cleanup agreement with associated public participation and California Environmental Quality Act evaluation. Jeff developed a remedy selection document and removal action workplan that defined site activities and included reuse of a substantial amount of impacted soil that could be used as on-site fill under the commercial and industrial risk scenario. He coordinated access with local agencies to allow remediation of off-site impacted areas, including removal and replacement of a city street, hot spot removals on water agency property, and extensive removals adjacent to a local flood control channel.
- Metal Recycling Facility Assessment and Remediation, Southern California: Project Manager; managed a long-term multi-facility program for the nation's largest exporter of



Assistant Vice President, Geologist

high-grade steel scrap. Jeff conducted assessment and remediation oversight activities for a 23-acre site in the Port of Los Angeles that has been a recycling yard since 1962. His assessment conclusions resulted in the removal and off-site disposal of approximately 80,000 tons of metal-impacted soil that contained petroleum hydrocarbons and various metals including lead, nickel, copper, and zinc. He also conducted a variety of activities such as site assessments, underground storage tank removal, and hot-spot remediation at feeder yards throughout the greater Los Angeles area.

- Metal Recycling Remediation, Central California: Project Manager; developed a material separation protocol that led to the recovery of \$1.5 million in lost scrap metal and on-site reuse of 53,000 cubic yards of metal-impacted soil. Jeff helped the client return their site to productive use through remediation activities at their industrial facility that was formerly unusable because of the large quantity of debris on site. Project highlights included the remediation of a former scrap metal recycling yard where inventory was managed on bare ground. Jeff worked with the client and the Department of Toxic Substances Control to develop a protocol to remove residual scrap metal from the shallow subsurface at the site; and then segregate the non-metallic materials into trash, reusable rocks, and fine-grained soil. A protocol for soil reuse was developed that allowed recombination of fine-grained soil and rocks into an engineered fill material used for site backfill that would also meet the industrial risk criteria for lead and other metals associated with former site activities.
- Mining Pipeline Spill Response, Eastern California: Project Manager; developed a data evaluation protocol to differentiate naturally occurring mineralized materials from mining wastes. Jeff's evaluation protocol curtailed sampling and remediation of a large area by identifying actual impacts and ruling out natural background, which saved on costs related to assessment and remediation of naturally occurring mineralized materials. He managed a large pipeline spill response at an operating facility that mines and upgrades ores yielding lanthanide series elements. Several releases occurred during routine pipeline maintenance operations in 1996. Fresh water, pipe scale, and wastewater spilled onto public lands managed by the Bureau of Land Management and the National Park Service. The impacted area is also home to the desert tortoise, a threatened species. Project activities included the collection of approximately 16 tons of characterization samples, removal of roughly 3,700 tons of impacted materials, and extensive agency negotiations. Site contaminants included lead, barium, strontium, zinc, radium, uranium, thorium, and lanthanide series metals. Although the original agreement required cleanup to "background" conditions, the dynamic nature of the local environment required development of material-specific signatures to differentiate contaminants from similar natural materials. Twenty-nine federal, state, and local agencies oversaw the project.
- Petroleum Assessment and Remediation, Central Coast, California: Project Manager; assembled an efficient team to help a major oil company meet project timelines. Jeff managed a multisite assessment and remediation program for petroleum production, storage, and refining operations. Production well drilling sumps related to field development in the 1920s were present throughout agricultural, residential, and commercial land use areas. The sumps were buried beneath current facilities and contained drilling mud and oil sands. Jeff supervised a crew of geologists and technicians that identified, delineated, and characterized sump features. He presented findings in site restoration plans that were submitted to local oversight agencies for approval. After the site restoration plans were approved, Jeff oversaw excavation of sump contents, confirmation sampling, and backfill of sites to grade with clean soil.
- Petroleum Assessment and Remediation, Central Coast, California: Project Manager; managed a program to delineate and characterize the residual materials related to a tank farm that were scattered throughout the subsurface during construction of a residential



Assistant Vice President, Geologist

neighborhood. The 24 homes that previously occupied the site were removed and an extensive characterization program identified approximately 175,000 cubic yards of material that required removal and segregation into clean material for backfill, and also identified impacted materials for off-site disposal.

- Petroleum Assessment and Remediation, Central Coast, California: Project Manager responsible for characterizing and preparing remedial estimates for a natural gas purification and separation facility. Site operations conducted between 1937 and 1995 left residual concentrations of petroleum hydrocarbons, polychlorinated biphenyls, mercury, lead, arsenic, and low pH materials. Jeff oversaw extensive sampling that identified significant polychlorinated biphenyl impact to soil and concrete at levels exceeding Toxic Substances Control Act thresholds. In addition, Jeff managed storm water pollution prevention plan permitting, plan preparation, site inspections, and annual reporting for several project sites.
- Foundry Remediation, Southern California: Senior Technical Advisor; analyzed previous soil data and collected targeted samples to develop justification for capping existing areas with metals-impacted soil to isolate those materials from surface receptors. He performed a risk analysis to demonstrate that installation of an asphalt cover would adequately protect receptors by cutting off the exposure pathway. The site will remain in, and be restricted to, industrial use under a land use covenant that Jeff developed together with California Department of Toxic Substances Control and U.S. Environmental Protection Agency. He completed the land use covenant, which required a deed restriction and a soil management plan and operations and maintenance plan to protect site personnel during future on-site activities.



Lead Consultant, Environmental Scientist

Years with the firm

13

Years total

21

Professional registrations

Certified Professional in Storm Water Quality (696)

Qualified Stormwater Pollution Prevention Plan Developer/Qualified Stormwater Pollution Prevention Plan Practitioner (1183)

Qualified Stormwater Pollution Prevention Plan Developer/Qualified Stormwater Pollution Prevention Plan Practitioner for the Scrap Metal Permit (76)

Qualified Industrial Stormwater Practitioner (189)

Trainings

Environmental Studies Certificate of Completion, California State University Long Beach

Environmental Management Certificate, University California Irvine -University Extension

Construction Site Storm Water Management Training Course Completion

Hazardous Waste Operations and Emergency Response

CAREER SUMMARY

Rebecca "Becky" Sundilson has more than 20 years of experience in helping clients address environmental challenges related to soil, soil gas, and groundwater through the completion of Phase 2 environmental site assessments; site remediation; and regulatory compliance. Her field experience includes soil, soil gas, and groundwater monitoring and sampling. As a project manager, Becky has helped clients acquire permits; manage, collect and interpret data; develop project budgets; and prepare work plans. Her projects have also included removal action work plans, feasibility studies, preliminary environmental assessments, Phase 1 and Phase 2 environmental site assessments, site assessment reports, construction and industrial stormwater pollution prevention plans, spill prevention, control, and countermeasures, corrective action plans, site closure evaluation reports, and other technical reports. She has provided environmental services to a variety of clients located in the Orange and Los Angeles counties and other locations throughout California, Washington, Arizona, and Nevada.

EDUCATION

BS, Biology, California State University Long Beach

2000

PROFESSIONAL EXPERIENCE

- Oxy Long Beach, Inc, Oil Production Facility Due Diligence, Long Beach, California:
 Senior scientist performed field investigations and research and prepared a report for a
 Phase 1 environmental site assessment at an operating oil production facility.
- Georgia Pacific, Paper Manufacturing Facility Due Diligence and Assessment, Madera, California: Senior scientist conducted interviews, performed field investigations, and prepared a report for a Phase 1 environmental site assessment at a paper manufacturing facility in Central California. Becky prepared a work plan and summary report for subsequent soil sampling activities.
- Service King, Auto Body Facility Due Diligence, Huntington Beach and Lake Forest, California: Senior scientist conducted interviews and agency file reviews, performed field investigations, and prepared a report for a Phase 1 environmental site assessment at two Southern California auto body repair facilities. Becky also conducted an automotive compliance audit and prepared a summary report of the audit findings in support of the due diligence process at both facilities.
- Service King, Auto Body Repair Facility Automotive Compliance Audit, National City and San Diego, California: Senior scientist conducted an automotive compliance audit for two auto body repair facilities located in San Diego County. Becky provided a summary report of the audit findings supporting the due diligence process at both facilities.
- Service King, Auto Body Repair Facility Due Diligence, Santa Clara, California: Senior scientist. Conducted interviews and agency file reviews, performed field investigations, and prepared a report for a Phase I environmental site assessment at a Southern California auto body repair facility.
- Service King, Auto Body Repair Facility Due Diligence, San Diego County, California:
 Senior scientist conducted interviews and agency file reviews, performed field



Lead Consultant, Environmental Scientist

Languages

Enalish

Office location

Orange, California

investigations, and prepared a report for a Phase 1 environmental site assessment at three auto body repair facilities located in San Diego County. Recommendations from one of Phase 1 environmental site assessment investigations resulted in a subsequent evaluation of an on-site sump.

- Service King, Auto Body Repair Facility Due Diligence and Site Assessment, Van Nuys, California: Senior scientist. Prepared a work plan, conducted oversight, and prepared a summary report for subsequent site investigation activities. The results from a Phase I environmental site assessment indicated the potential for the presence of volatile organic compounds in the on-site soil.
- Service King, Auto Body Repair Facility Due Diligence and Site Assessment, Goodyear, Arizona: Senior scientist. Conducted interviews, performed field investigations, conducted agency file reviews, and prepared the report for a Phase I environmental site assessment. Becky prepared a work plan, conducted oversight, and prepared a summary report for subsequent site investigation activities. The Phase I environmental site assessment results indicated the potential for the historical presence of pesticides in the on-site soil.
- Service King, Auto Parts Manufacturer Due Diligence, Anaheim, California: Senior scientist. Performed field investigations and research and prepared a report for a Phase 1 environmental site assessment. Becky prepared a work plan, conducted oversight, and prepared a summary report for subsequent site investigation activities.
- City of Santa Clarita Industrial Facilities, Stormwater Compliance Audits, Santa Clarita, California: Senior scientist conducted stormwater compliance audits at industrial facilities within the jurisdiction of the City of Santa Clarita. Results from the audits were used in support of the city-wide National Pollutant Discharge Elimination System program.
- Inland American Retail Management, Dry Cleaner Due Diligence, Southern California:
 Senior scientist. Conducted interviews, performed site inspections, and prepared the summary findings report for a nationwide property management company.
- Transpere, Electronic Recycling Facility Health and Safety Project, San Diego County, California: Senior scientist. Managed an industrial hygiene project that collected personal exposure air samples for airborne metals and dust nuisance and monitored personal noise exposure at the facility. Becky prepared the report for submission to the Department of Toxic Substances Control.
- Georgia Pacific, Former Folding Carton Manufacturing Facility Compliance and Site Management, Redmond, Washington: Project manager responsible for maintaining regulatory compliance schedules, providing oversight for annual compliance groundwater monitoring, and submittal of annual status reports to the State of Washington. Additional management responsibilities included budget management, coordination with on-site personnel, and maintaining correspondence with the client's contact.
- Emmerson, Former Appleton Electric Company, Commerce, California: Lead
 Consultant. Managed implementation of the soil and soil gas field investigation in
 accordance with the Regional Water Quality Control Board Investigative Order and the
 approved Investigation Workplan. Provided oversight of data evaluation and associated



Lead Consultant, Environmental Scientist

characterization of investigation derived waste. Prepared the Subsurface Investigation Report for submittal to the Department of Toxic Substances Control.

- Union Pacific Railroad, Los Angeles, CA MTA West Santa Ana Branch, Los Angeles, California: Lead consultant/Project manager. Managed activities associated with the abandonment of groundwater monitoring wells previously used for site investigation at a former UPRR right-of-way.
- California High Speed Rail, California High Speed Rail, Los Angeles, California: Lead Consultant provided support for obtaining Brownfield Grant Funding approval from the USEPA. Managed the preparation of two Phase I ESA reports associated with future development. Provided technical support and managed the preparation of the Soil Management Plan, the Remedial Action Plan, and the Vapor Intrusion Monitoring Plan for the project.
- Anaco-Husky, Gasket Manufacturer Pipe Coupling Compliance, Corona, California:: Project manager. Directly responsible for facility environmental compliance, including support in accordance with the California General Permit for Storm Water Discharges Associated with Industrial Facilities, toxic release inventory reporting, biennial reporting, California Environmental Reporting System Hazardous Materials Plan, spill prevention, control, and countermeasure plan review and update, and annual environmental compliance training. She also provided additional general compliance assistance supporting facility and site closure activities.
- Huntsman Advanced Materials, Aerospace Manufacturer Compliance Support, Los Angeles, California: Project Manager. Responsible for regulatory support in accordance with the California General Permit for Storm Water Discharges Associated with Industrial Facilities. Becky's responsibilities included updating the current stormwater pollution prevention plan in accordance with the updated industrial general permit and assisting with the stormwater exceedances and associated reporting to the State Water Resources Control Board Stormwater Multiple Application and Report Tracking System database.
- Rexford Industrial, Manufacturing Facility Site Assessment and Remediation, Harbor City, California: Project manager. Responsible for the preparation of quarterly groundwater monitoring reports, coordination with field and laboratory personnel, groundwater monitoring, and preparation of regulatory documents in support of future land use covenant and completion of site activities under a California Land Reuse and Revitalization Act of 2004 between the client and the Department of Toxic Substances Control. Managed site wide soil vapor and indoor air investigation in support of potential future remediation activities.
- Pacific States Treating, Wood Treating Facility Compliance, Weed, California: Project manager. Preparation of toxic release inventory evaluation of the facility and the subsequent Toxic Release Inventory Reporting (Form A) submittal on an annual basis. Preparation of an audit of the facility's environmental reports, chemical and hazardous material inventories, current material safety data sheets/ safety data sheet documentation, and applicable permits. The audit results determined that revisions were required following the Superfund Amendments and Reauthorization Act, Emergency Planning and Community Right-to-Know Act Sections 302, 304, 311, 312, and 313 and the facility's current spill prevention, control, and countermeasure plan. The required revisions and subsequent



Lead Consultant, Environmental Scientist

submittals were completed following the local, state, and federal requirements, as applicable.

- Los Angeles Unified School District, School District Site Assessment, Gardena, California: Project Manager. Managed the implementation of a preliminary endangerment assessment supporting future modernization and redevelopment at an elementary school. Becky conducted the initial and step-out soil sampling investigations across the site for potential arsenic, lead, polychlorinated biphenyls, and/or organochlorine pesticides subsurface contamination. She characterized and managed the investigation-derived waste produced from the investigation and prepared an assessment report summarizing the findings.
- Schnitzer Steel, Metal Recycling Facility CCR Compliance, Northern and Central California: Project manager. Managed hazardous waste tank assessments for more than twenty metal recycling facilities in northern and central California. Becky was responsible for preparing audit checklists and site-specific reports that included findings from the site inspection, tank specifications, and tank manufacturer information in accordance with the requirements identified in the California Code of Regulations.
- SA Recycling, LLC, Metal Recycling Facility CCR Compliance, Southern California: Project Manager. Managed the hazardous waste tank assessment for numerous metal recycling facilities in Los Angeles, San Bernardino, and Orange counties. Becky was responsible for preparing audit checklists and site-specific reports that included findings from the site inspection, tank specifications, and tank manufacturer information in accordance with the requirements identified in the California Code of Regulations.
- Cove Contractors Former Landfill Remediation Services, Stockton, California: Senior scientist prepared and implemented a feasibility study; and multiple work plans, including landfill gas probe and methane vent installation, monitoring well installation, and landfill gas system installation. Becky provided support for the regulatory compliance, permitting, and the preparation of quarterly monitoring reports. She coordinated with field staff, laboratory personnel, and additional subcontractors. In addition, Becky maintained a regulatory compliance schedule and quarterly, landfill gas, and surface water monitoring. The site was a former open-pit clay mine that had been used as a landfill for inert construction, demolition debris, and auto shredder waste.
- Los Angeles Metro, Crenshaw North Extension, Hollywood, California: Lead consultant. In support of joint venture partnership, provided technical review of Phase I ESA report. The Phase I ESA report included the evaluation of three potential alignment alternatives extending the Crenshaw/LAX Line northward to close the regional transit gap.
- Clow Valve (a McWane, Inc. company), Hydrant Manufacturing Facility, Site Assessment and Remediation, Corona, California: Project manager. Project included conducting a corrective measures study in accordance with the Corrective Action Consent Agreement between the Department of Toxic Substances Control and the client. The preparation and subsequent implementation of the corrective measures study workplan included excavation and capping activities. The provided corrective measures implementation report, soil management plan, operations and maintenance plan, and land use covenant assistance resulted in the termination of the Corrective Action Consent Agreement with the Department of Toxic Substances Control. In addition, historic polychlorinated biphenyl-contaminated soil encountered during field activities involved



Lead Consultant, Environmental Scientist

extensive interactions with the U.S. Environmental Protection Agency and additional onsite and off-site investigation activities in accordance with Toxic Substances Control Act requirements.

- Southwest Metals, Former Lead Smelter Facility Site Assessment and Remediation Services, San Bernardino, California: Senior scientist prepared the site characterization work plan and subsequent site characterization report; and coordinated field laboratory and soil sampling activities. Additional tasks included the preparing and implementing the stormwater pollution prevention plans; preparing the removal action work plan and subsequent remedial action implementation report; data management; the quality assurance and quality control plan; health and safety plan; and quarterly groundwater monitoring reports. Becky also provided regulatory compliance support for the future soil management plan and land use covenant. Constituents of concern at this 2-acre site (a former lead smelter facility) included metals (primarily lead and arsenic) located in the site-wide subsurface soil. The Department of Toxic Substances Control provided oversight for the site assessment and remediation activities.
- Georgia-Pacific, Former Wood Waste Landfill Compliance and Site Management, Bellingham, Washington: Project manager responsible for maintaining regulatory compliance schedules, providing oversight for compliance monitoring and monthly inspections, submitting monthly discharge monitoring reports to the State of Washington, and reviewing semi-annual monitoring reports. Additional management responsibilities included managing the budget, coordinating with on-site personnel, and maintaining correspondence with the client contact.
- Multiple Industrial Facilities Storm Water Regulatory Support, California: Senior scientist directly responsible for regulatory support at various industrial facilities in accordance with the California General Permit for Storm Water Discharges associated with industrial facilities. Responsibilities included conducting site visits, preparation of stormwater pollution prevention plans, preparation of permit registration documents, evaluation of stormwater data, preparation of annual comprehensive facility compliance evaluations and annual reports, and submittal of the required information using the Storm Water Multiple Application and Report Tracking System, Level 1 and Level 2 ERA support, and preparation of NOTs.
- Propel, Liquefied Natural Gas Terminal Due Diligence, Bakersfield, California: Senior scientist conducted interviews and agency file reviews, performed field investigations, and prepared a report for a Phase 1 environmental site assessment at an active liquefied petroleum gas terminal in Bakersfield, California. The Phase 1 environmental site assessment resulted in subsequent on-site soil sampling and a summary report.
- SA Recyling, LLC, Metal Recycling Facility Remediation Services, Terminal Island, California: Senior scientist responsible for data management, preparation of semi-annual groundwater monitoring reports, conducting groundwater monitoring activities, and coordination of field and laboratory personnel. Provided regulatory support for the preparation of establishing closure for past soil remediation activities at the site.
- TLE Properties, Metal Recycling Facility Site Assessment and Remediation, Stockton, California: Senior scientist conducted site assessment and remediation activities under the oversight of the Department of Toxic Substances Control. Becky's responsibilities included preparing the remedial action work plan and the supporting documentation, including data



Lead Consultant, Environmental Scientist

management, waste classification, field coordination, and lab coordination needed for implementing the remedial action work plan. She was also responsible for the preparation and implementation of a stormwater pollution prevention plan. Maintained the project regulatory schedule for a voluntary cleanup agreement; prepared the soil management plan; provided regulatory compliance support for future land use covenants; and conducted quarterly groundwater monitoring. Constituents of Concern at this 13-acre site included total petroleum hydrocarbons, volatile organic compounds, polycyclic aromatic hydrocarbons, polychlorinated biphenyls, and metals in the subsurface soil.

- Vertex, Military Installation Industrial Hygiene Compliance, California, Oklahoma and North Carolina: Senior Scientist. Provided on-site environmental support in accordance with annual compliance monitoring programs at military installations in California, Oklahoma, and North Carolina. Industrial hygiene support included personal and ambient air monitoring, personal and ambient noise monitoring, and wipe sampling activities. Upon receipt of the analytical results, Becky evaluated the data and prepared a subsequent report under the oversight of a certified industrial hygienist.
- Petroleum Hydrocarbon Impacted Site Assessment and Remediation, Cypress,
 California: Project scientist conducted site assessment and remediation activities.
 Responsible for data management, preparing the quarterly groundwater monitoring reports, conducting groundwater monitoring activities, coordinating the field and laboratory personnel, preparing and implementing the corrective action plan, and preparing various regulatory support documentation and work plans. The project involved a petroleum hydrocarbon impacted site of a former equipment rental and service station facility.
- Affirmed Housing, Petroleum Hydrocarbon Site Assessment and Remediation, San Diego, California: Project Senior scientist prepared a soil gas survey, an operation and maintenance plan, a water pollution control plan, and a groundwater investigation report. Becky procured the National Pollutant Discharge Elimination System permit for the dewatering effluent discharge, including developing a treatment plan and monitoring protocols to demonstrate compliance with receiving water limits. Tasks included preparing a response plan under the oversight of and approved by the Department of Toxic Substances Control following the California Land Reuse and Revitalization Act. The project involved a site impacted with total petroleum hydrocarbon, volatile organic compounds, perchloroethylene, and lead.
- Burford Property, Real Estate Site Assessment and Remediation, Blythe, California: Senior Scientist. Managed site assessment activities in accordance with a voluntary cleanup agreement between the Department of Toxic Substances Control and the client. Field activities included inspecting on-site groundwater monitoring wells and collecting shallow soil samples throughout the 27-acre site. Soil samples confirmed historical analytical results with multiple detections of organochlorine pesticide concentrations reported. A summary of activities, results, and future recommendations was provided in a site characterization report.
- Collins, Saw Mills and Particle Board Plants Audit, Oregon and Northern California: Project scientist. The project included the audit of the facilities in accordance with the Superfund Amendments and Reauthorization Act and Emergency Planning and Community Right-to-know Act Sections 311 and 312. Notifications and report submittals were completed within the established regulatory timelines.



Lead Consultant, Environmental Scientist

- Los Angeles Unified School District, School District Site Assessment, Los Angeles, California: Project manager. Managed the implementation of the environmental import/export materials testing per the school district protocol to facilitate the removal of a soil stockpile that was of an unknown origin from an elementary school site. The stockpile was subsequently characterized and managed as California hazardous material. The summary and documentation of the characterization activities were provided in a soil completion report.
- Los Angeles Unified School District, School District Site Assessment, Los Angeles, California: Project manager. Managed the implementation of a shallow soil sampling investigation along a proposed walking path at a middle school in Los Angeles. Soil samples were collected and analyzed per the school district's environmental import/export materials testing protocol in support of future site modernization activities. A technical memorandum summarized the site activities and analytical results.
- Los Angeles Unified School District, School District Site Assessment, Multiple Sites,
 Los Angeles, California: Project manager. Conducted oversight of the preliminary
 endangerment assessment implementation and associated soil excavation activities.
 Managed air monitoring in accordance with the South Coast Air Quality Management
 District Rule 1466 protocol and the implementation of soil sampling associated with future
 site modernization activities. The site activities and analytical results were summarized in a
 technical memorandum.
- Multiple clients, Various Construction Project Stormwater Regulatory Support, California: Senior scientist directly responsible for stormwater regulatory support at construction and/or demolition-related projects at various locations that resulted in land disturbance of equal to or greater than 1 acre. Becky conducted the regulatory support in accordance with the California General Permit for Storm Water Discharges Associated with Construction and Land Disturbance Activities. Becky's responsibilities included preparing the stormwater pollution prevention plans. As a stormwater quality-certified professional and the state water resources control board-certified qualified stormwater developer and qualified stormwater practitioner, she prepared the certification of the stormwater pollution prevention plans and the associated documentation. Becky submitted the required information using the state water resources control board online stormwater multiple application and report tracking system.
- Los Angeles Unified School District, School Site Assessment and Remediation, Southern California: Project scientist. The project involved preparing preliminary endangerment assessment reports, which the Department of Toxic Substances Control approved and implemented at the proposed future school sites. The implementation of the preliminary endangerment assessment included soil investigations, both soil and soil gas sampling, conducted at single and multi-family residences and commercial buildings covering multiple parcels of land. A removal action work plan was conducted due to the presence of arsenic, lead, polychlorinated biphenyls, and/or organochlorine pesticides at the proposed future school sites.
- Los Angeles Unified School District, Elementary School Groundwater Monitoring, Los Angeles, California: Project scientist directly responsible for the laboratory and field coordination of quarterly groundwater monitoring events and monthly compliance events, data management, and the preparation of quarterly and monthly regulatory deliverables.



Lead Consultant, Environmental Scientist

 USEPA, Monitoring and Compliance Services, Florida and South Dakota: Project scientist conducted monitoring and compliance services for the U.S. Environmental Protection Agency Office of Inspector General. Field monitoring included a sampling of drinking water systems on Indian reservations in Florida and South Dakota.

